1001 & 1015 N King St

2022I-00159 Request: E-SU-D1x to U-RH-2.5

City Council: September 11, 2023 Presenter: Brandon Shaver



Request to Rezone from E-SU-D1x to U-RH-2.5



Location

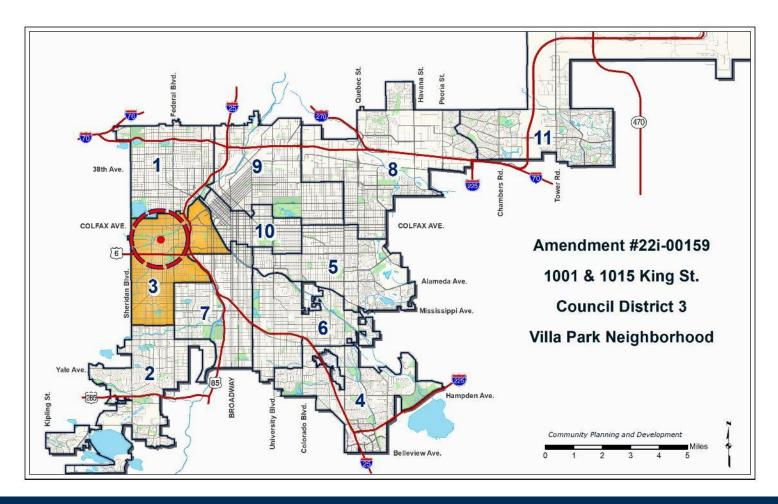
- Approx. 14,700 sq.ft.
- Single-unit Residential

Proposal

- Rezone from E-SU-D1x to U-RH-2.5
 - Max. building height 2.5
 stories or up to 35 feet
 - Row House, Urban House,
 Detached Accessory Dwelling
 Unit, Duplex and Tandem
 Building Forms



Council District 3 (Jamie Torres)



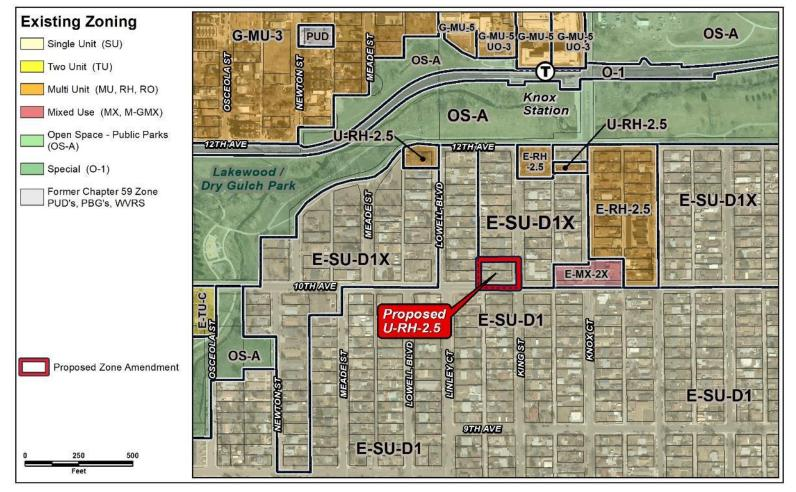


Existing Context





Existing Zoning



Current Zoning: E-SU-D1x

Surrounding Zoning:

- E-SU-D1x
- E-SU-D1



Existing Land Use



Land Use: Single-Unit Residential

Surrounding Land Uses:

- Single-Unit Residential
- Multi-Unit Residential



Existing Building Form/Scale





Process

- Informational Notice: 3/10/2023
- Planning Board Notice: 6/6/2023
- Planning Board Public Hearing: 6/21/2023
- LUTI Committee: 7/25/2023
- City Council Public Hearing: 9/11/2023
- Public Comment
 - One letter of opposition from a member of the public



- 1. Consistency with Adopted Plans
- 2. Uniformity of District Regulations
- 3. Further Public Health, Safety and Welfare
- 4. Justifying Circumstances
- 5. Consistency with Neighborhood Context, Zone District Purpose and Intent



1.Consistency with Adopted Plans

- Comprehensive Plan 2040
- Blueprint Denver (2019)
- West Area Plan (2023)
- 2. Uniformity of District Regulations
- 3. Further Public Health, Safety and Welfare
- 4. Justifying Circumstances
- 5. Consistency with Neighborhood Context, Zone District Purpose and Intent



Comprehensive Plan 2040

Equity

- Equitable, Affordable and Inclusive Goal 2, Strategy A: Create a greater mix of housing options in every neighborhood for all individuals and families (p. 28).
- Equitable, Affordable and Inclusive Goal 3, Strategy B Use land use regulations to enable and encourage the private development of affordable, missing middle and mixed-income housing, especially where close to transit (p. 28).





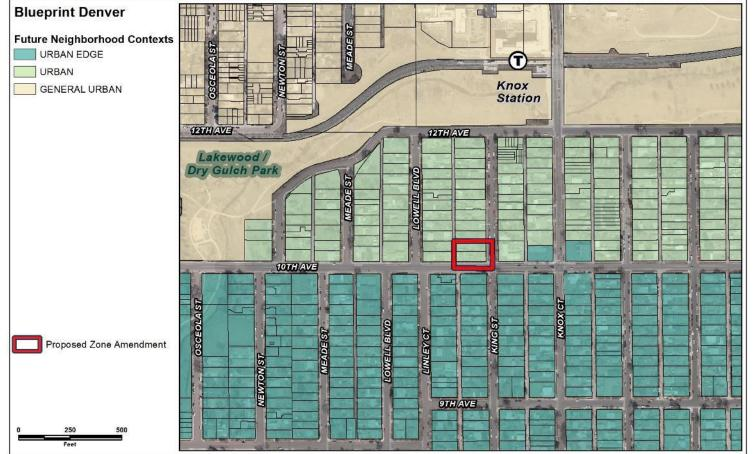
12

Climate

• Environmentally Resilient Goal 8, Strategy A: Promote infill development where infrastructure and services are already in place (p. 54).



Blueprint Denver 2019



Urban Neighborhood Context

 Small multi-unit residential and mixed-use areas are typically embedded in 1-unit and 2-unit residential areas.



Blueprint Denver 2019



Low-Medium Residential

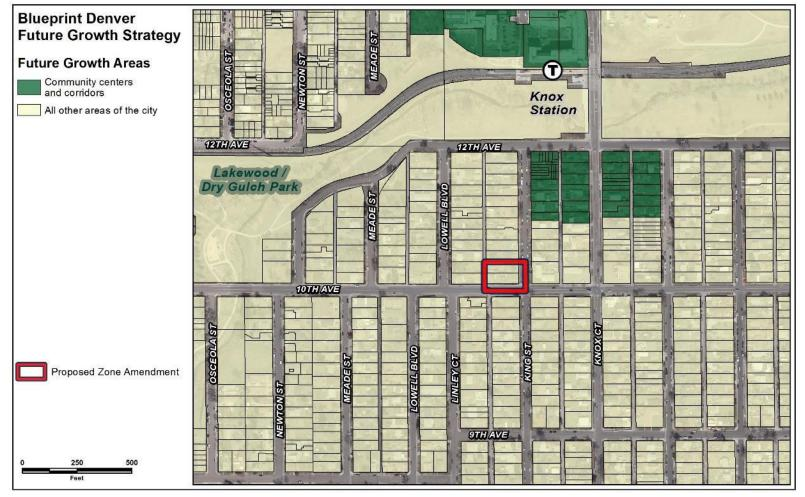
- Mix of mid-scale multi-unit residential options
- Buildings generally up to 3 stories in height

Future Street Type

- N King St: Residential Collector
- W 10th Ave: Local or Undesignated



Blueprint Denver



Growth Areas Strategy: All other areas of the city

- 10% jobs by 2040
- 20% housing by 2040



- 1. Consistency with Adopted Plans
 - West Area Plan (2023)
- 2. Uniformity of District Regulations
- 3. Further Public Health, Safety and Welfare
- 4. Justifying Circumstances
- 5. Consistency with Neighborhood Context, Zone District Purpose and Intent



West Area Plan



Refinements along the south side of the West Light Rail Line. Adjustments have been made to concentrate mixed-use and higher-intensity development directly adjacent to rail station areas. This refinement provides gradual transitions to existing neighborhood contexts by applying a future place category that will encourage development that is more consistent with the scale of the existing neighborhood.

- Mix of low- to mid-scale multi-unit residential building forms.
- Small-scale multi-unit buildings are dispersed among single and two-unit residential building forms.
- In the West Area, Low-Medium Residential places are mapped with a maximum base height of 3 stories, although 2.5 stories is also appropriate (see Policy L7)
- Limited neighborhood serving commercial can be found, particularly at intersections.



W-Line Station

- 1.Consistency with Adopted Plans
- 2. Uniformity of District Regulations
- 3. Further Public Health, Safety and Welfare
- 4. Justifying Circumstances
- 5. Consistency with Neighborhood Context, Zone District Purpose and Intent



1.Consistency with Adopted Plans 2. Uniformity of District Regulations 3. Further Public Health, Safety and Welfare 4. Justifying Circumstances 5. Consistency with Neighborhood Context, **Zone District Purpose and Intent**



- Consistency with Adopted Plans
 Uniformity of District Regulations
- 3. Further Public Health, Safety and Welfare
- 4. Justifying Circumstances
- 5. Consistency with Neighborhood Context, Zone District Purpose and Intent



CPD Recommendation

<u>CPD recommends approval, based on finding all review</u> <u>criteria have been met.</u>

- 1. Consistency with Adopted Plans
- 2. Uniformity of District Regulations
- 3. Further Public Health, Safety and Welfare
- 4. Justifying Circumstances
- 5. Consistency with Neighborhood Context, Zone District Purpose and Intent

