Community Planning and Development

Planning Services



201 W. Colfax Ave., Dept. 205 Denver, CO 80202 p: 720.865.2915 f: 720.865.3052 www.denvergov.org/CPD

TO: Denver City Council

FROM: William Prince, Associate City Planner

DATE: April 3, 2025

RE: Official Zoning Map Amendment Application #2024i-00077

Staff Report and Recommendation

Based on the criteria for review in the Denver Zoning Code, Staff recommends that the Denver City Council *approve* application #2024i-00077.

Request for Rezoning

Address: 3115 West 8th Avenue

Neighborhood/Council District: Villa Park/ Council District 3 – Councilmember Jamie Torres

RNOs: Inter-Neighborhood Cooperation (INC), Strong Denver, United

Northwest Denver, Villa Park Neighborhood Association

Area of Properties: 6,250 square feet or .14 acres

Current Zoning: E-SU-D Proposed Zoning: E-RX-3

Property Owner(s): 3115 W 8th LLC
Property Representative: Charles Keener Jr.

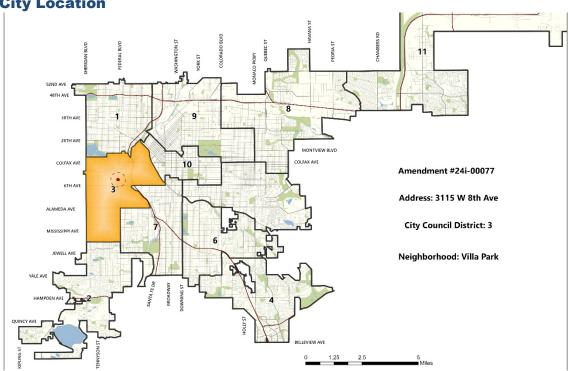
Summary of Rezoning Request

- The property owner is proposing to rezone 3115 West 8th Avenue from **E-SU-D to E-RX-3**.
- The subject site is located in the Villa Park statistical neighborhood located just west of the intersection West 6th Avenue and Federal Boulevard near Sandos Park.
- The property is currently vacant. The property owner is proposing to rezone the property to allow for the development of town houses.
- The proposed E-RX-3, Urban <u>E</u>dge, <u>R</u>esidential Mi<u>x</u>ed Use, <u>3</u> stories, zone district allows town house and shopfront as the primary building forms. The maximum height of the allowed primary building forms ranges from 38 to 45 feet, up to 3 stories. This district is intended for use in the Urban Edge Neighborhood Context, which is characterized by single- and two-unit uses and allows for some multi-unit districts. Further details of the zone district can be found in the proposed zone district of this staff report (below) and in Article 4 of the Denver Zoning Code.
- On October 10, 2024, Community Planning and Development (CPD) issued the West Area Plan Rezoning Implementation Approach Policy Memo which outlines issues related to displacement and increased development pressures in West Denver. The memo documents development trends, plan guidance, and states that "CPD has found potential rezonings of single unit districts (SU) to higher intensity districts in the West Area Plan geography are not consistent with the intent of adopted plans until further stabilization programs, tools and regulatory changes are in place, due to the phase of development lifecycle that the area is in." The plan consistency analysis in the memo is outlined as part of the review criteria section of this staff report.

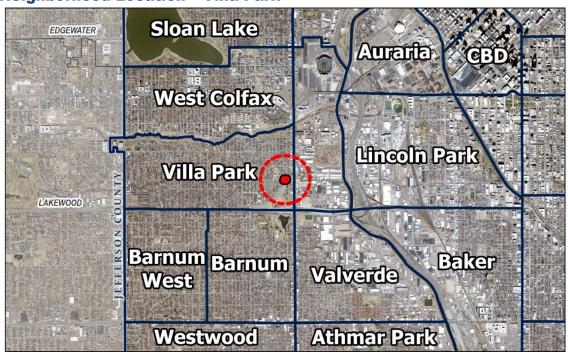


- The application was presented at the December 18, 2024, Planning Board Hearing. No formal recommendation was made. A Document of Deliberation is attached to the staff report.
- Concurrent with the rezoning, the applicant has voluntarily proposed and signed an Affordable
 Housing Plan (AHP). The AHP includes a negotiated alternative to Mandatory Affordable Housing
 requirements for this site. The AHP requires that at least 20% of the units (1 unit out of the 5
 total) will be income-restricted for-sale at 110% AMI. The income restricted unit will have at
 least three bedrooms. More information is included later in the staff report.
- While staff previously recommended denial at Planning Board, staff is now recommending approval given the voluntary concurrent AHP. The rezoning and the concurrent AHP together address plan guidance regarding affordability as outlined later in the staff report.





Neighborhood Location - Villa Park



Existing Context



The subject property is located within the Villa Park neighborhood, near the intersection of the 6th Avenue and Federal Boulevard. The property is a corner lot with frontage on 8th Avenue and N. Grove Street. The area is characterized by mostly single-unit residences throughout with a transition to commercial and office uses at Federal Boulevard. Sandos Park is located across the street, south of the subject property with connections to Wier Gulch. Eagleton Elementary is located one block to the west. The subject property is served by RTD's frequent bus routes 30 and 31 along Federal Boulevard, one block away. The subject property is a half mile from two stations along the light rail West Corridor.

The following table summarizes the existing context proximate to the subject site:

	Existing Zoning	Existing Land Use	Existing Building Form/Scale	Existing Block, Lot, Street Pattern
Subject Property	E-SU-D	Vacant	Vacant, some trees	The area is served by a typical street grid and block pattern is regular. Driveways are common throughout. Just south of the subject property, 6th Avenue bisects the grid as a
North	E-SU-D	Single-Unit Residential	1 story brick residential house with front driveway	
South	E-SU-D	Single-Unit Residential	2.5 story frame residential house with front driveway	

	Existing Zoning	Existing Land Use	Existing Building Form/Scale	Existing Block, Lot, Street Pattern
East	E-SU-D	Single-Unit Residential	1 story frame residential house with front driveway	curvilinear street abutting Sandos Park.
West	E-SU-D	Single-Unit Residential	1 story frame residential house with front driveway	

1. Existing Zoning



The existing zoning on the subject property is E-SU-D which is a single unit district allowing urban houses and detached accessory dwelling units with a minimum zone lot area of 6,000 square feet. This property was recently included in the Citywide ADU rezoning, formerly zoned as E-SU-D1. Blocks typically have a consistent pattern of 50-foot-wide lots. Allowed uses in E-SU-D are limited to single-unit dwellings and limited nonresidential uses found in single-unit zone districts. For additional details of the zone district, see DZC Section 4.2.2. The subject property is near OS-A and E-MX-3, which primarily allow public park uses and mixed residential and commercial uses respectively.

2. Existing Land Use Map

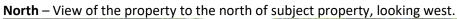


The subject property is vacant. The surrounding area is primarily single-unit residential with the exception of the nearby Eagleton Elementary School and Sandos Park. Commercial, Office and Industrial uses are located along and to the east of Federal Boulevard.

3. Existing Building Form and Scale (all images from Google Maps)







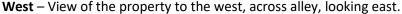


South – View of the property to the south of subject property across 8th Avenue, looking south.



East - View of the property to the east, looking east.







Affordable Housing Plan

Following Planning Board, the applicant worked with the Department of Housing Stability and has voluntarily proposed and signed an Affordable Housing Plan (AHP). The AHP includes a negotiated alternative to Mandatory Affordable Housing requirements for this site. The AHP requires that at least 20% of the units (1 unit out of the 5 total) will be income-restricted for-sale at 110% AMI. The income restricted unit will have at least three bedrooms. The income-restricted unit is not required to provide an off-street dedicated parking space.

Proposed Zoning

The applicant is requesting to rezone to **E-RX-3**, (Urban Edge Neighborhood Context – Residential Mixed Use – 3 stories) which allows the Town House and Shopfront primary building forms up to three stories in height (4 stories with the provision of enhanced affordable housing. The intent of the district is to promote and protect residential neighborhoods within the character of the Urban Edge Neighborhood Context. The Residential Mixed Use zone districts are intended to promote safe, active, and pedestrian scaled, diverse areas through the use of building forms that clearly define and activate the public realm. The Residential Mixed Use zone districts are intended to enhance the convenience, ease and enjoyment of transit, walking, shopping and public gathering within and around the city's residential neighborhoods. The Residential Mixed Use zone district standards are also intended to ensure new development contributes positively to established residential neighborhoods and character, encourages affordable housing, and improves the transition between commercial development and adjacent residential neighborhoods. Non-residential uses are allowed on the ground floor in the Shopfront form; uses on the second floor and above are limited to residential and lodging.

Further details of the proposed zone district can be found in Article 4 of the Denver Zoning Code (DZC). The primary building forms allowed and design standards in the existing zone district and the proposed zone district are summarized below:

Design Standards	E-SU-D (Existing)	E-RX-3 (Proposed)
Primary Building Forms Allowed	Urban House	Town House, Shopfront
Height in Stories / Feet, Front 65% of Zone	2.5 stories / 30 feet*	3 stories, 38 feet/45 feet**
Lot, Urban House, (max.)		
Height in Stories / Feet, Rear 35% of Zone	1 story / 19 feet	N/A
Lot, Urban House, (max.)		
Height in Stories / Feet, Detached	24 feet	N/A
Accessory Dwelling Unit, (max.)		
Zone Lot Size (min.)	6,000 sf	N/A
Zone Lot Width (min.)	50 feet	N/A
Primary Street Block Sensitive Setback	Yes / 20 feet	10' feet/0'
Required / If not		
Side Street Setback (min.) *	5 feet	7.5 feet/0 feet
Side Interior Setback (min.) *	5 feet	5 feet/0 feet
Rear Setback, Alley / No Alley	12 feet / 20 feet	0 feet/0 feet
Building Coverage per Zone Lot including all	37.5%	70%/N/A
accessory structures (max.), not including		
exceptions		
Detached Accessory Building Forms	Detached Accessory	Other Detached Accessory
Allowed	Dwelling Unit, Detached	Structures
	Garage, Other Detached	
	Accessory Structures	

^{*}Based on subject property width of 50 feet

Summary of City Agency Referral Comments

As part of the DZC review process, the rezoning application is referred to potentially affected city agencies and departments for comment. A summary of agency referral responses follows:

Assessor: Approved – No Response.

Asset Management: Approved - No Comment.

Denver Public Schools: Approved – No Response.

Development Services - Fire: Approve Rezoning Only - Will require additional information at Site Plan

Review

Development Services – Project Coordination: Approved – No Comment.

Development Services - Transportation: Approved – No Response.

Development Services – Wastewater: Approved – No Response.

^{**} Shopfront form allows height up to 4 stories and 55 feet with incentives for enhanced affordable housing

Parks and Recreation: Approved – No Response.

Public Health and Environment: Approved – No Comments.

Department of Transportation & Infrastructure – City Surveyor: Approved – No Comment

Public Review Process

Date

CPD informational notice of receipt of the rezoning application to all affected members of City Council, registered neighborhood organizations, and property owners:	8/21/2024
Property legally posted for a period of 15 days and CPD written notice of the Planning Board public hearing sent to all affected members of City Council, registered neighborhood organizations, and property owners:	12/3/2024
Planning Board did not reach a vote and is forwarding the application without a recommendation. They have provided a Document of Deliberation, which is describe below and attached.	12/18/2024
CPD written notice of the Land Use, Transportation, and Infrastructure Committee meeting sent to all affected members of City Council and registered neighborhood organizations, at least ten working days before the meeting:	2/17/2025
Land Use, Transportation, and Infrastructure Committee of the City Council:	2/25/2025
Property legally posted for a period of 21 days and CPD notice of the City Council public hearing sent to all affected members of City Council and registered neighborhood organizations:	3/17/2025
City Council Public Hearing:	4/07/ 2025

Planning Board Deliberation

The Planning Board held a public hearing on December 18, 2024. Six board members were present. A motion for denial received a vote of 2 in favor and 4 against. A motion for approval received a vote of 4 in favor and 2 against. Since neither motion received 5 votes, Planning Board is forwarding the application

without a recommendation. On January 15, 2025, Planning Board approved a Document of Deliberation, which is attached to this staff report. The document outlines the arguments made both in favor and against a recommendation of approval.

Registered Neighborhood Organizations (RNOs)

To date, staff has received no comment letters from Registered Neighborhood Organizations.

Other Public Comment

11 letters of support or public comments, 1 neutral comment, and 2 opposed comments have been received as of the date of this report.

Criteria for Review / Staff Evaluation

The criteria for review of this rezoning application are found in DZC Section 12.4.10.7 as follows:

DZC Section 12.4.10.7

- 1. Consistency with Adopted Plans
- 2. Public Interest
- Consistency with Neighborhood Context Description, Zone District Purpose and Intent Statements

1. Consistency with Adopted Plans

The following adopted plans apply to this property:

- Denver Comprehensive Plan 2040
- Blueprint Denver (2019)
- West Area Plan (2023)

Denver Comprehensive Plan 2040

The following goals and strategies in the Equitable, Affordable and Inclusive vision element are relevant to this proposed rezoning:

- Equitable, Affordable, and Inclusive Goal 1: Ensure all Denver residents have safe, convenient and affordable access to basic services and a variety of amenities. (p. 28)
 - Strategy A Increase development of housing units close to transit and mixed-use developments.
- Equitable, Affordable and Inclusive Goal 2: Build housing as a continuum to serve residents across a range of incomes, ages and needs (p. 28)
 - Strategy A Create a greater mix of housing options in every neighborhood for all individuals and families.
 - Strategy B Ensure city policies and regulations encourage every neighborhood to provide a complete range of housing options.
- Equitable, Affordable and Inclusive Goal 3: Develop housing that is affordable to residents of all income levels (p.28)
 - Strategy B Use land use regulations to enable and encourage the private development of affordable, missing middle and mixed-income housing, especially where close to transit.

- Equitable, Affordable, and Inclusive Goal 4: Preserve existing affordable housing (p.29).
- Equitable, Affordable, and Inclusive Goal 5: Reduce the involuntary displacement of residents and businesses (p. 29)

The following goal and strategy in Strong and Authentic Neighborhoods vision element is relevant to this proposed rezoning:

- Strong and Authentic Neighborhoods Goal 1: Create a city of complete neighborhoods (p. 34).
 - Strategy B Ensure neighborhoods offer a mix of housing types and services for a diverse population.

The following goal and strategy in Environmentally Resilient vision element is relevant to this proposed rezoning:

- Environmentally Resilient Goal 8: Clean our soils, conserve land and grow responsibly.
 - Strategy A Promote infill development where infrastructure and services are already in place (p. 54).

In summary, the proposed rezoning, together with the concurrent AHP, is consistent and furthers *Comprehensive Plan 2040* polices by increasing additional housing units, allowing more building forms at an infill location where amenities are accessible, and providing on-site affordable housing.

Blueprint Denver (2019)

Blueprint Denver was adopted in 2019 as a supplement to Comprehensive Plan 2040 and establishes an integrated framework for the city's land use and transportation decisions. Blueprint Denver identifies the subject property as part of a High Medium future place within the Urban Edge Context and provides guidance from the future growth strategy for the city.

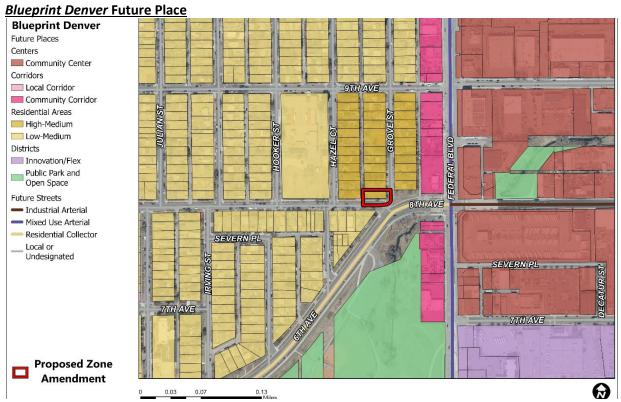
The proposed rezoning is consistent with much of the land use guidance in the plan. Further, the concurrent AHP addresses plan guidance to mitigate involuntary displacement and increase affordable housing options.

Blueprint Denver Future Neighborhood Context Blueprint Denver Future Neighborhood Context URBAN EDGE URBAN URBAN CENTER SPECIAL DISTRICT Weir Gulen Aarina Park SEVERN PL SEVERN PL. TTH AVE 7TH AVE Sandos (M.L. Sam) Park Proposed Zone Amendment

The subject property is shown on the context map as an Urban Edge Neighborhood Context, the description of which is used to guide appropriate zone districts. "Homes in this context are typically low-scale single- and two-unit residential with some small scale multi-unit residential. Commercial and mixed-use development in this context tends to be found along the main corridors bordering traditional residential areas, with some larger center development." (p. 205).

E-RX-3 is a zone district within the Urban Edge Neighborhood Context and is intended "intended to promote safe, active, and pedestrian scaled, diverse areas through the use of building forms that clearly define and activate the public realm" and "intended to ensure new development contributes positively to established residential neighborhoods and character, encourages affordable housing, and improves the transition between commercial development and adjacent residential neighborhoods." (DZC Section

4.2.5.1). E-RX-3 is consistent with *Blueprint Denver*'s future neighborhood context of Urban Edge because it will promote the residential character of the neighborhood by allowing a low-scale mix of building forms that will be compatible with the existing residential and additional commercial areas.



Within the Urban Edge Neighborhood Context, the subject site is categorized as High-Medium Residential which is described as "a mix of mid-scale multi-unit residential options. Some neighborhood-serving mixed-use may be appropriate, especially along arterial streets or at non-local street intersections. Buildings are generally up to 5 stories in height. Building heights and scaling help provide transitions to adjacent places" (217).

The rezoning request is consistent with *Blueprint Denver's* identified High-Medium Residential future place as it will allow a mix of low- to mid-scale residential and commercial buildings, forms, and uses.

Blueprint Denver Street Types

Blueprint Denver classifies West 8th Avenue and N. Grove Street as local or undesignated streets. Local streets "are designed for the highest degree of property access" (p. 154) and "can vary in their land uses and are found in all neighborhood contexts. They are most often characterized by residential uses" (p. 160). The subject property is within close proximity to 6th Avenue which is classified as a Residential Collector. Residential collectors have "primarily residential uses, but may also include schools, civic uses, parks, small retail nodes and other similar uses. Buildings on residential streets usually have a modest setback. The depth of the setback varies by neighborhood context" (p.160). The proposed E-RX-

3 district is consistent with this street type because it allows for primarily residential uses and some commercial uses.



Blueprint Denver's growth strategy map is a version of the future places map, showing the aspiration for distributing future growth in Denver (p. 51). The subject property is part of the "All other areas of the city" growth area. These areas anticipate experiencing around 20 percent of new housing growth and 10 percent of new employment growth by 2040 (p. 51). This growth area contains "mostly residential areas with embedded local centers and corridors (that) take a smaller amount of growth intended to strengthen the existing character of our neighborhoods" (p. 49). The proposed E-RX-3 zone district is appropriate in this growth area as it will minimally contribute to development intensity in the neighborhood while maintaining the area's primarily residential character. Therefore, the proposed rezoning is consistent with the Blueprint Denver growth strategy.

Additional Guidance

Blueprint Denver articulates both the inherent complexity and importance of addressing involuntary displacement, calling for a "variety of strategies that cut across many disciplines, plans and partners" (p. 36) to ensure that Denver's diversity of its community is maintained. Blueprint Denver also calls for equity measures and mapping analysis in neighborhood plans to ensure that "neighborhood planning will need to address policies and strategies to mitigate involuntary displacement, especially since the plan may attract new investment to the area." This is directly applicable to the West Area Plan, since new investment is leading to displacement concerns.

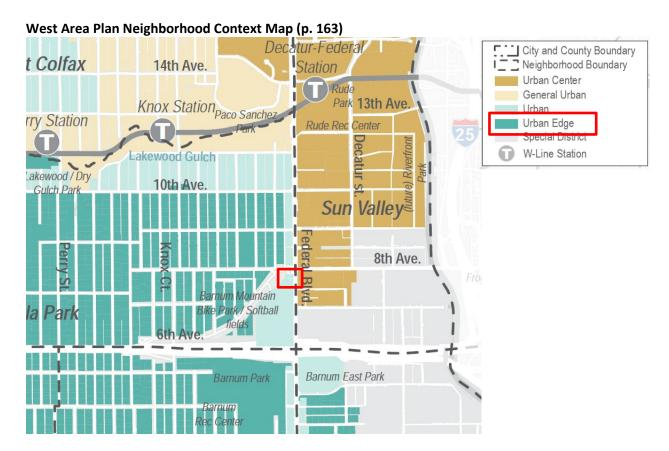
As stated earlier in this report, the applicant has signed an affordable housing plan concurrent with the rezoning. The AHP will help to mitigate displacement in this area by providing income-restricted housing. While rezoning alone is not consistent with adopted plans until further stabilization programs, tools and regulatory changes are in place, the rezoning together with the concurrent AHP are consistent with *Blueprint Denver*.

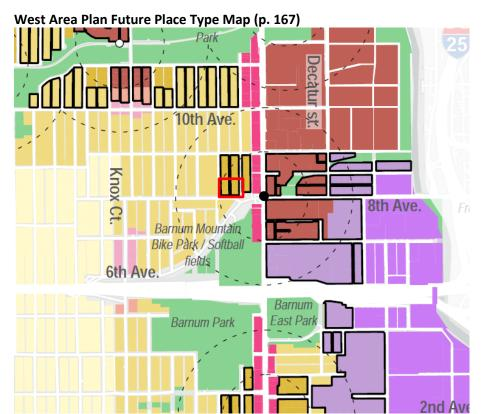
Because the data available to measure the equity concepts is not available at the parcel-level scale, and they are intended to show patterns across large areas, they cannot be effectively applied to small-scale rezonings. (p. 67)" However, smaller rezonings can still implement policies and strategies related to equity. This small-scale rezoning supports elements of Land Use & Built Form: Housing Policy 02, "Diversify housing options by exploring opportunities to integrate missing middle housing into low and low-medium residential areas (p. 82)," by improving access to the supply of diverse housing options.

This rezoning supports the city's goals to reduce climate impacts by enabling additional housing on a vacant lot where infrastructure already exists. Because many transportation options are available neary, these areas are less auto-dependent, which can reduce greenhouse gas emissions from transportation.. This energy efficiency will advance Denver's goals to reduce greenhouse gas emissions from buildings, which contribute to a warming climate.

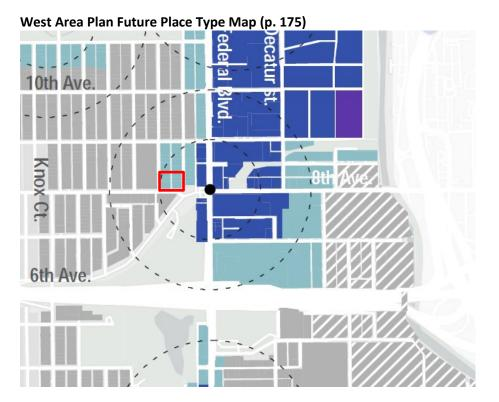
West Area Plan (2023)

The West Area Plan was adopted in March 2023 as part of Community Planning and Development's Neighborhood Planning Initiative. It updated the place, neighborhood context and growth strategy guidance in Blueprint Denver. In the West Area Plan, the subject property is within the Urban Edge Neighborhood Context and in the Future Place Map is classified as High-Medium Residential, which is described as a "combination of mid-scale multi-unit residential building forms containing a mix of neighborhood-serving uses appropriate for collector streets and intersections as well as arterial streets and intersections" (166). The height map recommends heights up to 5 stories.





City and County Boundary Low Residential Low-Medium Residential High-Medium Residential Regional Center Community Center Community Corridor Local Center Local Corridor Value Manufactruing Innovation/Flex Public Park and Open Space Future High-Capacity Transit Station 1/8, 1/4-mile Buffers from High Capacity Transit Station Refinements from Blueprint Map W-Line Station



Up to 2.5 stories
Up to 3 stories
Up to 5 stories
Up to 5 stories
Up to 9 stories
Up to 12 stories
Up to 12 stories
We see Stadium District Master Plan for Recommended Heights that go from 5 stories up to 30 with incentives.
We Heights within the Value Manufacturing Place type are guided by FAR ratio rather than stories. See I-A or I-B zone districts for more details
W-Line Stations
Future High Capacity Transit Station
1/8, 1/4-mile Buffers from High Capacity Transit Station
Base Maximum Building Heights

Base Maximum Bullding Heights
This map shows the maximum building
heights that should be allowed when
Expanding Housing Affordability (EHA)
height incentives are not applied."

The proposed rezoning is consistent with the neighborhood context, place, and height guidance in the plan as it would allow for a mix of residential forms and neighborhood-serving commercial uses in buildings up to 3 stories in height in the Urban Edge neighborhood context in the Denver Zoning Code.

Additional West Area Plan Priorities

The plan highlights a series of community priorities related to quality of life, food access and housing affordability. Community feedback during the West Area planning process highlights a strong desire for affordable housing options for residents who want to stay in their neighborhood. The plan addresses these issues through strategies to advance equitable housing options, retain residents, and improve quality of life. The following language provides guidance on rezonings in the plan area: "Some of the zoning recommendations in this plan are intended to be implemented legislatively (i.e., initiated by the city) either through citywide processes or area-specific text amendments, instead of through applicant-driven rezonings (e.g., see Policy B-2 (P. 272) . . . Therefore, requests for one-off applicant-driven rezonings should be evaluated to determine if they are better suited as part of a legislative rezoning effort to more effectively advance the vision and recommendations of the plan" p. 14.

The following provides context from community outreach that speaks to a clear need to deploy strategies that counter gentrification and displacement.

- Plan What We've Heard HOUSING: "A desire for more affordable housing options.... Current housing trends are out of reach for working class families and seniors ... A desire for strategies to counter gentrification and displacement." (p. 8)
- West Area Today "The West Area is a vibrant and innovative community today. But the years
 of disinvestment, historic redlining practices and impacts of infrastructure decisions continue to
 create barriers between neighborhoods, affect economic conditions and isolate sections of the
 community today. The West Area Plan addresses the inequities and impacts of historical
 decisions by identifying equitable investment opportunities and future projects that help retain
 residents, improve quality of life, enhance mobility solutions and reflect neighborhood values
 and culture for years to come." (p. 23)

The West Area Plan also contains specific recommendations for housing affordability, including examples of tools that can help to ensure affordability for existing residents:

- Recommendations, Policy E.1 Preserve existing housing affordability and housing quality (p. 211)
 - A. B. Preserve naturally occurring affordable housing, particularly in areas close to transit and in areas vulnerable to displacement, through existing and new tools such as:
 - Incentive programs for owners and landlords that provide financing for rehabilitation of small multi-unit properties and homes in exchange for affordability commitments.
 - 2. Partnering with existing cooperatives and other community-based organizations to assist tenants with acquiring and transforming housing into cooperative housing.
 - 3. Partnerships between the city, land trusts, non-profit organizations, and residents to develop new financial and/or regulatory tools.

- Recommendations, Policy E.2 Explore strategies so affordable housing is available everywhere
 by implementing approaches that promote a diversity of affordable housing options within all
 neighborhoods and new development.
 - A. Ensure the value of increased development potential is shared within communities through the provision of on-site affordable housing, a diversity of housing types and elements that promote complete neighborhoods.

Implementing the full intent of the plan requires strategies and programs, such as those referenced above in Policy E.1, to ensure that investment and redevelopment in the area is paired with tools to stabilize existing residents. The applicant has signed a concurrent affordable housing plan that commits to income-restricted housing on the subject site. The AHP puts a tool in place that addresses the plan guidance to mitigate displacement and ensure affordability with new development. The rezoning, with the concurrent AHP, is consistent with this *West Area Plan* guidance.

2. Public Interest

The proposed official map amendment with the concurrent affordable housing plan furthers the public interest through implementation of the city's adopted land use plan and facilitating affordable housing options.

3. Consistency with Neighborhood Context Description, Zone District Purpose and Intent Statements

The proposed E-RX-3 zone district is within the Urban Edge Neighborhood Context. The neighborhood context generally consists of a "primarily single-unit and two-unit residential uses. Small-scale multi-unit residential uses and commercial areas are typically embedded in residential areas...Multi-unit building forms are typically the Row House, Garden Court, Town House or Apartment building forms embedded with other residential uses. Multi-unit residential and commercial uses are located along local streets, arterials, and main streets...The Urban Edge Neighborhood Context consists of a regular pattern of block shapes surrounded by orthogonal streets within a grid or modified grid...Block sizes and shapes are consistent and include attached, detached and non-existent sidewalks, tree lawns where provided for by detached sidewalks, street and surface parking, and landscaping in the front setback...The Urban Edge Neighborhood Context is characterized by low scale buildings except for some mid- rise commercial and mixed use structures, particularly at nodes or along arterial streets. There is reliance on the automobile with some pedestrian and bicycle activity and low to medium level of access to the multi-modal transportation system. (DZC 4.1-4.5)

According to DZC Section 4.2.5.1, General Purpose, the intent of the residential mixed use zone districts is to "promote safe, active, and pedestrian scaled, diverse areas through the use of building forms that clearly define and activate the public realm."

The specific intent of the E-RX-3 zone district "applies to residentially-dominated areas served primarily by local or collector streets where a building scale of 1 to 3 stories is desired." (DZC Section 4.2.5.2.A). Therefore, the proposed rezoning of E-RX-3 meets the criteria of the Denver Zoning Code context description, purpose, and intent statements.

Attachments

- 1. Application
- 2. Public Comments to date (those not included in application)
- 3. December 18 Planning Board Document of Deliberation