1055 Clermont Street

Request: CMP-H, UO-3 to C-MX-12

Date: 5.21.2024

Presenter: Jason Morrison



Presentation Agenda

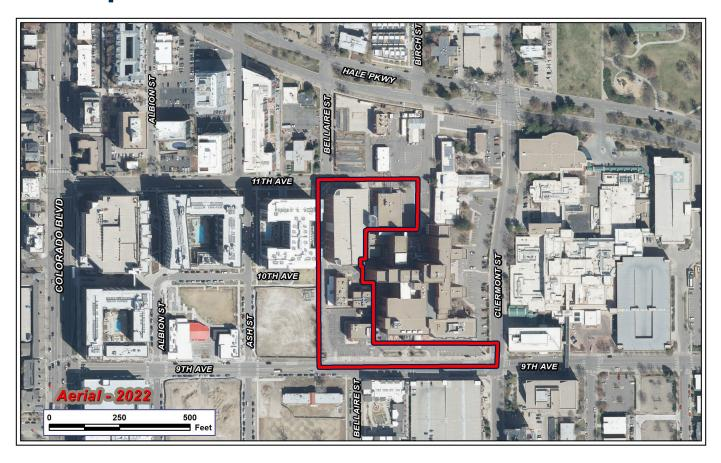
- Request
- Location and Context
- Process
- Review Criteria







Request: from CMP-H, UO-3 to C-MX-12

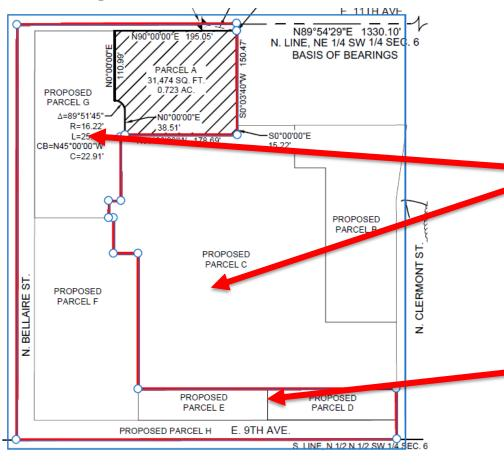


- Property:
 - 4.19 acres
 - Vacant Medical Use
- Rezone from CMP-H,
 UO-3 to C-MX-12
- Requesting rezoning to align with outcome of LDR process and conceptual plan

Reminder: Approval of a rezoning is not approval of a proposed specific development project



Request: from CMP-H, UO-3 to C-MX-12



- Property:
 - The area to be rezoned is a portion of the larger VA Campus
 - The proposed development concept is centered around adaptive reuse of the main hospital building and the preservation of the existing parking structure
 - Four separate parcels supporting potential residential, retail, office, hotel, open space, and parking uses

Reminder: Approval of a rezoning is not approval of a proposed specific development project



Presentation Agenda

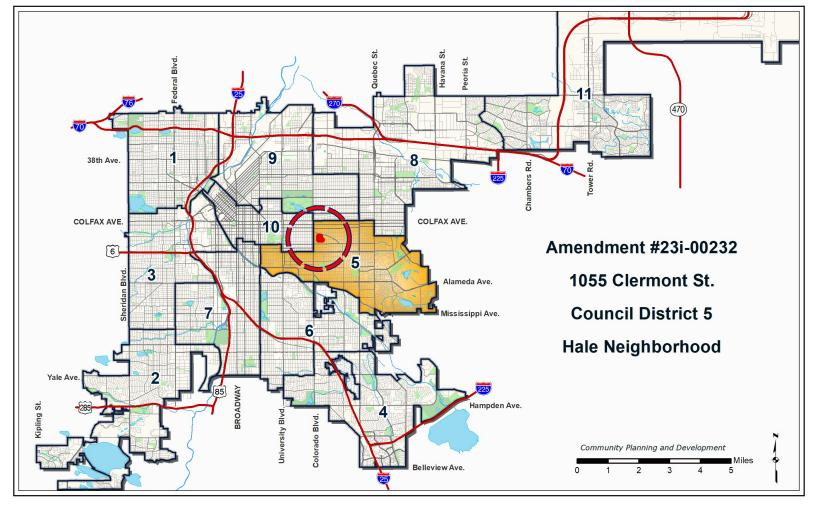
- Request
- Location and Context
- Process
- Review Criteria





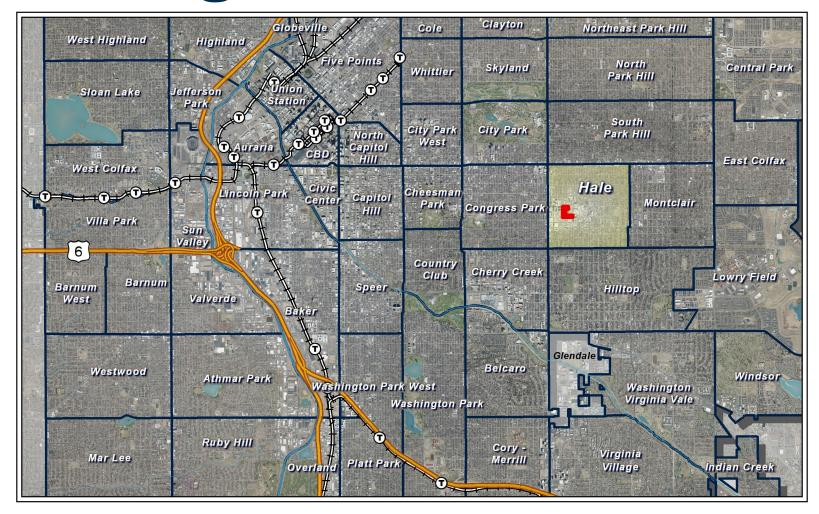


Council District 5 – Councilmember Sawyer



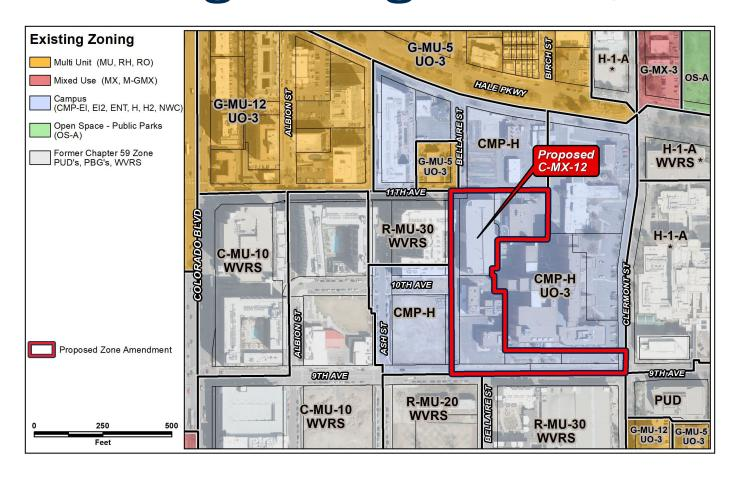


Statistical Neighborhood - Hale





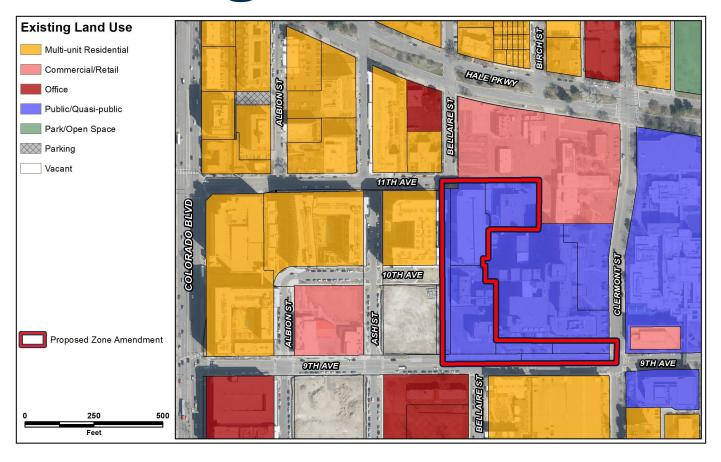
Existing Zoning: CMP-H, UO-3 to C-MX-12



- Campus Healthcare
 District
- Historic Structure Use Overlay
- Proximity to:
 - CMP-H
 - G-MU-5
 - H-1-A
 - R-MU-30 & R-MU-20



Existing Context – Land Use



Public/Quasi Public

Adjacent to:

- Mulit-Unit
- Two-Unit
- Office
- Public/Quasi Public



Existing Context – Land Use



Large Development Review

- The site is subject to a recently approved Large
 Development Framework that includes a concept plan
 describing the proposed land uses, and open space
 and circulation networks
- Factors of determination:
 - Gross Land Area
 - Infrastructure Improvements
 - Area Plan Guidance



Agenda

- Request
- Location and Context
- Process
- Review Criteria





Process

- Informational Notice: 3/12/2024
- Planning Board Notice: 4/16/2024
- Planning Board Public Hearing: 5/1/2024
- LUTI Committee: 5/21/2024
- City Council Public Hearing: 7/8/2024



Public Comments

- Extensive public outreach during the Large Development Review Process, including a Community Information Meeting
- No additional public comment
- Planning Board held a hearing on this item on 5/1/2024
- The board voted unanimously to recommend approval



Presentation Agenda

- Request
- Location and Context
- Process
- Review Criteria





- 1. Consistency with Adopted Plans
- 2. Uniformity of District Regulations
- 3. Further Public Health, Safety and Welfare
- 4. Justifying Circumstances
- 5. Consistency with Neighborhood Context, Zone District Purpose and Intent



- 1. Consistency with Adopted Plans
 - Comprehensive Plan 2040
 - Blueprint Denver (2019)
 - East Area Plan (2020)
- 2. Uniformity of District Regulations
- 3. Further Public Health, Safety and Welfare
- 4. Justifying Circumstances
- 5. Consistency with Neighborhood Context, Zone District Purpose and Intent



Comprehensive Plan 2040

Comprehensive Plan 2040

- Environmentally Resilient Goal 8, Strategy A- Promote infill development where infrastructure and services are already in place (p.54).
- Environmentally Resilient Goal 8, Strategy B- Encourage mixed-use communities where residents can live, work and play in their own neighborhoods (p. 54).
- Strong and Authentic Neighborhoods Goal 1, Strategy D Encourage quality infill development that is consistent with the surrounding neighborhoods and offers opportunities for increased amenities (p. 34).
- Strong and Authentic Neighborhoods Goal 1, Strategy A Build a network of well connected, vibrant, mixed-use centers and corridors (p. 34).



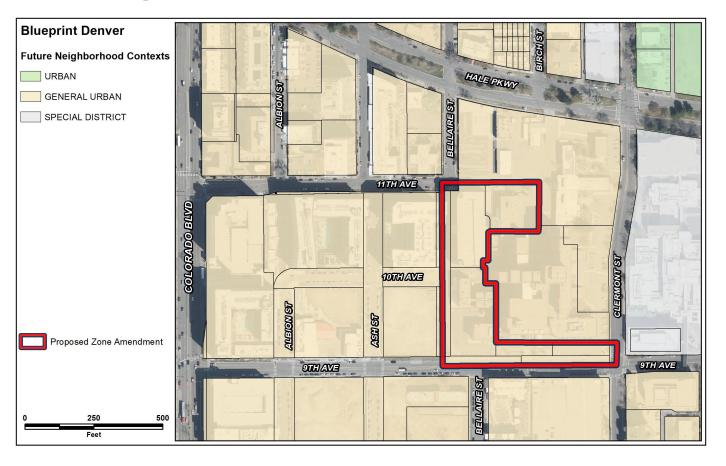




- 1. Consistency with Adopted Plans
 - Comprehensive Plan 2040
 - Blueprint Denver (2019)
 - East Area Plan (2020)
- 2. Uniformity of District Regulations
- 3. Further Public Health, Safety and Welfare
- 4. Justifying Circumstances
- 5. Consistency with Neighborhood Context, Zone District Purpose and Intent



Blueprint Denver 2019

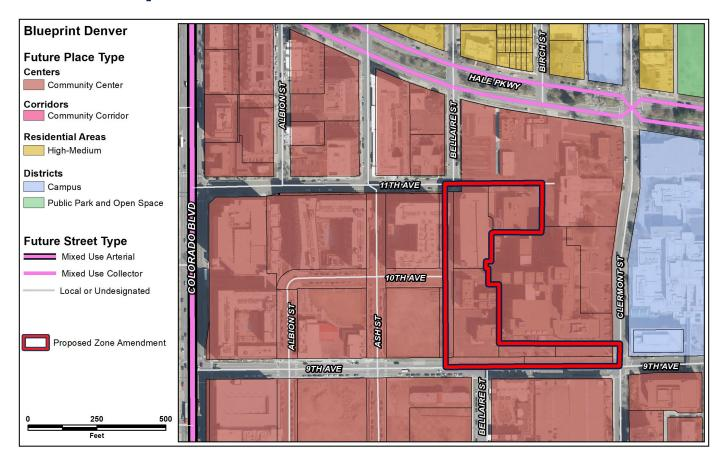


General Urban

- Low to mid-scale multiunit buildings with some single and two-unit residential, commercial and embedded mixed-use
- C-MX-12 zone district would allow a mid-scale multi-unit residential building with ground floor commercial uses



Blueprint Denver 2019



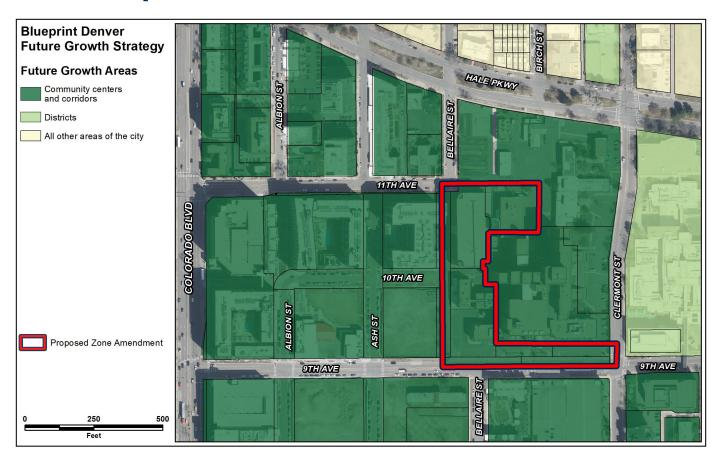
Community Center

- Mix of office, commercial and residential uses where "buildings are larger in scale than local centers and orient to the street or other public places
- C-MX-12 zone district
 provides for a mix of uses
 and stringent building form
 standards that create an
 active street level presence

Evaluation is based on the proposed zone district is consistent with the Future Street Classification, not to assess the traffic impacts of a specific development proposal.



Blueprint Denver 2019



- Community Center and Corridors
 - Anticipated to see around 50% of new housing growth and 20% of new employment growth by 2040
 - C-MX-12 will focus an appropriate intensity of mixed-use growth to a Community Center

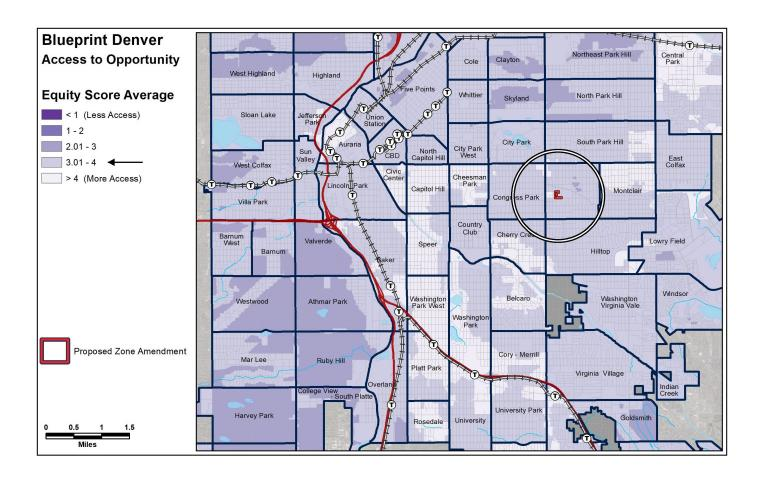


Blueprint Denver Contains Three Major Equity Concepts

 Integrating these concepts into planning and implementation will help to create a more equitable Denver.

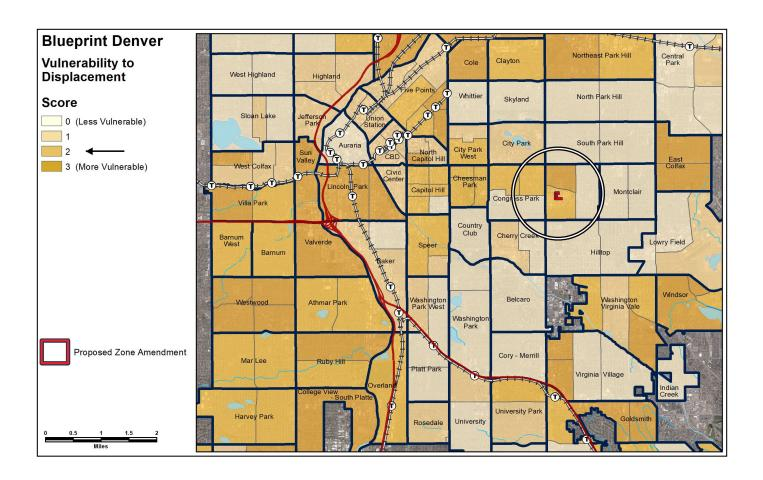






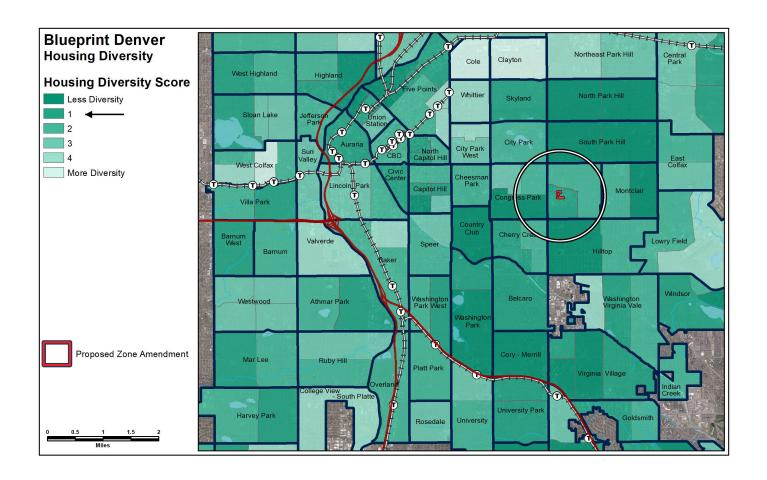
- Relatively High Access to Opportunity
 - Moderate score when it comes to access to centers and corridors, including a score of zero for access to transit
 - C-MX-12 will enable a greater mix of residential, retail, commercial, and pedestrian-oriented uses within close proximity to transit
 - Colorado Boulevard BRT





- Moderate Vulnerability to Displacement
 - Low educational attainment
 - Commitment to providing on-site programming related to employment and training opportunities
 - Provision of incomerestricted housing





- Below-Average Housing Diversity
 - C-MX-12 will increase the diversity of housing options in the area
 - Applicant has also committed to providing a variety of bedroom counts and sizes



Blueprint Denver – Additional Recommendations

- Redevelopment of institutional sites
 - Land Use and Built Form: General Policy 6, Strategy B
 - Land Use and Built Form: General Policy 6, Strategy C

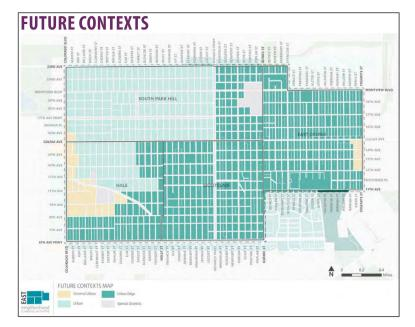


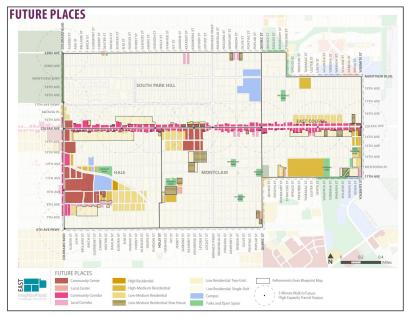
East Area Plan - General Recommendations


- Veteran's Administration and Hale Neighborhood
 - Ensure compatible development on institutional sites within neighborhoods
 - Create new affordable housing with access to transit and amenities
 - Create new community open space, parks and recreation facilities



East Area Plan - General Recommendations







General Urban

Community Center

12 story maximum height



- 1.Consistency with Adopted Plans
- 2. Uniformity of District Regulations
- 3. Further Public Health, Safety and Welfare
- 4. Justifying Circumstances
- 5. Consistency with Neighborhood Context, Zone District Purpose and Intent



- 1. Consistency with Adopted Plans
- 2. Uniformity of District Regulations
- 3. Further Public Health, Safety and Welfare
- 4. Justifying Circumstances
 - Changed or changing conditions in a particular area, or in the city generally
 - 5. Consistency with Neighborhood Context, Zone District Purpose and Intent



- 1.Consistency with Adopted Plans
- 2. Uniformity of District Regulations
- 3. Further Public Health, Safety and Welfare
- 4. Justifying Circumstances
- 5. Consistency with Neighborhood Context, Zone District Purpose and Intent



CPD Recommendation

- CPD recommends **APPROVAL** based on finding all review criteria have been met
- 1. Consistency with Adopted Plans
- 2. Uniformity of District Regulations
- 3. Further Public Health, Safety and Welfare
- 4. Justifying Circumstances
- 5. Consistency with Neighborhood Context, Zone District Purpose and Intent

