Community Planning and Development

Planning Services



201 W. Colfax Ave., Dept. 205 Denver, CO 80202 p: 720.865.2915 f: 720.865.3052 www.denvergov.org/CPD

TO: Denver City Council

FROM: Francisca Penafiel, Associate City Planner

DATE: November 24, 2021

RE: Official Zoning Map Amendment Application #2021I-00145

Staff Report and Recommendation

Based on the criteria for review in the Denver Zoning Code, Staff recommends approval for Application #2021I-00145.

Request for Rezoning

Address: 4301 West 35th Avenue

Neighborhood/Council District: West Highland / Council District 1 – Amanda Sandoval RNOs: Denver for all, Inc., Inter-Neighborhood Cooperation (INC),

West Highland Neighborhood Association, District 1

Neighborhood Coalition

Area of Property: 5,000 square feet or 0.11 acres

Current Zoning: U-SU-B Proposed Zoning: U-SU-B1

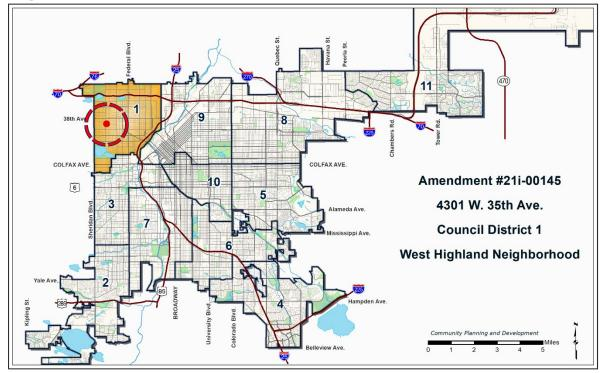
Property Owner(s): Molly W Neill Revocable Trust

Owner Representative: Andrew Neill

Summary of Rezoning Request

- The subject property contains a single-unit home built in 1906 located at the corner of North Stuart Street and West 35th Avenue.
- The property owner is proposing to rezone the property to allow an accessory dwelling unit.
- The proposed U-SU-B1, <u>U</u>rban, <u>Single-U</u>nit, <u>B1</u> (4,500 square feet minimum zone lot size allowing accessory dwelling units (ADUs)), zone district is intended for use in the Urban Neighborhood Context which is characterized by single-unit and two-unit uses. Single-unit residential uses are typically located along local and arterial streets and structures are usually the Urban House building form. The maximum height of the Urban House building form is 30 to 35 feet for the front 65% of the zone lot, 17 to 19 feet in the rear 35% of the zone lot. The Detached Accessory Dwelling Unit form can be a maximum height of 24 feet. Further details of the requested zone district can be found in the proposed zone district section of the staff report (below) and in Article 5 of the Denver Zoning Code (DZC).

City Location



Neighborhood Location - West Highland



1. Existing Context

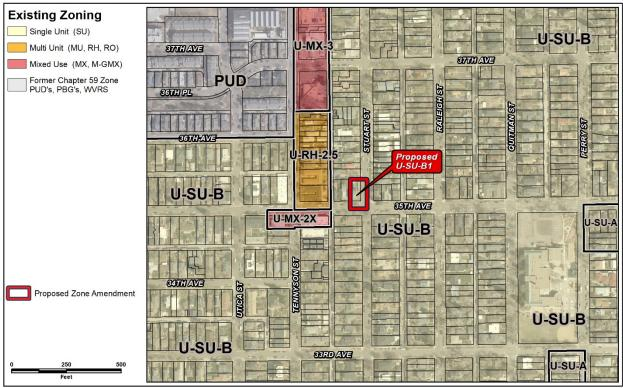


The subject property is in the West Highland statistical neighborhood, which is characterized mostly by single-unit and two-unit residential uses with some multi-unit residential and commercial/retail uses along West 38th Avenue and North Tennyson Street. Generally, there is a pattern of rectangular blocks in a street grid pattern with alley access. Edison Elementary School is two blocks southeast and is the elementary school that serves the neighborhood. The subject property is within walking distance to West 38th Avenue, a commercial corridor where RTD bus route 38 runs east-west. West 35th Avenue is designated as a neighborhood bikeway.

The following table summarizes the existing context proximate to the subject site:

	Existing Zoning	Existing Land Use	Existing Building Form/Scale	Existing Block, Lot, Street Pattern
Site	U-SU-B	Single-unit Residential	2-story brick four square house with detached garage with access on North Stuart Street	Generally regular grid of streets;
North	U-SU-B	Single-unit Residential	1-story bungalow with very deep front setback	Block sizes and shapes are consistent and rectangular. Detached
South	U-SU-B	Single-unit Residential	1-story brick bungalow with detached garage	sidewalks with tree lawns and existing
East	U-SU-B	Single-unit Residential	2-story house with attached carport on North Stuart Street	alleys. Garages and on- street vehicle parking.
West	U-SU-B	Two-unit Residential	1.5 story brick bungalow with gravel driveway on West 35 th Avenue	

2. Existing Zoning



The U-SU-B zone district is a single-unit district allowing only the Urban House primary building form on a minimum zone lot of 4,500 square feet. The maximum allowed height is 2.5 stories or 30 to 35 feet in the front 65% of the zone lot, 1 story and 17 to 19 feet in the rear 35% of the zone lot. It allows two accessory structure forms: Detached Garage and Other Detached Accessory Structure with a maximum height of 15 to 17 feet. The intent of the zone district is to promote and protect residential neighborhoods within the character of the Urban Neighborhood Context.

3. Existing Land Use Map



4. Existing Building Form and Scale (all images from Google Maps)



View of the subject property, looking north.



View of the properties to the west, looking north.



View of the property to the east (across North Stuart Street), looking north.



View of the property to the north, looking west.



View of the property to the south (across West 35th Avenue), looking south.

Proposed Zoning

U-SU-B1 is a single unit zone district with a minimum zone lot of 4,500 square feet that allows only an Urban House primary building form. A variety of residential and civic uses are permitted as primary uses in the U-SU-B1 district. Compared to the U-SU-B district, U-SU-B1 introduces the accessory dwelling unit use and Detached Accessory Dwelling Unit (DADU) building form. The Detached Accessory Dwelling Unit building form has a maximum height of 1.5 stories or 24 feet. A bulk plane that raises 10 feet vertically from the side interior or side street zone lot line, then slopes 45 degrees also applies to the DADU building form. This form also allows an exemption from the 37.5% building coverage standard allowing the lesser of 50% or 500 square feet. For zone lots smaller than 6,000 square feet, the ADU building footprint may be a maximum of 650 square feet.

The primary building forms allowed in the existing zone district and the proposed zone district are summarized below.

Design Standards	U-SU-B (Existing)	U-SU-B1 (Proposed)
Primary Building Forms Allowed	Urban House	Urban House
Maximum Height in Stories/Feet,	2.5 stories / 30 feet	2.5 stories / 30 feet
Front 65% of Zone Lot*		
Maximum Height in Stories/Feet, Rear	1 story / 17 feet	1 story / 17 feet
35% of Zone Lot*		
DADU Maximum Height in	DADUs not permitted	1.5 stories / 24 feet
Stories/Feet		
Zone Lot (Min.)	4,500 square feet	4,500 square feet
Zone Lot Width (Min.)	37.5 feet	37.5 feet
Primary Street Block Sensitive Setback	Yes / 20 feet	Yes / 20 feet
Required / If not		
Side Street Setback (Min.)*	5 feet	5 feet
Side Interior Setback (Min.)*	5 feet	5 feet
Rear Alley / No Alley	12 feet / 20 feet	12 feet / 20 feet
Building Coverage per Zone Lot	37.5 %	37.5%
including all accessory structures		
(Max.), not including exceptions		
Detached Accessory Building Forms	Detached Garage, Other	Detached Accessory Dwelling
Allowed	Detached Accessory	Unit, Detached Garage, Other
	Structures	Detached Accessory
		Structures

^{*}Based on subject property width of 50 feet

Summary of City Agency Referral Comments

As part of the DZC review process, the rezoning application is referred to potentially affected city agencies and departments for comment. A summary of agency referral responses follows:

Assessor: Approved – No Response.

Asset Management: Approved – No Comments.

Development Services - Fire: Approved – No Response.

Denver Public Schools: Approved – No Response.

Development Services - Project Coordination: Approved – No Comments.

Development Services - Transportation: Approved – No Response.

Development Services - Wastewater: Approved – See Comments Below.

There is no objection to the rezone. Upon rezoning applicant will need to obtain a building permit. Independent sanitary service lines may be required, historical drainage paths must be maintained. Existing sanitary service line routing is unclear, but there is no adjacent public sanitary main to serve the ADU.

Approval of this rezone on behalf of Wastewater does not state, or imply, public storm/sanitary infrastructure can, or cannot, support the proposed zoning. Commitment to serve proposed structure will be based on permit issuance.

Parks and Recreation: Approved – No Comments.

Public Health and Environment: Approved – No Response.

Public Works – City Surveyor: Approved – No Comments

Public Review Process

Date

CPD informational notice of receipt of the rezoning application to all affected members of City Council, registered neighborhood organizations, and property owners:	08/18/2021
Property legally posted for a period of 15 days and CPD written notice of the Planning Board public hearing sent to all affected members of City Council, registered neighborhood organizations, and property owners:	09/21/2021
Planning Board public hearing: (Recommended for approval on consent agenda)	10/06/2021
CPD written notice of the Land Use, Transportation and Infrastructure Committee meeting sent to all affected members of City Council and registered neighborhood organizations, at least ten working days before the meeting:	09/28/2021
Land Use, Transportation and Infrastructure Committee of the City Council:	10/12/2021
Property legally posted for a period of 21 days and CPD notice of the City Council public hearing sent to all affected members of City Council and registered neighborhood organizations:	11/08/2021
City Council Public Hearing:	11/29/2021

o Registered Neighborhood Organizations (RNOs)

 To date, staff has not received comment letters from Registered Neighborhood Organizations.

Other Public Comment

• To date, staff has not received letters from the public.

Criteria for Review / Staff Evaluation

The criteria for review of this rezoning application are found in DZC, Sections 12.4.10.7 and 12.4.10.8, as follows:

DZC Section 12.4.10.7

- 1. Consistency with Adopted Plans
- 2. Uniformity of District Regulations and Restrictions
- 3. Public Health, Safety and General Welfare

DZC Section 12.4.10.8

- 1. Justifying Circumstances
- Consistency with Neighborhood Context Description, Zone District Purpose and Intent Statements

1. Consistency with Adopted Plans

The following adopted plans apply to this application:

- Denver Comprehensive Plan 2040 (2019)
- Blueprint Denver (2019)

Denver Comprehensive Plan 2040

The proposed rezoning is consistent with many of the adopted *Denver Comprehensive Plan 2040* strategies, including:

• Equitable, Affordable and Inclusive Goal 2, Strategy A – *Create a greater mix of housing options in every neighborhood for all individuals and families* (p. 28).

U-SU-B1 allows for an additional dwelling unit that is accessory to the primary single-unit dwelling use and introduces a new housing type to a largely single-unit neighborhood. Accessory dwelling units can provide housing for individuals or families with different incomes, ages, and needs compatible with the single-unit homes that currently dominate the West Highland neighborhood.

• Strong and Authentic Neighborhoods Goal 1, Strategy B – Ensure neighborhoods offer a mix of housing types and services for a diverse population (p. 34).

The proposed rezoning would allow infill development appropriate for the surrounding neighborhood that broadens the range of housing types available.

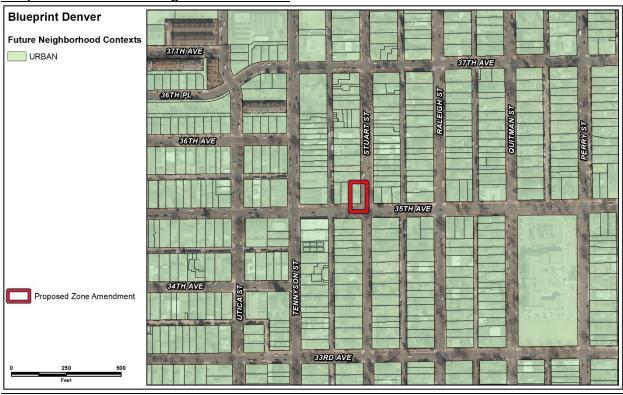
• Environmentally Resilient Goal 8, Strategy A – *Promote infill development where infrastructure and services are already in place* (p. 54).

The proposed map amendment will allow an additional housing unit on the site of an existing home where infrastructure and services such as water, stormwater, and streets already exist. This allows Denver to grow responsibly and promotes land conservation.

Blueprint Denver

Blueprint Denver was adopted in 2019 as a supplement to Comprehensive Plan 2040 and establishes an integrated framework for the city's land use and transportation decisions. Blueprint Denver identifies the subject property as part of a Low Residential place within the Urban Neighborhood Context and provides guidance on the future growth strategy for the city.

Blueprint Denver Future Neighborhood Context



In *Blueprint Denver*, future neighborhood contexts are used to help understand differences between land use, built form, and mobility at a high scale, between neighborhoods. The subject site is shown on the context map as Urban neighborhood context, the description of which is used to guide appropriate zone districts (p. 66). The Urban neighborhood context is described as containing "small multi-unit residential and low-intensity mixed-use buildings typically embedded in single-unit and two-unit residential areas" with grid block patterns and alley access (p. 222). U-SU-B1 is a zone district within the Urban neighborhood context and is "intended to promote and protect residential neighborhoods within the character of the Urban Neighborhood Context" and "the building form standards, design standards and uses work together to promote desirable residential areas" (DZC 5.2.2.1). U-SU-B1 is consistent with the Blueprint future neighborhood context of Urban because it will promote the residential character by allowing single-unit residential uses with a low-scale accessory dwelling unit that will be compatible with the existing residential area.

Blueprint Denver Future Places

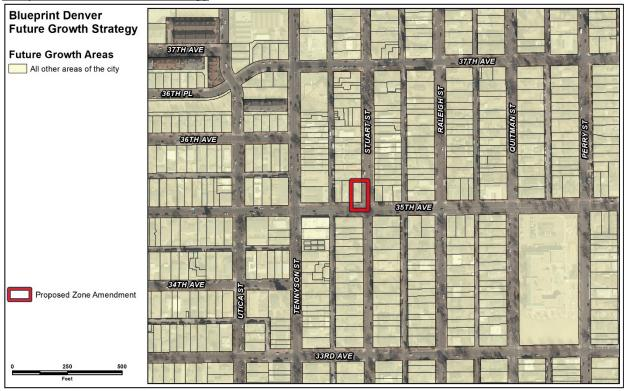


The subject site is designated within a Low Residential future place type on the *Blueprint Denver* Future Places map. This place type is "predominately single- and two-unit uses on smaller lots. Accessory dwelling units and duplexes are appropriate and can be thoughtfully integrated where compatible," and "building heights are generally up to 2.5 stories in height" (p. 230). U-SU-B1 is a single-unit residential zone district that allows for an additional dwelling unit accessory to an established single-unit home, which is consistent with the Low Residential future place type description. It allows the Urban House building form, which has a maximum height of 2.5 stories, also consistent with the future places map.

Blueprint Denver Street Types

In *Blueprint Denver*, street types work together with the future place to evaluate the appropriateness of the intensity of the adjacent development (p. 67). *Blueprint Denver* classifies West 35th Avenue and North Stuart Street as Local or Undesignated Future Street Type, which "can vary in their land uses and are found in all neighborhood contexts. They are most often characterized by residential uses." (p. 161). The proposed U-SU-B1 district is consistent with this description because it allows for residential and some civic uses.

Blueprint Denver Growth Strategy



Blueprint Denver's growth strategy map is a version of the future places map, showing the aspiration for distributing future growth in Denver (p. 51). The subject property is part of the "All other areas of the city" growth area. These areas anticipate experiencing around 20% of new housing growth and 10% of new employment growth by 2040 (p. 51). This growth area is "mostly residential areas with embedded local centers and corridors, take a smaller amount of growth intended to strengthen the existing character of our neighborhoods" (p. 49). The proposed map amendment to U-SU-B1 will allow low-intensity growth to the number of households in this area by allowing an accessory dwelling unit.

Blueprint Denver Strategies

Blueprint Denver provides additional recommendations related to rezoning to allow for ADUs.

Policy 4 Strategy E - A citywide approach to enable ADUs is preferred. Until a holistic approach is in place, individual rezonings to enable ADUs in all residential areas, specifically where proximate to transit, are appropriate. Unless there is a neighborhood plan supporting ADUs, rezonings should be small in area in order to minimize impacts to the surrounding residential area (p. 84). In this case, the requested rezoning is a single lot in a residential area within a few blocks of two bus routes. This rezoning to an ADU zone district will have minimal impacts on the surrounding neighborhood and is consistent with Blueprint recommendations.

2. Uniformity of District Regulations and Restrictions

The proposed rezoning to U-SU-B1 will result in the uniform application of zone district building form, use and design regulations.

3. Public Health, Safety and General Welfare

The proposed official map amendment furthers the public health, safety, and general welfare of the city through implementation of the city's adopted land use plan which recommends "the expansion of accessory dwelling units throughout all residential areas" (p. 84). The proposed rezoning would also provide the benefit of an additional housing unit that is compatibly integrated into the surrounding neighborhood.

4. Justifying Circumstance

The application identifies the adoption of *Blueprint Denver* as the Justifying Circumstance under DZC Section 12.4.10.8.A.4, "Since the date of the approval of the existing Zone District, there has been a change to such as degree that the proposed rezoning is in the public interest. Such a change may include: Changed or changing conditions in a particular area, or in the city generally; or a city adopted plan; or that the city adopted the Denver Zoning Code and the property retained Former Chapter 59 zoning."

As discussed above, *Blueprint Denver* specifically recommends the city diversify housing choice through the expansion of accessory dwelling units throughout all residential areas. The plan was adopted after the date of approval of the existing zone district. Therefore, this is an appropriate justifying circumstance for the proposed rezoning.

5. Consistency with Neighborhood Context Description, Zone District Purpose and Intent Statements

The requested U-SU-B1 zone district is within the Urban Neighborhood Context. The neighborhood context is "primarily characterized by single-unit and two-unit residential uses" and "single-unit residential structures are typically the Urban House building form" (DZC, Division 5.1). These areas consist of "regular pattern of block shapes" and "a consistent presence of alleys" (DZC, Division 5.1). The West Highland neighborhood consists of mostly single and two-unit residential uses in rectangular blocks with alley access. The proposed rezoning to U-SU-B1 is consistent with the neighborhood context description.

The general purpose of residential zone districts in this context is to promote and protect residential neighborhoods within the character of the Urban Neighborhood Context (DZC Section 5.2.2.1). The building form standards, design standards, and uses work together to promote desirable residential areas. Common residential characteristics are recognized but variation is accommodated. The proposed U-SU-B1 district is consistent with the context description and the zone district general purpose because it will help preserve the existing single-unit use, form, and streetscape of the immediate area while allowing a small-scale ADU in the rear yard.

The specific intent of the U-SU-B1 zone district is "a single unit district allowing urban houses and detached accessory dwelling units with a minimum zone lot area of 4,500 square feet. Blocks typically have a consistent pattern of 37.5-foot-wide lots. Setbacks and lot coverage standards accommodate front and side yards similar to U-SU-B but allowing a detached accessory dwelling unit building form in the rear yard" (DZC 5.2.2.2.H.) The subject site is in an area where Urban houses and 37.5-foot wide lots are common. The site at 4301 West 35th Avenue is 5,000 square feet with a width of 50 feet. The adopted plan direction recommends allowing detached accessory dwelling units. Therefore, rezoning this site would be consistent with the specific intent of the zone district.

Attachments

1. Application



REZONING GUIDE

ADU Rezoning Application Page 1 of 4

Accessory Dwelling Unit Zone Map Amendment (Rezoning) - Application

PROPERTY OWNER INFORMATION*					PROPERTY OWNER(S) REPRESENTATIVE**		
☐ CHECK IF POINT OF	CONTACT FOR APPLICATION				X CHECK IF POINT O	F CONTACT FOR APPLICATION	
Property Owner Name	Molly W Neill Revocable Trust			Representative Name	Andrew Neill		
Address	4301 W 35th Ave				Address	4301 W 35th Ave	
City, State, Zip	Denver, CO, 80212				City, State, Zip	Denver, CO, 80212	
Telephone	214-282-2442				Telephone	214-282-2442	
Email	a.neill.home@gmail.com				Email	a.neill.home@gmail.com	
by owners (or authorized re	nendment applications must be epresentatives) of at least 51% o ct to the rezoning. See page 4.	e initi of the	ated total		**Property owner shall p sentative to act on his/h	provide a written letter authorizing the repre- er behalf.	
SUBJECT PROPERTY	INFORMATION						
Location (address):		43	4301 W 35th Ave				
Assessor's Parcel Numbers:		02	301-0	9-0	014-000		
Area in Acres or Square Fee	et:	5,0	000 sq	ft	(aprox11 acres)		
Current Zone District(s):		U-	U-SU-B				
PROPOSAL							
Proposed Zone District:		U-	SU-B	1			
PRE-APPLICATION I	NFORMATION						
Did you have a pre-application meeting with Development Services Residential Team?					es, state the meeting da o, describe why not	7/6/21	
Did you contact the City Council District Office regarding this application ?					es, state date and meth o, describe why not (in		

Return completed form to rezoning@denvergov.org

Last updated: November 10, 2020

201 W. Colfax Ave., Dept. 205

Denver, CO 80202
720-865-2974 • rezoning@denvergov.org



REZONING GUIDE

ADU Rezoning Application Page 2 of 4

REVIEW CRITERIA - AFFIRM THE PROPOSED ADU REZONING COMPLIES WITH THE CRITERIA BELOW BY CHECKING THE BOX NEXT TO EACH CRITERION

Consistency with Adopted Plans: The proposed official map amendment is consistent with the City's adopted plans, or the proposed rezoning is necessary to provide land for a community need that was not anticipated at the time of adoption of the City's Plan.

Denver Comprehensive Plan 2040

The proposed map amendment is consistent with the strategies in the adopted Denver Comprehensive Plan 2040, including:

General Review Criteria: The proposal must comply with all of the general review criteria.

(Check box to the right to affirm)

DZC Sec. 12.4.10.7

• Goal 2, Strategy A. Equitable, Affordable and Inclusive – "Create a greater mix of housing options in every neighborhood for all individuals and families" (p. 28). The proposed zone district allows for an additional dwelling unit that is accessory to the primary single-unit dwelling use. Accessory dwelling units can provide housing for individuals or families with different incomes, ages, and needs compatible with the single-unit neighborhoods.

Goal 8, Strategy A. Environmentally Resilient - "Promote infill development where infrastructure and services are already in place" (p. 54). The proposed map amendment will allow an additional housing unit on the site of an existing home where infrastructure and services such as water, stormwater, and streets already exist. This allows Denver to grow responsibly and promotes land conservation.

Blueprint Denver

The proposed map amendment is consistent with the applicable neighborhood context, places, street type, and strategies in *Blueprint Denver*, including:

• Policy 4, Strategy E - Diversify housing choice through the expansion of accessory dwelling units throughout all residential areas.

Neighborhood/ Small Area Plan (list all, if applicable): _______________________

General Review Criteria: The proposal must comply with all of the general review criteria.

(Check boxes to affirm)

DZC Sec. 12.4.10.7

☐ Uniformity of District Regulations and Restrictions: The proposed official map amendment results in regulations and restrictions that are uniform for each kind of building throughout each district having the same classification and bearing the same symbol or designation on the official map, but the regulations in one district may differ from those in other districts.

Public Health, Safety and General Welfare: The proposed official map amendment furthers the public health, safety, and general welfare of the City.

The proposed map amendment furthers the public health, safety, and general welfare of the city through implementation of the city's adopted plan, including Blueprint Denver which recommends "the expansion of accessory dwelling units throughout all residential areas" (*Blueprint Denver*, p. 84).

Return completed form to rezoning@denvergov.org

Last updated: November 10, 2020

201 W. Colfax Ave., Dept. 205

Denver, CO 80202

720-865-2974 • rezoning@denvergov.org



Additional Review Cri-

teria for Non-Legislative

Rezonings: The proposal must comply with both

of the additional review

(Check boxes to affirm.)

DZC Sec. 12.4.10.8

criteria.

REZONING GUIDE

ADU Rezoning Application Page 3 of 4

☒ Justifying Circumstances - One of the following circumstances exists:

Since the date of the approval of the existing Zone District, there has been a change to such a degree that the proposed rezoning is in the public interest. Such change may include:

- a. Changed or changing conditions in a particular area, or in the city generally; or,
- b. A City adopted plan; or
- c. That the City adopted the Denver Zoning Code and the property retained Former Chapter 59 zoning.

The proposed map amendment application identifies the adoption of *Blueprint Denver* as the Justifying Circumstance. As discussed above, *Blueprint Denver* specifically recommends the city diversify housing choice through the expansion of accessory dwelling units throughout all residential areas. The plan was adopted after the date of approval of the existing zone districts. Therefore, this is an appropriate justifying circumstance for the proposed rezoning.

The proposed official map amendment is consistent with the description of the applicable neighbor-hood context, and with the stated purpose and intent of the proposed Zone District.

The proposed map amendment is consistent with the neighborhood context description, stated purpose and intent of the proposed ______ Zone District.

REQUI	RED	ATTA	CHM	ENTS

Please check boxes below to affirm the following required attachments are submitted with this rezoning application:

- Legal Description of subject property(s). Submit as a separate Microsoft Word document. View guidelines at: https://www.denvergov.org/content/denvergov/en/transportation-infrastructure/programs-services/right-of-way-survey/guidelines-for-land-descriptions.html
 Proof of Ownership Document (e.g. Assessor's record, property deed, etc). Proof of ownership for each property owner signing the appli-
- Proof of Ownership Document (e.g. Assessor's record, property deed, etc). Proof of ownership for each property owner signing the application, such as (a) Assessor's Record, (b) Warranty deed, or (c) Title policy or commitment dated no earlier than 60 days prior to application date. If the owner is a corporate entity, proof of authorization for an individual to sign on behalf of the organization is required. This can include board resolutions authorizing the signer, bylaws, a Statement of Authority, or other legal documents as approved by the City Attorney's Office.

ADDITIONAL ATTACHMENTS (IF APPLICABLE)

Please check boxes identifying additional attachments provided with this application (note that more information may be required. Please confirm with your pre-application/case manager planner prior to submittal.):
 □ Written Narrative Explaining Project □ Site Plan/ Drawings (if available) □ Narrative describing any outreach to City Council office(s), Registered Neighborhood Organizations (RNOs) and surrounding neighbors. □ Written Authorization to Represent Property Owner(s) (if applicable) □ Individual Authorization to Sign on Behalf of a Corporate Entity (e.g. if the deed of the subject property lists an LLC/trust as owner, this is document is required.)
Please list any other additional attachments:

Return completed form to rezoning@denvergov.org

Last updated: November 10, 2020

201 W. Colfax Ave., Dept. 205 Denver, CO 80202

720-865-2974 • rezoning@denvergov.org



REZONING GUIDE

ADU Rezoning Application Page 4 of 4

PROPERTY OWNER OR PROPERTY OWNER(S) REPRESENTATIVE CERTIFICATION

We, the undersigned represent that we are the owner(s) of the property described opposite our names, or have the authorization to sign on behalf of the owner as evidenced by a Power of Attorney or other authorization attached, and that we do hereby request initiation of this application. I hereby certify that, to the best of my knowledge and belief, all information supplied with this application is true and accurate. I understand that without such owner consent, the requested official map amendment action cannot lawfully be accomplished.

Property Owner Name(s) (please type or print legibly)	Property Address City, State, Zip Phone Email	Property Owner In- terest % of the Area of the Zone Lots to Be Rezoned	Please sign below as an indication of your consent to the above certification state- ment	Date	Indicate the type of owner- ship documen- tation provided: (A) Assessor's record, (B) war- ranty deed, (C) title policy or commitment, or (D) other as approved	Has the owner au- thorized a represen- tative in writing? (YES/NO)
EXAMPLE John Alan Smith and Josie Q. Smith	123 Sesame Street Denver, CO 80202 (303) 555-5555 sample@sample.gov	100%	John Wan Smith Jesie O. Smith	01/01/12	(A)	YES
Molly Wigand Neill and Andrew Michael Neill	4301 W. 35th Ave. Denver, CO 80212 214-282-2442 a.neill.home@gmail.com	100%	an	7/11/21	(D)	NO

Return completed form to rezoning@denvergov.org

720-865-2974 • rezoning@denvergov.org

4301 W 35th Avenue Denver, CO 80212

Legal Description:

The East 50 Feet of Lots 25 to 28, Block 1, New Home Subdivision, City and County of Denver, State of Colorado.

4301 W 35TH AVE

NEILL, MOLLY W REVOCABLE TRUST Owner

> 4301 W 35TH AVE DENVER, CO 80212-1750

Schedule Number 02301-09-014-000

Legal Description E 50FT OF L 25 TO 28 INC BLK 1 NEW HOME

Property Type SFR Grade C, D, or E, w/RK

Tax District DENVER

Print Summary

Property Description			
Style:	15: 2 STORY	Building Sqr. Foot:	2243
Bedrooms:	4	Baths Full/Half:	4/1
Effective Year Built:	1906	Basement/Finish:	340/0
Lot Size:	5,000	Zoned As:	U-SU-B

Note: Valuation zoning may be different from City's new zoning code.

Current Year							
Actual Assessed Exempt							
Land	\$399,500	\$28,560	\$0				
Improvements	\$498,900	\$35,670					
Total	\$898,400	\$64,230					

Prior Year			
Actual Assessed Exempt			
Land	\$399,500	\$28,560	\$0
Improvements	\$417,600	\$29,860	
Total	\$817,100	\$58,420	

System Upgrade Underway: Due to a system upgrade this feature is not currently available.

4301 W 35th Ave. Denver, CO 80212

Outreach Narrative

Email correspondence has been sent to City Councilwoman Amanda Sandoval of District 1



Andrew Neill <a.neill.home@gmail.com>

Rezoning Plan

1 message

Andrew Neill <a.neill.home@gmail.com>
To: districtone@denvergov.org

Wed, Jul 7, 2021 at 10:21 AM

Hi Councilwoman Sandoval,

We live at 4301 W 35th and wanted to reach out to let you know we are submitting an application to change our zoning from U-SU-B to U-SU-B1. We are applying for this change to allow us to build a detached accessory dwelling unit. We would like to rebuild our single garage to be a two car garage with an apartment on top of it.

We are currently in the process of gathering all necessary information before submitting the application. Please let us know if you have any questions, comments or concerns.

Thank you, Andrew and Molly Neill

Andrew Neill c: 214-282-2442 a.neill.home@gmail.com

Email correspondence has been sent to the following Registered Neighborhood Organizations (RNOs):

- Inter-neighborhood Cooperation (INC)
- Neighborhood Coalition of Denver
- West Highland Neighborhood Association
- District 1 Neighborhood Coalition, Inc.



Submission Confirmation

1 message

Inter-Neighborhood Cooperation <wordpress@denverinc.org>

Wed, Jul 7, 2021 at 10:30 AM

To: a.neill.home@gmail.com

Name: Andrew Neill

Email: a.neill.home@gmail.com

Message: Hello Inter-Neighborhood Cooperation,

We live at 4301 W 35th and wanted to reach out to let you know we are submitting an application to change our zoning from U-SU-B to U-SU-B1. We are applying for this change to allow us to build a detached accessory dwelling unit. We would like to rebuild our single garage to be a two car garage with an apartment on top of it.

We are currently in the process of gathering all necessary information before submitting the application. Please let us know if you have any questions, comments or concerns.

Thank you, Andrew and Molly Neill

Andrew Neill c: 214-282-2442 a.neill.home@gmail.com



Andrew Neill <a.neill.home@gmail.com>

Zoning Change Notice

1 message

Andrew Neill <a.neill.home@gmail.com>
To: neighborhoodcoalitionsofdenver@gmail.com

Wed, Jul 7, 2021 at 10:21 AM

Hi Neighborhood Coalition of Denver,

We live at 4301 W 35th and wanted to reach out to let you know we are submitting an application to change our zoning from U-SU-B to U-SU-B1. We are applying for this change to allow us to build a detached accessory dwelling unit. We would like to rebuild our single garage to be a two car garage with an apartment on top of it.

We are currently in the process of gathering all necessary information before submitting the application. Please let us know if you have any questions, comments or concerns.

Thank you, Andrew and Molly Neill

Andrew Neill c: 214-282-2442 a.neill.home@gmail.com



Zoning Change Notice

1 message

Andrew Neill <a.neill.home@gmail.com>
To: trevgreco@gmail.com

Wed, Jul 7, 2021 at 10:22 AM

Hi West Highland Neighborhood Association,

We live at 4301 W 35th and wanted to reach out to let you know we are submitting an application to change our zoning from U-SU-B to U-SU-B1. We are applying for this change to allow us to build a detached accessory dwelling unit. We would like to rebuild our single garage to be a two car garage with an apartment on top of it.

We are currently in the process of gathering all necessary information before submitting the application. Please let us know if you have any questions, comments or concerns.

Thank you, Andrew and Molly Neill

Andrew Neill c: 214-282-2442 a.neill.home@gmail.com



Andrew Neill <a.neill.home@gmail.com>

Zoning Change Notice

1 message

Andrew Neill <a.neill.home@gmail.com>
To: district1NCDen@gmail.com

Sun, Jul 11, 2021 at 4:53 PM

Hi District 1 Neighborhood Coalition,

We live at 4301 W 35th and wanted to reach out to let you know we are submitting an application to change our zoning from U-SU-B to U-SU-B1. We are applying for this change to allow us to build a detached accessory dwelling unit. We would like to rebuild our single garage to be a two car garage with an apartment on top of it.

We are currently in the process of gathering all necessary information before submitting the application. Please let us know if you have any questions, comments or concerns.

Thank you, Andrew and Molly Neill

Andrew Neill c: 214-282-2442 a.neill.home@gmail.com And finally, the following letter will be distributed to all neighbors within 200 feet of our property:

Hello Neighbor,

We live at 4301 W 35th and wanted to reach out to let you know we are submitting an application to change our zoning from U-SU-B to U-SU-B1. We are applying for this change to allow us to build a detached accessory dwelling unit. We would like to rebuild our single garage to be a two-car garage with an apartment on top of it for my aging parents.

We are currently in the process of gathering all necessary information before submitting the application. Please let us know if you have any questions, comments, or concerns.

Thank you,

Andrew and Molly Neill

Andrew Neill c: 214-282-2442 a.neill.home@gmail.com