#### **Community Planning and Development**

Planning Services



201 W. Colfax Ave., Dept. 205 Denver, CO 80202 p: 720.865.2915 f: 720.865.3052 www.denvergov.org/CPD

**TO:** Denver City Council

**FROM:** Brandon Shaver, Senior City Planner

**DATE:** January 6, 2022

**RE:** Official Zoning Map Amendment Application #2021I-00104

4151 N. Fillmore St.

Rezoning from E-SU-B to U-RH-2.5

## **Staff Report and Recommendation**

Based on the criteria for review in the Denver Zoning Code, Staff recommends **approval** for Application #2021I-00104.

# **Request for Rezoning**

Address: 4151 North Fillmore Street

Neighborhood/Council District: Elyria Swansea / Council District 9

RNOs: Inter-Neighborhood Cooperation (INC), Elyria

Swansea/Globeville Business Association, Cross Community Coalition, Denver Arts and Culture Initiative, Northeast Denver Friends and Neighbors (NEDFANS), Reclaim the East Side, UCAN, Elyria and Swansea Neighborhood Association, Opportunity

**Corridor Coalition of United Residents** 

Area of Property: 8,770 square feet or 0.20 acres

Current Zoning: E-SU-B Proposed Zoning: U-RH-2.5

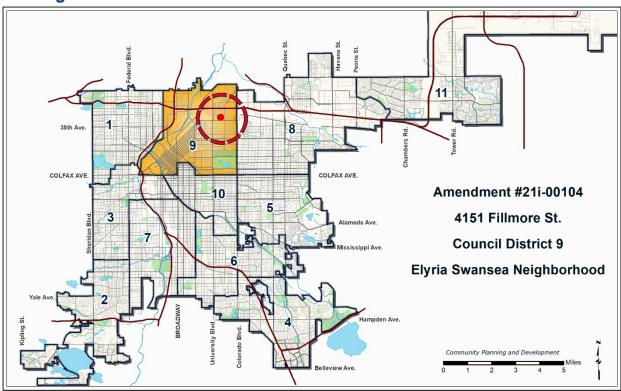
Property Owner(s): Brothers Redevelopment Inc.
Owner Representative: Councilwoman Candi CdeBaca

### **Summary of Rezoning Request**

- The subject property contains a vacant single-story, single-unit dwelling built in 1927. It is located within the Elyria Swansea statistical neighborhood near the southwest corner of East 42<sup>nd</sup> Avenue and North Fillmore Street.
- The property owner, with Councilwoman CdeBaca as the sponsor, is proposing to rezone the property to allow for the development of three affordable homes for sale.
- Although sponsored by Councilwoman CdeBaca, the City Attorney has determined that this
  rezoning is not legislative; therefore, the report includes additional criteria that apply to nonlegislative rezonings.
- The proposed U-RH-2.5, <u>U</u>rban, <u>Row House</u>, <u>2.5</u> stories, zone district allows the urban house, duplex, tandem house and row house primary building forms as well as detached accessory dwelling units (only allowed as accessory to a primary single-unit residential use). The maximum height of the allowed primary building forms ranges from 30 to 35 feet for the front 65% of the zone lot and 17 to 24 feet in the rear 35% of the zone lot. The Detached Accessory Dwelling Unit form can be a maximum height of 24 feet. This district is intended for use in the Urban

Neighborhood Context, which is characterized by single and two-unit uses and allows for some multi-unit districts. Further details of the zone district can be found in the proposed zone district of this staff report (below) and in Article 5 of the Denver Zoning Code.

# **Existing Context**





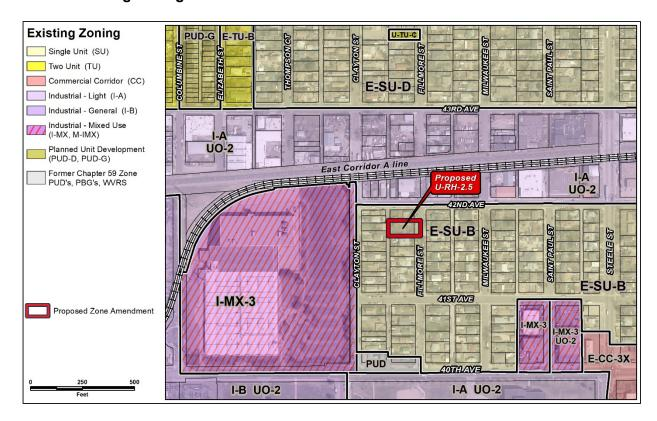


The subject property is located within the Elyria Swansea statistical neighborhood, near the southwest corner of East 42<sup>nd</sup> Avenue and North Fillmore Street. Bruce Randolph School and the associated playing fields are located two blocks south. The subject property is approximately 75 feet wide and 117 feet deep. The subject site is just over one-half mile from the 40<sup>th</sup> and Colorado commuter rail station and is also served by RTD bus route 44 along the Josephine/York couplet five blocks to the west.

The following table summarizes the existing context proximate to the subject site:

	Existing Zoning	Existing Land Use	Existing Building Form/Scale	Existing Block, Lot, Street Pattern	
Site	E-SU-B	Single-unit Residential	1-story vacant and deteriorating residence	Block sizes and shapes are consistent	
North	E-SU-B	Single-unit Residential	1-story brick residence with narrow front driveway	and rectangular and shaped by a grid	
East	E-SU-B	Two-unit Residential	1-story wood-framed residence with narrow front driveway	street pattern. A mixture of attached and detached	
South	E-SU-B	Single-unit Residential	2-story residence with narrow front driveway	sidewalks exists. Driveways with front-	
West	E-SU-B	Single-unit Residential	1-story residence with deep front setback	loaded garages are present and alleys exist on most blocks.	

# 1. Existing Zoning



The existing zoning on the subject property is E-SU-B. This is a single-unit zone district in the Urban Edge neighborhood context allowing the urban house form with a minimum zone lot area of 4,500 square feet and minimum zone lot width of 35 feet. The subject property is surrounded by E-SU-B zoning with light industrial and industrial mixed-use zoning to the north and west along the Union Pacific and RTD A-Line railroad tracks.

# 2. Existing Land Use Map



# 3. Existing Building Form and Scale



Site - Aerial view, looking west (Source: Google Maps)



Site - from North Fillmore Street (Source: Google Maps)



North – from North Fillmore Street (Source: Google Maps)



East – from North Fillmore Street (Source: Google Maps)



**South** – from North Fillmore Street (Source: Google Maps)



West – from East 42<sup>nd</sup> Avenue & North Fillmore Street (Source: Google Maps)



**Southwest** – from East 42<sup>nd</sup> Avenue & North Fillmore Street (Source: Google Maps)

# **Proposed Zoning**

#### U-RH-2.5 Zone District

The applicant is requesting to rezone to U-RH-2.5, which allows the Urban House, Duplex, Tandem House and Row House primary building forms. The intent of the district is to promote and protect residential neighborhoods within the character of the Urban Neighborhood Context. The U-RH-2.5 district also permits the accessory dwelling unit use and Detached Accessory Dwelling Unit (DADU) building form, to be located in the rear 35 percent of the lot, only allowed as accessory to a primary single-unit residential use. The DADU building form has a maximum height of 1.5 stories or 24 feet. A bulk plane that rises 10 feet vertically from the side interior or side street zone lot line, then slopes 45 degrees, also applies to the DADU building form. This form allows an exemption from the 37.5 percent building coverage standard, allowing the lesser of 50 percent or 500 square feet. For zone lots greater than 7,000 square feet, the ADU building footprint may be a maximum of 1,000 square feet. The district does not require any off-street vehicular parking for single-unit dwellings, but if provided, parking for the DADU must be accessed from the alley; street access is allowed when no alley is present. The minimum parking requirement for a dwelling, multi-unit residential use is one space per unit.

The primary building forms allowed in the existing zone district and the proposed zone district are summarized below.

Design Standards	E-SU-B (Existing)	U-RH-2.5 (Proposed)
Primary Building Forms Allowed	Urban House	Urban House, Duplex,
		Tandem House, Row House
Height in Stories / Feet, Front 65% of Zone	2.5 stories / 35 feet	2.5 stories / 35 feet**
Lot, Urban House, (max.)		
Height in Stories / Feet, Rear 35% of Zone	1 story / 19 feet	2.5 stories / 24 feet**
Lot, Urban House, (max.)		
Height in Stories / Feet, Detached	N/A	1.5 stories / 24 feet
Accessory Dwelling Unit, (max.)		
Zone Lot Size (min.)	4,500 sf	6,000 sf**
Zone Lot Width (min.)	35 feet	50 feet**
Primary Street Block Sensitive Setback	Yes / 20 feet	Yes / 20 feet
Required / If not		
Side Street Setback (min.) *	7.5 feet	5 feet**
Side Interior Setback (min.) *	10 feet	5 feet**
Rear Setback, Alley / No Alley	12 feet / 20 feet	12 feet / 20 feet
Building Coverage per Zone Lot including all	37.5%	N/A
accessory structures (max.), not including		
exceptions		
Detached Accessory Building Forms	Detached Garage, Other	Detached Accessory
Allowed	Detached Accessory	Dwelling Unit, Detached
	Structures	Garage, Other Detached
		Accessory Structures

<sup>\*</sup>Based on subject property width of 75 feet

<sup>\*\*</sup>Standard varies depending on building form

# **Summary of City Agency Referral Comments**

As part of the DZC review process, the rezoning application is referred to potentially affected city agencies and departments for comment. A summary of agency referral responses follows:

**Assessor:** Approved – No response

**Asset Management:** Approved – No comments

**Denver Public Schools:** Approved – No response

**Department of Public Health and Environment:** Approved – No response

**Denver Parks and Recreation:** Approved – No comments

Public Works - R.O.W. - City Surveyor: Approved - See comments below

Revise the legal description to reference the plat name "First Addition to Swansea" as shown in the revised included word document attached with this form.

**Development Services - Transportation:** Approved – No response

**Development Services – Wastewater:** Approved – No response

**Development Services – Project Coordination:** Approve Rezoning Only – Will require additional information at Site Plan Review

- 1) Future development is subject to zoning and building permit review. Projects with two units or less will be reviewed by the Residential Team. Projects with three units or more will require a Site Development Plan and building permit review.
- 2) Future development on the site will need to comply with the chosen building form standards for the new zone district. The U-RH-2.5 zone district allows multiple building form choices.

**Development Services – Fire Prevention:** Approved – No comments

### **Public Review Process**

Date

CPD informational notice of receipt of the rezoning application to all affected members of City Council, registered neighborhood organizations, and property owners:	8/5/21
Property legally posted for a period of 15 days and CPD written notice of the Planning Board public hearing sent to all affected members of City Council, registered neighborhood organizations, and property owners:	11/2/21
Planning Board Public Hearing (voted 8 to 0 in favor):	11/17/21
CPD written notice of the Land Use, Transportation and Infrastructure Committee meeting sent to all affected members of City Council and registered neighborhood organizations, at least ten working days before the meeting:	11/16/21
Land Use, Transportation and Infrastructure Committee of the City Council meeting:	11/30/21
Property legally posted for a period of 21 days and CPD notice of the City Council public hearing sent to all affected members of City Council and registered neighborhood organizations:	12/20/21
City Council Public Hearing (tentative):	1/10/22

### **Public Outreach and Input**

- Registered Neighborhood Organizations (RNOs)
   As of the date of this report, staff has not received written comment from an RNO pertaining to this application.
- Other Public Comment
   As of the date of this report, staff has not received written public comments pertaining to this application.

## **Criteria for Review / Staff Evaluation**

The criteria for review of this rezoning application are found in DZC Section 12.4.10.7 and 12.4.10.8, as follows:

### **DZC Section 12.4.10.7**

- 1. Consistency with Adopted Plans
- 2. Uniformity of District Regulations and Restrictions
- 3. Public Health, Safety and General Welfare

### **DZC Section 12.4.10.8**

- 4. Justifying Circumstances
- 5. Consistency with Neighborhood Context Description, Zone District Purpose and Intent Statements

# 1. Consistency with Adopted Plans

The following adopted plans currently apply to this property:

- Denver Comprehensive Plan 2040
- Blueprint Denver (2019)
- Elyria & Swansea Neighborhoods Plan (2015)

### Denver Comprehensive Plan 2040

The proposed rezoning is consistent with many of the adopted *Denver Comprehensive Plan 2040* strategies, which are organized by vision element.

The proposed rezoning would allow for an additional housing unit within an established neighborhood, consistent with the following strategies in the Equitable, Affordable and Inclusive vision element:

- Equitable, Affordable and Inclusive Goal 2, Strategy A Create a greater mix of housing options in every neighborhood for all individuals and families (p. 28).
- Equitable, Affordable and Inclusive Goal 3, Strategy B *Use land use regulations to enable and encourage the private development of affordable, missing middle and mixed-income housing, especially where close to transit* (p. 28).

The proposed rezoning would allow infill development appropriate for the surrounding neighborhood that broadens the range of housing types available, consistent with the following strategy in the Strong and Authentic Neighborhoods vision element:

• Strong and Authentic Neighborhoods Goal 1, Strategy B – Ensure neighborhoods offer a mix of housing types and services for a diverse population (p. 34).

Similarly, the land use pattern detailed in the previous paragraph is also consistent with the following strategies in the Environmentally Resilient vision element:

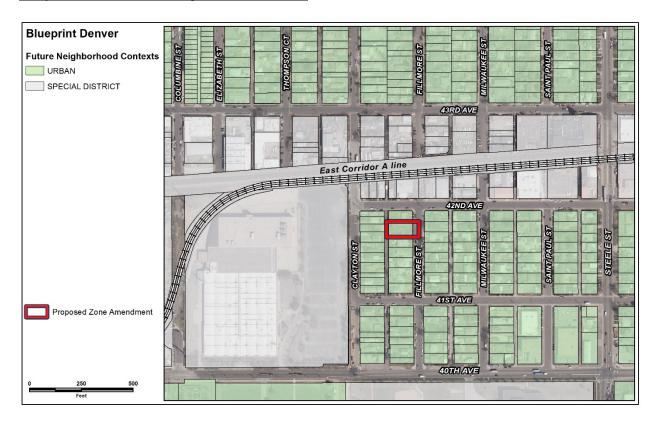
• Environmentally Resilient Goal 8, Strategy A - Promote infill development where infrastructure and services are already in place (p. 54).

The requested map amendment will allow an additional residential unit at an infill location where infrastructure is already in place. The requested zone district enables a building form and use which can provide residents with a mixture of housing types. Therefore, the rezoning is consistent with *Denver Comprehensive Plan 2040* recommendations.

## **Blueprint Denver (2019)**

Blueprint Denver was adopted in 2019 as a supplement to Comprehensive Plan 2040 and establishes an integrated framework for the city's land use and transportation decisions. Blueprint Denver identifies the subject property as part of a Residential Low place within the Urban Neighborhood Context and provides guidance from the future growth strategy for the city.

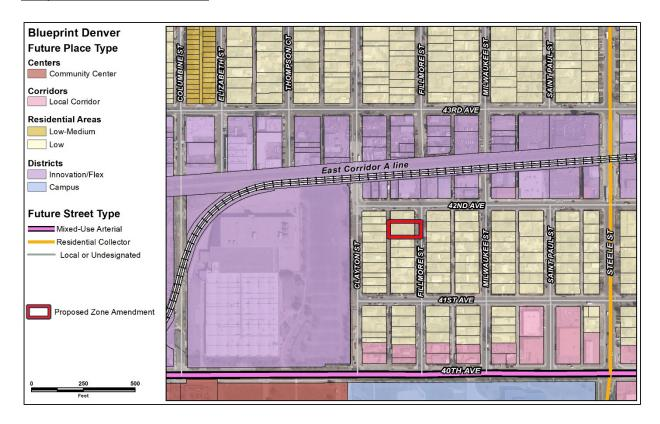
### **Blueprint Denver Future Neighborhood Context**



The subject property is shown on the context map as an Urban Neighborhood Context, the description of which is used to guide appropriate zone districts. "Small multi-unit residential and low-intensity mixed-use buildings are typically embedded in single-unit and two-unit residential areas. Block patterns are a regular grid with consistent alley access. Where they occur, multi-unit buildings are low scale. Mixed-use buildings are sited in a pedestrian-friendly manner near the street" (p. 222).

U-RH-2.5 is a zone district within the Urban Neighborhood Context and is intended "to promote and protect residential neighborhoods within the character of the Urban Neighborhood Context" and "the building form standards, design standards and uses work together to promote desirable residential areas" (DZC Section 5.2.2.1). U-RH-2.5 is consistent with Blueprint Denver's future neighborhood context of Urban because it will promote the residential character of the neighborhood by allowing a low-scale multi-unit residential building that will be compatible with the existing residential area.

### **Blueprint Denver Future Places**

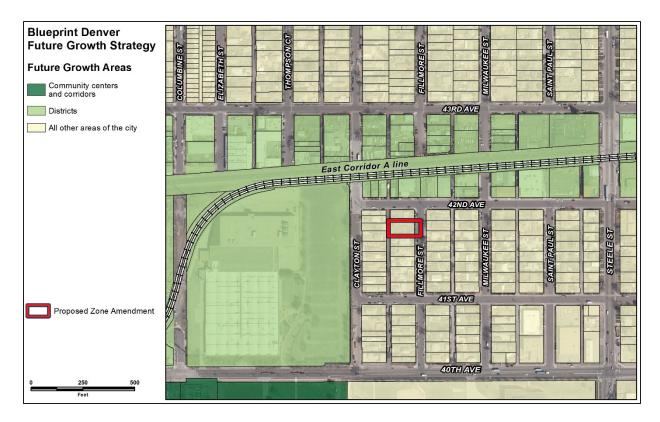


Within the Urban Neighborhood Context, the subject property is categorized as a Residential Low Future Place with a land use and built form defined by Blueprint Denver as "predominately single- and two-unit uses on small or medium lots. Accessory dwelling units and duplexes are appropriate and can be thoughtfully integrated where compatible... Low to medium building coverage. Buildings are generally up to 2.5 stories in height" (p. 214). Additionally, Blueprint Denver states "some higher-intensity residential uses may be mixed throughout" (p. 148). The proposed U-RH-2.5 zone district, allowing multiple building forms up to 2.5 stories in height on a medium lot, is compatible with this Future Place type.

#### **Street Types**

In Blueprint Denver, Future Street Types work in concert with the Future Places to evaluate the appropriate intensity of adjacent development (p. 67). Blueprint Denver classifies North Fillmore Street and East 42<sup>nd</sup> Avenue as Local or Undesignated Future Street Types, which "can vary in their land uses and are found in all neighborhood contexts. They are most often characterized by residential uses" (p. 161). The proposed U-RH-2.5 district is consistent with this street type because it allows for residential uses only.

### **Growth Strategy**



Blueprint Denver's growth strategy map is a version of the future places map, showing the aspiration for distributing future growth in Denver (p. 51). The subject property is part of the "All other areas of the city" growth area. These areas anticipate experiencing around 20 percent of new housing growth and 10 percent of new employment growth by 2040 (p. 51). This growth area contains "mostly residential areas with embedded local centers and corridors (that) take a smaller amount of growth intended to strengthen the existing character of our neighborhoods" (p. 49). The proposed U-RH-2.5 zone district is appropriate in this growth area as it will minimally contribute to development intensity in the neighborhood while maintaining the area's single-unit residential character. Therefore, the proposed rezoning is consistent with the Blueprint Denver growth strategy.

# **Additional Applicable Strategies**

The proposed rezoning is also consistent with the following strategies from *Blueprint Denver:* 

- Land Use & Built Form Housing Goal 2: Diversify housing options by exploring opportunities to integrate missing middle housing into low and low-medium residential areas (p. 82).
- Land Use & Built Form Housing Goal 2: Integrate missing middle housing into low and low-medium residential areas, especially those that score low in housing diversity. This allowance should advance goals for affordability, such as including a requirement to provide affordability in exchange for increased density (p. 82).

This rezoning to a row house zone district will have minimal impacts on the character of the surrounding neighborhood and is consistent with Blueprint Denver recommendations. Additionally, the rezoning of the subject property will provide affordable missing middle housing options for residents in the neighborhood. The proposed map amendment is therefore consistent with the above strategies.

### **Blueprint Denver Equity Concepts**

Blueprint Denver organizes recommendations around three equity concepts: improving access to opportunity; reducing vulnerability to displacement; and expanding housing and jobs diversity. While these concepts are consistently used to evaluate large area rezonings, CPD has expanded analysis of these concepts to also apply to rezonings in NEST neighborhoods. As the subject property is within the Elyria Swansea statistical neighborhood, an equity analysis is applicable to this rezoning application.

#### **Access to Opportunity**

Elyria Swansea is indicated as an area with less access to opportunity, defined as access to basic goods, services and amenities to improve quality-of-life. While the proposed allowance of a multi-unit residential development does not directly increase access to opportunity, an increase in residents may increase the likelihood that more goods, services and amenities will locate in the commercial and mixed-use zoned areas of the neighborhood.

### **Vulnerability to Displacement**

Elyria Swansea is indicated as an area with high vulnerability to displacement. The neighborhood has lower education rates, lower median household incomes and a lower percentage of owner-occupied units than the Denver average. The proposed rezoning to allow for a multi-unit residential development, intended to offer for-sale units, will provide opportunities for home ownership and help keep existing residents in the neighborhood.

# **Housing Diversity**

Elyria Swansea is indicated as an area with moderate housing diversity. Adding missing middle housing is a strategy to add needed housing diversity. The neighborhood lacks in housing developments containing 2 to 19 units and does not offer a diversity of housing costs when compared to the Denver average. The proposed rezoning will help diversify the housing stock and encourage of mix of development types available for ownership.

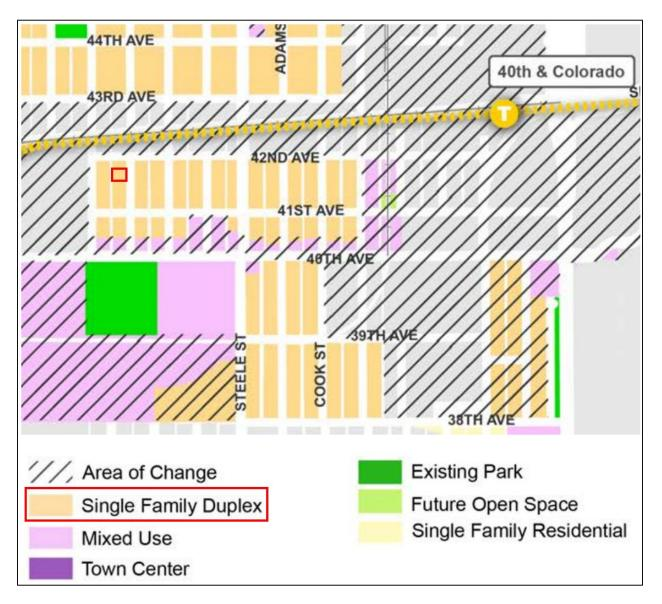
### **Jobs Diversity**

Elyria Swansea has a mix of jobs that skew higher in innovation than the city average, primarily located along East 40th Avenue. The proposed rezoning to a residential zone district will not have a direct impact on job diversity in the neighborhood.

# Elyria & Swansea Neighborhoods Plan (2015)

This neighborhood plan was adopted by City Council in 2015 and applies to the subject property. It designates the subject property as being within a traditional residential area with a single-family duplex concept land use and a maximum building height of 2.5 stories. "Single family duplex residential areas are moderately dense areas that are primarily residential" (p. 26). The subject property is also

within the traditional residential area and outside the area of change, suggesting it should remain residential in use and at a similar development intensity.





The request is consistent with several Elyria and Swansea Neighborhoods Plan policies, including:

- Establish a Balance Land Use Strategy Recommendations, B.2 Establish a Strong Compilation of Land Uses That Balances the Needs of Residents, Commerce, and Industry: Single Family Duplex residential areas are moderately dense areas that are primarily residential. There is a mixture of housing types, including single-family houses, duplexes, rowhouses, and small apartment buildings (p. 26).
- Establish a Balance Land Use Strategy Recommendations, B.3 Increase Housing Choices: Encourage investment in new housing to expand the total number of residences and to provide for a diversity of housing types to bring more people of all ages and income levels into the neighborhood (p. 29).
- Improve Access to Housing, Jobs, Services & Education Recommendations, B.23 Increase Access to Housing: *Provide a broad range of housing types by allowing for moderate increases in density and household economic stabilization by allowing options that supplement an existing single family home, including accessory dwelling units, duplexes and tandem houses* (p. 46).
- Traditional Residential Areas: Reverse the trend of a declining population and expand housing throughout the neighborhood (p. 88).
- E.1 Update the Neighborhood Context as the Denver Zoning Code's Urban Neighborhood Context, as opposed to the currently mapped Urban Edge Context, better reflects the use of alley, limiting or prohibiting curb cuts for street access, and the continuation of detached sidewalks where possible (p 88).

- E.2 Encourage Investment in Residential Areas of Stability: Explore opportunities to introduce building forms, consistent with the single-family duplex land designation, such as accessory dwelling units, duplex or tandem houses and rowhouses (p. 88).
- Increase the local supply of relatively affordable housing units in the neighborhood. A modest increase in housing density could add more people to the limited neighborhood population and support commercial retail and other desired services in the neighborhood (p. 89).

The proposed U-RH-2.5 zone district would allow for the opportunity to introduce additional building forms, increasing the variety of housing types in the neighborhood, consistent with the recommendations of the Elyria Swansea Neighborhood Plan. The maximum allowed height of 2.5 stories is consistent with the plan's height recommendations, and the Urban context complies with the plan's goal of shifting the area into Urban context zoning. The proposed rezoning would facilitate residential investment in the neighborhood, increasing the supply of available housing, consistent with the policies and goals of the Elyria & Swansea Neighborhoods Plan.

# 2. Uniformity of District Regulations and Restrictions

The proposed rezoning to U-RH-2.5 will result in the uniform application of zone district building form, use and design regulations.

# 3. Public Health, Safety and General Welfare

The proposed official map amendment furthers the public health, safety, and general welfare through implementation of the city's adopted land use plans. The proposed rezoning would also facilitate increased housing density near services and amenities and promote a walkable, urban neighborhood within walking distance to public transit. Additionally, this property has been a nuisance to neighbors in this area for at least 15 years while it has been vacant. By re-activating this property with homeowners, this rezoning would help increase safety by fostering additional eyes and ears of neighbors that care about their home and neighborhood.

### 4. Justifying Circumstances

Changed or changing conditions in the area and city adopted plans serve as the Justifying Circumstances under DZC Section 12.4.10.8.A.4, "Since the date of the approval of the existing Zone District, there has been a change to such a degree that the proposed rezoning is in the public interest. Such a change may include: Changed or changing conditions in a particular area, or in the city generally; or, a city adopted plan...."

The Elyria Swansea neighborhood has seen significant change over the last few years including major construction projects like the National Western Complex and the Interstate 70 expansion. The I-70 project, in particular, has resulted in the loss of housing units in the neighborhood, justifying this rezoning to help add some of those units back to stabilize the neighborhood. In addition, the city adopted the Elyria & Swansea Neighborhoods Plan in 2015 and Blueprint Denver in 2019, both of which included new plan direction for the subject property to allow more types of housing and change the zoning context to Urban. The combination of changes in the neighborhood and new neighborhood plan

direction justify the proposed rezoning with the map amendment to U-RH-2.5 being in the public interest.

# 5. Consistency with Neighborhood Context Description, Zone District Purpose and Intent Statements

The proposed U-RH-2.5 zone district is within the Urban Neighborhood Context. The neighborhood context generally consists of primarily single-unit and two-unit residential uses, and small-scale multi-unit residential uses and commercial areas are typically embedded in residential areas. The Urban Neighborhood Context consists of a regular pattern of block shapes surrounded by an orthogonal street grid, providing a pattern of pedestrian and vehicular connections and a consistent presence of alleys. Block sizes and shapes are consistent and include detached sidewalks, tree lawns, street and surface parking, and landscaping in the front setback. Residential buildings typically have consistent, moderate front setbacks, shallow side setbacks and consistent orientation. The Urban Neighborhood Context is characterized by low-scale buildings except for some mid-rise commercial and mixed-use structures, particularly at nodes or along arterial streets. There is a balance of pedestrian, bicycle and vehicle reliance with greater access to the multi-modal transportation system (DZC, Division 5.1). It is appropriate to apply zoning within the Urban Neighborhood Context at this location through the adopted plan vision described earlier as well as the existing context. The proposed rezoning to U-RH-2.5 will enable development that is consistent with the neighborhood context description.

According to DZC 5.2.2.1.A, the general purpose of the Residential zone districts is to promote and protect residential neighborhoods within the character of the Urban Neighborhood Context. The building form standards, design standards, and uses work together to promote desirable residential areas. Lot sizes are consistent within an area, and lot coverage is typically medium to high accommodating a consistent front and side yard. The standards of the two unit and row house districts promote existing and future patterns of lower scale multi-unit building forms that address the street in the same manner as an urban house building form. The regulations provide certainty to property owners, developers, and neighborhoods about the limits of what is allowed in a residentially zoned area. These regulations are also intended to reinforce desired development patterns in existing neighborhoods while accommodating reinvestment. The rezoning to U-RH-2.5 is consistent with the zone district general purpose and recognizes the existing residential context.

Specifically, U-RH-2.5 is a multi-unit district that allows up to a two and a half story rowhouse building form. It also allows the urban house, detached accessory dwelling unit, duplex, and tandem house building forms. The proposed zone district recognizes both the subject site's existing condition and surrounding context, fulfilling this Specific Intent statement.

### **Attachments**

1. Application



**Rezoning Application Page 1 of 4** 

# **Zone Map Amendment (Rezoning) - Application**

PROPERTY OWNER INFORMATION*				PROPERTY OWNER(S) REPRESENTATIVE**			
☐ CHECK IF POINT OF CONTACT FOR APPLICATION				☐ CHECK IF POINT OF CONTACT FOR APPLICATION			
CHECK IF POINT OF CONTACT FOR FEE PAYMENT***				☐ CHECK IF POINT OF CONTACT FOR FEE PAYMENT***			
Property Owner Name					Representative Name		
Address					Address		
City, State, Zip					City, State, Zip		
Telephone					Telephone		
Email					Email		
*All standard zone map ar	nendment applications must be	e init	iated		**Property owner shall   sentative to act on his/h	provide a written letter authorizing the repre- er behalf.	
area of the zone lots subject	epresentatives) of at least 51% o ct to the rezoning. See page 4.	i the	totai		***If contact for fee pay contact name and contact	ment is other than above, please provide act information on an attachment.	
SUBJECT PROPERTY	INFORMATION						
Location (address):							
Assessor's Parcel Numbers:							
Area in Acres or Square Feet:							
Current Zone District(s):							
PROPOSAL							
Proposed Zone District:							
PRE-APPLICATION I	NFORMATION						
In addition to the required pre-application meeting with Planning Services, did you have a concept or a pre-application meeting with Development Services?			<del>_</del>				
Did you contact the City Council District Office regarding this application ?				•	es, state date and meth o, describe why not (in	od outreach attachment, see bottom of p. 3)	

Return completed form and attachments to rezoning@denvergov.org



**Rezoning Application Page 2 of 4** 

REZONING REVIEW	CRITERIA (ACKNOWLEDGE EACH SECTION)
	Consistency with Adopted Plans: The proposed official map amendment is consistent with the City's adopted plans, or the proposed rezoning is necessary to provide land for a community need that was not anticipated at the time of adoption of the City's Plan.
	Please provide a review criteria narrative attachment describing <b>how</b> the requested zone district is consistent with the policies and recommendations found in <b>each</b> of the adopted plans below. Each plan should have its' own subsection.
General Review Criteria DZC Sec. 12.4.10.7.A	1. Denver Comprehensive Plan 2040
Check box to affirm <b>and</b> include sections in the review criteria narrative	In this section of the attachment, describe <b>how</b> the proposed map amendment is consistent with <i>Denver Comprehensive Plan 2040</i> 's a) equity goals, b) climate goals, and c) any other applicable goals/strategies.
attachment	<b>2. Blueprint Denver</b> In this section of the attachment, describe <b>how</b> the proposed map amendment is consistent with: a) the neighborhood context, b) the future place type, c) the growth strategy, d) adjacent street types, e) plan policies and strategies, and f) equity concepts contained in <i>Blueprint Denver</i> .
	3. Neighborhood/ Small Area Plan and Other Plans (List all from pre-application meeting, if applicable):
General Review Criteria: DZC Sec. 12.4.10.7. B & C Check boxes to the right to affirm <b>and</b> include	Uniformity of District Regulations and Restrictions: The proposed official map amendment results in regulations and restrictions that are uniform for each kind of building throughout each district having the same classification and bearing the same symbol or designation on the official map, but the regulations in one district may differ from those in other districts.
a section in the review criteria for Public Health, Safety and General Welfare narrative attach- ment.	Public Health, Safety and General Welfare: The proposed official map amendment furthers the public health, safety, and general welfare of the City.  In the review criteria narrative attachment, please provide an additional section describing <b>how</b> the requested rezoning furthers the public health, safety and general welfare of the City.
	Justifying Circumstances - One of the following circumstances exists:
Review Criteria for Non- Legislative Rezonings: DZC Sec. 12.4.10.8	<ul> <li>□ The existing zoning of the land was the result of an error;</li> <li>□ The existing zoning of the land was based on a mistake of fact;</li> <li>□ The existing zoning of the land failed to take into account the constraints of development created by the natural characteristics of the land, including, but not limited to , steep slopes, floodplain, unstable soils, and inadequate drainage;</li> <li>□ Since the date of the approval of the existing Zone District, there has been a change to such a degree that the proposed rezoning is in the public interest. Such change may include:         <ul> <li>a. Changed or changing conditions in a particular area, or in the city generally; or,</li> </ul> </li> </ul>
For Justifying Circum-	b. A City adopted plan; or
stances, check box and include a section in the	c. That the City adopted the Denver Zoning Code and the property retained Former Chapter 59 zoning.
review criteria narrative attachment.	It is in the public interest to encourage a departure from the existing zoning through application of supplemental zoning regulations that are consistent with the intent and purpose of, and meet the specific criteria
For Neighborhood Context, Purpose and Intent, check box <b>and</b> include a section in the review criteria narrative	stated in, Article 9, Division 9.4 (overlay Zone Districts) of this Code.  In the review criteria narrative attachment, please provide an additional section describing the selected justifying circumstance. If the changing conditions circumstance is selected, describe changes since the site was last zoned. Contact your pre-application case manager if you have questions.
attachment.	The proposed official map amendment is consistent with the description of the applicable neighborhood context, and with the stated purpose and intent of the proposed Zone District.
	In the review criteria narrative attachment, please provide a separate section describing <b>how</b> the rezoning aligns with a) the proposed district neighborhood context description, b) the general purpose statement, and c) the specific intent statement found in the Denver Zoning Code.

Return completed form and attachments to rezoning@denvergov.org



**Rezoning Application Page 3 of 4** 

RE	QUIRED ATTACHMENTS
Plea	ase check boxes below to affirm the following <b>required</b> attachments are submitted with this rezoning application:
	Legal Description of subject property(s). <b>Submit as a separate Microsoft Word document.</b> View guidelines at: <a href="https://www.denvergov.org/content/denvergov/en/transportation-infrastructure/programs-services/right-of-way-survey/guidelines-for-land-descriptions.html">https://www.denvergov.org/content/denvergov/en/transportation-infrastructure/programs-services/right-of-way-survey/guidelines-for-land-descriptions.html</a>
	Proof of ownership document for each property owner signing the application, such as (a) Assessor's Record, (b) Warranty deed, or (c) Title policy or commitment dated no earlier than 60 days prior to application date. If the owner is a corporate entity, proof of authorization for an individual to sign on behalf of the organization is required. This can include board resolutions authorizing the signer, bylaws, a Statement of Authority, or other legal documents as approved by the City Attorney's Office.
	Review Criteria Narratives. See page 2 for details.
AD	DITIONAL ATTACHMENTS (IF APPLICABLE)
	litional information may be needed and/or required. Please check boxes below identifying additional attachments provided with this apation.
	Written narrative explaining reason for the request (optional)
	<b>Outreach documentation attachment(s)</b> . Please describe any community outreach to City Council district office(s), Registered Neighborhood Organizations (RNOs) and surrounding neighbors. If outreach was via email- please include email chain. If the outreach was conducted by telephone or meeting, please include contact date(s), names and a description of feedback received. If you have not reached out to the City Council district office, please explain why not. (optional - encouraged)
	<b>Letters of Support.</b> If surrounding neighbors or community members have provided letters in support of the rezoning request, please include them with the application as an attachment (optional).
	Written Authorization to Represent Property Owner(s) (if applicable)
	<b>Individual Authorization to Sign on Behalf of a Corporate Entity</b> (e.g. if the deed of the subject property lists a corporate entity such as an LLC as the owner, this is document is required.)
	Other Attachments. Please describe below.

Return completed form and attachments to rezoning@denvergov.org



**Rezoning Application Page 4 of 4** 

# PROPERTY OWNER OR PROPERTY OWNER(S) REPRESENTATIVE CERTIFICATION/PETITION

We, the undersigned represent that we are the owners of the property described opposite our names, or have the authorization to sign on behalf of the owner as evidenced by a Power of Attorney or other authorization attached, and that we do hereby request initiation of this application. I hereby certify that, to the best of my knowledge and belief, all information supplied with this application is true and accurate. I understand that without such owner consent, the requested official map amendment action cannot lawfully be accomplished.

Property Owner Name(s) (please type or print legibly)	Property Address City, State, Zip Phone Email	Property Owner In- terest % of the Area of the Zone Lots to Be Rezoned	Please sign below as an indication of your consent to the above certification state- ment	Date	Indicate the type of owner-ship documentation provided: (A) Assessor's record, (B) warranty deed or deed of trust, (C) title policy or commitment, or (D) other as approved	Has the owner au- thorized a represen- tative in writing? (YES/NO)		
EXAMPLE John Alan Smith and Josie Q. Smith	123 Sesame Street Denver, CO 80202 (303) 555-5555 sample@sample.gov	100%	John Olan Smith Jasie O. Smith	01/01/12	(A)	YES		
Application initiated by a member of City Council. No owner authorization required per DZC 12.4.10.4.A.1.a								
auth	orization required pe	r DZC 12.	4.10.4.A.1.a					
auth	orization required pe	r DZC 12.	4.10.4.A.1.a					
auth	orization required pe	r DZC 12.	4.10.4.A.1.a					

Last updated: February 22, 2017

Return completed form to rezoning@denvergov.org

# **PROPERTY LIST & OWNER INFORMATION**

Schedule Number	Address	City	State	ZIP	Owner Name
224311018000	4151 N Fillmore St	Denver	СО	80216	Brothers Redevelopment, Inc.

# **Legal Description for 4151 N Fillmore St**

Lots 28, 29 and 30, Block 59, First Addition to Swansea, City and County of Denver, State of Colorado.

#### 4151 N. Fillmore St. Review Criteria Narrative

This proposed official map amendment is to rezone from E-SU-B to U-RH-2.5. The criteria for review of this rezoning application are found in Denver Zoning Code Section 12.4.10.7 and 12.4.10.8 as follows:

- A. Consistency with Adopted Plans
- B. Uniformity of District Regulations and Restrictions
- C. Public Health, Safety and General Welfare
- D. Justifying Circumstances
- E. Consistency with Neighborhood Context Description, Zone District Purpose and Intent Statements

### 12.4.10.7.A. Consistency with Adopted Plans

The following adopted plans apply to the subject property:

- Denver Comprehensive Plan 2040 (2019)
- Blueprint Denver (2019)
- Elyria and Swansea Neighborhoods Plan (2015)

### **Denver Comprehensive Plan 2040**

This proposal is consistent with many Denver Comprehensive Plan strategies, including:

- Equitable, Affordable and Inclusive Goal 2, Strategy A: Create a greater mix of housing options in every neighborhood for all individuals and families. (p. 28)
- Equitable, Affordable and Inclusive Goal 2, Strategy B: Ensure city policies and regulations encourage every neighborhood to provide a complete range of housing options. (p. 28)
- Equitable, Affordable and Inclusive Goal 2, Strategy D: Increase the development of senior-friendly and family-friendly housing, including units with multiple bedrooms in multifamily developments. (p. 28)
- Equitable, Affordable and Inclusive Goal 3, Strategy B: Use land use regulations to enable and encourage the private development of affordable, missing middle and mixed-income housing, especially where close to transit. (p. 28)
- Equitable, Affordable and Inclusive Goal 3, Strategy D: Develop and promote programs to help individuals and families, especially those most vulnerable to displacement, access affordable housing. (p. 28)
- Equitable, Affordable and Inclusive Goal 5, Strategy B: Stabilize residents and businesses at risk
  of displacement through programs and policies that help them to stay in their existing
  community. (p. 28)
- Strong and Authentic Neighborhoods Goal 1, Strategy B: Ensure neighborhoods offer a mix of housing types and services for a diverse population. (p. 34)
- Environmentally Resilient Goal 4, Strategy D: Encourage low-impact development that reduces impervious surfaces and positively impacts community health by using trees, low-water landscaping and green infrastructure. (p. 53)

This proposed map amendment is consistent with Denver Comprehensive Plan 2040 as it will enable the creation of affordable housing units with a greater mix of options in an area vulnerable to displacement in an effort to stabilize residents and help them stay in their existing community.

### **Blueprint Denver**

Blueprint Denver was adopted in 2019 as a supplement to Comprehensive Plan 2040 and establishes an integrated framework for the city's land use and transportation decisions. There are four key components of Blueprint Denver that apply to this rezoning application:

- 1. Neighborhood Context
- 2. Place & Street Type
- 3. Growth Strategy
- 4. Equity Concepts

### **Blueprint Denver Urban Neighborhood Context**

In Blueprint Denver, future neighborhood contexts are used to help understand differences between land use, built form and mobility at a high level, between neighborhoods. The subject site is shown on the context map as Urban. The description is used to guide appropriate zone districts (p. 66).

Homes in the Urban neighborhood context "vary from multi-unit developments to compact single-unit homes. Development should be compatible with the existing neighborhood character and offer residents a mix of uses with good street activation and connectivity" (p. 223). The U-RH-2.5 zone district is within the Urban neighborhood context and is intended to "promote and protect residential neighborhoods while allowing some multi-unit districts, but not to such an extent as to detract from the overall image and character of the residential neighborhood" (DZC 5.2.2.1).

The proposed U-RH-2.5 zone district is consistent with the Blueprint future neighborhood context of Urban because it will promote the residential character by allowing a multi-unit development without detracting from the overall image of the predominately single-unit character of the neighborhood.

### **Blueprint Denver Low Residential Places**

The subject site is designated within a Low Residential future place on the Blueprint Denver Future Places map. This place is "predominately single- and two-unit uses on small or medium lots" and "buildings are generally up to 2.5 stories in height" (p. 231). While the proposed zone district would allow multi-unit residential uses, it is consistent with the Low Residential future place description as it allows for a maximum of 2.5 stories in height and the neighborhood would continue to have a pattern of predominately single- and two-unit uses.

### **Blueprint Denver Street Types**

In Blueprint Denver, street types work in concert with future places to evaluate the appropriateness of the intensity of the adjacent development (p.67). North Fillmore Street, abutting the subject site, is classified in Blueprint Denver as an undesignated or local street, which is "most often characterized by residential uses [and] provide the lowest degree of through travel but the highest degree of property

access: (p. 154). The proposed map amendment to U-RH-2.5 is consistent with these street types as it will allow only residential uses at an appropriate intensity.

### **Blueprint Denver Growth Strategy**

Blueprint Denver's growth strategy map is a version of the future places map, showing the aspiration for distributing future growth in Denver (p. 51). The subject property is part of the "All other areas of the city" growth area. These areas anticipate experiencing around 20% of new housing growth and 10% of new employment growth by 2040 (p. 51). This growth area is "mostly residential areas with embedded local centers and corridors, [that] take a smaller amount of growth intended to strengthen the existing character of our neighborhoods" (p. 49). The proposed map amendment to U-RH-2.5 will allow some growth to the number of households in this area by allowing a multi-unit residential development.

### **Blueprint Denver Policies & Strategies**

This proposal is consistent with many Blueprint strategies, including:

- Land Use & Built Form Housing Goal 2: Diversify housing options by exploring opportunities to integrate missing middle housing into low and low-medium residential areas (p. 82).
- Land Use & Built Form Housing Goal 2: Integrate missing middle housing into low and low-medium residential areas, especially those that score low in housing diversity. This allowance should advance goals for affordability, such as including a requirement to provide affordability in exchange for increased density (p. 82).

As housing needs throughout Denver have changed, city regulations have not kept pace with innovations including tiny home villages, intergenerational living, flexible living arrangements, and the changing needs and composition of households. The "missing middle" refers to housing types that fall between high-density and single-unit houses, and includes duplexes, fourplexes, row homes and townhomes.

This housing may provide attainable options for residents who do not need income-restricted housing, but may not be able to afford – or want – a single-unit home.

- Land Use & Built Form Housing Goal 3: Incentivize the preservation and reuse of existing smaller and affordable homes (p. 83).
- Land Use & Built Form Housing Goal 3, Strategy A: Study and implement zoning tools to incentivize the preservation of smaller, more affordable housing options (p. 83).
- Land Use & Built Form Housing Goal 3, Strategy B: Consider focusing incentives in areas close to high frequency transit and in areas that score high in the Vulnerability to Displacement category (p. 83)

The character of many older neighborhoods is defined by the older houses, which tend to be smaller than what would be built new today. These smaller houses tend to be a more attainable choice and, while not officially income-restricted, provide more affordable options than if a new home was built on the lot. Preserving these choices in neighborhoods is important for affordability and for maintaining character.

## **Blueprint Denver Equity Concepts**

"For much of our history, Denver grew in population, and in diversity, becoming a city of people from different ethnic, racial and cultural backgrounds. Only recently has that historical trend begun to change. In the past decade the city has become less racially and ethnically diverse. Some historically black and Hispanic neighborhoods experienced large shifts in racial composition, with significantly more non-Hispanic white residents. These trends run counter to our vision for a diverse, inclusive city" (p. 12).

Blueprint Denver organizes recommendations around three equity concepts: improving access to opportunity; reducing vulnerability to displacement; and expanding housing and jobs diversity. While these concepts are consistently used to evaluate large area rezonings, CPD has expanded analysis of these concepts to also apply to rezonings in NEST neighborhoods. As the subject property is within the Elyria Swansea statistical neighborhood, an equity analysis is applicable to this rezoning application.

## **Access to Opportunity**

Elyria Swansea is indicated as an area with less access to opportunity, defined as access to basic goods, services and amenities to improve quality-of-life. While the proposed allowance of a multi-unit residential development does not directly increase access to opportunity, an increase in residents may increase the likelihood that more goods, services and amenities will locate in the commercial and mixed-use zoned areas of the neighborhood.

### **Vulnerability to Displacement**

Elyria Swansea is indicated as an area with high vulnerability to displacement. The neighborhood has lower education rates, lower median household incomes and a lower percentage of owner-occupied units than the Denver average. The proposed rezoning to allow for a multi-unit residential development, intended to offer for-sale units, will provide opportunities for home ownership and help keep existing residents in the neighborhood.

#### **Housing Diversity**

Elyria Swansea is indicated as an area with moderate housing diversity. Adding missing middle housing is a strategy to add needed housing diversity. The neighborhood lacks in housing developments containing 2 to 19 units and does not offer a diversity of housing costs when compared to the Denver average. The proposed rezoning will help diversify the housing stock and encourage of mix of development types available for ownership.

### **Jobs Diversity**

Elyria Swansea has a mix of jobs that skew higher in innovation than the city average, primarily located along East 40<sup>th</sup> Avenue. The proposed rezoning to a residential zone district will not have a direct impact on job diversity in the neighborhood.

# Elyria & Swansea Neighborhoods Plan

This neighborhood plan was adopted by City Council in 2015 and applies to the subject property. It designates the subject property as being within a traditional residential area with a single-family duplex concept land use and a maximum building height of 2.5 stories. "Single family duplex residential areas are moderately dense areas that are primarily residential" (p. 26). The subject property is also outside the area of change, suggesting it should remain residential in use and at a similar development intensity.

Therefore, the rezoning request to U-RH-2.5 is consistent with the concept land use and recommended building heights guidance in the plan. It is also consistent with several plan policies, including:

- Establish a Balance Land Use Strategy Recommendations, B.2 Establish a Strong Compilation of Land Uses That Balances the Needs of Residents, Commerce, and Industry: Single Family Duplex residential areas are moderately dense areas that are primarily residential. There is a mixture of housing types, including single-family houses, duplexes, rowhouses, and small apartment buildings (p. 26).
- Establish a Balance Land Use Strategy Recommendations, B.3 Increase Housing Choices: Encourage investment in new housing to expand the total number of residences and to provide for a diversity of housing types to bring more people of all ages and income levels into the neighborhood (p. 29).
- Improve Access to Housing, Jobs, Services & Education Recommendations, B.23 Increase Access
  to Housing: Provide a broad range of housing types by allowing for moderate increases in
  density and household economic stabilization by allowing options that supplement an existing
  single-family home, including accessory dwelling units, duplexes and tandem houses (p. 46).
- Traditional Residential Areas: Reverse the trend of a declining population and expand housing throughout the neighborhood (p. 88).
- E.1 Update the Neighborhood Context as the Denver Zoning Code's Urban Neighborhood Context, as opposed to the currently mapped Urban Edge Context, better reflects the use of alley, limiting or prohibiting curb cuts for street access, and the continuation of detached sidewalks where possible (p. 88).
- E.2 Encourage Investment in Residential Areas of Stability: Explore opportunities to introduce building forms, consistent with the single-family duplex land designation, such as accessory dwelling units, duplex or tandem houses and rowhouses (p. 88).
- Increase the local supply of relatively affordable housing units in the neighborhood. A modest increase in housing density could add more people to the limited neighborhood population and support commercial retail and other desired services in the neighborhood (p. 89).

The proposed U-RH-2.5 zone district complies with the plan's goal of shifting the area into an Urban context zoning and would facilitate residential investment in the neighborhood, increasing the supply of available housing, consistent with the policies and goals of the Elyria & Swansea Neighborhoods Plan.

### 12.4.10.7.B. Uniformity of District Regulations and Restrictions

The proposed rezoning to U-RH-2.5 will result in the uniform application of zone district building form, use and design regulations.

#### 12.4.10.7.C. Public Health, Safety and General Welfare

The proposed official map amendment furthers the public health, safety, and general welfare through implementation of the city's adopted land use plans. The proposed rezoning would also facilitate increased housing density near services and amenities and promote a walkable, urban neighborhood within walking distance to public transit. Additionally, this property has been a nuisance to neighbors in this area for at least 15 years while it has been vacant. By re-activating this property with homeowners, this rezoning would help increase safety by fostering additional eyes and ears of neighbors that care

about their home and neighborhood. In addition, the Community Land Trust, Tierra Colectiva, serves as a steward both to the land, and the families that live on the land to steward the property for affordability of a safe home in good condition and stability/wellbeing of the homeowners. By increasing units in the CLT, the CLT also increases capacity to be able to steward other parcels of land and intends to green small parcels for the community in the short-term future. In the long term, depending on the vision and planning work in the community, the CLT could steward increased services, food access, local retail, non-profits, and ongoing affordable housing throughout the GES neighborhoods. The CLT is run by its members, who are neighbors that live in GES (80216).

### 12.4.10.8.A. Justifying Circumstances

The Elyria Swansea neighborhood has seen significant change over the last few years including major construction projects like the National Western Complex and the Interstate 70 expansion. The I-70 project, in particular, has resulted in the loss of housing units in the neighborhood, justifying this rezoning to help add some of those units back to stabilize the neighborhood. In addition, the city adopted the Elyria & Swansea Neighborhoods Plan in 2015 and Blueprint Denver in 2019, both of which included new plan direction for the subject property to allow more types of housing and change the zoning context to Urban. The combination of changes in the neighborhood and new neighborhood plan direction justify the proposed rezoning with the map amendment to U-RH-2.5 being in the public interest.

# 12.4.10.8.B. Consistency with Neighborhood Context Description, Zone District Purpose and Intent Statements

The proposed U-RH-2.5 zone district is within the Urban Neighborhood Context. The neighborhood context generally consists of primarily single-unit and two-unit residential uses, and small-scale multi-unit residential uses and commercial areas are typically embedded in residential areas. The Urban Neighborhood Context consists of a regular pattern of block shapes surrounded by an orthogonal street grid, providing a pattern of pedestrian and vehicular connections and a consistent presence of alleys. Block sizes and shapes are consistent and include detached sidewalks, tree lawns, street and surface parking, and landscaping in the front setback. Residential buildings typically have consistent, moderate front setbacks, shallow side setbacks and consistent orientation. The Urban Neighborhood Context is characterized by low-scale buildings except for some mid-rise commercial and mixed-use structures, particularly at nodes or along arterial streets. There is a balance of pedestrian, bicycle and vehicle reliance with greater access to the multi-modal transportation system (DZC, Division 5.1). It is appropriate to apply zoning within the Urban Neighborhood Context at this location through the adopted plan vision described earlier as well as the existing context. The proposed rezoning to U-RH-2.5 will enable development that is consistent with the neighborhood context description.

According to DZC 5.2.2.1.A, the general purpose of the Residential zone districts is to promote and protect residential neighborhoods within the character of the Urban Neighborhood Context. The building form standards, design standards, and uses work together to promote desirable residential areas. Lot sizes are consistent within an area, and lot coverage is typically medium to high accommodating a consistent front and side yard. The standards of the two unit and row house districts promote existing and future patterns of lower scale multi-unit building forms that address the street in the same manner as an urban house building form. The regulations provide certainty to property owners, developers, and neighborhoods about the limits of what is allowed in a residentially-zoned area. These regulations are also intended to reinforce desired development patterns in existing

neighborhoods while accommodating reinvestment. The rezoning to U-RH-2.5 is consistent with the zone district general purpose and recognizes the existing residential context.

Specifically, U-RH-2.5 is a multi-unit district that allows up to a two and a half story rowhouse building form. It also allows the urban house, detached accessory dwelling unit, duplex, and tandem house building forms. The proposed zone district recognizes both the subject site's existing condition and surrounding context, fulfilling this Specific Intent statement.

### **Unanticipated Community Need**

In 2014 and 2015, the City and County of Denver adopted neighborhood plans for the Globeville and Elyria-Swansea (GES) neighborhoods, a time that directly preceded the housing crisis in Denver. The City acknowledged the threat of displacement in GES through the 2016 Mitigating Involuntary Displacement Study, labeling the GES neighborhoods "susceptible to gentrification," and shows extensive research about the conditions and factors of gentrification that are impacting Globeville Elyria and Swansea. In addition, public and private interests have broken ground on massive investment projects that equate to over 2 Billion dollars of public funding. The (2018) City's Housing an Inclusive Denver makes recommendations that include Community Land Trusts (CLT) to create stability in vulnerable neighborhoods. Specifically in the GES neighborhoods, the plan acknowledges that there is a need to balance the housing costs that have risen; and replace the homes that have been lost (over 100), in part due to public investments including the National Western Center, 4 new Transit Stations, and Central I 70 expansion. While the existing neighborhood plans point out certain needs in GES, they focus on land use and offer few strategies to overcome the challenges in the GES neighborhoods that are displacing current residents at drastic rates. The neighborhood plans largely ignore the majority Latino families in this neighborhood and the high number of Spanish monolingual residents in the community; and the corresponding redlining and environmental racist policies enacted and ongoing in these areas. The plans understate the need for cultural sensitivity and dedicate little attention to strategically responding to the need for families to maintain stability and stay in the neighborhoods they have built. With a history of disinvestment and a reality of 2 multi-billion projects entering construction periods, the array of issues that plague health and housing in the GES area are multi-faceted and susceptible to prospecting and interests outside of the neighborhood residents. In The Peoples' Survey: A Story of Displacement, the GES Coalition conducted research and published a report in July 2017. This report helped identify the severity of displacement facing the GES community. GES is not a lost cause, but rather GES neighbors are resilient, and the community itself is an irreplaceable asset required to solve affordable housing challenges.

The GES Affordable Housing Collaborative (GES Coalition, Brothers Redevelopment Inc., Colorado Community Land Trust—Habitat for Humanity Metro Denver), through its partnership, is addressing both community desire to drive the development while staying within the current and future context of adopted and relevant plans. This collaborative is moving forward "Tierra Colectiva" as a CLT in GES that will continue to serve and stabilize neighbors in GES in perpetuity. In this all not-for-profit affordable housing partnership collaborative, Brothers Redevelopment is the land owner/developer, Habitat for Humanity—Colorado Community Land Trust is the incubator and land steward of Tierra Colectiva CLT and the GES Coalition maintains the community transitional board, the membership, and the build out of the homeowner pipeline for Tierra Colectiva. All organizations bring important expertise to the table to make this unique effort for deeply permanently affordable homeownership work.

The GES Coalition's recent Equitable Development Planner (wedecidethefuture.net) also addresses the deep roots that cause displacement in our current political context; and presents a new vision for

equitable development practices including the reparative practices of Tierra Colectiva.

# **Anticipated Project Outcomes**

The GES Community Land Trust, Tierra Colectiva is both a mechanism for affordability in perpetuity and an anti-displacement movement that is directed by GES community residents affected by involuntary displacement. This development is close to the 40/Colorado transit station, jobs, and the schools, services, family and friends that neighbors being displaced depend on in their community. We are building 3-bedroom, 2.5-bathroom units for families (priced at 50-70AMI) that are transitioning to homeownership from very unstable rental situations.

In these units, families are able to stay in place close to family, work, school, services and destinations in their community thus reducing greenhouse gas emissions. The units each have yards, trees, raised garden beds, and new and efficient appliances and windows that reduce inefficient uses of energy and improve air quality.