Villa Park, Barnum, and Barnum West

Map Amendment #2021I-00116: from E-SU-D and E-SU-Dx to E-SU-D1 and E-SU-D1x

Date: 03/29/2022

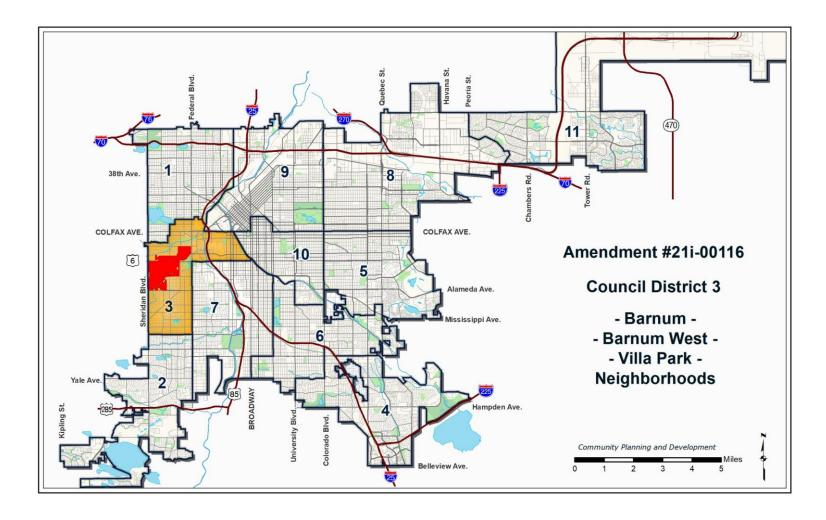


Purpose of Map Amendment

- Sponsored by Council Member Jamie Torres
- Map Amendment: Rezone all properties with single-unit residential zoning in portions of Villa Park, Barnum, and Barnum West to allow ADUs
- Portions of these neighborhoods already allow for ADUs

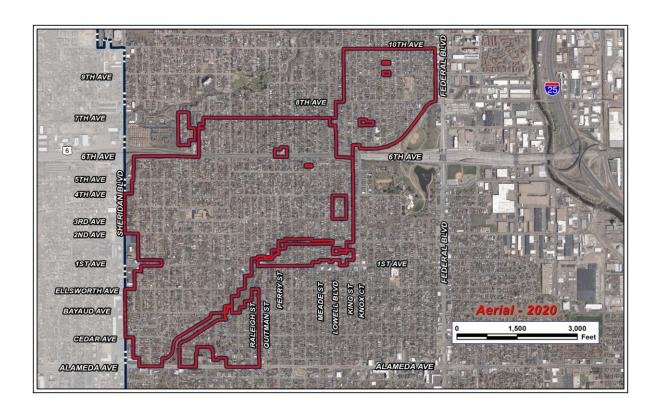


Council District 3: Torres





Request: E-SU-D1 and E-SU-D1x



- Nearly 3,000 parcels
- Approximately 439 acres
- Urban <u>E</u>dge Neighborhood
 Context -<u>S</u>ingle-<u>U</u>nit Residential
 Use allowing <u>accessory</u>
 <u>dwelling units</u>
- Requesting rezoning to facilitate accessory dwelling units

Reminder: Approval of a rezoning is not approval of a proposed specific development project

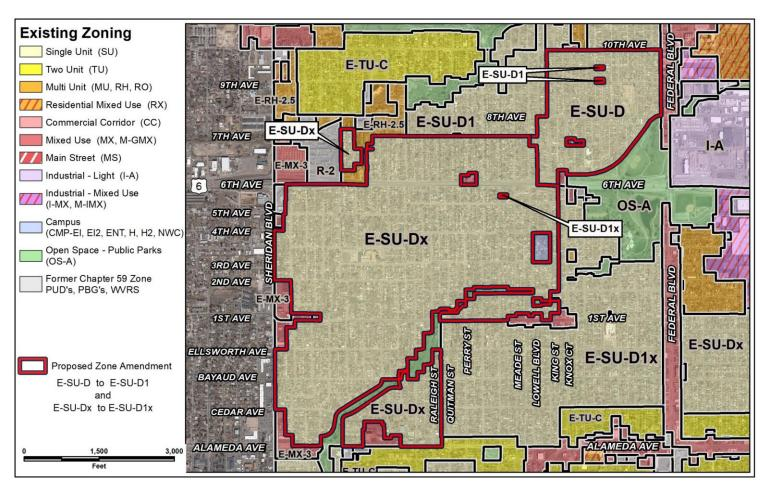


Existing Context Overview

- Zoning
- Land Use
- Building Form/Scale



Existing Zoning



- Current zoning: E-SU-D and E-SU-Dx
- Surrounding zoning: E-SU-D1, E-SU-D1x, E-MX-3, OS-A, E-RH-2.5
- Contained within the rezoning area are three properties previously rezoned to E-SU-D1 and E-SU-D1x to allow ADUs.



Historic Structure

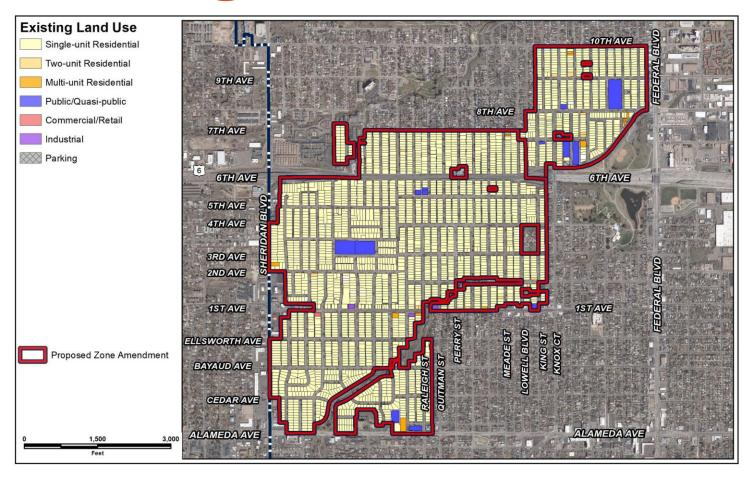


666 King Street

 Development would be subject to landmark review and regulations that currently exist on property



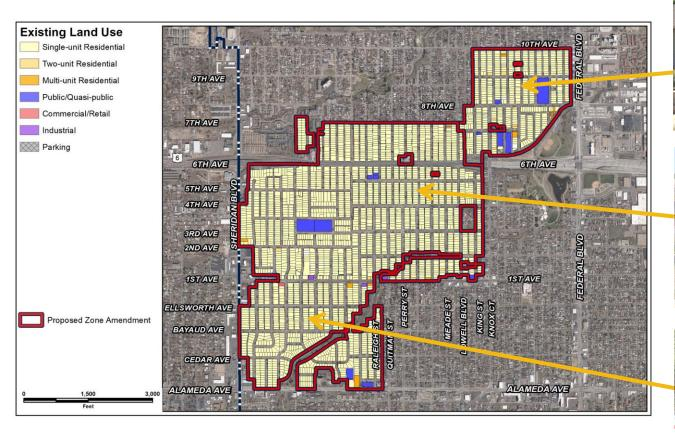
Existing Land Use



- Single-unit residential, public/quasi public, handful of two- and multiunit residential uses
- Adjacent to commercial, office, mixed use, public/quasi public, park/open space, singleunit residential, two-unit residential, multi-unit residential



Existing Context - Built Form/Scale

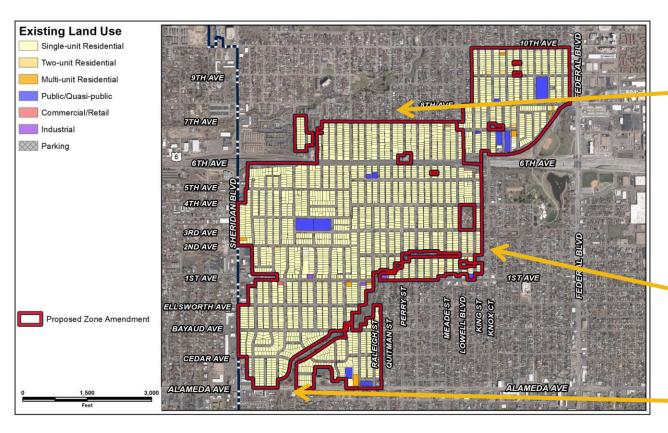








Existing Context - Built Form/Scale









Public Outreach: June 2021 – August 2021

- Created a public facing website
- Mailed postcards to every household in the rezoning area
- Went door-to-door twice to share 3,000 flyers with every household
- Posted flyers at 19 community locations with contact information
- Posted yard signs at 8 community locations
- Presented to Villa Park Neighborhood Association & Community Coalition of Barnum
- Sent notice to 13 Registered Neighborhood Organizations
- Provided a bilingual phone line for 43 neighbors to ask questions and express support or opposition
- Hosted two virtual office hour sessions
- Hosted two virtual townhalls
- Hosted on in-person townhall, with Spanish interpretation
- Collected 140 surveys





Process

- Informational Notice: 12/8/2021
- Planning Board Notice Posted: 3/1/2022
- Planning Board Public Hearing (unanimously recommended approval): 3/16/2022
- LUTI Committee: 3/29/2022
- City Council Public Hearing (tentative): 5/9/2022



Public Comment

- RNOs: letters of support from Community Coalition for Barnum and Villa Park Neighborhood Association
- Members of the public
 - Detailed survey response comments, majority in support, included with application
 - Staff has received 4 letters in opposition and 31 comments in support



Review Criteria

Denver Zoning Code Review Criteria

- 1. Consistency with Adopted Plans
- 2. Uniformity of District Regulations
- 3. Further Public Health, Safety and Welfare

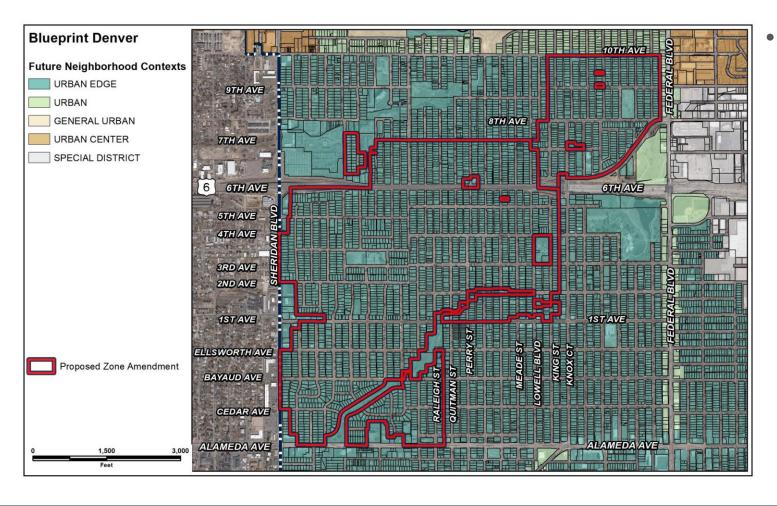


Review Criteria

Denver Zoning Code Review Criteria

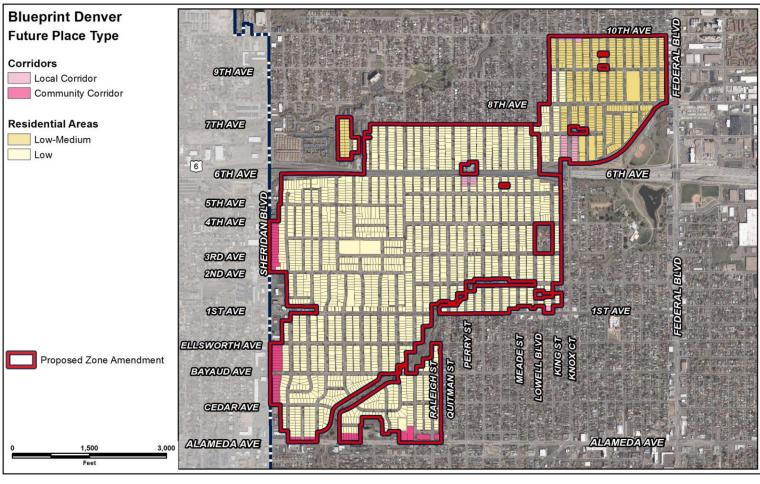
- 1. Consistency with Adopted Plans
 - Comprehensive Plan 2040
 - Blueprint Denver
 - HOST: Five Year Strategic Plan
 - Villa Park Neighborhood Plan
 - Barnum/Barnum West Neighborhood Plan
- 2. Uniformity of District Regulations
- 3. Further Public Health, Safety and Welfare





Urban Edge Context

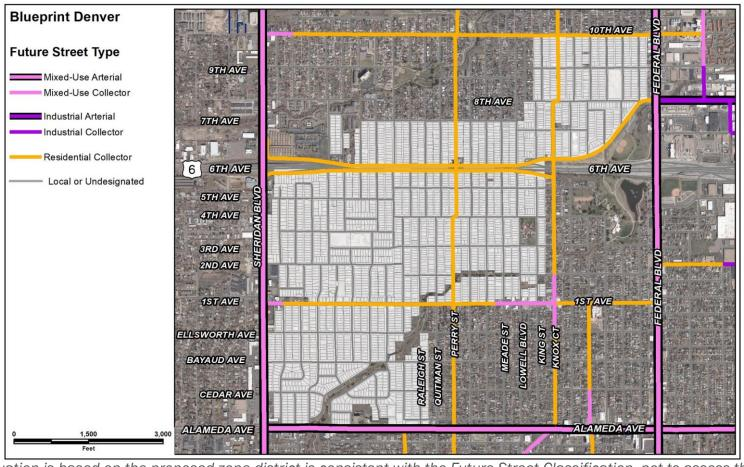
- Residential areas generally are single-unit and two-unit uses, with some low-scale multi-unit embedded throughout and commercial/mixed use development found along main corridors
- mix of suburban and urban elements— streets may be rectangular or curved and alleys are sometimes present



- Low Residential
 - Predominantly single- and two-unit uses
 - Accessory dwelling units are appropriate
- Low-Medium Residential
 - Mix of low- to mid-scale multi-unit residential options
- Local and Community Corridor
 - May also include some residential options

Evaluation is based on the proposed zone district is consistent with the Future Street Classification, not to assess the traffic impacts of a specific development proposal.

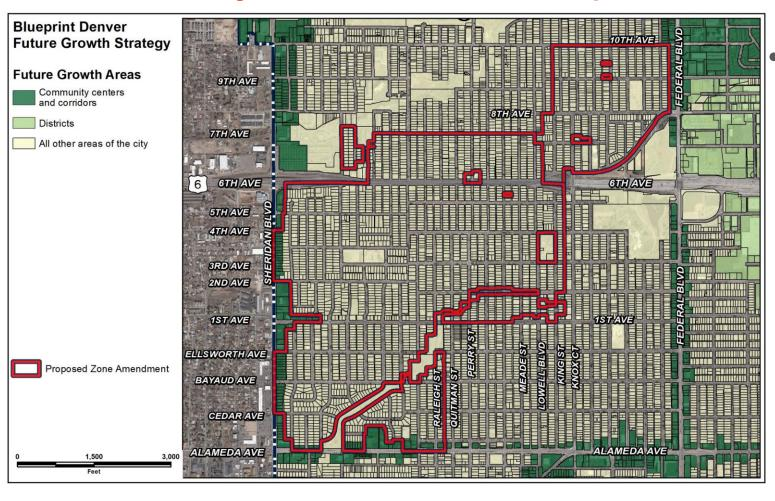




- Future Street Type
 - Federal, Sheridan,
 Alameda: Mixed Use Street
 Arterial
 - 10th, 6th, and 1st Aves;
 Perry, and Knox Streets:
 Residential Collector
 - 1st Ave and Perry St are identified as Mixed Use Collectors for short nearby segments

Evaluation is based on the proposed zone district is consistent with the Future Street Classification, not to assess the traffic impacts of a specific development proposal.





- Growth Areas Strategy:
 All other areas of the city
 - 10% jobs by 2040
 - 20% housing by2040

Community Centers and Corridors

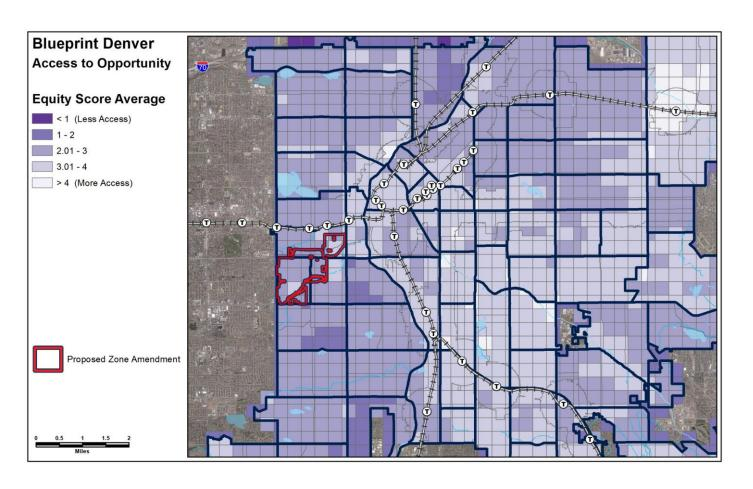
- 20% jobs by 2040
- 25% housing by2040



Additional Policies

- Land Use & Built Form, Housing, Policy 4: "Diversify housing choice through the expansion of accessory dwelling units throughout all residential areas."
- Land Use & Built Form, General, Policy 11: "Implement plan recommendations through city-led legislative rezonings and text amendments."
- Land Use and Built Form: General, Policy 5: "Integrate mitigation of involuntary displacement of residents and/or businesses into major city projects"

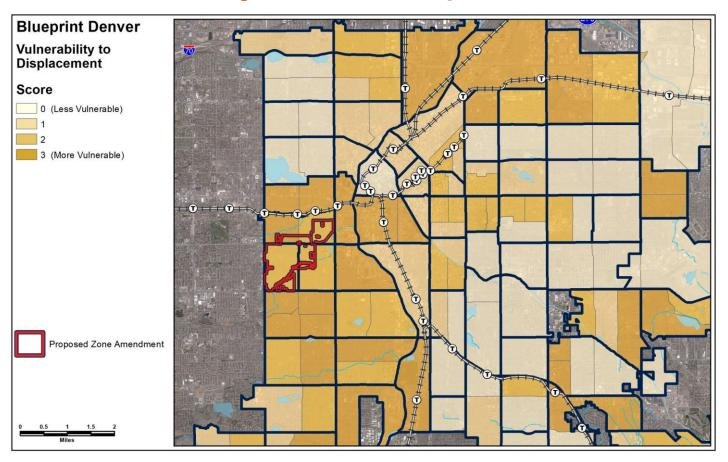




Access to Opportunity

- Average Access
 - Low access to healthcare, grocery stores, and transit
 - High access to parks and Centers and Corridors
- Proposed rezoning will increase housing in area with access to jobs, services, and parks





Vulnerability to Involuntary Displacement

- More Vulnerable, based on two metrics:
 - Median household income
 - Educational attainment
- Expand housing options, wealthbuilding tool, opportunity to keep current residents in place

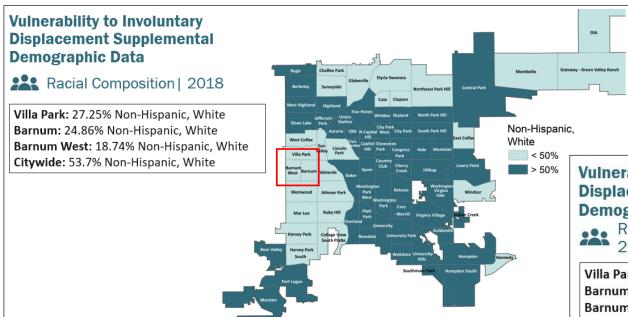


Blueprint Denver Equity Concepts & Analysis

- Supplemental data highlights demographic changes and housing market conditions for an area.
- Helpful to better understand vulnerability to displacement, including how the demographics of an area have changed over time.
- The area scores as more vulnerable and some data points help tell a story of recent economic and demographic changes



Supplemental Data - Racial Composition

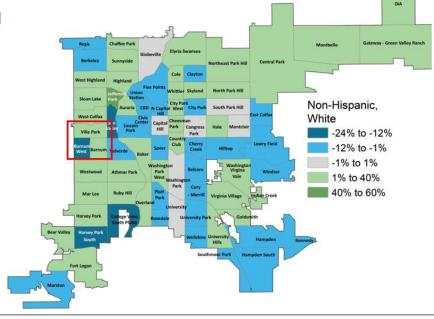


- Villa Park and Barnum have seen a greater increase in non-Hispanic, white people than the citywide percentage
- Barnum West has seen a decrease in the non-Hispanic, white population

 Villa Park, Barnum, and Barnum West are much more diverse than the citywide average

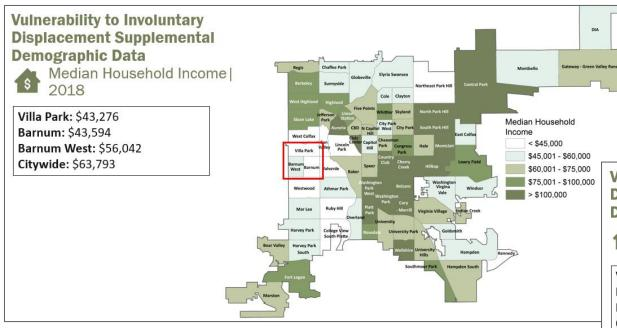


Barnum: ↑19.56% Barnum West: ↓12.36% Citywide: ↑1.13%

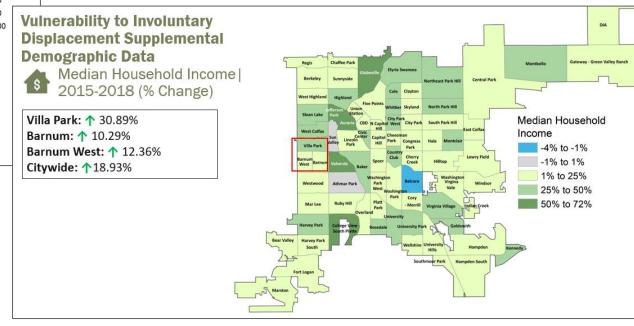




Supplemental Data - Median Household Income

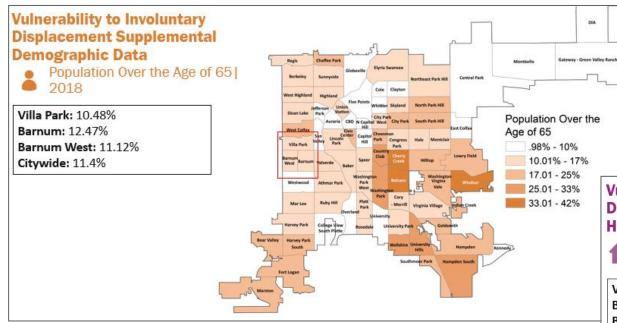


 Villa Park, Barnum, and Barnum West have seen an increase in median household income, particularly Villa Park All three neighborhoods have a lower median household income

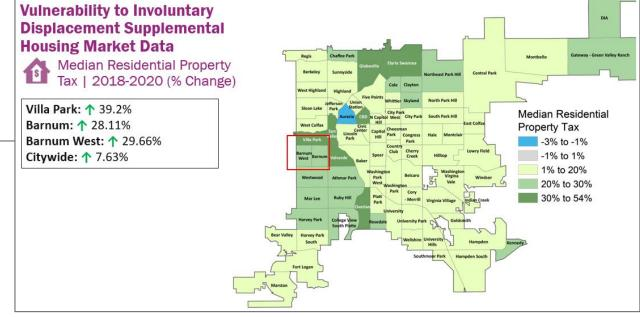




Supplemental Data - Population 65+

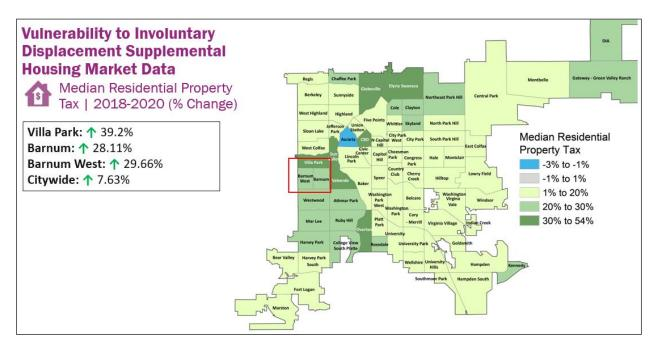


 All three neighborhoods are increasing in population 65+ much faster than the city average Villa Park, Barnum, and Barnum West have a similar percentage of the population over the age of 65 as Denver

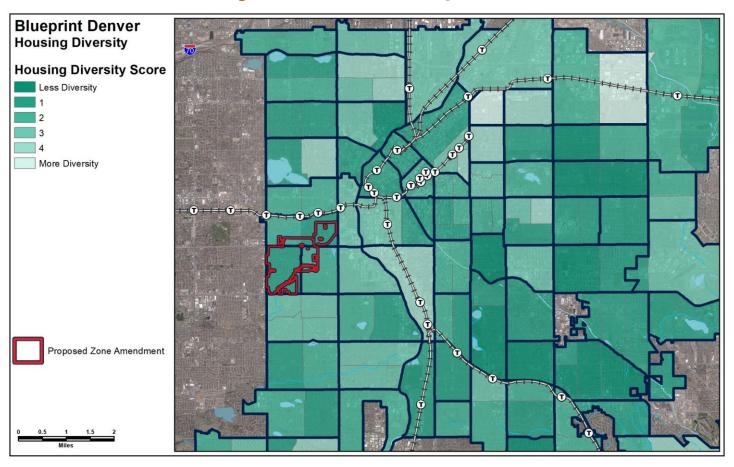




Supplemental Data - Median Residential Property Tax



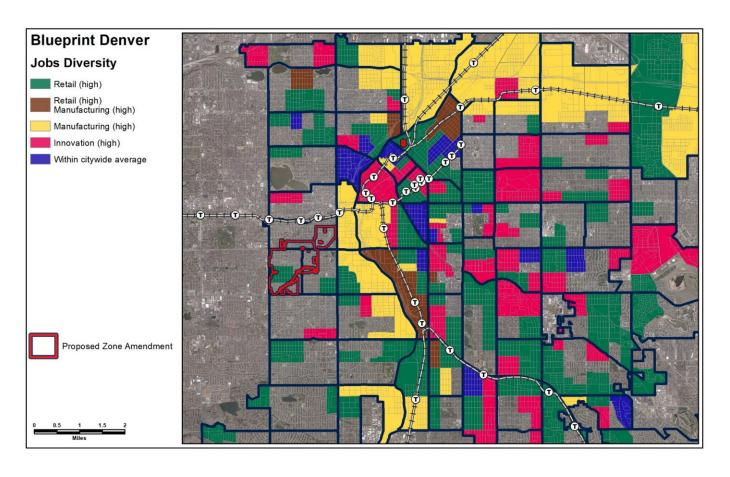
 Villa Park, Barnum, and Barnum West have seen more significant increases in property tax than the citywide average



Housing Diversity

- Below Average Diversity
 - Missing middle
 - Housing costs
 - Affordable units
- New housing type, typically smaller and lower-cost





Jobs Diversity

- More retail
- Limited impact on jobs diversity



Companion Efforts Addressing Equity

- Reducing Barriers and the West Denver Pilot Program:
 - West Denver Renaissance Collaborative (WDRC) West Denver Single Family Plus Accessory Dwelling Unit Pilot Program
 - Enables moderate- and low-income homeowners design, finance, and build an ADU in nine west Denver neighborhoods, including Villa Park, Barnum, and Barnum West

ADU Resources:

- WDRC developed an ADU handbook for residents who want to learn more about ADU but do not qualify for the pilot program
- CPD has a permitted guide
- ADUs in Denver Project to make it easier to create ADUs and to make sure they fit in with the different types of neighborhood contexts




Consistency with Plans: HOST Five Year Strategic Plan

Goal 4: Advance Citywide and Regional Approaching, including Policy and Legislative Approaches
Strategy: "Support efforts to advance key land use strategies to advance affordable housing outlined in Blueprint Denver. These include: Diversify housing choice through the expansion of accessory dwelling units and remove barriers to construction."




Consistency with Plans: Villa Park Neighborhood Plan



Land Use and Zoning Recommendations

- Strategy LZ-2: "Discourage development that is incompatible with the scale and quality of the neighborhood"
- Applies to properties north of 6th Ave

Consistency with Plans: Barnum/Barnum West Neighborhood Plan



Land Use and Zoning Goals:

- Goal 4: upgrade the present housing stock
- Goal 6: discourage the rezoning of property which does not offer a clear advantage to the neighborhoods
- Goal 7: maintain present low density residential character
- Goal 8: maintain or upgrade the quality of lowdensity residential property
- Goal 9: encourage the construction of new lowdensity housing
- Applies to properties south of 6th Ave



Review Criteria Denver Zoning Code Review Criteria

- 1. Consistency with Adopted Plans
- 2. Uniformity of District Regulations
- 3. Further Public Health, Safety and Welfare



CPD Recommendation

1. Staff recommends the Land Use, Transportation, and Infrastructure Committee move the map amendment proposal #2021I-00116, rezoning of E-SU-D and E-SU-Dx to E-SU-D1 and E-SU-D1x, forward to a vote of the full City Council.

