Community Planning and Development

Planning Services



201 W. Colfax Ave., Dept. 205 Denver, CO 80202 p: 720.865.2915 f: 720.865.3052 www.denvergov.org/CPD

TO: Denver City Council

FROM: Francisca Penafiel, Associate City Planner

DATE: April 21, 2022

RE: Official Zoning Map Amendment Application #2021I-00190

Staff Report and Recommendation

Based on the criteria for review in the Denver Zoning Code, Staff recommends **approval** for Application #2021I-00190.

Request for Rezoning

Address: 2039 South Williams Street

Neighborhood/Council District: University / Council District 6 – Paul Kashmann

RNOs: Denver for All, Inc., Inter-Neighborhood Cooperation (INC),

University Neighbors.

Area of Property: 9,370 square feet or 0.2 acres

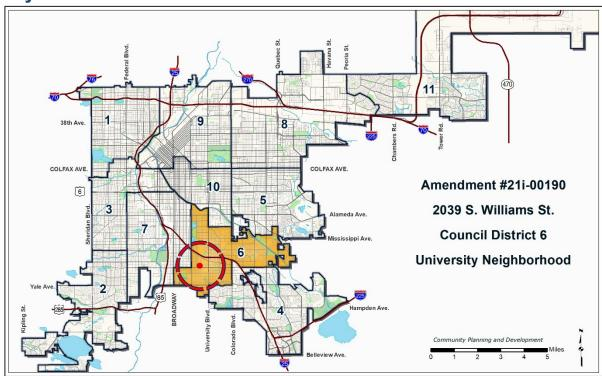
Current Zoning: U-SU-C Proposed Zoning: U-SU-C1

Property Owner(s): Elisa and Steven Maskell

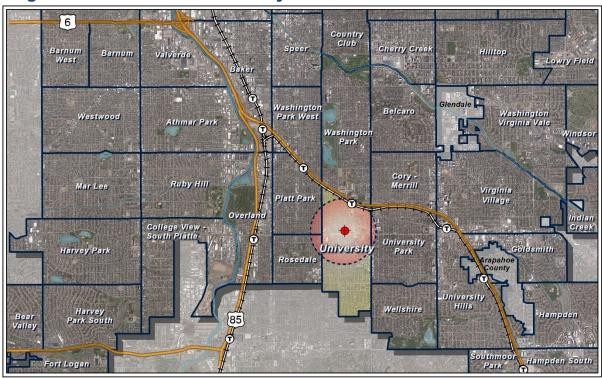
Summary of Rezoning Request

- The subject property contains a single-unit home built in 1922 located mid-block between East Asbury Avenue and East Evans Avenue, along South Williams Street.
- The property owner is proposing to rezone the property to allow an accessory dwelling unit (ADU).
- The proposed U-SU-C1, <u>U</u>rban, <u>Single-U</u>nit, <u>C1</u> (5,500 square feet minimum zone lot size allowing ADU's), zone district is intended for use in the Urban Neighborhood Context which is characterized by single-unit and two-unit uses. Single-unit residential uses are typically located along local and arterial streets and structures are usually the Urban House building form. The maximum height of the Urban House building form is 30 to 35 feet for the front 65% of the zone lot, 17 to 19 feet in the rear 35% of the zone lot. The Detached Accessory Dwelling Unit form can be a maximum height of 24 feet. Further details of the requested zone district can be found in the proposed zone district section of the staff report (below) and in Article 5 of the Denver Zoning Code (DZC).

City Location



Neighborhood Location - University



1. Existing Context

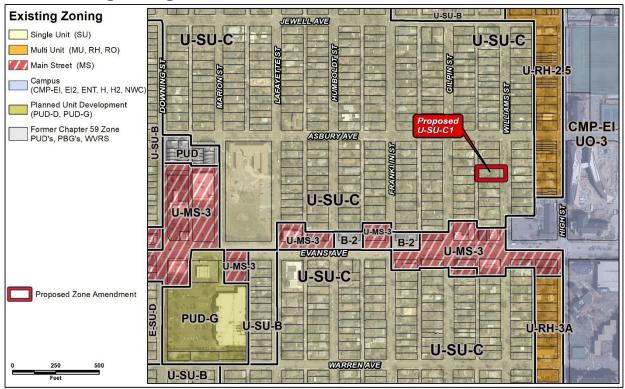


The subject property is in the University statistical neighborhood, which is characterized mostly by single-unit and two-unit residential uses with some multi-unit residential and commercial/retail uses along East Evans Avenue. Generally, there is a pattern of rectangular blocks in a street grid pattern with alley access. The subject property is located one block west of the campus for the University of Denver. It is also half block north from East Evans Avenue, where RTD bus route 21 runs east-west and 0.4 miles from South Downing Street, where RTD bus route 12 runs north-south with a 15-minute headway. The RTD light rail University of Denver station is 0.4 miles northeast from the subject property.

The following table summarizes the existing context proximate to the subject site:

	Existing Zoning	Existing Land Use	Existing Building Form/Scale	Existing Block, Lot, Street Pattern
Site	U-SU-C	Single-unit Residential	1-story house with curb cut and driveway on South Williams Street. Includes a detached ADU and parking area in the rear yard	Generally regular grid of streets; Block sizes and
North	U-SU-C	Two-unit Residential	1-story house with detached garage and parking area in the rear yard	shapes are consistent and rectangular. Detached sidewalks
South	U-SU-C	Single-unit Residential	1-story house with curb cut and driveway on South Williams Street	with tree lawns and existing alleys.
East	U-SU-C	Single-unit Residential	1- story house with alley access	Garages and on-street vehicle parking.
West	U-SU-C	Single-unit Residential	1.5-story brick house with attached garage and alley access	

2. Existing Zoning



The U-SU-C zone district is a single-unit district allowing only the Urban House primary building form on a minimum zone lot of 5,500 square feet. The maximum allowed height is 2.5 stories or 30 to 35 feet in the front 65% of the zone lot, 1 story and 17 to 19 feet in the rear 35% of the zone lot. It allows two accessory structure forms: Detached Garage and Other Detached Accessory Structure with a maximum height of 15 to 17 feet. The intent of the district is to promote and protect residential neighborhoods within the character of the Urban Neighborhood Context.

3. Existing Land Use Map



4. Existing Building Form and Scale (all images from Google Maps)



Subject Site - View of the subject property, looking west.



North - View of the properties to the north, looking west.



South - View of the property to the south, looking west.



East - View of the property to the east, looking east.



West - View of the properties to the west (across the alley, on South Gilpin Street), looking east.

Proposed Zoning

The U-SU-C1 is a single unit zone district with a minimum zone lot of 5,500 square feet that allows only an Urban House primary building form. A variety of residential and civic uses are permitted as primary uses in the U-SU-C1 district. Compared to the U-SU-C district, U-SU-C1 introduces the accessory dwelling unit use and Detached Accessory Dwelling Unit (DADU) building form. The Detached Accessory Dwelling Unit building form has a maximum height of 1.5 stories or 24 feet. A bulk plane that raises 10 feet vertically from the side interior or side street zone lot line, then slopes 45 degrees also applies to the DADU building form. This form also allows an exemption from the 37.5% building coverage standard allowing the lesser of 50% or 500 square feet. For zone lots greater than 7,000 square feet the ADU building footprint may be a maximum of 1000 square feet.

The building forms allowed in the existing zone district and the proposed zone district are summarized below.

Design Standards	U-SU-C (Existing)	U-SU-C1 (Proposed)
Primary Building Forms Allowed	Urban House	Urban House
Maximum Height in Stories/Feet,	2.5 stories / 35 feet	2.5 stories / 35 feet
Front 65% of Zone Lot*		
Maximum Height in Stories/Feet, Rear	1 story / 17-19 feet	1 story / 17-19 feet
35% of Zone Lot		
DADU Maximum Height in	DADUs not permitted	1.5 stories / 24 feet
Stories/Feet		
Zone Lot (Min.)	5,500 square feet	5,500 square feet
Zone Lot Width (Min.)	50 feet	50 feet
Primary Street Block Sensitive Setback	Yes / 20 feet	Yes / 20 feet
Required / If not		
Side Street Setback (Min.)*	5 feet	5 feet
Side Interior Setback (Min.)*	5 feet	5 feet
Rear Alley / No Alley	12 feet / 20 feet	12 feet / 20 feet
DADU Rear Setback	DADUs not permitted	5 feet
Building Coverage per Zone Lot	37.5 %	37.5%
including all accessory structures		
(Max.), not including exceptions		
Detached Accessory Building Forms	Detached Garage, Other	Detached Accessory Dwelling
Allowed	Detached Accessory	Unit, Detached Garage, Other
	Structures	Detached Accessory
		Structures

^{*}Based on subject property width of 75 feet

Summary of City Agency Referral Comments

As part of the DZC review process, the rezoning application is referred to potentially affected city agencies and departments for comment. A summary of agency referral responses follows:

Assessor: Approved – No Response.

Asset Management: Approved – No Comments.

Development Services - Fire: Approved – No Response.

Denver Public Schools: Approved – No Response.

Development Services - Project Coordination: Approved – See Comments Below.

The proposal is to rezone from U-SU-C zoning to U-SU-C1 and any future development will be reviewed by the residential team. Project Coordinator will not be working on this project and has no comments.

Development Services - Transportation: Approved – See Comments Below.

DES Transportation approves the subject zoning change. The applicant should note that redevelopment of this site may require additional engineering, ROW dedication to the City, access changes, and/or right of way improvements. The extent of the required design and improvements will be determined once this property begins the redevelopment process.

Development Services - Wastewater: Approved – No Response.

Parks and Recreation: Approved – No Comments.

Public Health and Environment: Approved – No Comments.

Public Works – City Surveyor: Approved – No Comments.

Public Review Process

Date

CPD informational notice of receipt of the rezoning application to all affected members of City Council, registered neighborhood organizations, and property owners:	12/27/2021
Property legally posted for a period of 15 days and CPD written notice of the Planning Board public hearing sent to all affected members of City Council, registered neighborhood organizations, and property owners:	02/01/2022
Planning Board Public Hearing: (recommended approval unanimously)	02/16/2022
CPD written notice of the Land Use, Transportation and Infrastructure Committee meeting sent to all affected members of City Council and registered neighborhood organizations, at least ten working days before the meeting:	02/15/2022
Land Use, Transportation and Infrastructure Committee of the City Council:	03/01/2022
Property legally posted for a period of 21 days and CPD notice of the City Council public hearing sent to all affected members of City Council and registered neighborhood organizations:	04/04/2022
City Council Public Hearing:	04/25/2022

Registered Neighborhood Organizations (RNOs)

To date, staff has received one letter of opposition from the University Neighbors Neighborhood Association, expressing concerns with the potential increase of number of residents, vehicles and pets this proposal could bring. The letter refers to this request for a "variance" and mentions the Board of Adjustments. An email was sent to the RNO to try and clarify that this is a rezoning process and not a variance.

Other Public Comment

To date, staff has not received any comment letters from the public.

Criteria for Review / Staff Evaluation

The criteria for review of this rezoning application are found in DZC, Sections 12.4.10.7 and 12.4.10.8, as follows:

DZC Section 12.4.10.7

- 1. Consistency with Adopted Plans
- 2. Uniformity of District Regulations and Restrictions
- 3. Public Health, Safety and General Welfare

DZC Section 12.4.10.8

- 1. Justifying Circumstances
- Consistency with Neighborhood Context Description, Zone District Purpose and Intent Statements

1. Consistency with Adopted Plans

The following adopted plans apply to this application:

- Denver Comprehensive Plan 2040 (2019)
- Blueprint Denver (2019)

Denver Comprehensive Plan 2040

The proposed rezoning is consistent with many of the adopted *Denver Comprehensive Plan 2040* strategies, including:

• Equitable, Affordable and Inclusive Goal 2, Strategy A – "Create a greater mix of housing options in every neighborhood for all individuals and families" (p. 28).

U-SU-C1 allows for an additional dwelling unit that is accessory to the primary single-unit dwelling use and introduces a new housing type to a largely single-unit neighborhood. Accessory dwelling units can provide housing for individuals or families with different incomes, ages, and needs compatible with the single-unit homes that characterize most of the University neighborhood.

• Strong and Authentic Neighborhoods Goal 1, Strategy B – "Ensure neighborhoods offer a mix of housing types and services for a diverse population" (p. 34).

The proposed rezoning would allow infill development appropriate for the surrounding neighborhood that broadens the range of housing types available.

• Environmentally Resilient Goal 8, Strategy A – "Promote infill development where infrastructure and services are already in place" (p. 54).

The proposed map amendment will allow an additional housing unit on the site of an existing single-unit home where infrastructure and services such as water, stormwater, and streets already exist. This allows Denver to grow responsibly and promotes land conservation.

Blueprint Denver

Blueprint Denver was adopted in 2019 as a supplement to Comprehensive Plan 2040 and establishes an integrated framework for the city's land use and transportation decisions. Blueprint Denver identifies the subject property as part of a Low Residential future place within the Urban future neighborhood context and provides guidance on the future growth strategy for the city.

Blueprint Denver Future Neighborhood Context



In *Blueprint Denver*, future neighborhood contexts are used to help understand differences between land use, built form, and mobility at a high scale, between neighborhoods. The subject site is shown on the context map as Urban neighborhood context, the description of which is used to guide appropriate zone districts (p. 66). The Urban neighborhood context is described as containing "small multi-unit residential and low-intensity mixed-use buildings typically embedded in single-unit and two-unit residential areas" with grid block patterns and alley access (p. 222).

U-SU-C1 is a zone district within the Urban neighborhood context in the Denver Zoning Code. The Urban residential zone districts are "intended to promote and protect residential neighborhoods within the character of the Urban Neighborhood Context" and "the building form standards, design standards and uses work together to promote desirable residential areas" (DZC 5.2.2.1). U-SU-C1 is consistent with the Blueprint future neighborhood context of Urban because it will promote the residential character by allowing single-unit residential uses with a low-scale accessory dwelling unit that will be compatible with the existing residential area.

Blueprint Denver Future Place



The subject site is designated within a Low Residential future place type on the *Blueprint Denver* Future Place map. This place type is "predominately single- and two-unit uses on smaller lots. Accessory dwelling units and duplexes are appropriate and can be thoughtfully integrated where compatible," and "building heights are generally up to 2.5 stories in height" (p. 230). U-SU-C1 is a single-unit residential zone district that allows for an additional dwelling unit accessory to a primary single-unit residential use, which is consistent with the Low Residential future place type description. It allows the Urban House building form, which has a maximum height of 2.5 stories, also consistent with the Future Place designation.

Blueprint Denver Future Street Types

In *Blueprint Denver*, street types work together with the future place to evaluate the appropriateness of the intensity of the adjacent development (p. 67). *Blueprint Denver* classifies South Williams Street as Local or Undesignated Future Street Type, which "can vary in their land uses and are found in all neighborhood contexts. They are most often characterized by residential uses." (p. 161). The proposed U-SU-C1 district is consistent with this description because it allows for primarily residential uses.

Blueprint Denver Growth Strategy



Blueprint Denver's growth strategy map is a version of the future places map, showing the aspiration for distributing future growth in Denver (p. 51). The subject property is part of the "All other areas of the city" growth area. These areas anticipate experiencing around 20% of new housing growth and 10% of new employment growth by 2040 (p. 51). This growth area is "mostly residential areas with embedded local centers and corridors, take a smaller amount of growth intended to strengthen the existing character of our neighborhoods" (p. 49). The proposed map amendment to U-SU-C1 will allow low-intensity growth to the number of households in this area by allowing an accessory dwelling unit.

Blueprint Denver Strategies

Blueprint Denver provides additional recommendations related to rezoning to allow for ADUs.

 Policy 4 Strategy E - A citywide approach to enable ADUs is preferred. Until a holistic approach is in place, individual rezonings to enable ADUs in all residential areas, specifically where proximate to transit, are appropriate. Unless there is a neighborhood plan supporting ADUs, rezonings should be small in area in order to minimize impacts to the surrounding residential area (p. 84).

In this case, the requested rezoning is a single lot in a residential area within a few blocks of a bus routes. This rezoning to an ADU zone district will have minimal impacts on the surrounding neighborhood and is consistent with *Blueprint Denver* recommendations.

2. Uniformity of District Regulations and Restrictions

The proposed rezoning to U-SU-C1 will result in the uniform application of zone district building form, use and design regulations.

3. Public Health, Safety and General Welfare

The proposed official map amendment furthers the public health, safety, and general welfare of the city through implementation of the city's adopted land use plan which recommends "the expansion of accessory dwelling units throughout all residential areas" (*Blueprint Denver* p. 84). The proposed rezoning would also provide the benefit of an additional housing unit that is compatibly integrated into the surrounding neighborhood.

4. Justifying Circumstance

The application identifies the adoption of *Blueprint Denver* as the Justifying Circumstance under DZC Section 12.4.10.8.A.4, "Since the date of the approval of the existing Zone District, there has been a change to such as degree that the proposed rezoning is in the public interest. Such a change may include: Changed or changing conditions in a particular area, or in the city generally; or a city adopted plan; or that the city adopted the Denver Zoning Code and the property retained Former Chapter 59 zoning."

As discussed above, *Blueprint Denver* specifically recommends the city diversify housing choice through the expansion of accessory dwelling units throughout all residential areas. The plan was adopted after the date of approval of the existing zone district. Therefore, this is an appropriate justifying circumstance for the proposed rezoning.

5. Consistency with Neighborhood Context Description, Zone District Purpose and Intent Statements

The requested U-SU-C1 zone district is within the Urban Neighborhood Context. The neighborhood context is "primarily characterized by single-unit and two-unit residential uses" and "single-unit residential structures are typically the Urban House building form" (DZC, Section 5.1.1). These areas consist of "regular pattern of block shapes" and "a consistent presence of alleys" (DZC, Section 5.1.2). The University neighborhood consists of mostly single and two-unit residential uses in rectangular blocks with alley access. The proposed rezoning to U-SU-C1 is consistent with the neighborhood context description.

The general purpose of residential zone districts in this context is "to promote and protect residential neighborhoods within the character of the Urban Neighborhood Context. The building form standards, design standards, and uses work together to promote desirable residential areas. Common residential characteristics are recognized but variation is accommodated" (DZC, Section 5.2.2). The proposed U-SU-C1 district is consistent with the context description and the zone district general purpose because it will

help preserve the existing single-unit use, form, and streetscape of the immediate area while allowing a small-scale ADU in the rear yard.

The specific intent of the U-SU-C1 zone district is "a single unit district allowing urban houses and detached accessory dwelling units with a minimum zone lot area of 5,500 square feet. Blocks typically have a consistent pattern of 50-foot-wide lots. Setbacks and lot coverage standards accommodate front and side yards similar to U-SU-C but allowing a detached accessory dwelling unit building form in the rear yard" (DZC, 5.2.2.2.H.) The subject site is in an area where Urban houses 50-foot wide lots are common. The site at 2039 South Williams Street is 9,370 square feet with a width of 75 feet. The adopted plan direction recommends allowing detached accessory dwelling units. Therefore, rezoning this site would be consistent with the specific intent of the zone district.

Attachments

- 1. Application
- 2. Comment Letter



PROPERTY OWNER INFORMATION*

REZONING GUIDE

ADU Rezoning Application Page 1 of 4

PROPERTY OWNER(S) REPRESENTATIVE**

Accessory Dwelling Unit Zone Map Amendment (Rezoning) - Application

X CHECK IF POINT OF	CONTACT FOR APPLICATION			CHECK IF POINT O	DE CONTACT FOR APPLICATION
Property Owner Name	Steve and Elise Maske	[]		Representative Name	
Address	2350 S Clayton St			Address	
City, State, Zip	Denver, CO 80210			City, State, Zip	
Telephone	303-717-1213			Telephone	
Email	maskell.elise@gmail.cor	n		Email	
by owners (or authorized re	mendment applications must be epresentatives) of at least 51% o ct to the rezoning. See page 4.	e initiated f the total		**Property owner shall p sentative to act on his/h	provide a written letter authorizing the repre- ner behalf.
SUBJECT PROPERTY	INFORMATION	100 to 200			
Location (address):		2039 8	3 V	Villiams St., Denver,	CO 80210
Assessor's Parcel Numbers:		05262-14-025-000			
Area in Acres or Square Feet:		9,370 s	9,370 sf = .22 acres		
Current Zone District(s):		U-SU-(<u> </u>		
PROPOSAL					1000 1000 1000 1000 1000 1000 1000 100
Proposed Zone District:		U-SU	J-C	1	
PRE-APPLICATION INFORMATION					
Did you have a pre-application meeting with Development Services Residential Team?				es, state the meeting da o, describe why not	08/26/2021
Did you contact the City Coing this application ?	ouncil District Office regard-			es, state date and meth o, describe why not (in	nod <u>Email -7/13/2021</u> outreach attachment)

Return completed form to rezoning@denvergov.org

Last updated: November 10, 2020

201 W. Colfax Ave., Dept. 205

Denver, CO 80202

720-865-2974 - rezoning@denvergov.org

REZONING GUIDE

ADU Rezoning Application Page 2 of 4

REVIEW CRITERIA -	AFFIRM THE PROPOSED ADU REZONING COMPLIES WITH THE CRITERIA BELOW BY CHECKING THE BOX
General Review Criteria: The proposal must comply with all of the general review criteria. (Check box to the right to affirm) DZC Sec. 12.4.10.7	Consistency with Adopted Plans: The proposed official map amendment is consistent with the City's adopted plans, or the proposed rezoning is necessary to provide land for a community need that was not anticipated at the time of adoption of the City's Plan. Denver Comprehensive Plan 2040 The proposed map amendment is consistent with the strategies in the adopted Denver Comprehensive Plan 2040, including: Goal 2, Strategy A. Equitable, Affordable and Inclusive – "Create a greater mix of housing options in every neighborhood for all individuals and families" (p. 28). The proposed zone district allows for an additional dwelling unit that is accessory to the primary single-unit dwelling use. Accessory dwelling units can provide housing for individuals or families with different incomes, ages, and needs compatible with the single-unit neighborhoods. Goal 8, Strategy A. Environmentally Resilient - "Promote infill development where infrastructure and services are already in place" (p. 54). The proposed map amendment will allow an additional housing unit on the site of an existing home where infrastructure and services such as water, stormwater, and streets already exist. This allows Denver to grow responsibly and promotes land conservation.
	 Blueprint Denver The proposed map amendment is consistent with the applicable neighborhood context, places, street type, and strategies in Blueprint Denver, including: Policy 4, Strategy E - Diversify housing choice through the expansion of accessory dwelling units throughout all residential areas. Neighborhood/ Small Area Plan (list all, if applicable):
General Review Criteria: The proposal must comply with all of the general review criteria.	Uniformity of District Regulations and Restrictions: The proposed official map amendment results in regulations and restrictions that are uniform for each kind of building throughout each district having the same classification and bearing the same symbol or designation on the official map, but the regulations in one district may differ from those in other districts.
(Check boxes to affirm) DZC Sec. 12.4.10.7	Public Health, Safety and General Welfare: The proposed official map amendment furthers the public health, safety, and general welfare of the City. The proposed map amendment furthers the public health, safety, and general welfare of the city through implementation of the city's adopted plan, including Blueprint Denver which recommends "the expansion of accessory dwelling units throughout all residential areas" (Blueprint Denver, p. 84).

Last updated: November 10, 2020

Return completed form to rezoning@denvergov.org

201 W. Colfax Ave., Dept. 205
Denver, CO 80202
720-865-2974 • rezoning@denvergov.org



REZONING GUIDE

ADU Rezoning Application Page 3 of 4

Additional Review Criteria for Non-Legislative Rezonings: The proposal must comply with both

(Check boxes to affirm.)

of the additional review

DZC Sec. 12.4.10.8

criteria.

Justifying Circumstances - One of the following circumstances exists:
Since the date of the approval of the existing Zone District, there has been a change to such a degree that the proposed rezoning is in the public interest. Such change may include:

- a. Changed or changing conditions in a particular area, or in the city generally; or,
- b. A City adopted plan; or
- c. That the City adopted the Denver Zoning Code and the property retained Former Chapter 59 zoning.

The proposed map amendment application identifies the adoption of *Blueprint Denver* as the Justifying Circumstance. As discussed above, *Blueprint Denver* specifically recommends the city diversify housing choice through the expansion of accessory dwelling units throughout all residential areas. The plan was adopted after the date of approval of the existing zone districts. Therefore, this is an appropriate justifying circumstance for the proposed rezoning.

The proposed official map amendment is consistent with the description of the applicable neighborhood context, and with the stated purpose and intent of the proposed Zone District.

The proposed map amendment is consistent with the neighborhood context description, stated purpose and intent of the proposed <u>U-SU-C1</u> Zone District.

REQUIRED ATTACHMENTS

Please check boxes below to affirm the following required attachments are submitted with this rezoning application:

- Legal Description of subject property(s). Submit as a separate Microsoft Word document. View guidelines at: https://www.denvergov.org/content/denvergov/en/transportation-infrastructure/programs-services/right-of-way-survey/guidelines-for-land-descriptions.html
 Proof of Ownership Document (e.g. Assessor's record, property deed, etc). Proof of ownership for each property owner signing the application such as (a) Assessor's Record (b) Warranty deed or (c) Title policy or commitment detect as a carlier than 60 days.
- Proof of Ownership Document (e.g. Assessor's record, property deed, etc). Proof of ownership for each property owner signing the application, such as (a) Assessor's Record, (b) Warranty deed, or (c) Title policy or commitment dated no earlier than 60 days prior to application date. If the owner is a corporate entity, proof of authorization for an individual to sign on behalf of the organization is required. This can include board resolutions authorizing the signer, bylaws, a Statement of Authority, or other legal documents as approved by the City Attorney's Office.

ADDITIONAL ATTACHMENTS (IF APPLICABLE)

confirm with your pre-application/case manager planner prior to submittal):	Please check boxes identifying additional attachments provided with this application (note that more information may be required. Please check boxes identifying additional attachments provided with this application (note that more information may be required. Please check boxes identifying additional attachments provided with this application (note that more information may be required. Please check boxes identifying additional attachments provided with this application (note that more information may be required. Please check boxes identifying additional attachments provided with this application (note that more information may be required. Please check boxes in the provided with this application (note that more information may be required.)	220
	confirm with your pre-application/case manager planner prior to submittal):	asc

- Written Narrative Explaining Project
- X Site Plan/ Drawings (if available)
- Narrative describing any outreach to City Council office(s), Registered Neighborhood Organizations (RNOs) and surrounding neighbors.
- Written Authorization to Represent Property Owner(s) (if applicable)
- Individual Authorization to Sign on Behalf of a Corporate Entity (e.g. if the deed of the subject property lists an LLC/trust as owner, this is document is required.)

Please list any other additional attachments:

Last updated: November 10, 2020

Return completed form to rezoning@denvergov.org

201 W. Colfax Ave., Dept. 205 Denver, CO 80202

REZONING GUIDE

ADU Rezoning Application Page 4 of 4

PROPERTY OWNER OR PROPERTY OWNER(S) REPRESENTATIVE CERTIFICATION

We, the undersigned represent that we are the owner(s) of the property described opposite our names, or have the authorization to sign on behalf of the owner as evidenced by a Power of Attorney or other authorization attached, and that we do hereby request initiation of this application. I hereby certify that, to the best of my knowledge and belief, all information supplied with this application is true and accurate. I understand that without such owner consent, the requested official map amendment action cannot lawfully be accomplished.

	r		T			
Property Owner Name(s) (please type or print legibly)	Property Address City, State, Zip Phone Email	Property Owner In- terest % of the Area of the Zone Lots to Be Rezoned	Please sign below as an indication of your consent to the above certification state- ment	Date	Indicate the type of owner-ship documentation provided: (A) Assessor's record, (B) warranty deed, (C) title policy or commitment, or (D) other as approved	Has the owner au- thorized a represen- tative in writing? (YES/NO)
EXAMPLE John Alan Smith and Josie Q. Smith	123 Sesame Street Denver, CO 80202 (303) 555-5555 sample@sample.gov	100%	John Alan Smith Jesie O. Smith	01/01/12	(A)	YES
Elise Maskell Steve Maskell	2039 S Williams St Denver, CO 80210 303-717-1213 maskell.elise@gmail.com	100%	de male Julilo.	12/6/2021		YES

Return completed form to rezoning@denvergov.org

Last updated: November 10, 2020

201 W. Colfax Ave., Dept. 205 Denver, CO 80202 720-865-2974 • rezoning@denvergov.org

2039 S. Williams St – Legal Description

Parcel ID # 05262-14-025-000

Lots 38, 39 and 40, Block 11, Evanston City and County of Denver, State of Colorado

2021I-00190 December 21, 2021

2039 S WILLIAMS ST

Owner MASKELL,ELISA

MASKELL,STEVEN 2350 S CLAYTON ST DENVER, CO 80210-5418

Schedule Number 05262-14-025-000

Legal Description L 38 39 & 40 BLK 11 EVANSTON

Property Type SFR Grade C

Tax District DENVER

20211-00190

Print Summary

Style:	13: 1 STORY	Building Sqr. Foot:	1035
Bedrooms:	2	Baths Full/Half:	1/0
Effective Year Built:	1922	Basement/Finish:	285/0
Lot Size:	9,370	Zoned As:	U-SU-C
	2,4		

Current Year			
Actual Assessed Exempt			
Land	\$591,400	\$42,290	\$0
Improvements	\$1,000	\$70	
Total	\$592,400	\$42,360	

Prior Year			
Actual Assessed Exempt			
Land	\$485,800	\$34,740	\$0
Improvements	\$31,300	\$2,240	
Total	\$517,100	\$36,980	

Real Estates Property Taxes for current tax year

System Upgrade Underway:
Due to a system upgrade, payment information is taking longer to update and may not reflect the current status of your account.

Mill Levy * 65..329 * Please click on additional information below to check for any delinquencies on this property/schedule number and for tax sale information.

Installment 1 (Feb 28 20211-00190 Feb 29 in Leap Years) Installment 2 (Jun 15)

Full Payment (Due Apr 30)

Date Paid	2/22/2021	5/20/2021	
Original Tax Levy	\$1,371.86	\$1,371.88	\$2,743.74
Liens/Fees	\$0.00	\$0.00	\$0.00
Interest	\$0.00	\$0.00	\$0.00
Paid	\$1,371.86	\$1,371.88	\$2,743.74
Due	\$0.00	\$0.00	\$0.00

Additional Information

Note: If "Y" is shown below, there is a special situation pertaining to this parcel. For additional information about this, click on the name to take you to an explanation.

Additional Assessment •	N Prior Year Delinquency 1	N
Additional Owner(s)	N	
Adjustments •	N Sewer/Storm Drainage Liens •	N
Local Improvement Assessment ①	N Tax Lien Sale ①	N
Maintenance District •	N Treasurer's Deed 1	N
Pending Local Improvement •	N	

Assessed Value for the current tax year

Assessed Land	\$34,740.00	Assessed Improvements	\$2,240.00
Exemption	\$0.00	Total Assessed Value	\$36,980.00

2021I-00190 December 21, 2021

2039 S Williams St – Written Narrative

To Whom It May Concern:

We purchased this property in the summer of 2021, with the understanding that it had a converted 2 BR 1BA ADU which had been in use by the prior owners until they determined they did not have the proper zoning in place. The prior owners had worked with Fran Peñafiel to determine next steps for the rezoning but determined they would rather sell at the time. We setup a meeting with Fran, and discussed potential zoning options for the property. It is an oversized lot for the area, with plenty of yard space for both the main home, and the ADU. The property fits well in the neighborhood and is a perfect candidate for U-SU-C1. We would like to have the property re-zoned so the existing ADU can be used for friends and family or potential rental. The parcels north of our property on Williams are multi-unit rental properties, and the property south is also a rental.

We have reached out to Paul Kashmann in District 6, as well as Brent Fahrberger on his team, back in July and August of 2021. We did not receive any response/feedback.

Both neighboring properties are rentals as noted above, as are several other homes on the block. We have reached out in person to the neighboring properties but have not been able to make contact.

Thank you!

Elise and Steve Maskell

CITY AND COUNTY OF DENVER, COLORADO REGISTERED NEIGHBORHOOD ORGANIZATION POSITION STATEMENT

Following a vote of the Registered Neighborhood Organization, please complete this form and email to rezoning@denvergov.org. You may save the form in *.pdf format if needed for future reference. Questions may be directed to planning staff at rezoning@denvergov.org or by telephone at 720-865-2974.

Application Number	2021I-00199			
Location	2070 S Franklin St			
Registered Neighborhood Organization Name	University Neighbors Neighborhood Association			
Registered Contact Name	Sean Uyeda			
Contact Address				
Contact E-Mail Address	sean_uyeda@msn.com			
Date Submitted	02/13/2022			
As required by DRMC § 12-96, a meeting of the above-referenced Registered Neighborhood Organization				
was held on 11/11/2021	, with 5 members in attendance.			
With a total of 5 members voting,				
voted to support (or to not oppose) the application;				
voted to oppose the application; and				
0 voted to abstain or	n the issue.			
It is therefore resolved, with a total of 5 members voting in aggregate:				
The position of the above-referenced Registered Neighborhood Organization is that Denver City Council				
oppose	Application # 2021I-00199			
vehicles, and pets be SUSPENDED ur impacts and specific requirements in adequately addressed in their entire It is also inappropriate to make zonir to the Board of Adjustment process.	riance that would potentially increase the number of residents, ntil such time that CPD discussions to clarify and finalize the including setbacks, living conditions, parking and, ADA mobility are ty. In gexceptions while discussions are underway to make changes. The current Board lacks sufficient training to make appropriate their concerns with maintaining neighborhood integrity and			