

REQUEST FOR RESOLUTION TO DEDICATE PUBLIC RIGHT-OF-WAY

TO: Ivone Avila-Ponce, City Attorney's Office

FROM: Matt R. Bryner, P.E., Director, Right-of-Way Services Matt K. Bryner (May 15 2023 0000 MOT)

DATE: May 12, 2022

ROW #: 2021-DEDICATION-0000180 **SCHEDULE #:** Adjacent to 0512220016000

TITLE: This request is to dedicate a City-owned parcel of land as Public Right-of-Way as Public Alley,

bounded by N. Fillmore St., E. 2nd Ave., N. Detroit St., and E. 3rd Ave.

SUMMARY: Request for a Resolution for laying out, opening and establishing certain real property as part of

the system of thoroughfares of the municipality; i.e. as Public Alley. This parcel(s) of land is being dedicated by the City and County of Denver for Public Right-of-Way, as part of the

development project, "235 Fillmore St."

It is requested that the above subject item be placed on the Mayor-Council Agenda for the next available date.

Therefore, you are requested to initiate Council action to dedicate a parcel of land for Public Right-of-Way purposes as Public Alley. The land is described as follows.

INSERT PARCEL DESCRIPTION ROW # (2021-DEDICATION-0000180-001) HERE.

A map of the area to be dedicated is attached.

MB/TB/LRA

cc: Dept. of Real Estate, Katherine Rinehart City Councilperson, Chris Hinds District # 10 Councilperson Aide, Hannah Bernick Environmental Services, Andrew Ross DOTI, Manager's Office, Alba Castro

DOTI, Manager's Office, Jason Gallardo

DOTI, Director, Right-of-Way Engineering Services, Matt Bryner

Department of Law, Johna Varty Department of Law, Martin Plate

Department of Law, Pleanne Durfee

Department of Law, Ivone Avila-Ponce

Department of Law, Uyen Tran

Department of Law, Stefanie Raph

DOTI Survey, Thomas Breitnauer

DOTI Ordinance

Owner: City and County of Denver

Project file folder 2021-DEDICATION-0000180

ORDINANCE/RESOLUTION REQUEST

Please email requests to Jason Gallardo

at Jason.Gallardo@DenverGov.org by 12:00 pm on Monday.

All fields must be completed.

Incomplete request forms will be returned to sender which may cause a delay in processing.

| | | | | | | | | | | | | | | | | _ |
|-----|------------------------------|------------------------------------|--|---|---------------------|-----------------------|--------------------|-------------|---------------------|---------|---------------|----------------------|----------|----------|--------------|-----------|
| | | | | | | | | | | | Date | of Req | uest: | May | 12, 2022 | |
| Ple | ase mark | one: | | Bill Request | t | or | \boxtimes | Resolu | tion Reques | st | | | | | | |
| 1. | Has you | r agen | cy subn | nitted this requ | est in tl | he last 1 | 2 mor | ths? | | | | | | | | |
| | | Yes | | ⊠ No | | | | | | | | | | | | |
| | If y | es, plea | ase expl | ain: | | | | | | | | | | | | |
| 2. | | | | o dedicate a City troit St., and E. (| | | of land | l as Publi | c Right-of-V | Way a | as Pub | olic Allo | ey, bou | nded by | N. Fillmore | |
| 3. | Request Agency | | | OOTI, Right-of- rey | Way Se | rvices | | | | | | | | | | |
| 4. | ■ Nar ■ Pho | ne: Li ne: 72 | isa R. A 20-641-4 | | | roposed | l ordin | ance/reso | olution.) | | | | | | | |
| 5. | <u>will be a</u> ■ Nan ■ Pho | <i>vailabl</i> ne: Ja ne: 72 | <i>le for fir.</i> Ison Gal 20-865-8 | | eading, i | | | ince/reso | lution <u>who v</u> | will pi | <u>resent</u> | the ite | m at M | ayor-Co | ouncil and w | <u>ho</u> |
| 6. | Resolution municipal | on for l ality; i. | laying or e. as Pul | ackground of part, opening and blic Alley. This elopment projec | establis parcel(| hing cer s) of lan | tain re d is be | al proper | ty as part of | f the s | ystem | of tho | roughfa | res of t | he | of- |
| | | | | wing fields: (In ease do not leave | | | may re | esult in a | delay in pro | ocessi | ng. Ij | ^r a fiela | l is not | applica | ble, please | |
| | a. | Contr | act Con | trol Number: | N/A | | | | | | | | | | | |
| | b. | Contr | act Ter | m: N/A | | | | | | | | | | | | |
| | c. | Locati | | ounded by N. F | | | | | troit St., and | d E. 3 | rd | | | | | |
| | d. | | | ncil District: Cl | hris Hin | ds Distr | ict # 1 | 0 | | | | | | | | |
| | e. | Benefi | | J/A aunt (indicate c | | daman | n t and | l marri aas | stwaat tatal) |). NI | / ^ | | | | | |
| | f. | Contr | act Am | ount (indicate a | imenae | u amou | nt and | i new coi | itract total) | i): IN | / A | | | | | |
| 7. | Is there explain. | | ntrover | sy surrounding | g this re | esolution | n? (Gr | oups or i | ndividuals w | who m | ay ha | ve con | cerns a | bout it? |) Please | |
| | Non | ie. | | | | | | | | | | | | | | |
| | | | | | | | | | | | | | | | | |
| | | | | | To be c | omplete | d by M | layor's L | egislative Te | eam: | | | | | | |
| SIR | RE Trackii | ng Nun | nber: | | | 1 | • | - | Date 1 | | ed: | | | | | |



EXECUTIVE SUMMARY

Project Title: 2021-DEDICATION-0000180

Description of Proposed Project: Dedication of a parcel of land as Public Right-of-Way as Public Alley.

Explanation of why the public right-of-way must be utilized to accomplish the proposed project: The City and County of Denver was deeded this land to be dedicated as Public Alley.

Has a Temp MEP been issued, and if so, what work is underway: N/A

What is the known duration of a MEP: N/A

Will land be dedicated to the City if the vacation goes through: N/A

Will an easement be placed over a vacated area, and if so explain: N/A

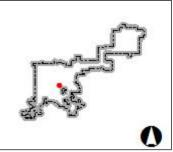
Will an easement relinquishment be submitted at a later date: N/A

Additional information: This land was deeded to the City and County of Denver for the purpose of dedicating it as Public Alley, as part of a development project called, "235 Fillmore St."



City and County of Denver





Legend

- Well Restrictions
- Barrier Restrictions

Area Restrictions

Liner

Sheet Pile Wall Area

- Streams
- Irrigation Ditches Reconstructe Gardeners)
- Irrigation Ditches
- Streets
- Alleys

Railroads

- __ Main
- ___ Yard
- + Spui
- Siding
- Interchange track
- Other
- Bridges

Rail Transit Stations

- Existing
- Planned

Park-N-Ride Locations

Lakes

County Boundary

Parcels

Lots/Blocks

Parks

All Other Parks; Linear

Mountain Parks

WGS_1984_Web_Mercator_Auxiliary_Sphere © City and County of Denver

1: 2,257

Map Generated 5/12/2022

THIS IS NOT A LEGAL DOCUMENT.

the use of this information. The information is provided "as is " without warranty of any kind, express or implied, including, but not limited to, the fitness for a particular use.

PARCEL DESCRIPTION ROW NO. 2021-DEDICATION-0000180-001

LAND DESCRIPTON – ALLEY PARCEL:

THAT PARCEL OF LAND AS DESCRIBED IN SPECIAL WARRANTY DEED TO THE CITY AND COUNTY OF DENVER, RECORDED ON THE 8TH DAY OF MAY, 2022, AT RECEPTION NUMBER 2022061609 IN THE CITY AND COUNTY OF DENVER CLERK AND RECORDER'S OFFICE, STATE OF COLORADO, THEREIN AS:

A PARCEL OF LAND LOCATED IN THE NORTHWEST QUARTER OF SECTION 12, TOWNSHIP 4 SOUTH, RANGE 68 WEST OF THE SIXTH PRINCIPAL MERIDIAN, CITY AND COUNTY OF DENVER, STATE OF COLORADO, ALSO BEING A PORTION OF PLOTS 7 THROUGH 9, BLOCK 60, HARMANS SUBDIVISION, FILED IN THE DENVER COUNTY CLERK AND RECORDER'S OFFICE, SAID PARCEL OF LAND BEING MORE PARTICULARLY DESCRIBED AS FOLLOWS:

THE WEST 2.50 FEET OF THE SOUTH 34.50 FEET OF SAID PLOT 7, THE WEST 2.50 FEET OF SAID PLOT 8, AND THE WEST 2.50 FEET OF THE NORTH 17.50 FEET OF SAID PLOT 9, BLOCK 60, HARMANS SUBDIVISION.

SAID PARCEL CONTAINS 380 SQUARE FEET OF LAND OR 0.009 ACRES, MORE OR LESS.

05/06/2022 10:16 AM City & County of Denver R \$0.00

2022061609 Page: 1 of 4 D \$0.00

Please return to:
Division of Real Estate
City and County of Denver
201 West Colfax Avenue, Dept. 1010
Denver, Colorado 80202

Project Description: 2021-DEDICATION-0000180

Asset Mgmt No.: 22-023

SPECIAL WARRANTY DEED

THIS SPECIAL WARRANTY DEED ("Deed"), made as of this 25^{f-} day of April , 2022, by 235 FILLMORE PARTNERS, LLC, a Colorado limited liability company, whose address is 205 Detroit Street, Suite 400, Denver, CO 80206, United States ("Grantor") to the CITY AND COUNTY OF DENVER, a Colorado municipal corporation of the State of Colorado and home rule city, whose address is 1437 Bannock Street, Denver, Colorado 80202 ("Grantee").

WITNESSETH, that Grantor, for and in consideration of the sum of Ten Dollars and 00/100 (\$10.00) and other good and valuable consideration, the receipt and sufficiency of which are hereby acknowledged and by these presents does hereby grant, bargain, sell, convey and confirm, unto Grantee, and its successors and assigns forever, the real property described below, together with all improvements thereon, owned by Grantor situate, lying and being in the City and County of Denver, State of Colorado, and being more particularly described on the attached Exhibit(s) hereto and incorporated herein ("Property");

TOGETHER WITH all and singular the hereditaments and appurtenances thereunto belonging, or in anywise appertaining, and the reversion and reversions, remainder and remainders, rents, issues and profits thereof; and all of the estate, right, title, interest, claim and demand whatsoever of Grantor, either in law or equity, of, in, and to the above-bargained Property, together with the hereditaments and appurtenances;

TO HAVE AND TO HOLD the Property above bargained and described with the appurtenances, unto Grantee, and its successors and assigns forever. Grantor, for itself and its successors and assigns does covenant and agree that it shall and will WARRANT AND FOREVER DEFEND the above-bargained Property in the quiet and peaceable possession of Grantee, and its successors and assigns, against all and every person or persons claiming the whole or any part thereof, by, through, or under Grantor.

No separate bill of sale with respect to improvements on the Property will be executed.

IN WITNESS WHEREOF, Grantor has executed this Deed on the date set forth above.

| ATTEST: | | | | | | |
|---|---|--|--|--|--|--|
| 235 Filmore Partners, LLC, a Colorado limited liability company | | | | | | |
| By: | | | | | | |
| Name: Matthew Joblon | | | | | | |
| Its: <u>Manager</u> | | | | | | |
| STATE OF Colorado | | | | | | |
| country of <u>Deriver</u>) ss. | | | | | | |
| The foregoing instrument was acknowledged before me this 25 day of j by Matt Toblan, as Manager of 135 Fil | April , 2022 | | | | | |
| by Matt Joblan, as Manager of 135 Fil | more Partners UC | | | | | |
| a Colorado limited liability company. | | | | | | |
| | Vincent Vecchiarelli NOTARY PUBLIC | | | | | |
| Witness my hand and official seal. | STATE OF COLORADO | | | | | |
| My commission expires: 12-3-2025 | MY COMMISSION EXPIRES December 03, 2025 | | | | | |
| Minh Notary Public | | | | | | |


LAND DESCRIPTION

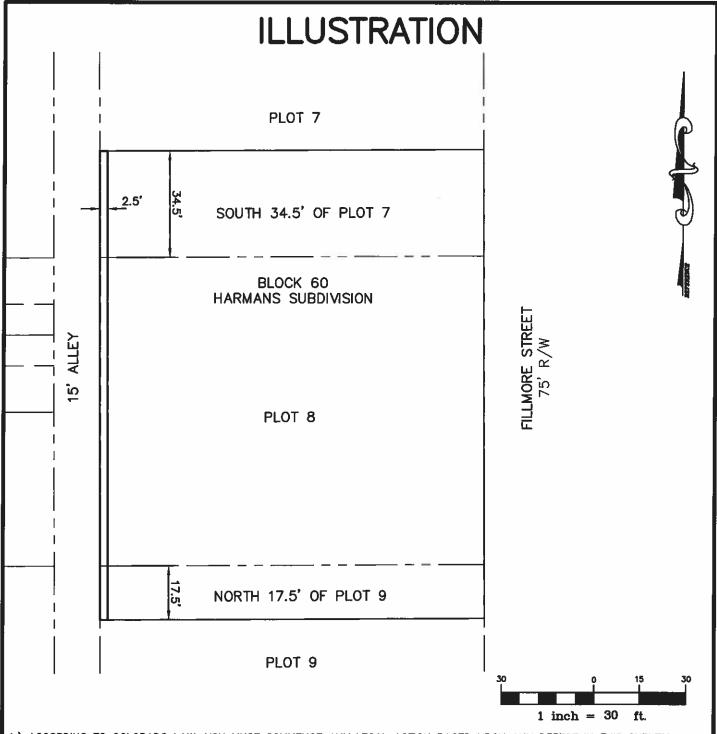
A PARCEL OF LAND LOCATED IN THE NORTHWEST QUARTER OF SECTION 12, TOWNSHIP 4 SOUTH, RANGE 68 WEST OF THE SIXTH PRINCIPAL MERIDIAN, CITY AND COUNTY OF DENVER, STATE OF COLORADO, ALSO BEING A PORTION OF PLOTS 7 THROUGH 9, BLOCK 60, HARMANS SUBDIVISION, FILED IN THE DENVER COUNTY CLERK AND RECORDER'S OFFICE. SAID PARCEL OF LAND BEING MORE PARTICULARLY DESCRIBED AS FOLLOWS:

THE WEST 2.50 FEET OF THE SOUTH 34.50 FEET OF SAID PLOT 7, THE WEST 2.50 FEET OF SAID PLOT 8, AND THE WEST 2.50 FEET OF THE NORTH 17.50 FEET OF SAID PLOT 9, BLOCK 60, HARMANS SUBDIVISION.

SAID PARCEL CONTAINS 380 SQUARE FEET OF LAND OR 0.009 ACRES, MORE OR LESS.

I, THE UNDERSIGNED, A REGISTERED LAND SURVEYOR IN THE STATE OF COLORADO, DO HEREBY STATE THAT THIS EXHIBIT WAS PREPARED BY ME OR UNDER MY SUPERVISION AND IS TRUE AND ACCURATE TO THE BEST OF MY KNOWLEDGE.





1.) ACCORDING TO COLORADO LAW, YOU MUST COMMENCE ANY LEGAL ACTION BASED UPON ANY DEFECT IN THIS SURVEY WITHIN THREE YEARS AFTER YOU FIRST DISCOVER SUCH DEFECT. IN NO EVENT MAY ANY ACTION BASED UPON ANY DEFECT IN THIS SURVEY BE COMMENCED MORE THAN TEN YEARS AFTER THE DATE OF THE CERTIFICATION SHOWN HEREON.
2.) THE ONLY PURPOSE OF THIS EXHIBIT IS TO SHOW THE LOCATION OF THE DEDICATION.

3.) THIS DOCUMENT SHALL BE CONSIDERED NULL AND VOID IF IT DOES NOT BEAR THE ORIGINAL SIGNATURE AND SEAL OF THE PROFESSIONAL LAND SURVEYOR OR IF ALTERED IN ANY WAY.

| OP PF | RECISION |
|-------|----------|
|-------|----------|

SURVEY & MAPPING

9025 E. Kenyon Ave., Suite 150, Denver, CO 80237 Tel:(303) 753-9799 Fax:(303) 753-4044

DRN. BY: A.S. CHKD. BY: R.M. DATE: 11/10/21 SCALE: 1" = 30"

FILE: R13323 SHEET: 2 OF 2

EXHIBIT