## 2070 S. Franklin Street

20211-00199

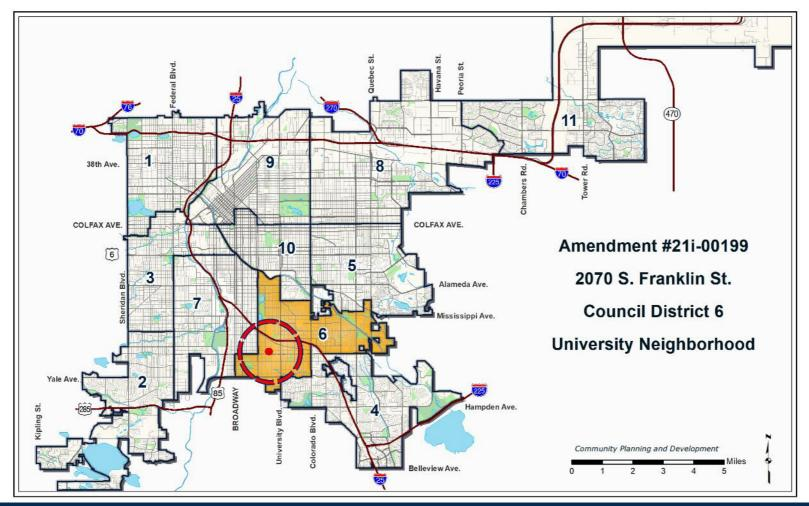
Request: U-SU-C to U-SU-B1

City Council: June 20, 2022

Presenter: Fran Penafiel

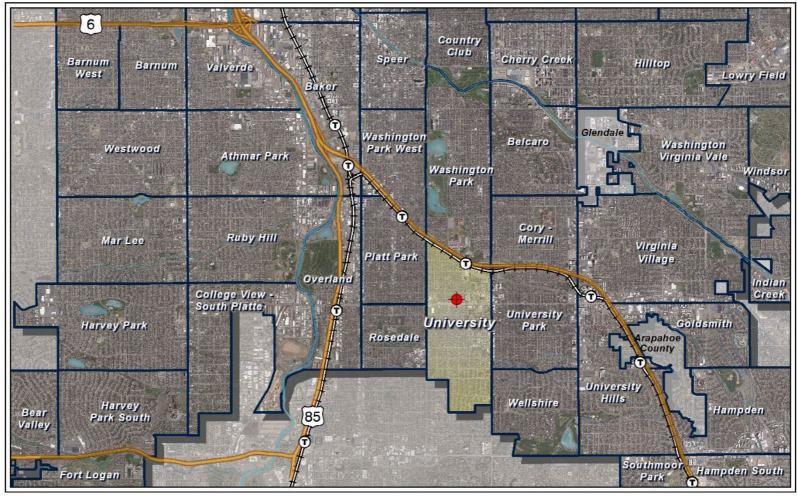


# Council District 6 (Paul Kashmann)



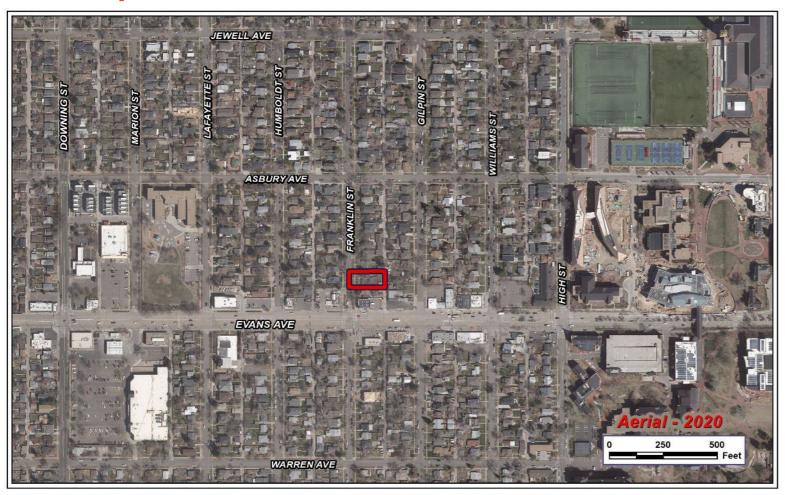


# University Neighborhood





## Request: U-SU-B1



#### Location

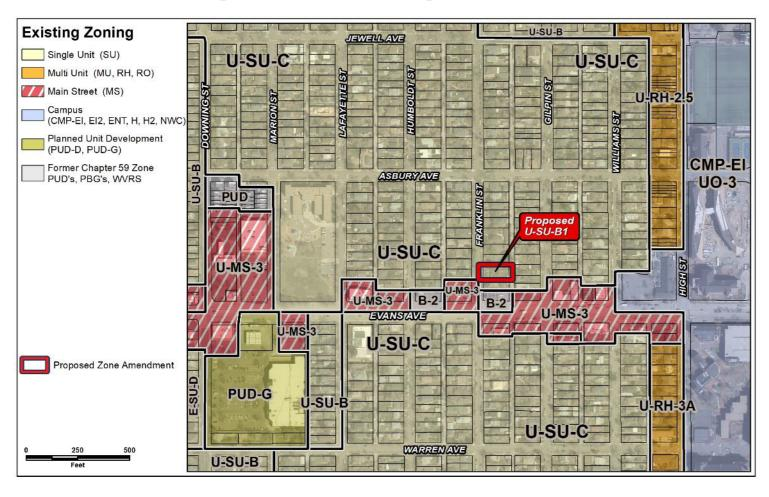
- Approx. 9,370 square feet or 0.2 acres
- Single-unit residential

#### Proposal

- Rezoning from U-SU-C to U-SU-B1
  - Allows Urban House and
     Detached Accessory
     Dwelling Unit building forms
  - Max. building height 30-35 feet, 24 feet for ADU
  - Min. lot size of 4,500ft²



# **Existing Zoning**



### Current Zoning: U-SU-C

#### Surrounding Zoning:

- U-SU-C
- U-MS-3
- B-2



# **Existing Land Use**



Land Use: Single-Unit Residential

### Surrounding Land Uses:

- Single-Unit Residential
- Commercial/Retail



# Existing Building Form/Scale





### Process

- Informational Notice: 02/03/2022
- Planning Board Notice: 04/05/2022
- Planning Board Public Hearing: 04/20/2022
- LUTI Committee: 05/03/2022 (tentative)
- City Council Public Hearing: 06/20/2022 (tentative)
- Public Comment
  - Six comment letters



- 1. Consistency with Adopted Plans
- 2. Uniformity of District Regulations
- 3. Further Public Health, Safety and Welfare
- 4. Justifying Circumstances
- 5. Consistency with Neighborhood Context, Zone District Purpose and Intent



- 1. Consistency with Adopted Plans
  - Comprehensive Plan 2040
  - Blueprint Denver: A Land Use and Transportation Plan (2019)
- 2. Uniformity of District Regulations
- 3. Further Public Health, Safety and Welfare
- 4. Justifying Circumstances
- 5. Consistency with Neighborhood Context, Zone District Purpose and Intent



# Consistency with Adopted Plans: Comprehensive Plan 2040

### **Equity**

• Equitable, Affordable and Inclusive Goal 2, Strategy A: Create a greater mix of housing options in every neighborhood for all individuals and families (p. 28).



#### Climate

• Environmentally Resilient Goal 8, Strategy A: Promote infill development where infrastructure and services are already in place (p. 54).

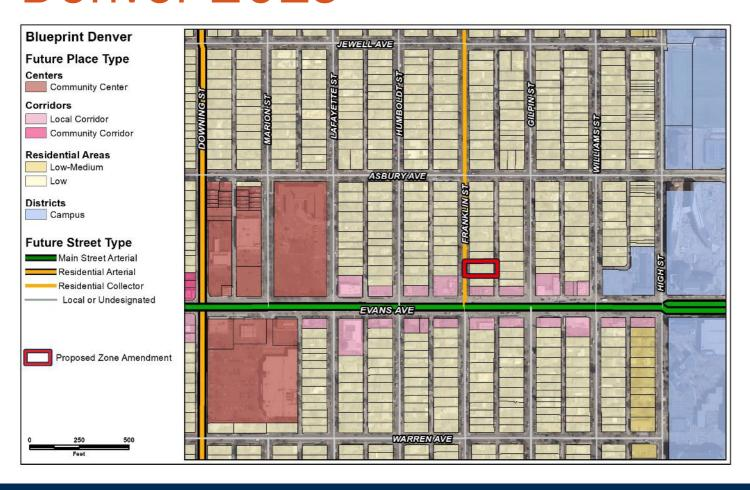




### Urban (U-) Neighborhood Context

- Small multi-unit residential and mixed-use areas are typically embedded in 1-unit and 2-unit residential areas.
- Block patterns are generally regular with a mix of alley access.
- High degree of walkability, bikeability, and good access to transit with less reliance on cars.





#### Low Residential

- Predominantly single- and two-unit uses
- Accessory dwelling units are appropriate

### **Future Street Type**

Franklin Street: Residential Collector



Denver 2019





### Low Residential Place Type

"It is only appropriate to allow smaller lot sizes than the existing zone district if there is an established pattern in the surrounding blocks of smaller lots with similar uses that would be consistent with the zone district request" (p. 231).





- Growth Areas Strategy:
  All other areas of the city
  - 10% jobs by 2040
  - 20% housing by 2040

Land Use and Built Form- Housing Policy 4: Diversity housing choice through the expansion of accessory dwelling units throughout all residential areas.

Strategy E: A citywide approach to enable ADUs is preferred. Until a holistic approach is in place, individual rezoning to enable ADUs in all residential areas, especially where proximate to transit, are appropriate. Unless there is a neighborhood plan supporting ADUs, rezonings should be small in area in order to minimize impact to the surrounding residential area.



- 1. Consistency with Adopted Plans
- 2. Uniformity of District Regulations
- Proposed rezoning will result in uniform application of zone district building form, use and design regulations
- 3. Further Public Health, Safety and Welfare
- Implements adopted plans
- Provides an additional housing unit that is compatibly integrated into the surrounding neighborhood
- 4. Justifying Circumstances
- 5. Consistency with Neighborhood Context, Zone District Purpose and Intent



### Denver Zoning Code Review Criteria

- 1. Consistency with Adopted Plans
- 2. Uniformity of District Regulations
- 3. Further Public Health, Safety and Welfare

### 4. Justifying Circumstances

- 5. Since the date of the approval of the existing Zone District, there has been a change to such a degree that the proposed rezoning is in the public interest. Such change may include:
  - a) Changed or changing conditions in a particular area, or in the city generally; or,
  - b) A City adopted plan; or,
  - c) That the City adopted the Denver Zoning Code and the property retained Former Chapter 59 zoning.
- 5. Consistency with Neighborhood Context, Zone District Purpose and Intent



- 1. Consistency with Adopted Plans
  - Comprehensive Plan 2000
  - Blueprint Denver: A Land Use and Transportation Plan (2002)
  - Small Area Plans
  - Others, as applicable: e.g., General Development Plan
- 2. Uniformity of District Regulations
- 3. Further Public Health, Safety and Welfare
- 4. Justifying Circumstances
- 5. Consistency with Neighborhood Context, Zone District Purpose and Intent
- Urban Neighborhood Context primarily consists of single-unit and two-unit residential uses
- Residential Districts are intended to
  - Promote and protect residential neighborhoods within the character of the Urban Neighborhood context
  - The building form standards, design standards, and uses work together to promote desirable residential areas
- U-SU-B1 is a single-unit district allowing urban houses and detached accessory dwelling units with a minimum zone lot area of 4,500 square feet. Setbacks and lot coverage standards accommodate front and side yards similar to U-SU-B and allow a detached accessory dwelling unit in the rear yard.



## **CPD** Recommendation

- CPD recommends approval, based on finding all review criteria have been met
- 1. Consistency with Adopted Plans
- 2. Uniformity of District Regulations
- 3. Further Public Health, Safety and Welfare
- 4. Justifying Circumstances
- 5. Consistency with Neighborhood Context, Zone District Purpose and Intent

