Community Planning and Development

Planning Services



201 W. Colfax Ave., Dept. 205 Denver, CO 80202 p: 720.865.2915 f: 720.865.3052 www.denvergov.org/CPD

TO: Denver City Council

FROM: Libbie Adams, AICP, Senior City Planner

DATE: July 21, 2022

RE: Official Zoning Map Amendment Application #2022I-00022

Staff Report and Recommendation

Based on the criteria for review in the Denver Zoning Code, Staff recommends **approval** for Application #2022I-00022.

Request for Rezoning

Address: 4710 N. Stuart St.

Neighborhood/Council District: Berkeley / Council District 1 (Sandoval)

RNOs: Berkeley Regis United Neighbors, Inc. Unite North Metro

Denver, and Inter-Neighborhood cooperation (INC)

Area of Property: 6,250 square feet or 0.14 acres

Current Zoning: U-SU-C Proposed Zoning: U-SU-C1

Property Owner(s): Nutmeg Denver 1, LLC (Matt O'Sullivan)

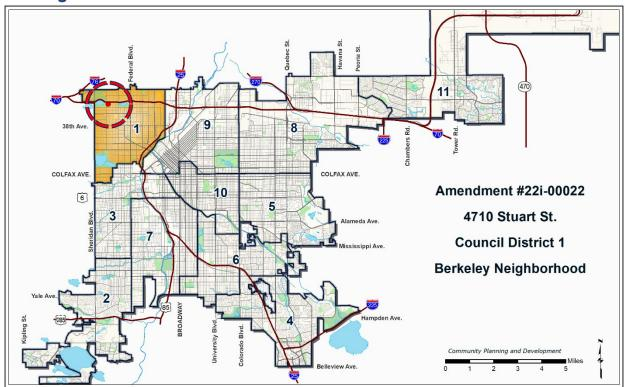
Owner Representative: None

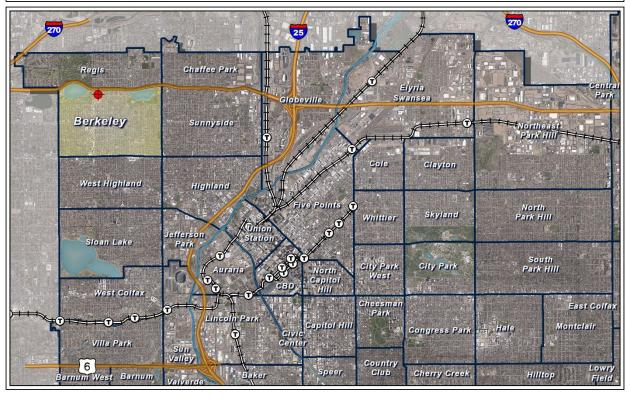
Summary of Rezoning Request

- The subject property contains a single-unit home built in 1951 and is located near the intersection of N. Stuart St. and W. 47th Ave.
- The property owner is proposing to rezone the property to build an accessory dwelling unit.
- The proposed U-SU-C1, <u>U</u>rban, <u>Single-U</u>nit, <u>C1</u> (5,500 square feet minimum zone lot size allowing accessory dwelling units (ADUs)) zone district is intended for use in the Urban Neighborhood Context which is characterized primarily by single- and two-unit uses on smaller lots. Single-unit residential uses are typically located along local and arterial streets and structures are typically the Urban House building form. The maximum height of the Urban House building form is 30 to 35 feet for the front 65% of the zone lot, and 17 to 19 feet in the rear 35% of the zone lot. The Detached Accessory Dwelling Unit form can be a maximum height of 24 feet. Further details of the requested zone district can be found in the proposed zone district section of the staff report (below) and in Article 5 of the Denver Zoning Code (DZC).



Existing Context





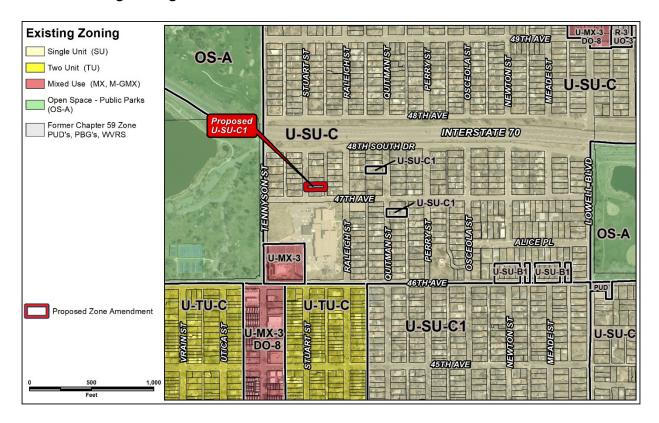


The subject property is in the Berkeley statistical neighborhood, which is characterized primarily by single-unit residential uses. Berkeley Lake Park is located one block to the west and Interstate 70 a half block to the north. Generally, there is a pattern of rectangular blocks in a street grid pattern with alley access. RTD Bus Route 44 runs along West 44th Avenue, several blocks south of the proposed rezoning, with a 30-minute headway.

The following table summarizes the existing context proximate to the subject site:

	Existing Zoning	Existing Land Use	Existing Building Form/Scale	Existing Block, Lot, Street Pattern
Site	U-SU-C	Single-unit Residential	1-story House with curb cut on N. Stuart St. and detached sidewalk.	Block sizes and shapes are generally consistent and
North	U-SU-C	Single-unit Residential	1-story House with detached sidewalk.	rectangular. Detached sidewalks and existing alleys are present. This
South	U-SU-C	Single-unit Residential	1-story House with curb cut on N. Stuart St. and detached sidewalk.	particular block is not a through street because of I-70 to the
East	U-SU-C	Single-unit Residential	1-story House with curb cut on N. Raleigh St. and detached sidewalk.	North and the school to the south.
West	U-SU-C	Single-unit Residential	1-story House with curb cut on N. Stuart St. and detached sidewalk.	

1. Existing Zoning



The U-SU-C zone district is a single-unit residential district allowing the Urban House primary building form on a minimum zone lot of 5,500 square feet. The maximum allowed height is 2.5 stories or 30 to 35 feet. Additionally, the Urban House form allows for a maximum of 1 story or 17 feet to 19 feet in the rear 35% of the zone lot. U-SU-C allows two accessory structure forms: Detached Garage and Other Detached Accessory Structure with a maximum height of 15 to 17 feet. The intent of the district is to promote and protect residential neighborhoods within the character of the Urban Neighborhood Context.

2. Existing Land Use Map



3. Existing Building Form and Scale (Source for all photos: Google Maps)



Rezoning Application #2022I-00022 4710 N. Stuart St. July 21, 2022





View of the property to the north looking east.



View of property to the east across the alley along N. Raleigh St., looking west.

Rezoning Application #2022I-00022 4710 N. Stuart St. July 21, 2022

Page 7



View of the property to the south, looking east.



View of the property to the west across N. Stuart St., looking west.

Proposed Zoning

U-SU-C1 is a single-unit residential zone district with a minimum zone lot size of 5,500 square feet allowing the Urban House primary building form. A variety of residential and civic uses are permitted as primary uses in the U-SU-C1 district. Compared to the U-SU-C zone district, U-SU-C1 introduces the accessory dwelling unit use and Detached Accessory Dwelling Unit (DADU) building form. The Detached Accessory Dwelling Unit building form has a maximum height of 1.5 stories or 24 feet. This form also allows an exemption from the 37.5% building coverage standard allowing the lesser of 50% or 500 square feet. The subject site has a lot size of 6,250 square feet, allowing a maximum building footprint of 864 square feet for the ADU.

The primary building forms allowed in the existing zone district and the proposed zone district are summarized below.

Design Standards	U-SU-C (Existing)	U-SU-C1 (Proposed)
Primary Building Forms Allowed	Urban House	Urban House
Maximum Height in Stories/Feet, Front	2.5 stories / 30 feet	2.5 stories / 30 feet
65% of Zone Lot*		
Maximum Height in Stories/Feet, Rear	1 story / 17 feet	1 story / 17 feet
35% of Zone Lot*		
DADU Maximum Heights in Stories /	DADUs not permitted	1.5 stories / 24 feet
Feet		
Zone Lot Size (Min.)	5,500 square feet	5,500 square feet
Zone Lot Width (Min.)	50 feet	50 feet
Primary Street Block Sensitive Setback	Yes / 20 feet	Yes / 20 feet
Required / If not (Min.)		
Side Interior Setback (Min.)*	5 feet	5 feet
Rear Alley / No Alley (Min.)	12 feet / 20 feet	12 feet / 20 feet
Building Coverage per Zone Lot including	37.5 %	37.5%
all accessory structures (Max.), not		
including exceptions		
Detached Accessory Building Forms	Detached Garage, Other	Detached Accessory
Allowed	Detached Accessory	Dwelling Unit,
	Structures	Detached Garage,
		Other Detached
		Accessory Structures

^{*}Based on subject property with width of approx. 50 feet

Summary of City Agency Referral Comments

As part of the DZC review process, the rezoning application is referred to potentially affected city agencies and departments for comment. A summary of agency referral responses follows:

Assessor: Approved – No response

Asset Management: Approved – No Comments

Denver Public Schools: Approved – No response

Department of Public Health and Environment: Approved – No comments

Denver Parks and Recreation: Approved – No comments

Transportation & Infrastructure - City Surveyor: Approved – No comments

Development Services - Transportation: Approved – No response

Rezoning Application #2022I-00022 4710 N. Stuart St. July 21, 2022 Page 9

Development Services – Wastewater: Approved – No response

Development Services – Project Coordination: Approved – No response

Development Services – Fire Prevention: Approved – No response

Public Review Process

Date

CPD informational notice of receipt of the rezoning application to all affected members of City Council, registered neighborhood organizations, and property owners:	03/24/2022
Property legally posted for a period of 15 days and CPD written notice of the Planning Board public hearing sent to all affected members of City Council, registered neighborhood organizations, and property owners:	05/03/2022
Planning Board Public Hearing (unanimously recommended approval on the consent agenda):	05/18/2022
CPD written notice of the Land Use, Transportation and Infrastructure Committee meeting sent to all affected members of City Council and registered neighborhood organizations, at least ten working days before the meeting:	05/23/2022
Land Use, Transportation and Infrastructure Committee of the City Council:	06/07/2022
Property legally posted for a period of 21 days and CPD notice of the City Council public hearing sent to all affected members of City Council and registered neighborhood organizations:	07/04/2022
City Council Public Hearing:	07/25/2022

Registered Neighborhood Organizations (RNOs)

 To date, staff has not received any comments from Registered Neighborhood Organizations.

Other Public Comment

 To date, staff has not received any comments from neighboring property owners. Rezoning Application #2022I-00022 4710 N. Stuart St. July 21, 2022 Page 11

The criteria for review of this rezoning application are found in DZC, Sections 12.4.10.7 and 12.4.10.8, as follows:

DZC Section 12.4.10.7

- 1. Consistency with Adopted Plans
- 2. Uniformity of District Regulations and Restrictions
- 3. Public Health, Safety and General Welfare

DZC Section 12.4.10.8

- 1. Justifying Circumstances
- Consistency with Neighborhood Context Description, Zone District Purpose and Intent Statements

1. Consistency with Adopted Plans

The following adopted plans apply to this application:

- Denver Comprehensive Plan 2040 (2019)
- Blueprint Denver (2019)

Denver Comprehensive Plan 2040

The proposed rezoning is consistent with many of the adopted *Denver Comprehensive Plan 2040* strategies, including:

• Equitable, Affordable and Inclusive Goal 2, Strategy A – "Create a greater mix of housing options in every neighborhood for all individuals and families" (p. 28).

U-SU-C1 allows for an additional dwelling unit that is accessory to the primary single-unit dwelling use and introduces a new housing type to a largely single-unit residential neighborhood. Accessory dwelling units can provide housing for individuals or families with different incomes and ages.

• Environmentally Resilient Goal 8, Strategy A – "Promote infill development where infrastructure and services are already in place" (p. 54).

The proposed map amendment will allow an additional housing unit on the site of an existing single-unit home where infrastructure and services such as water and stormwater already exist. This allows Denver to grow responsibly and promotes land conservation.

Blueprint Denver

Blueprint Denver was adopted in 2019 as a supplement to Comprehensive Plan 2040 and establishes an integrated framework for the city's land use and transportation decisions. Blueprint Denver identifies the subject property as part of a Low Residential place within the Urban Neighborhood Context and provides guidance on the future growth strategy for the city.

Blueprint Denver Future Neighborhood Context



In *Blueprint Denver*, future neighborhood contexts are used to help understand differences between land use, built form, and mobility at a high scale, between neighborhoods. The subject site is shown on the context map as the Urban neighborhood context, the description of which is used to guide appropriate zone districts (p. 66). The Urban neighborhood context is described as "small multi-unit residential and mixed-use areas typically embedded in 1-unit and 2-unit residential areas" with "good walkability with short, predictable blocks." (p. 136). U-SU-C1 is a zone district within the Urban neighborhood context and is "intended to promote and protect residential neighborhoods within the character of the Urban Neighborhood Context" and "the building form standards, design standards and uses work together to promote desirable residential areas" (DZC 5.2.2.1). U-SU-C1 is consistent with the Blueprint future neighborhood context of Urban because it will promote the residential character by allowing single-unit residential uses with a low-scale accessory dwelling unit that will be compatible with the existing residential area.

Blueprint Denver Future Places

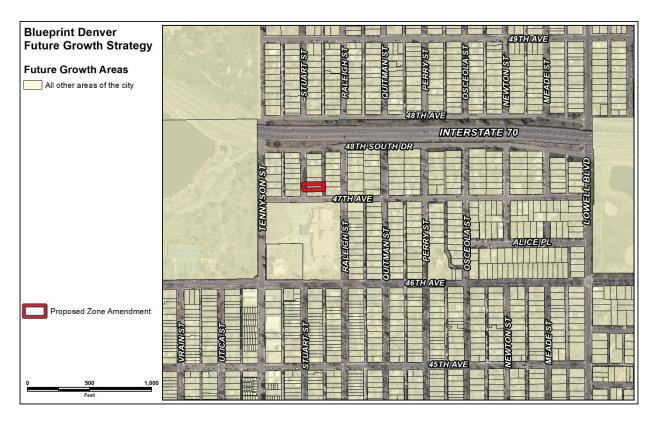


The subject site is designated within a Low Residential future place type on the *Blueprint Denver* Future Places map. This place type is "predominately single- and two-unit uses on smaller lots. Accessory dwelling units and duplexes are appropriate and can be thoughtfully integrated where compatible," and "building heights are generally up to 2.5 stories in height" (p. 230). U-SU-C1 is a single-unit residential district that allows for an additional dwelling unit accessory to an established single-unit home, consistent with the Low Residential future place type description. It allows the Urban House primary building form, which has a maximum height of 2.5 stories, also consistent with the future places map.

Blueprint Denver Street Types

In *Blueprint Denver*, street types work together with the future place to evaluate the appropriateness of the intensity of the adjacent development (p. 67). *Blueprint Denver* classifies N. Stuart St. as a Local or Undesignated street. "Local streets can vary in their land uses and are found in all neighborhood contexts. They are most often characterized by residential uses" (p. 155). The proposed U-SU-C1 district is consistent with this description because it allows for residential and some civic uses.

Blueprint Denver Growth Strategy



Blueprint Denver's growth strategy map is a version of the future places map, showing the aspiration for distributing future growth in Denver (p. 51). The subject property is part of the "All other areas of the city" growth area. These areas anticipate experiencing around 20% of new housing growth and 10% of new employment growth by 2040 (p. 51). This growth area is "mostly residential areas with embedded local centers and corridors, take a smaller amount of growth intended to strengthen the existing character of our neighborhoods" (p. 49). The proposed map amendment to U-SU-C1 will allow low-intensity growth to the number of households in this area by allowing an accessory dwelling unit.

Blueprint Denver Strategies

Blueprint Denver provides recommendations related to rezoning to allow for ADUs. Land Use & Built Form Housing Policy 4, Strategy E. says "A citywide approach to enable ADUs is preferred. Until a holistic approach is in place, individual rezonings to enable ADUs in all residential areas, specifically where proximate to transit, are appropriate. Unless there is a neighborhood plan supporting ADUs, rezonings should be small in area in order to minimize impacts to the surrounding residential area" (p. 84). This rezoning to allow an ADU zone district is for a single lot and will have minimal impacts on the surrounding neighborhood and is consistent with Blueprint Denver recommendations.

Rezoning Application #2022I-00022 4710 N. Stuart St. July 21, 2022 Page 15

2. Uniformity of District Regulations and Restrictions

The proposed rezoning to U-SU-C1 will result in the uniform application of zone district building form, use and design regulations.

3. Public Health, Safety and General Welfare

The proposed official map amendment furthers the public health, safety, and general welfare of the City through implementation of the city's adopted land use plan which recommends "the expansion of accessory dwelling units throughout all residential areas" (p. 84). The proposed rezoning would also provide the benefit of an additional housing unit that is compatibly integrated into the surrounding neighborhood. It will also bring a new type of housing unit to a largely single-unit residential area, which has close access to parks and open space (Berkeley Lake Park) and commercial amenities along N. Tennyson St.

4. Justifying Circumstance

The application identifies the adoption of *Blueprint Denver* as the Justifying Circumstance under DZC Section 12.4.10.8.A.4, "Since the date of the approval of the existing Zone District, there has been a change to such as degree that the proposed rezoning is in the public interest. Such a change may include: Changed or changing conditions in a particular area, or in the city generally; or a city adopted plan; or that the city adopted the Denver Zoning Code and the property retained Former Chapter 59 zoning."

Blueprint Denver was adopted after the existing zoning and include new direction for the subject property to allow an accessory dwelling unit. The direction from this plan justifies a change in zoning from U-SU-C to U-SU-C1.

5. Consistency with Neighborhood Context Description, Zone District Purpose and Intent Statements

The requested U-SU-C1 zone district is within the Urban Neighborhood Context. The neighborhood context is "primarily single-unit and two-unit residential uses" and "single-unit residential structures are typically the Urban House building form" (DZC, Division 5.1). These areas consist of a "regular pattern of block shapes surrounded by an orthogonal street grid" (DZC, Division 5.1). The Berkeley neighborhood consists of mostly single-unit residential uses in rectangular blocks. The proposed rezoning to U-SU-C1 is consistent with the neighborhood context description.

Denver Zoning Code Section 5.2.2 states the general purpose of the Residential zone districts as "promot[ing] and protect [ing] residential neighborhoods within the character of the Urban Neighborhood context." It accommodates one and two and a half story urban house form oriented towards the street in the single unit districts. This is consistent with the U-SU-C1 district as it allows for a two and a half story urban house and will protect the character of the residential areas in the Urban neighborhood context.

Rezoning Application #2022I-00022 4710 N. Stuart St. July 21, 2022 Page 16

The specific intent of the U-SU-C1 zone district is "a single unit district allowing urban houses and detached accessory dwelling units with a minimum zone lot area of 5,500 square feet" (DZC 5.2.2.2.H). The subject site is in an area where Urban Houses and lots over 5,500 square feet are common. The site at 4710 N. Stuart St. is 6,250 square feet with a width of approximately 50 feet. The adopted plan direction recommends allowing detached accessory dwelling units. Therefore, rezoning this site would be consistent with the specific intent of the zone district.

Attachments

1. Application



ADU Rezoning Application Page 1 of 4

Accessory Dwelling Unit Zone Map Amendment (Rezoning) - Application

PROPERTY OWNER INFORMATION*				PROPERTY OWNER(S) REPRESENTATIVE**			
☐ CHECK IF POINT OF CONTACT FOR APPLICATION					CHECK IF POINT OF CONTACT FOR APPLICATION		
Property Owner Name	Nutmeg Denver 1, L	LC			Representative Name		Matt OSullivan
Address	4053 Randall Farm I	Roa	ad		Address	40	053 Randall Farm Road
City, State, Zip	Atlanta, GA 30339				City, State, Zip		Atlanta, GA 30339
Telephone	770-329-1128				Telephone		770-329-1128
Email	mattoat@gmail.co	m			Email		mattoat@gmail.com
by owners (or authorized re	mendment applications must be epresentatives) of at least 51% o ct to the rezoning. See page 4.	init f the	iated total		**Property owner shall p sentative to act on his/h		e a written letter authorizing the repre- nalf.
SUBJECT PROPERTY	/ INFORMATION						
Location (address):			4710 N. Stuart Street Denver, CO 80212				
Assessor's Parcel Numbers:			0219104011000				
Area in Acres or Square Feet:			6250 sq ft / .14 acre				
Current Zone District(s):		U-SU-C					
PROPOSAL							
Proposed Zone District:					U-SU	-C1	
PRE-APPLICATION I	NFORMATION						
Did you have a pre-application meeting with Development Services Residential Team?			X Yes - if yes, state the meeting date ☐ No - if no, describe why not		02/09/2022		
Did you contact the City Council District Office regarding this application?		X I			es, state date and meth o, describe why not (in		01/11/2022 email & phone
				_			



ADU Rezoning Application Page 2 of 4

REVIEW CRITERIA - AFFIRM THE PROPOSED ADU REZONING COMPLIES WITH THE CRITERIA BELOW BY CHECKING THE BOX NEXT TO EACH CRITERION

Consistency with Adopted Plans: The proposed official map amendment is consistent with the City's adopted plans, or the proposed rezoning is necessary to provide land for a community need that was not anticipated at the time of adoption of the City's Plan.

Denver Comprehensive Plan 2040

The proposed map amendment is consistent with the strategies in the adopted Denver Comprehensive Plan 2040, including:

General Review Criteria: The proposal must comply with all of the general review criteria.

(Check box to the right to affirm)

DZC Sec. 12.4.10.7

• Goal 2, Strategy A. Equitable, Affordable and Inclusive – "Create a greater mix of housing options in every neighborhood for all individuals and families" (p. 28). The proposed zone district allows for an additional dwelling unit that is accessory to the primary single-unit dwelling use. Accessory dwelling units can provide housing for individuals or families with different incomes, ages, and needs compatible with the single-unit neighborhoods.

• Goal 8, Strategy A. Environmentally Resilient - "Promote infill development where infrastructure and services are already in place" (p. 54). The proposed map amendment will allow an additional housing unit on the site of an existing home where infrastructure and services such as water, stormwater, and streets already exist. This allows Denver to grow responsibly and promotes land conservation.

Blueprint Denver

The proposed map amendment is consistent with the applicable neighborhood context, places, street type, and strategies in *Blueprint Denver*, including:

Policy 4, Strategy E - Diversify housing choice through the expansion of accessory dwelling units throughout all
residential areas.

Neighborhood/ Small Area Plan (list all, if applicable): _______________________

General Review Criteria: The proposal must comply with all of the general review criteria.

(Check boxes to affirm)

DZC Sec. 12.4.10.7

Uniformity of District Regulations and Restrictions: The proposed official map amendment results in regulations and restrictions that are uniform for each kind of building throughout each district having the same classification and bearing the same symbol or designation on the official map, but the regulations in one district may differ from those in other districts.

Public Health, Safety and General Welfare: The proposed official map amendment furthers the public health, safety, and general welfare of the City.

The proposed map amendment furthers the public health, safety, and general welfare of the city through implementation of the city's adopted plan, including Blueprint Denver which recommends "the expansion of accessory dwelling units throughout all residential areas" (*Blueprint Denver*, p. 84).



ADU Rezoning Application Page 3 of 4

☐ Justifying Circumstances - One of the following circumstances exists:

Since the date of the approval of the existing Zone District, there has been a change to such a degree that the proposed rezoning is in the public interest. Such change may include:

- a. Changed or changing conditions in a particular area, or in the city generally; or,
- b. A City adopted plan; or
- c. That the City adopted the Denver Zoning Code and the property retained Former Chapter 59 zoning.

The proposed map amendment application identifies the adoption of Blueprint Denver as the Justifying Circumstance. As discussed above, Blueprint Denver specifically recommends the city diversify housing choice through the expansion of accessory dwelling units throughout all residential areas. The plan was adopted after the date of approval of the existing zone districts. Therefore, this is an appropriate justifying circumstance for the proposed rezoning.

The proposed official map amendment is consistent with the description of the applicable neighborhood context, and with the stated purpose and intent of the proposed Zone District.

The proposed map amendment is consistent with the neighborhood context description, stated purpose and intent of the proposed <u>U-SU-C1</u> Zone District.

DZC	Sec.	12.4.10.8	

(Check boxes to affirm.)

Additional Review Cri-

teria for Non-Legislative

Rezonings: The proposal must comply with both

of the additional review

criteria.

REQUIRED ATTACHMENTS

Please check boxes below to affirm the following required attachments are submitted with this rezoning application:

Legal Description of subject property(s). Submit as a separate Microsoft Word document. View guidelines at: https://www.denvergov. org/content/denvergov/en/transportation-infrastructure/programs-services/right-of-way-survey/quidelines-for-land-descriptions.htmlProof of Ownership Document (e.g. Assessor's record, property deed, etc). Proof of ownership for each property owner signing the appli-

cation, such as (a) Assessor's Record, (b) Warranty deed, or (c) Title policy or commitment dated no earlier than 60 days prior to application date. If the owner is a corporate entity, proof of authorization for an individual to sign on behalf of the organization is required. This can include board resolutions authorizing the signer, bylaws, a Statement of Authority, or other legal documents as approved by the City Attorney's Office.

ADDITIONAL ATTACHMENTS (IF APPLICABLE)
Please check boxes identifying additional attachments provided with this application (note that more information may be required. Please confirm with your pre-application/case manager planner prior to submittal.):
 □ Written Narrative Explaining Project □ Site Plan/ Drawings (if available) ☑ Narrative describing any outreach to City Council office(s), Registered Neighborhood Organizations (RNOs) and surrounding neighbors. □ Written Authorization to Represent Property Owner(s) (if applicable) ☑ Individual Authorization to Sign on Behalf of a Corporate Entity (e.g. if the deed of the subject property lists an LLC/trust as owner, this is document is required.)
Please list any other additional attachments:



ADU Rezoning Application Page 4 of 4

PROPERTY OWNER OR PROPERTY OWNER(S) REPRESENTATIVE CERTIFICATION

We, the undersigned represent that we are the owner(s) of the property described opposite our names, or have the authorization to sign on behalf of the owner as evidenced by a Power of Attorney or other authorization attached, and that we do hereby request initiation of this application. I hereby certify that, to the best of my knowledge and belief, all information supplied with this application is true and accurate. I understand that without such owner consent, the requested official map amendment action cannot lawfully be accomplished.

Property Owner Name(s) (please type or print legibly)	Property Address City, State, Zip Phone Email	Property Owner In- terest % of the Area of the Zone Lots to Be Rezoned	Please sign below as an indication of your consent to the above certification state- ment	Date	Indicate the type of owner- ship documen- tation provided: (A) Assessor's record, (B) war- ranty deed, (C) title policy or commitment, or (D) other as approved	Has the owner au- thorized a represen- tative in writing? (YES/NO)
EXAMPLE John Alan Smith and Josie Q. Smith	123 Sesame Street Denver, CO 80202 (303) 555-5555 sample@sample.gov	100%	John Alan Smith Jesie O. Smith	01/01/12	(A)	YES
Nutmeg Denver 1, LLC	4710 N. Stuart Street, Denver, CO 80212	100%	Mart Sulf-	03/15/22	(A)	yes

4710 N Stuart Street, Denver CO 80212

Parcel ID # 02191-04-011-000

Lot 6 Block 2 Kuns Addition

4710 N STUART ST

Owner

NUTMEG DENVER 1 LLC 4053 RANDALL FARM RD ATLANTA, GA 30339-4219

Schedule Number

02191-04-011-000

Legal Description

L 6 BLK 2 KUNS ADD

Property Type

SFR Grade C

Tax District

DENVER

Print Summary

Property Description		the second control of	and the state of the same of t	an though professor region of the dependency carrie
Style:	13: 1 STORY	Building Sqr. Foot:	5.	745
Bedrooms:	2	Baths Full/Half:		1/0
Effective Year Built:	1951	Basement/Finish:		0/0
Lot Size:	6,250	Zoned As:		U-SU-C
				150.75
Note: Valuation zoning may be different	ent from City's new zoning code.			
Current Year			and as seemed for the contract of the contract	Annual management of the same of
Actual Assessed Exempt	m ungant et inn eilem feit agnebirte i tre einem mei ne get betrette i felt inn einem ein ein met eine de felt ein	anne de la competita de la competitación de la competitación de la competitación de la competitación de la comp	andragentes i schwarf Bark di yang dalampatan perunduk balan yanggat garing.	and the second second second of the second of
and		\$437,300	\$31,270	
nprovements		\$151,000	\$10,800	The second secon
otal		\$588,300	\$42,070	
The second state of the se	MANAGE EVER EVER THE SHE HAS THE MANAGEMENT OF THE PROPERTY SHE AND THE SHE SHE SHE SHE SHE SHE SHE WAS A SHE	TARACTURE THE TRANSPORT AND		Control of the Park of the Control o
Prior Year			e electric con the control and control and the formation of the first control and the fi	the second secon
Actual Assessed Exempt				
and		\$374,800	\$26,800	The state of the s
nprovernents		\$29,400	\$2,100	and the same of th
otal		\$404,200	\$28,900	

Real Estates Property Taxes for current tax year

System Upgrade Underway:
Due to a system upgrade, payment information is taking longer to update and may not reflect the current status of your account.

MAIN I	ew.	. 74	649	*

	Installment 1 (Feb 28 Feb 29 in Leap Years)	Installment 2 (Jun 15)	Full Payment (Due Apr 30)
Date Paid	2/14/2022	2/14/2022	2/14/2022
Original Tax Levy	\$1,569.60	\$1,569.60	\$3,139.20
Liens/Fees	\$0.00	\$0.00	\$0.00
Interest	\$0.00	\$0.00	\$0.00
Paid	\$1,569.60	\$1,569.60	\$3,139.20
Due	\$0.00	\$0.00	\$0.00
Additional Information			A. 11, 20.

Note: If "Y" is shown below, there is a special situation pertaining to this parcel. For additional information about this, click on the name to take you to an explanation.

Additional Assessment • •	N	Prior Year Delinquency •		N
Additional Owner(s)	N		ganticiphotograp, participant ganticiphotographic de tradition de trad	
Adjustments 6	N	Sewer/Storm Drainage Liens 1		N
Local Improvement Assessment 6	N	Tax Lien Sale 🚯		N
Maintenance District	N	Treasurer's Deed 19		N
Pending Local Improvement •	N			

Real estate property taxes paid for prior tax year: \$2,144.23

Assessed Value for the current tax year

Assessed Land	\$31,270.00	Assessed Improvements	\$10,800.00
Exemption	\$0.00	Total Assessed Value	\$42,070.00

REAL ESTATE POWER OF ATTORNEY

The business entity Nutmeg Denver 1, LLC of 4053 randall farm road, atlanta, Georgia, 30339 (the "Principal")

matthew osullivan is recognized under this Real Estate Power of Attorney to act as a representative with the full authority to create this Power of Attorney on behalf of Nutmeg Denver 1, LLC

HEREBY APPOINTS

The individual matthew osullivan of 4053 randall farm road, atlanta, Georgia, 30339 (the "Agent")

TO CONDUCT THE FOLLOWING

In addition to the powers mentioned, the Principal specifically lists the following as additional powers to the Agent: rezoning of the property and any related matters

THE AFOREMENTIONED POWERS STATED IN THIS REAL ESTATE POWER OF ATTORNEY MAY ONLY BE USED FOR THE REAL ESTATE LOCATED AT:

Mailing Address: 4710 n stuart street, denver, Colorado, 80212

This power of attorney document shall begin upon the principal's incapacitation and end upon their subsequent death.

In addition, this power of attorney document shall be considered void if another is created for the Principal for their real estate or if a revocation form has been authorized.

The Principal grants the Agent the full power and authority to perform all acts on their behalf, in accordance with the aforementioned powers, as they could do if personally present, hereby ratifying and confirming all that the Agent may do pursuant to this power.

This power of attorney document shall be governed by, and construed in accordance with, the laws located in the State where the property is located.

This power of attorney hereby revokes any existing power of attorney document that may have previously been granted in relation to the above-described real estate.

The Principal and Agent shall execute this power of attorney in the presence of a notary public and one (1) witness.

Principal's Signature

Acceptance by Agent

The undersigned Agent acknowledges and executes this Power of Attorney, and by such execution does hereby affirm that they: (A) accept the appointment; (B) understand the duties under this Power of Attorney and the law.

Agent Signature matthew osullivan

March 24, 2022 \$1,000 PD CC

Affirmation by Witness

I, <u>Your Winters</u>, witnessed the execution of this Power of Attorney by the Principal, matthew osullivan, and affirm that matthew osullivan appeared to be of sound mind, was not under duress, and that matthew osullivan affirmed to me that he/she was aware of the nature of this Power of Attorney and signed it freely and voluntarily.

Print Name XAVIBR WINTERS

NOTARY ACKNOWLEDGMENT

A notary public or other officer completing this certificate verifies only the identity of the individual who signed the document to which this certificate is attached, and not the truthfulness, accuracy, or validity of that document.

County of Cohb

State of Cocosia

On this March, 2022 before me, Craugan Hogel, appeared matthew osullivan, as the Principal who proved to me through government-issued photo identification to be the above-named person, in my presence executed foregoing instrument and acknowledged that (s)he executed the same as his/her free act and deed.

Notary Public

Print Name: Craigan Hogeland My commission expires: 12/28/2024

Page County PE OF GEORGIA OCHUMANIES Dec. 28 Million Page 19 P

Narrative for 4710 N Stuart Street

Outreach to City Councilwomen Amanda Sandoval via email on January 4, 2022.

Email and telephone conversations with Naomi Grunditz, Planner, Office of Councilwomen Amanda Sandoval on 1/5/22, 1/11/22 & 1/21/22 to discuss rezoning process and timing.

I have reached out to the following neighborhood groups via emails:

- 1. District 1 Neighborhood Coalition, Inc.
- 2. Berkeley Regis United Neighbors
- 3. Berkeley Neighborhood Association

I talked and texted with several of our immediate neighbors to give information concerning our rezoning efforts to allow building a detached ADU.