# 768 Mariposa St

20211-00180

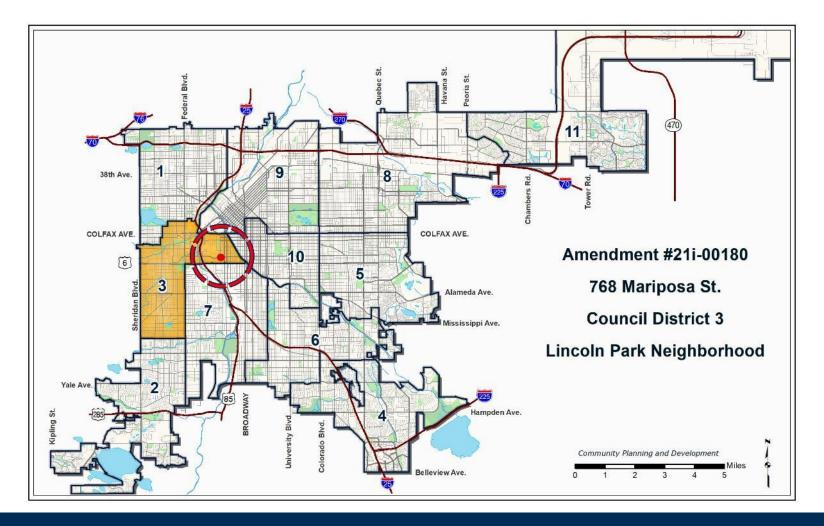
Request: I-A UO-2 to C-MS-5

City Council Date: 9.19.2022

Presenter: Fran Peñafiel



## Council District 3: Jamie Torres





# Lincoln Park Neighborhood





## Request: C-MS-5



#### Location

- Approx. 3,124 square feet or 0.07 acres
- Vacant Lot

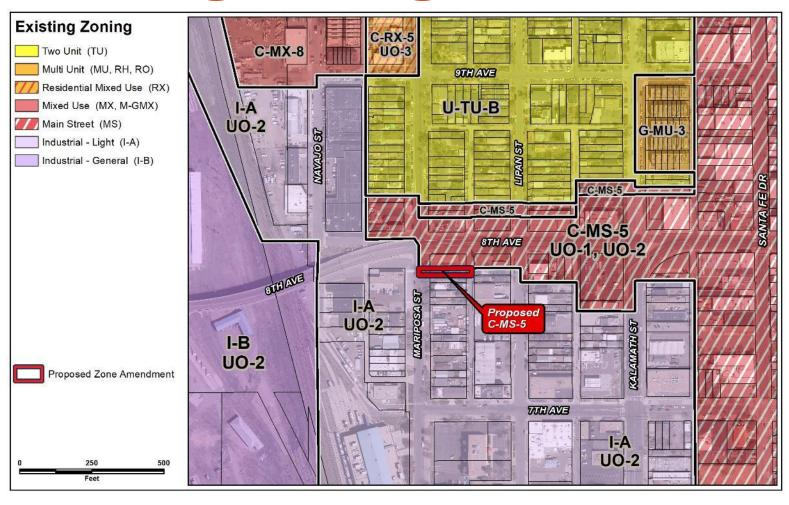
#### **Proposal**

Rezoning from I-A, UO-2 to C-MS-5

 Allows the Town House and Shopfront building forms.
 Max. building height is 5 stories and 70 feet



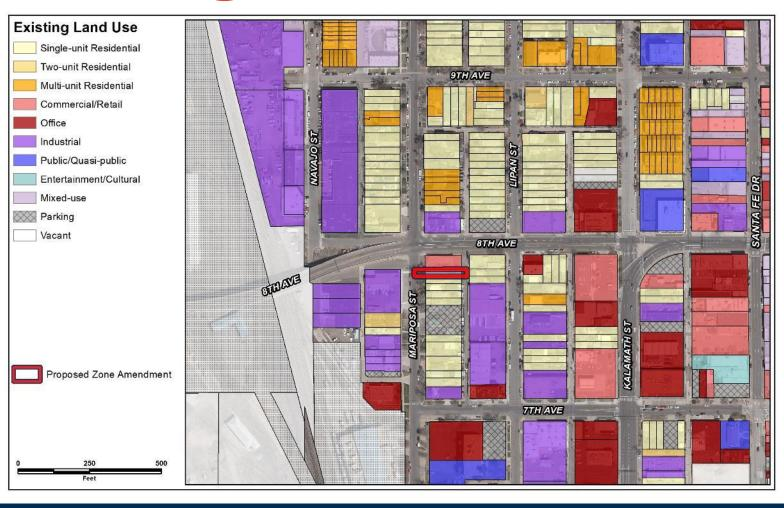
# **Existing Zoning**



- Current Zoning: I-A, UO-2
- Surrounding Zoning:
  C-MS-5, UO-1, UO-2
  C-MS-5
  I-A, UO-2
  U-TU-B



# **Existing Land Use**



Land Use: Vacant

### **Surrounding Land Uses:**

- Single-unit Residential
- Mixed Use
- Parking
- Commercial/Retail
- Industrial



Existing Building Form/Scale





# Existing Building Form/Scale



8th Avenue ^

778 N Mariposa ^

(C-MS-5)

768 N Mariposa ^



## **Process**

- Informational Notice: 03/03/2022
- Planning Board Notice: 07/05/2022
- Planning Board Public Hearing: 07/20/2022
- LUTI Committee: 08/09/2022
- City Council Public Hearing: 09/19/2022
- Public Comment
  - One letter of support



- 1. Consistency with Adopted Plans
- 2. Uniformity of District Regulations
- 3. Further Public Health, Safety and Welfare
- 4. Justifying Circumstances
- 5. Consistency with Neighborhood Context, Zone District Purpose and Intent

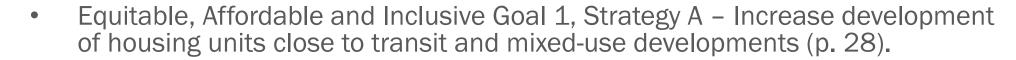


- 1. Consistency with Adopted Plans
  - Comprehensive Plan 2040
  - Blueprint Denver: A Land Use and Transportation Plan (2019)
  - La Alma Lincoln Park Neighborhood Plan (2010)
- 2. Uniformity of District Regulations
- 3. Further Public Health, Safety and Welfare
- 4. Justifying Circumstances
- 5. Consistency with Neighborhood Context, Zone District Purpose and Intent



## Consistency with Adopted Plans: Comprehensive Plan





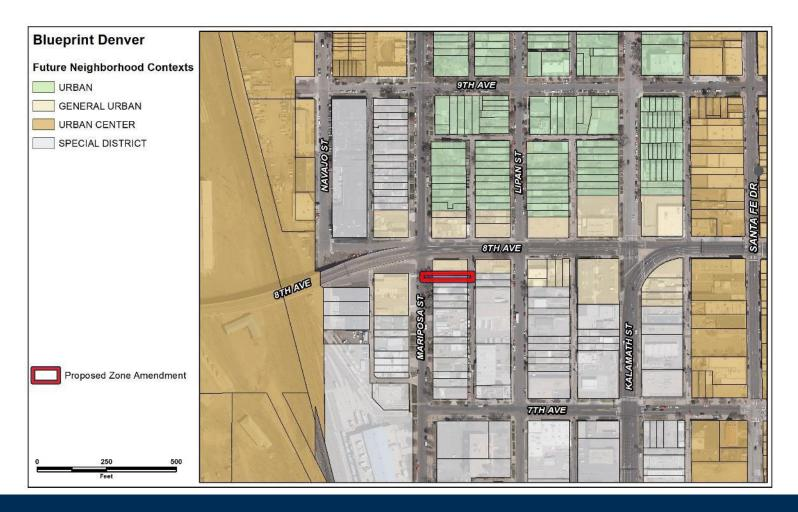


• Equitable, Affordable and Inclusive Goal 2, Strategy B – Create a greater mix of housing options in every neighborhood for all individuals and families (p. 28).



- Strong and Authentic Neighborhoods Goal 1, Strategy B Ensure neighborhoods offer a mix of housing types and services for a diverse population (p. 34).
- Environmentally Resilient Goal 8, Strategy A Promote infill development where infrastructure and services are already in place (p. 54).
- Environmentally Resilient Goal 8, Strategy C Focus growth by transit stations and along high- and medium-capacity transit corridors (p. 54).

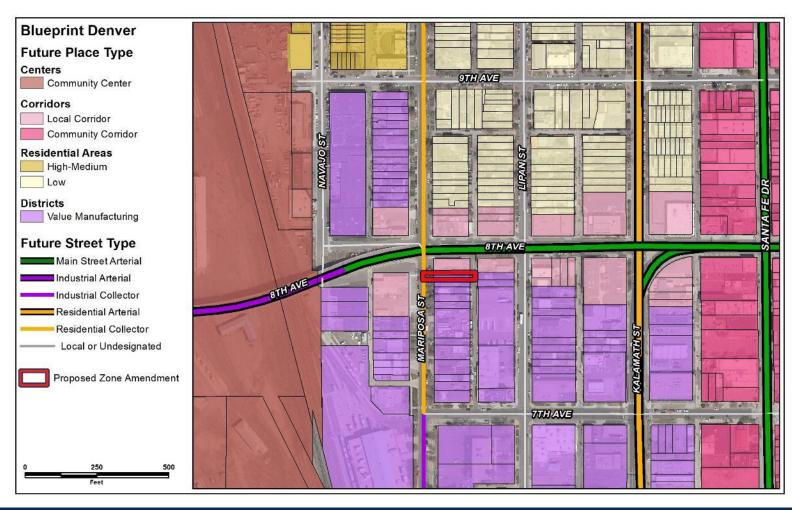




Blueprint Denver (2019)

Within the District context





#### Value Manufacturing:

 The primary purpose of light manufacturing, wholesale trade, transportation and warehousing. Residential uses are not compatible.

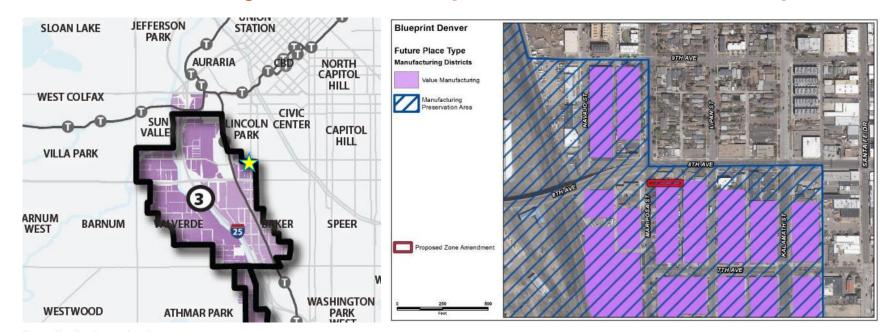
#### Local Corridor

 Primarily provides options for dining, entertainment and shopping. May also include some residential and employment uses.

#### Future Street Type

- 8<sup>th</sup> Ave.: Main Street Arterial
- Mariposa St: Residential Collector



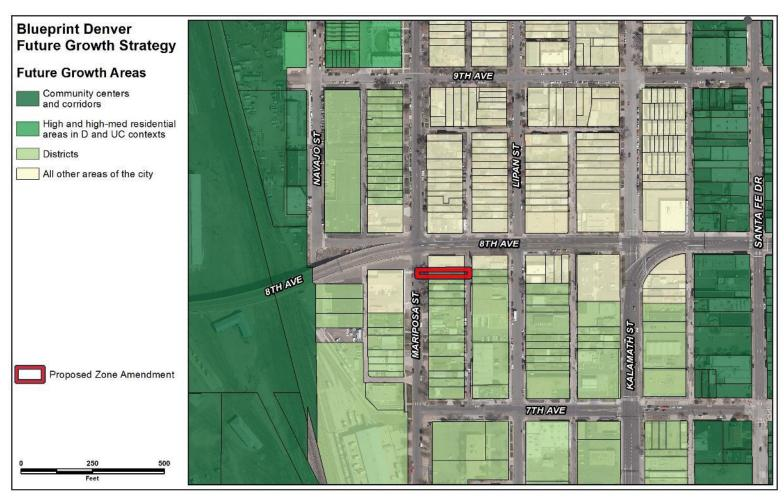


# Manufacturing Preservation Districts:

Blueprint Denver identifies eight areas in the city to preserve the ability to continue and expand manufacturing uses, which are outlined on the map. Please see Chapter 3 for specific policies and strategies related to manufacturing.



Manufacturing Preservation Areas

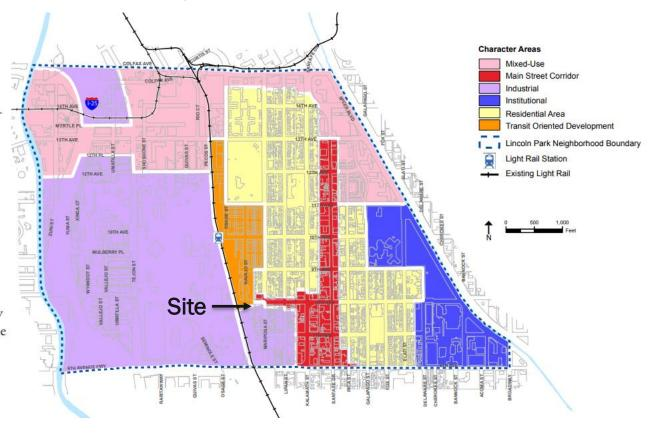


#### **Growth Areas Strategy**

- 5% of new housing growth and 15% of employment growth anticipated citywide
- Higher intensity residential areas near downtown, midscale housing in innovation/flex districts and low-scale greenfield residential all contribute to Denver's future housing stock. (p.49)



#### Consistency with Adopted Plans: La Alma Lincoln Park Neighborhood Plan



# **Character Area Goals – Main Street**

- Encourage mixed use development with a diversity of uses.
- Promote multi-stories mixed use buildings.
- Support infill development of retail, office, live-work and residential uses.
- Develop land in a manner that is consistent with the surrounding land uses in terms of character and use.

#### **Character Area goals - Industrial**

- Mixed land uses are supported in adjacent character areas – to give employees access to commercial uses with walking distance.
- Vacant and underutilized properties offer opportunities for business expansion and infill development.



- 1. Consistency with Adopted Plans
- 2. Uniformity of District Regulations
- Proposed rezoning will result in uniform application of zone district building form, use and design regulations
- 3. Further Public Health, Safety and Welfare
- 4. Justifying Circumstances
- 5. Consistency with Neighborhood Context, Zone District Purpose and Intent



- 1. Consistency with Adopted Plans
- 2. Uniformity of District Regulations
- 3. Further Public Health, Safety and Welfare
- 4. Justifying Circumstances
  - Changed or changing conditions in the area and city adopted plans serve as the Justifying Circumstances under DZC Section 12.4.10.8.A.4,
- 5. Consistency with Neighborhood Context, Zone District Purpose and Intent



- 1. Consistency with Adopted Plans
- 2. Uniformity of District Regulations
- 3. Further Public Health, Safety and Welfare
- 4. Justifying Circumstances
- 5. Consistency with Neighborhood Context, Zone District Purpose and Intent



## **CPD** Recommendation

- CPD recommends approval, based on finding all review criteria have been met
- 1. Consistency with Adopted Plans
- 2. Uniformity of District Regulations
- 3. Further Public Health, Safety and Welfare
- 4. Justifying Circumstances
- 5. Consistency with Neighborhood Context, Zone District Purpose and Intent

