2910 N Fairfax Street

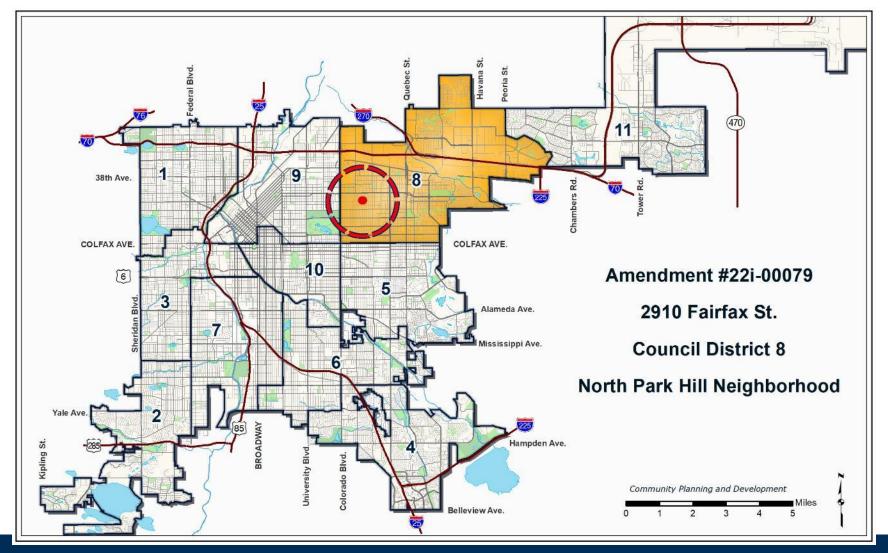
Request: From E-SU-Dx to E-SU-D1x

Date: 09/19/2022

20221-00079

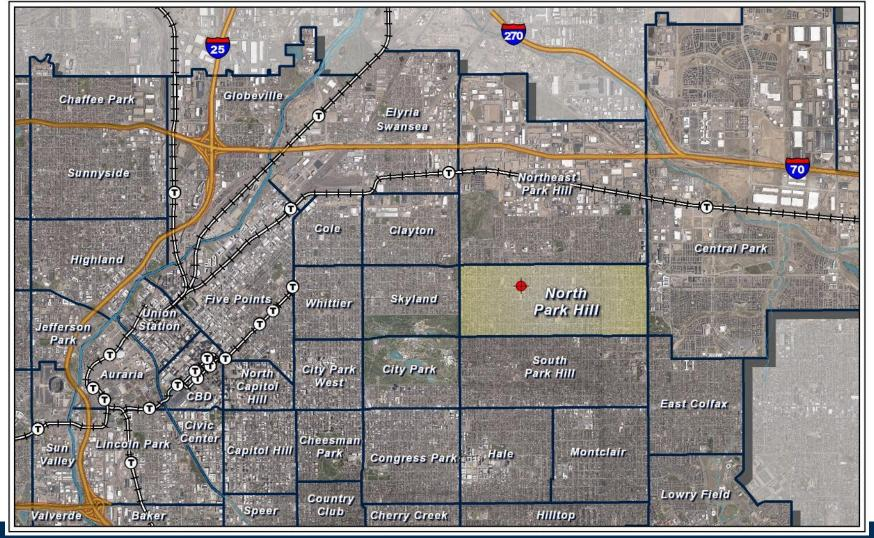


Council District 8 - Councilmember Herndon





Statistical Neighborhood - North Park Hill





Request: E-SU-D1x

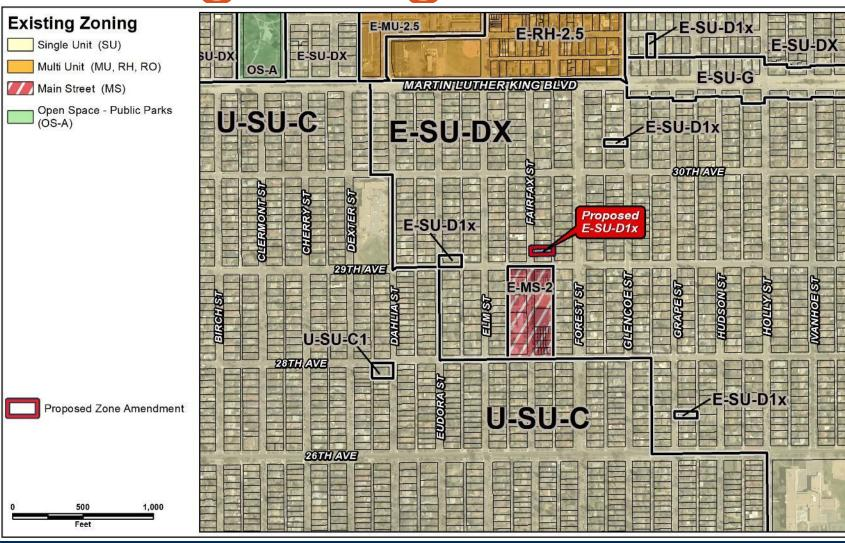


- Property size: 6,250 sf Current Zoning: E-SU-Dx Proposed Zone District: E-SU-D1x
 - <u>Urban Edge Neighborhood</u>
 Context -<u>Single Unit</u>-
 - E-SU-D1x allows for urban and suburban house forms with a minimum zone lot area of 6,000 square feet. Blocks typically have a pattern of 50foot-wide lots. Allows for ADUs

Proposal: Requesting this rezoning to allow for a detached ADU to be built in the rear of the lot.



Existing Zoning: E-SU-Dx



Existing Zoning:

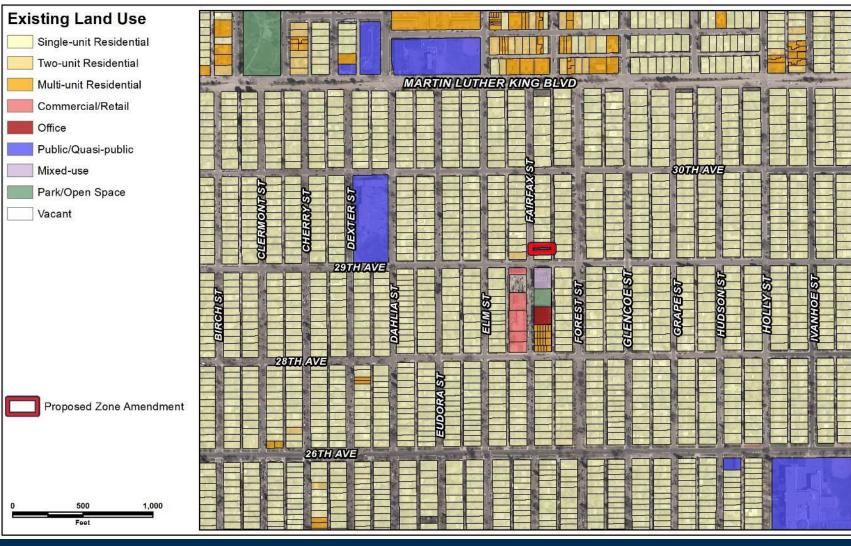
<u>U</u>rban <u>E</u>dge - <u>S</u>ingle <u>U</u>nit
 <u>Dx</u> (6,000 sq. ft. lot min)

Surrounding Zoning:

- E-SU-Dx
- E-MS-2
- U-SU-C
- E-RH-2.5
- E-MU-2.5
- OS-A



Existing Land Use - Single Unit



Subject Property:

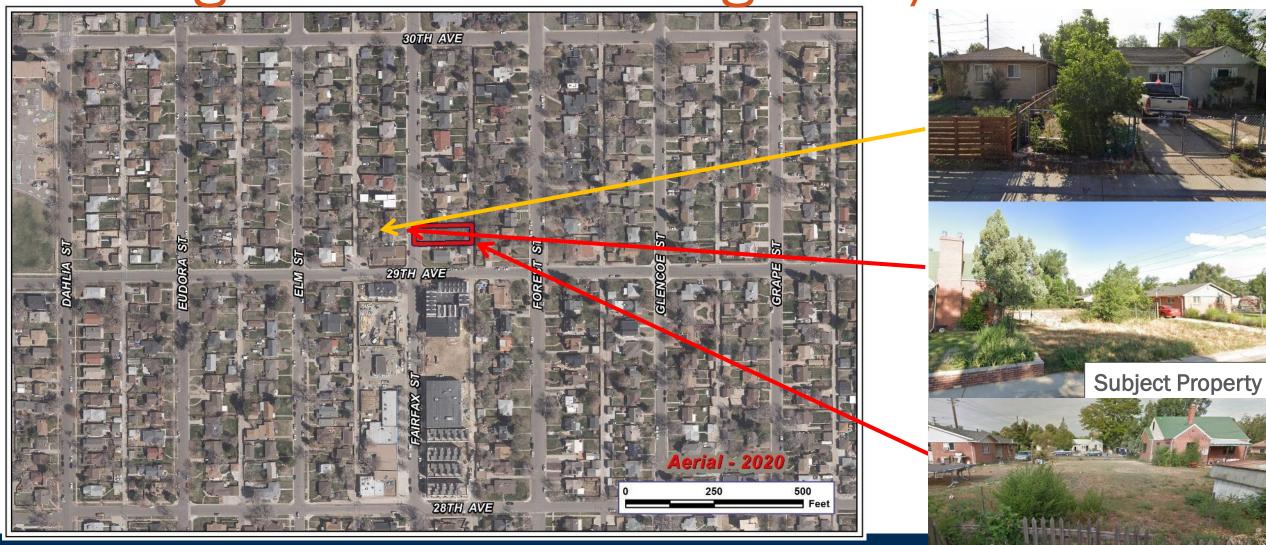
Vacant

Surrounding Uses:

- Single-unit Residential
- Mixed Use
- Commercial/Retail
- Park/Open Space
- Multi-unit Residential
- Public/Quasi-public



Existing Context - Building Form/Scale





Process

- Informational Notice: 05/20/2022
- Planning Board Notice Posted: 07/04/2022
- Planning Board Public Hearing: 07/20/2022
- LUTI Committee: 08/02/2022
- City Council Public Hearing: 09/19/2022



Public Outreach

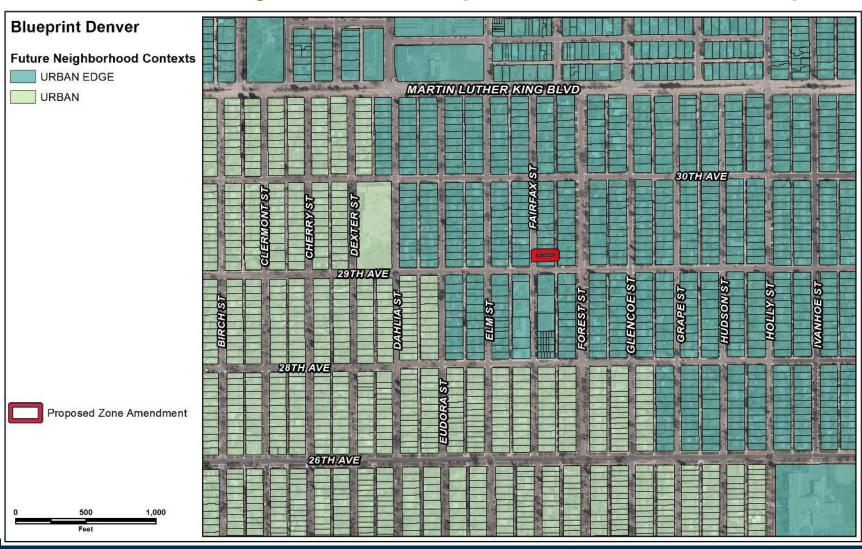
 To date, staff has not received written input from any of the Registered Neighborhood Organizations (RNOs) that were sent notice and no public comments have been received.



- 1. Consistency with Adopted Plans
 - Comprehensive Plan 2040
 - Blueprint Denver 2019
 - Park Hill Neighborhood Plan 2000
- 2. Uniformity of District Regulations
- 3. Further Public Health, Safety and Welfare
- 4. Justifying Circumstances
- 5. Consistency with Neighborhood Context, Zone District Purpose and Intent



Consistency with Adopted Plans: Blueprint Denver

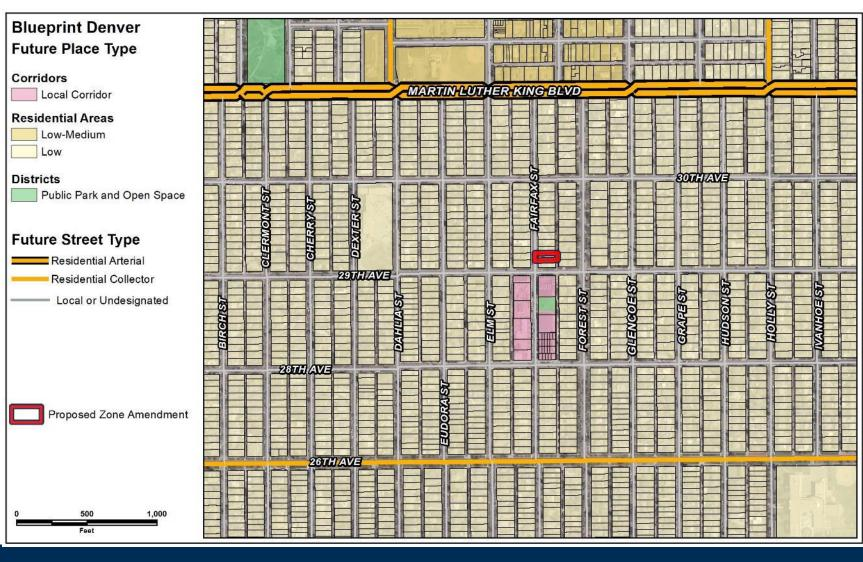


Urban Edge Context

Contains elements of the suburban and urban contexts. Small multi-unit residential and commercial areas are typically embedded in 1unit and 2-unit residential areas. Block patterns are generally regular with a mix of alley access. Buildings are lower scale and generally set back farther from the street.



Consistency with Adopted Plans: Blueprint Denver



Residential Low

Predominately single- and two-unit uses on smaller lots. Accessory dwelling units and duplexes are appropriate and can be thoughtfully integrated where compatible. Some civic and institutional uses are compatibly integrated throughout and limited mixed-use can occur along arterial and collector streets, as well as where commercial uses have been already established. Vacant institutional uses on corners or select sites may be appropriate locations to introduce additional residential intensity. Medium building coverage. Buildings are generally up to 2.5 stories in height.

N Fairfax Street: Undesignated Local



Consistency with Adopted Plans: Blueprint Denver

Blueprint Denver Future Growth Strategy Future Growth Areas MARTIN LUTHER KING BLVD All other areas of the city Proposed Zone Amendment

Growth Areas Strategy

 All other areas of the city The associated anticipated housing is 20% and employment growth percentage is 10% (p. 51)

Most growth is guided to regional centers, community centers and corridors, select districts and high and medium-high intensity residential areas. Other areas of the city are still expected to see some growth, however more limited.



Park Hill Neighborhood Plan 2000

The request meets the following goal and recommendation from the Park Hill Neighborhood Plan (2000):

- Land Use and Zoning Goal: "Maintain the existing integrity of the residential character of Park Hill. Assure that continued growth and development in Park Hill results in a balanced and compatible mix of housing types and densities." (p. 32).
- Land Use and Zoning Action Recommendation 3: "Create and maintain a mix of housing types and sizes that are attractive and affordable to a diversity of ages, incomes, household types, sizes, cultural and ethnic backgrounds." (p. 33).



- 1. Consistency with Adopted Plans
 - Comprehensive Plan 2040
 - Blueprint Denver: A Land Use and Transportation Plan (2019)
 - Small Area Plans
 - Others, as applicable: e.g., General Development Plan
- 2. Uniformity of District Regulations
- 3. Further Public Health, Safety and Welfare
- 4. Justifying Circumstances
- 5. Consistency with Neighborhood Context, Zone District Purpose and Intent



- 1. Consistency with Adopted Plans
- 2. Uniformity of District Regulations
- 3. Further Public Health, Safety and Welfare
- 4. Justifying Circumstances b.) A city adopted plan;
- 5. Consistency with Neighborhood Context, Zone District Purpose and Intent



- 1. Consistency with Adopted Plans
- 2. Uniformity of District Regulations
- 3. Further Public Health, Safety and Welfare
- 4. Justifying Circumstances
- 5. Consistency with Neighborhood Context, Zone District Purpose and Intent



CPD Recommendation

Based on the criteria for review in the Denver Zoning Code, Staff recommends approval for Application #2022i-00079

- 1. Consistency with Adopted Plans
- 2. Uniformity of District Regulations
- 3. Further Public Health, Safety and Welfare
- 4. Justifying Circumstances
- 5. Consistency with Neighborhood Context, Zone District Purpose and Intent

