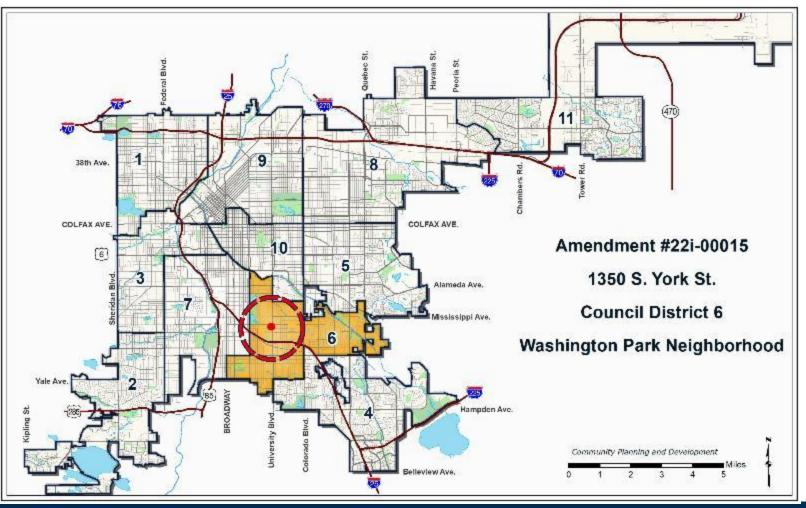
1350 S. York St.

2022I-00015 Request: U-SU-C to U-SU-C1

City Council: 9/26/2022

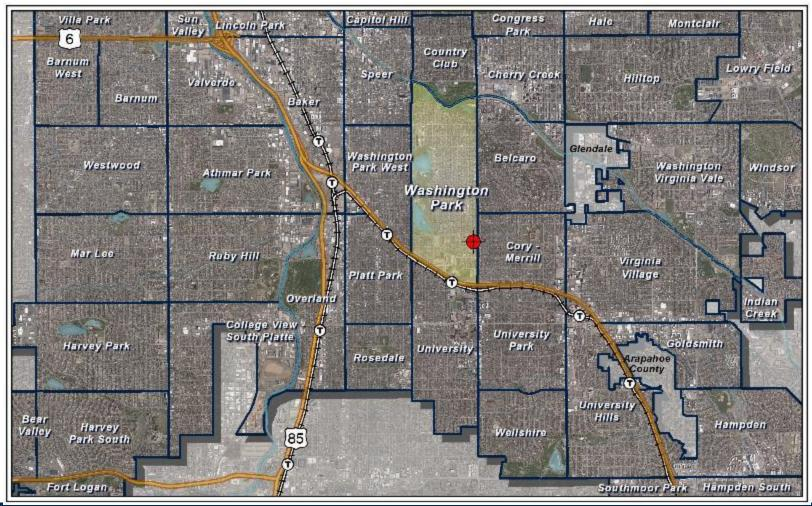


Council District 6: Paul Kashmann





Washington Park Neighborhood





Request: U-SU-C1



- Location
 - Approx. 6,300 square feet or
 0.14 acres
 - Single-unit residential
- Proposal
 - Rezoning from U-SU-C to U-SU-C1
 - Allows Urban House and Detached Accessory
 - Dwelling Unit building forms
 - Max. building height 30-35
 feet, 24 feet for ADU
 - Min. lot size of 5,500ft²



Existing Zoning



- Current Zoning: U-SU-C1
 - Allows Urban House building form
 - Max. buildingheight 30-35 feet,24 feet for ADU
 - Min. lot size of 5,500ft²



Existing Land Use



Land Use: Single-Unit Residential

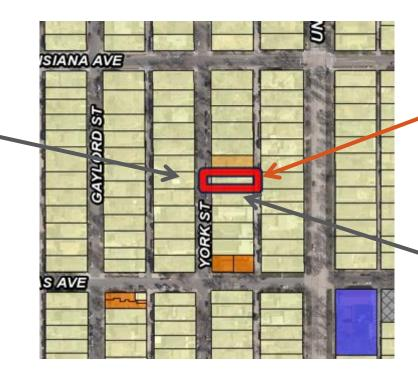
Surrounding Land Uses:

- Single-Unit Residential
- Public/Quasi-Public
- Two-unit Residential



Existing Building Form/Scale







Subject Property





Process

- Informational Notice: 4/28/2022
- Planning Board Notice: 7/19/2022
- Planning Board Public Hearing (unanimously recommended approval on consent): 8/3/2022
- LUTI Committee: 8/16/2022
- City Council Public Hearing: 9/26/2022
- Public Comment
 - One letter from the public citing concerns with short term rentals



Denver Zoning Code Review Criteria

- 1. Consistency with Adopted Plans
- 2. Uniformity of District Regulations
- 3. Further Public Health, Safety and Welfare
- 4. Justifying Circumstances
- 5. Consistency with Neighborhood Context, Zone District Purpose and Intent



Denver Zoning Code Review Criteria

- 1. Consistency with Adopted Plans
 - Comprehensive Plan 2040
 - Blueprint Denver: A Land Use and Transportation Plan (2019)
- 2. Uniformity of District Regulations
- 3. Further Public Health, Safety and Welfare
- 4. Justifying Circumstances
- 5. Consistency with Neighborhood Context, Zone District Purpose and Intent



Consistency with Adopted Plans: Comprehensive Plan 2040

Equity

• Equitable, Affordable and Inclusive Goal 2, Strategy A: Create a greater mix of housing options in every neighborhood for all individuals and families (p. 28).



• Environmentally Resilient Goal 8, Strategy A: Promote infill development where infrastructure and services are already in place (p. 54).



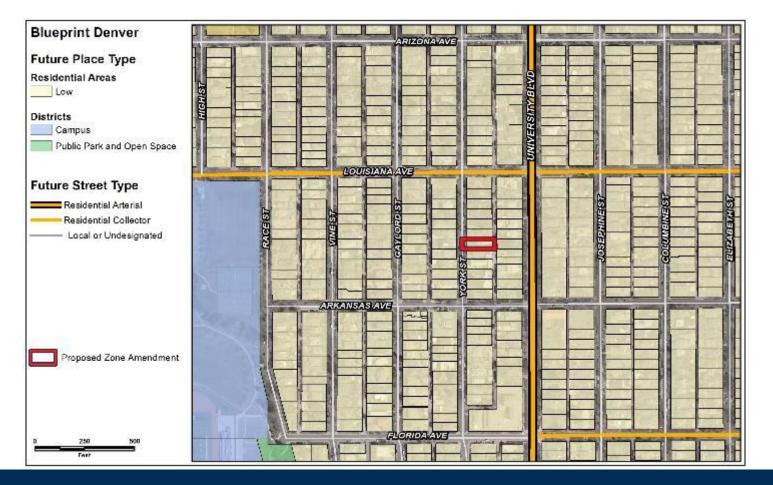






- Urban (U-) Neighborhood Context
 - Predominately single- and twounit residential uses
 - Block patterns are generally regular with some alley access.
 - High degree of walkability





- Low Residential
 - Predominantly single- and two-unit uses
 - Accessory dwelling units are appropriate
- Future Street Type
 - S. York St.: Local





- Growth Areas Strategy: All other areas of the city
 - 10% jobs by 2040
 - 20% housing by 2040



Land Use & Built Form, Housing Policy 4: Diversify housing choice through the expansion of accessory dwelling units throughout all residential areas.

Strategy E: A citywide approach to enable ADUs is preferred. Until a holistic approach is in place, individual rezoning to enable ADUs in all residential areas, especially where proximate to transit, are appropriate. Unless there is a neighborhood plan supporting ADUs, rezonings should be small in area in order to minimize impact to the surrounding residential area.



Denver Zoning Code Review Criteria

1. Consistency with Adopted Plans

2. Uniformity of District Regulations

- Proposed rezoning will result in uniform application of zone district building form, use and design regulations
- 3. Further Public Health, Safety and Welfare
- Implements adopted plans
- Provides a new type of housing unit in a largely single-unit residential area
- 4. Justifying Circumstances

5. Consistency with Neighborhood Context, Zone District Purpose and Intent



Denver Zoning Code Review Criteria

- 1. Consistency with Adopted Plans
- 2. Uniformity of District Regulations
- 3. Further Public Health, Safety and Welfare

4. Justifying Circumstances

- Changed or Changing Conditions:
 - Blueprint Denver (2019)
- 5. Consistency with Neighborhood Context, Zone District Purpose and Intent



Denver Zoning Code Review Criteria

- 1. Consistency with Adopted Plans
- 2. Uniformity of District Regulations
- 3. Further Public Health, Safety and Welfare
- 4. Justifying Circumstances

5. Consistency with Neighborhood Context, Zone District Purpose and Intent

- Urban Neighborhood Context primarily consists of single-unit and two-unit residential uses
- Residential Districts are intended to
 - Promote and protect residential neighborhoods within the character of the Urban Neighborhood context
 - The building form standards, design standards, and uses work together to promote desirable residential areas
- U-SU-C1 is a single-unit district allowing urban houses and detached accessory dwelling units with a minimum zone lot area of 5,500 square feet. Setbacks and lot coverage standards accommodate front and side yards similar to U-SU-C1 and allow a detached accessory dwelling unit in the rear yard.



CPD Recommendation

- <u>CPD recommends approval, based on finding all</u> <u>review criteria have been met</u>
- 1. Consistency with Adopted Plans
- 2. Uniformity of District Regulations
- 3. Further Public Health, Safety and Welfare
- 4. Justifying Circumstances
- 5. Consistency with Neighborhood Context, Zone District Purpose and Intent

