

PROPERTY OWNER INFORMATION*

REZONING GUIDE

Rezoning Application Page 1 of 4

PROPERTY OWNER(S) REPRESENTATIVE**

Zone Map Amendment (Rezoning) - Application

☐ CHECK IF POINT OF CONTACT FOR APPLICATION				CHECK IF POINT OF CONTACT FOR APPLICATION		
CHECK IF POINT OF CONTACT FOR FEE PAYMENT***			☐ CHECK IF POINT OF	CONTACT FOR FEE PAYMENT***		
Property Owner Name	Florina Silvas			Representative Name	Nanci Kerr	
Address	3237 West Florida Avenue			Address	1550 Larimer Street Suite 605	
City, State, Zip	Denver, CO 80219			City, State, Zip	Denver, CO 80202	
Telephone	303-936-2055			Telephone	303-592-1122	
Email	flo@denverchild.com			Email	nkerr@skytoground.com	
	mendment applications must be			**Property owner shall sentative to act on his/h	provide a written letter authorizing the repre- ner behalf.	
	epresentatives) of at least 51% c ct to the rezoning. See page 4.	or the to	tai		ment is other than above, please provide act information on an attachment.	
SUBJECT PROPERTY	/ INFORMATION					
Location (address)		3237,	3237, 3145, 3151 & 3155 West Florida Avenue			
Location (address):		Denver, CO 80219				
Assessor's Parcel Numbers:		05202-	12-00	5-000; 05202-12-088-000;	05202-12-086-000	
Area in Acres or Square Feet:		50,80	50,800 + 50,513 + 15,372 = 116,685 SF			
Current Zone District(s):		S-SU-D; PUD 611				
PROPOSAL						
Proposed Zone District:		S-MU-3				
PRE-APPLICATION INFORMATION						
In addition to the required pre-application meeting with Planning Services, did you have a concept or a pre-application meeting with Development Services?		Y N	es - St lo - De	ate the contact name & scribe why not (in outre	meeting date 7/21/21-Zoom Meeting w/Tanner A ach attachment, see bottom of p. 3)	
Did you contact the City Council District Office regarding this application ?					7/29/21-Zoom Meeting w/Council Member Torres. 100d 8/27/21-Zoom Meeting w/Council Members Flynn & Torres. 100 outreach attachment, see bottom of p. 3)	

Last updated: February 16, 2021

Return completed form and attachments to rezoning@denvergov.org



REZONING GUIDE

Rezoning Application Page 2 of 4

REZONING REVIEW CRITERIA (ACKNOWLEDGE EACH SECTION) Consistency with Adopted Plans: The proposed official map amendment is consistent with the City's adopted plans, or the proposed rezoning is necessary to provide land for a community need that was not anticipated at the time of adoption of the City's Plan. Please provide a review criteria narrative attachment describing **how** the requested zone district is consistent with the policies and recommendations found in **each** of the adopted plans below. Each plan should have its own subsection. General Review Criteria 1. Denver Comprehensive Plan 2040 DZC Sec. 12.4.10.7.A In this section of the attachment, describe **how** the proposed map amendment is consistent with **Denver** Check box to affirm and Comprehensive Plan 2040's a) equity goals, b) climate goals, and c) any other applicable goals/strategies. include sections in the review criteria narrative attachment 2. Blueprint Denver In this section of the attachment, describe **how** the proposed map amendment is consistent with: a) the neighborhood context, b) the future place type, c) the growth strategy, d) adjacent street types, e) plan policies and strategies, and f) equity concepts contained in Blueprint Denver. 3. Neighborhood/ Small Area Plan and Other Plans (List all from pre-application meeting, if applicable): N/A **√** Uniformity of District Regulations and Restrictions: The proposed official map amendment results in General Review Criteria: regulations and restrictions that are uniform for each kind of building throughout each district having DZC Sec. 12.4.10.7. B & C the same classification and bearing the same symbol or designation on the official map, but the regula-Check boxes to the right tions in one district may differ from those in other districts. to affirm and include a section in the review Public Health, Safety and General Welfare: The proposed official map amendment furthers the public criteria for Public Health. health, safety, and general welfare of the City. Safety and General Welfare narrative attach-In the review criteria narrative attachment, please provide an additional section describing **how** the requested rezoning ment. furthers the public health, safety and general welfare of the City. Justifying Circumstances - One of the following circumstances exists: The existing zoning of the land was the result of an error; The existing zoning of the land was based on a mistake of fact; The existing zoning of the land failed to take into account the constraints of development created by the natural characteristics of the land, including, but not limited to, steep slopes, floodplain, unstable soils, and inadequate drainage; Review Criteria for Non-Since the date of the approval of the existing Zone District, there has been a change to such a degree that the Legislative Rezonings: proposed rezoning is in the public interest. Such change may include: a. Changed or changing conditions in a particular area, or in the city generally; or, DZC Sec. 12.4.10.8 b. A City adopted plan; or For Justifying Circumstances, check box and c. That the City adopted the Denver Zoning Code and the property retained Former Chapter 59 zoning. include a section in the review criteria narrative ☐ It is in the public interest to encourage a departure from the existing zoning through application of suppleattachment. mental zoning regulations that are consistent with the intent and purpose of, and meet the specific criteria stated in, Article 9, Division 9.4 (overlay Zone Districts) of this Code. For Neighborhood Context, Purpose and In the review criteria narrative attachment, please provide an additional section describing the selected justifying Intent, check box and circumstance. If the changing conditions circumstance is selected, describe changes since the site was last zoned. include a section in the Contact your pre-application case manager if you have questions. review criteria narrative attachment. The proposed official map amendment is consistent with the description of the applicable neighborhood context, and with the stated purpose and intent of the proposed Zone District. In the review criteria narrative attachment, please provide a separate section describing **how** the rezoning aligns with a) the proposed district neighborhood context description, b) the general purpose statement, and c) the specific intent statement found in the Denver Zoning Code.

Last updated: February 16, 2021

Return completed form and attachments to rezoning@denvergov.org



REZONING GUIDE

Rezoning Application Page 3 of 4

RE	QUIRED ATTACHMENTS
Plea	se check boxes below to affirm the following required attachments are submitted with this rezoning application:
	Legal Description of subject property(s). Submit as a separate Microsoft Word document. View guidelines at: https://www.denvergov.org/content/denvergov/en/transportation-infrastructure/programs-services/right-of-way-survey/guidelines-for-land-descriptions.html
•	Proof of ownership document for each property owner signing the application, such as (a) Assessor's Record, (b) Warranty deed, or (c) Title policy or commitment dated no earlier than 60 days prior to application date. If the owner is a corporate entity, proof of authorization for an individual to sign on behalf of the organization is required. This can include board resolutions authorizing the signer, bylaws, a Statement of Authority, or other legal documents as approved by the City Attorney's Office.
/	Review Criteria Narratives. See page 2 for details.
AD	DITIONAL ATTACHMENTS (IF APPLICABLE)
	itional information may be needed and/or required. Please check boxes below identifying additional attachments provided with this apation.
•	Written narrative explaining reason for the request (optional)
	Outreach documentation attachment(s) . Please describe any community outreach to City Council district office(s), Registered Neighborhood Organizations (RNOs) and surrounding neighbors. If outreach was via email- please include email chain. If the outreach was conducted by telephone or meeting, please include contact date(s), names and a description of feedback received. If you have not reached out to the City Council district office, please explain why not. (optional - encouraged)
	Letters of Support. If surrounding neighbors or community members have provided letters in support of the rezoning request, please include them with the application as an attachment (optional).
✓	Written Authorization to Represent Property Owner(s) (if applicable)
	Individual Authorization to Sign on Behalf of a Corporate Entity (e.g. if the deed of the subject property lists a corporate entity such as an LLC as the owner, this is document is required.)
	Other Attachments. Please describe below.

Last updated: February 16, 2021

 $Return\ completed\ form\ and\ attachments\ to\ rezoning@denvergov.org$



REZONING GUIDE

Rezoning Application Page 4 of 4

PROPERTY OWNER OR PROPERTY OWNER(S) REPRESENTATIVE CERTIFICATION

We, the undersigned represent that we are the owner(s) of the property described opposite our names, or have the authorization to sign on behalf of the owner as evidenced by a Power of Attorney or other authorization attached, and that we do hereby request initiation of this application. I hereby certify that, to the best of my knowledge and belief, all information supplied with this application is true and accurate. I understand that without such owner consent, the requested official map amendment action cannot lawfully be accomplished.

Property Owner Name(s) (please type or print legibly)	Property Address City, State, Zip Phone Email	Property Owner In- terest % of the Area of the Zone Lots to Be Rezoned	Please sign below as an indication of your consent to the above certification state- ment	Date	Indicate the type of owner- ship documen- tation provided: (A) Assessor's record, (B) war- ranty deed, (C) title policy or commitment, or (D) other as approved	Has the owner authorized a representative in writing? (YES/NO)
EXAMPLE John Alan Smith and Josie Q. Smith	123 Sesame Street Denver, CO 80202 (303) 555-5555 sample@sample.gov	100%	John Wan Smith Jesie O. Smith	01/12/20	(A)	YES
Florida, LLC	3237 W Florida Avenue Denver, CO 80219 (720) 341-1845 flo@denverchild.com	100%	Florina Digitally signed by Florina Silvas Date: 2022.07.12 17:11:28 -06'00'	7/12/22	В	YES
Florida, LLC	3145 W Florida Avenue Denver, CO 80219 (720) 341-1845 flo@denverchild.com	100%	Florina Digitally signed by Florina Silvas Date: Silvas 2022.07.12 17:17:50 -06'00'	7/12/22	В	YES
Florida, LLC	3151 & 3155 W Florida Avenue Denver, CO 80219 (720) 341-1845 flo@denverchild.com	100%	Florina Digitally signed by Florina Silvas Date: Silvas 2022.07.12 17:18:21 -06'00'	7/12/22	В	YES

Return completed form and attachments to rezoning@denvergov.org

Last updated: February 16, 2021

201 W. Colfax Ave., Dept. 205

Denver, CO 80202
720-865-2974 • rezoning@denvergov.org

3145 W FLORIDA AVE

Owner FLORIDA LLC

3151 W FLORIDA AVE DENVER, CO 80219-4003

Schedule Number 05202-12-088-000

Legal Description PT OF S1/2 OF PLOT 42 GARFIELD HGTS NEW FLG COMM SW COR TH N200FT TH E 77.62FT TH S 200FT TH W

77.62FT TO POB EXC PTNDIF RCP 2012034388

Property Type INDUSTRIAL-PRESCHOOL

Tax District DENVER

Print Summary

Property Description			
Style:	OTHER	Building Sqr. Foot:	8120
Bedrooms:		Baths Full/Half:	0/0
Effective Year Built:	2014	Basement/Finish:	0/0
Lot Size:	15,372	Zoned As:	PUD

Note: Valuation zoning may be different from City's new zoning code.

#2022i-00056

Current Year			
Actual Assessed Exempt			
Land	\$151,800	\$44,020	\$0
Improvements	\$1,024,000	\$296,960	
Total	\$1,175,800	\$340,980	

Prior Year			
Actual Assessed Exempt			
Land	\$151,800	\$44,020	\$0
Improvements	\$1,024,000	\$296,960	
Total	\$1,175,800	\$340,980	

Real Estates Property Taxes for current tax year

System Upgrade Underway:Due to a system upgrade, payment information is taking longer to update and may not reflect the current status of your account.

Mill Levy * **74..618** * Please click on additional information below to check for any delinquencies on this property/schedule number and for tax sale information.

Installment 1 Installment 2 **Full Payment** #2022i-00056

	(Feb 28 Feb 29 in Leap Years)	(Jun 15)	(Due Apr 30)
Date Paid	2/10/2022	2/10/2022	
Original Tax Levy	\$12,721.62	\$12,721.62	\$25,443.24
Liens/Fees	\$0.00	\$0.00	\$0.00
Interest	\$0.00	\$0.00	\$0.00
Paid	\$12,721.62	\$12,721.62	\$25,443.24
Due	\$0.00	\$0.00	\$0.00

Additional Information

Note: If "Y" is shown below, there is a special situation pertaining to this parcel. For additional information about this, click on the name to take you to an explanation.

Additional Assessment •	N	Prior Year Delinquency •	N
Additional Owner(s)	N		
Adjustments •	N	Sewer/Storm Drainage Liens ①	N
Local Improvement Assessment •	N	Tax Lien Sale •	N
Maintenance District	N	Treasurer's Deed 🚯	N

Pending Local Improvement •

Ν

Real estate property taxes paid for prior tax year: \$24,705.43

Assessed Value for the current tax year

Assessed Land	\$44,020.00	Assessed Improvements	\$296,960.00
Exemption	\$0.00	Total Assessed Value	\$340,980.00

3151 W FLORIDA AVE

Owner FLORIDA LLC

3151 W FLORIDA AVE DENVER, CO 80219-4003

Schedule Number 05202-12-086-000

Legal Description GARFIELD HGTS NEW FLG E/2 OF S/2 OF L43 EXC PTN DIF RCP2012034388

Property Type INDUSTRIAL-PRESCHOOL

Tax District DENVER

Print Summary

Property Description			
Style:	OTHER	Building Sqr. Foot:	6028
Bedrooms:		Baths Full/Half:	0/0
Effective Year Built:	1960	Basement/Finish:	0/0
Lot Size:	50,513	Zoned As:	PUD

Note: Valuation zoning may be different from City's new zoning code.

#2022i-00056

Current Year			
Actual Assessed Exempt			
Land	\$447,000	\$129,630	\$0
Improvements	\$394,200	\$114,320	
Total	\$841,200	\$243,950	

Prior Year			
Actual Assessed Exempt			
Land	\$447,000	\$129,630	\$0
Improvements	\$394,200	\$114,320	
Total	\$841,200	\$243,950	

Real Estates Property Taxes for current tax year

System Upgrade Underway:Due to a system upgrade, payment information is taking longer to update and may not reflect the current status of your account.

Mill Levy * **74..618** * Please click on additional information below to check for any delinquencies on this property/schedule number and for tax sale information.

Installment 1 Installment 2 **Full Payment** #2022i-00056

	(Feb 28 Feb 29 in Leap Years)	(Jun 15)	(Due Apr 30)
Date Paid	2/14/2022	2/14/2022	
Original Tax Levy	\$9,101.54	\$9,101.54	\$18,203.08
Liens/Fees	\$0.00	\$0.00	\$0.00
Interest	\$0.00	\$0.00	\$0.00
Paid	\$9,101.54	\$9,101.54	\$18,203.08
Due	\$0.00	\$0.00	\$0.00

Additional Information

Note: If "Y" is shown below, there is a special situation pertaining to this parcel. For additional information about this, click on the name to take you to an explanation.

Additional Assessment •	N	Prior Year Delinquency •	N
Additional Owner(s)	N		
Adjustments 6	N	Sewer/Storm Drainage Liens •	N
Local Improvement Assessment •	N	Tax Lien Sale ()	N
Maintenance District •	N	Treasurer's Deed 6	N

Pending Local Improvement •

Ν

Real estate property taxes paid for prior tax year: \$17,645.80

Assessed Value for the current tax year

Assessed Land	\$129,630.00	Assessed Improvements	\$114,320.00
Exemption	\$0.00	Total Assessed Value	\$243,950.00

3237 W FLORIDA AVE

Owner FLORIDA LLC

3151 W FLORIDA AVE DENVER, CO 80219-4003

Schedule Number 05202-12-005-000

Legal Description W1/2 OF S1/2 OF PLOT 43 GARFIELD HGTS NEW FLG

Property Type SFR Grade C

Tax District DENVER

Print Summary

Property Description			
Style:	13: 1 STORY	Building Sqr. Foot:	1566
Bedrooms:	4	Baths Full/Half:	2/0
Effective Year Built:	1927	Basement/Finish:	0/0
Lot Size:	50,800	Zoned As:	S-SU-D

Note: Valuation zoning may be different from City's new zoning code.

#2022i-00056

Current Year			
Actual Assessed Exempt			
Land	\$359,500	\$24,990	\$0
Improvements	\$40,100	\$2,790	
Total	\$399,600	\$27,780	

Prior Year			
Actual Assessed Exempt			
Land	\$359,500	\$25,700	\$0
Improvements	\$40,100	\$2,870	
Total	\$399,600	\$28,570	

Real Estates Property Taxes for current tax year

System Upgrade Underway:Due to a system upgrade, payment information is taking longer to update and may not reflect the current status of your account.

Mill Levy * **74..618** * Please click on additional information below to check for any delinquencies on this property/schedule number and for tax sale information.

Installment 1 Installment 2 **Full Payment** #2022i-00056

	(Feb 28 Feb 29 in Leap Years)	(Jun 15)	(Due Apr 30)
Date Paid	2/11/2022	2/11/2022	
Original Tax Levy	\$1,065.93	\$1,065.93	\$2,131.86
Liens/Fees	\$0.00	\$0.00	\$0.00
Interest	\$0.00	\$0.00	\$0.00
Paid	\$1,065.93	\$1,065.93	\$2,131.86
Due	\$0.00	\$0.00	\$0.00

Additional Information

Note: If "Y" is shown below, there is a special situation pertaining to this parcel. For additional information about this, click on the name to take you to an explanation.

Additional Assessment •	N	Prior Year Delinquency •	N
Additional Owner(s)	N		
Adjustments •	N	Sewer/Storm Drainage Liens ①	N
Local Improvement Assessment 6	N	Tax Lien Sale •	N
Maintenance District •	N	Treasurer's Deed 6	N

Pending Local Improvement •

Ν

Real estate property taxes paid for prior tax year: \$1,912.03

Assessed Value for the current tax year

Assessed Land	\$25,700.00	Assessed Improvements	\$2,870.00
Exemption	\$0.00	Total Assessed Value	\$28,570.00



SPECIAL WARRANTY DEED

THIS DEED, Made this 31st day of January, 2012,

between Ricardo G. Silvas, grantor(s), and Florida, LLC, a Colorado limited liability company, whose legal address is 3151 W. Florida Avenue, Denver, Colorado 80219, grantee(s):

WITNESS, that the grantor(s), for and in consideration of the sum of ONE HUNDRED SEVEN THOUSAND ONE HUNDRED SIXTY SEVEN AND 00/100 DOLLARS (\$107,167.00), the receipt and sufficiency of which is hereby acknowledged, has granted, bargained, sold and conveyed, and by these presents does grant, bargain, sell, convey and confirm, unto the grantee(s), his heirs and assigns forever, all the real property together with improvements, if any, situate, lying and being in the City and County of Denver, State of Colorado described as follows:

THAT PART OF PLOT 42, GARFIELD HEIGHTS, NEW FILING DESCRIBED AS FOLLOWS: COMMENCING AT THE SOUTHWEST CORNER OF SAID PLOT 42; THENCE NORTH 200 FEET; THENCE EAST AND PARALLEL WITH THE NORTH PLOT LINE A DISTANCE OF 77.62 FEET; THENCE SOUTHERLY AND PARALLEL WITH THE EAST PLOT LINE A DISTANCE OF 200 FEET; THENCE WESTERLY 77.62 FEET TO THE POINT OF BEGINNING, CITY AN COUNTY OF DENVER, STATE OF COLORADO

as known by street and number as: 3145 West Florida Avenue, Denver, Colorado 80219;

TOGETHER with all and singular the hereditaments and appurtenances thereto belonging, or in anywise appertaining, and the reversion and reversions, remainders, rents, issues and profits thereof, and all the estate, right, title, interest, claim and demand whatsoever of the grantor(s), either in law or equity, of, in and to the above bargained premises, with the hereditaments and appurtenances;

TO HAVE AND TO HOLD the said premises above bargained and described, with the appurtenances, unto the grantee(s), his heirs and assigns forever. The grantor(s), for himself, his heirs, and personal representatives or successors, does covenant and agree that he shall and will WARRANT AND FOREVER DEFEND the above-bargained premises in the quiet and peaceable possession of the grantee(s), his heirs and assigns, against all and every person or persons lawfully claiming the whole or any part thereof, by, through or under the grantor(s).

The singular number shall include the plural, the plural the singular, and the use of any gender shall be applicable to all genders.

IN WITNESS WHEREOF, the grantor has executed this deed on the date set forth above.

Ricardo G. Silvas

STATE OF COLORADO

COUNTY OF DENVER


} ss.

The foregoing instrument was acknowledged before me this 31st day of January, 2012, by Ricardo G. Silvas.

My Commission Expires: 07/11/2015

Witness my hand and official seal.

Notary Public



Please include a typed self-addressed envelope

MUST BE TYPED FILING FEE: \$50.00 MUST SUBMIT TWO COPIES

Mail to: Secretary of State Corporations Section 1560 Broadway, Suite 200 Denver, CO 80202 (303) 894-2251 Fax (303) 894-2242

For office use only

FILED DONETTA DAVIDSON COLORADO SECRETARY OF STATE

20021087365 C 50.00 SECRETARY OF STATE 04-05-2002 15:25:2

ARTICLES OF ORGANIZATION OF FLORIDA, LLC

I, the undersigned natural person, of the age of eighteen years or more, acting as organizer of a limited liability company under the Colorado Limited Liability Company Act, adopt the following Articles of Organization for such limited liability company:

FIRST: The name of the limited liability company is:

FLORIDA, LLC

Principal place of business:

3151 West Florida Avenue Denver, Colorado 80219

THIRD: The street address and mailing address of the initial

registered office of the limited liability company is:

3151 West Florida Avenue Denver, Colorado 80219

The name of its proposed registered agent in Colorado at

that address is: FLORINA N. SILVAS

FOURTH: The management is vested in managers.

SECOND:

The name and business address of the initial manager is:

NAME

ADDRESS

FLORINA N. SILVAS

3151 West Florida Avenue

Denver, Colorado 80219

SIXTH:

The name and address of each organizer is:

NAME

ADDRESS

FLORINA N. SILVAS

3151 West Florida Avenue Denver, Colorado 80219

IN WITNESS WHEREOF, the undersigned has caused these Articles of Organization to be executed this f^{st} day of f^{st} , 2002.

ORGANIZER:

3151 West Florida Avenue Denver, Colorado 80219

STATEMENT OF AUTHORITY

1	. This Statement of Authority relates to an entity named Florida, LLC
2	. The type of entity is a:
	□ corporation □ registered limited liability partnership □ nonprofit corporation □ registered limited liability limited partnership □ limited liability company □ limited partnership association □ general partnership □ government or governmental subdivision or agency □ limited partnership □ trust (§ 38-30-108.5 of the Colorado Revised Statutes)
3.	The entity is formed under the laws of: COLORADO
4.	The mailing address for the entity is: 3151 W. Florida Avenue, Denver, CO 80219
5.	The \boxtimes name \boxtimes position of each person authorized to execute instruments conveying, encumbering, or otherwise affecting title to real property on behalf of the entity is:
Flo	orina Silvas as Manager of Florida, LLC
6.	The authority of the foregoing person(s) to bind the entity is \square not limited \square limited as follows:
7.	Other matters concerning the manner in which the entity deals with interests in real property: NONE
Exe	ecuted this 29 day of July 27, 2022.
	Florida, LLC, a Colorado limited liability company By: Name: Florina Silvas Title: Manager
STA	ATE OF COLORADO)
СО	UNTY OF <u>Oenver</u>) ss.
pers	On 7-29-2022, before me, 2017 B. Du da Notary Public, personally appeared Florina vas, as Manager of Florida LLC, a Colorado limited liability company, personally known to me to be the person ose name is subscribed to the within instrument and acknowledged to me that that person executed the same in that subscribed capacity, and that, by that person's signature on the instrument the person or the entity upon behalf which the person acted, executed the instrument.
	WITNESS my hand and official seal. Notary Public
	LAURA BERNICE PULIDO NOTARY PUBLIC STATE OF COLORADO NOTARY ID 20034029383 MY COMMISSION EXPIRES SEPTEMBER 2, 2000



02/16/2022 11:17 AM City & County of Denver Electronically Recorded R \$18.00

2022022289 Page: 1 of 2 D \$0.00

BSD

WHEN RECORDED, RETURN TO:

Moye White LLP 1400 16^{th} Street, Sixth Floor

DENVER, CO 80202 ATTN: ED NAYLOR

BARGAIN AND SALE DEED

KNOW ALL BY THESE PRESENTS, That FLORINA SILVAS, an individual, for the consideration of the sum of TEN and 00/100 DOLLARS, (\$10.00), in hand paid, hereby sells and conveys to FLORIDA, LLC, a Colorado limited liability company, the "Grantee," whose legal address is 3151 W. Florida Ave., Denver, Colorado 80219, the following real property in the County of Denver and State of Colorado, to wit:

SEE EXHIBIT A ATTACHED HERETO AND INCORPORATED HEREIN.

With all its appurtenances

Signed this 30 day of //

GRANTOR:

Florina Silvas

STATE OF COLORADO

) ss.

CITY AND COUNTY OF DENVER

The foregoing instrument was acknowledged before me this day of MUNIO 2021, by Florina Silvas.

Witness my hand and official seal.

My commission expires: 7/10/2023

[SEAL]

ALEX MARIE ROSENLOF NOTARY PUBLIC - STATE OF COLORADO NOTARY ID 20194025756 MY COMMISSION EXPIRES JUL 10, 2023 All Pann Notary Public

EXHIBIT A To Bargain and Sale Deed

LEGAL DESCRIPTION

Southwest 1/4 of Tract 43, Garfield Heights, New Filing, City and County of Denver, State of Colorado. Please include a typed self-addressed envelope

MUST BE TYPED FILING FEE: \$50.00 MUST SUBMIT TWO COPIES

Mail to: Secretary of State Corporations Section 1560 Broadway, Suite 200 Denver, CO 80202 (303) 894-2251 Fax (303) 894-2242

For office use only

FILED DONETTA DAVIDSON COLORADO SECRETARY OF STATE

20021087365 C 50.00 SECRETARY OF STATE 04-05-2002 15:25:2

ARTICLES OF ORGANIZATION OF FLORIDA, LLC

I, the undersigned natural person, of the age of eighteen years or more, acting as organizer of a limited liability company under the Colorado Limited Liability Company Act, adopt the following Articles of Organization for such limited liability company:

FIRST: The name of the limited liability company is:

FLORIDA, LLC

Principal place of business:

3151 West Florida Avenue Denver, Colorado 80219

THIRD: The street address and mailing address of the initial

registered office of the limited liability company is:

3151 West Florida Avenue Denver, Colorado 80219

The name of its proposed registered agent in Colorado at

that address is: FLORINA N. SILVAS

FOURTH: The management is vested in managers.

SECOND:

The name and business address of the initial manager is:

NAME

ADDRESS

FLORINA N. SILVAS

3151 West Florida Avenue

Denver, Colorado 80219

SIXTH:

The name and address of each organizer is:

NAME

ADDRESS

FLORINA N. SILVAS

3151 West Florida Avenue Denver, Colorado 80219

IN WITNESS WHEREOF, the undersigned has caused these Articles of Organization to be executed this f^{st} day of f^{st} , 2002.

ORGANIZER:

3151 West Florida Avenue Denver, Colorado 80219



05/12/2021 03:49 PM City & County of Denver Electronically Recorded R \$18.00

Page: 1 of 2 D \$53.00

2021091795

_

WARRANTY DEED

THIS DEED, made this _____ day of May, 2021 , between

David P. Hoffman

of the County of Denver, State of Colorado, grantor, and

Florina Silvas

whose legal address is 3237 West Florida Avenue, Denver, CO 80219, grantee:

State Doc Fee: \$53.00 Recording Fee: \$23.00

WITNESSETH, That the grantor for and in consideration of the sum of (\$530,000.00) Five Hundred Thirty Thousand Dollars and No Cents, the receipt and sufficiency of which is hereby acknowledged, has granted, bargained, sold and conveyed, and by these presents does grant, bargain, sell, convey and confirm, unto the grantee, his heirs and assigns forever, all the real property together with improvements, if any, situate, lying in the County of Denver and being in the State of Colorado described as follows:

SEE EXHIBIT "A" ATTACHED HERETO AND MADE A PART HEREOF

also known by street and number as: 3237 West Florida Avenue, Denver, CO 80219

TOGETHER with all and singular the hereditaments and appurtenances thereto belonging, or in anywise appertaining, and the reversion and reversions, remainder and remainders, rents, issues and profits thereof, and all the estate, right, title, interest, claim and demand whatsoever of the grantor, either in law or equity, of, in and to the above bargained premises, with the hereditaments and appurtenances.

TO HAVE AND TO HOLD the said premises above bargained and described, with the appurtenances, unto the Grantee(s), his/her/their assigns forever. And the Grantor(s) for himself/themselves, his/her/their heirs and personal representatives, do(es) covenant, grant, bargain and agree to and with the Grantee(s), his/her/their heirs and assigns, that at the time of the ensealing and delivery of these presents, he/she/they is/are well seized of the premises being conveyed, has/have good, sure, perfect and absolute estate of inheritance, in law, in fee simple, and has/have good right, full power and lawful authority to grant, bargain, sell and convey the same in manner and form as aforesaid, and that the same are free and clear from all former and other grants, bargains, sales, liens, taxes, assessments, encumbrances and restrictions of whatever kind and nature whatsoever, except as stated below.

SUBJECT NEVERTHELESS to the statutory exceptions as defined in §38-30-113(5)(a) C.R.S.

The grantor shall and will **WARRANT AND FOREVER DEFEND** the above-bargained premises in the quiet and peaceable possession of the grantee, his/her/their heirs and assigns, against all and every person or persons lawfully claiming the whole or any part thereof. The singular number shall include the plural, the plural the singular, and the use of any gender shall be applicable to all genders.

IN WITNESS WHEREOF, the grantor has executed this deed on the date set forth above.

David P. Hoffman

STATE OF COLORADO

COUNTY OF ___

This inst ψ ument was acknowledged before me this \underline{b}

day of May, 2021 by David P. Hoffman.

File No.: 21-191386

JESSICA ZWEIFEL
NOTARY PUBLIC - STATE OF COLORADO

NOTARY ID 20204013099 MY COMMISSION EXPIRES APR 8, 2024



EXHIBIT "A" LEGAL DESCRIPTION

Southwest 1/4 of Tract 43, Garfield Heights, New Filing, City and County of Denver, State of Colorado.

File No.: 21-191386



July 27, 2021

To Whom It May Concern:

Please allow Nanci Kerr with Sky to Ground LLC to represent Florida LLC, Florina Silvas, Denver Child Care Center and Denver Child Care Academy with all entitlement matters with the City of Denver.

If you have any questions or concerns, please feel free to contact me at (303) 936-2055 or email me at flo@denverchild.com.

Thank you.

Respectfully,

Florina Silvas Florida LLC

Chief Executive Manager

Cc: Nanci Kerr, Sky to Ground LLC

Project Narrative

Address	Current Zoning	Proposed Zoning	Site Area SF
3237 W. Florida Ave.	S-SU-D	S-MU-3	50,800
3145 W. Florida Ave.	PUD 611	S-MU-3	50,513
3151 & 3155 W. Florida Ave.	PUD 611	S-MU-3	15,372
		Total	116,685

Location: These adjacent properties are located just west of S. Federal Blvd. on the north side

of W. Florida Ave.

Property Owner: Florida, LLC

Owner's Representative: Sky to Ground, LLC

Council District: 3 (Jamie Torres)

Neighborhood: Mar Lee

Existing Land Uses: Single-unit residential and child care centers

Surrounding Zoning: PUD 611, S-SU-D and S-MU-3

Surround Land Uses: Single-Unit Residential, Multi-Unit Residential, Public/Quasi Public

Maximum Building Height: ~ 102-104 FT

Description:

Denver Child Care Center has a long and storied 60-year history on this site, in the Mar Lee neighborhood, and the southwest Denver community.

1960: Denver Child Care Center begins operating in a brick building located at 3151 W. Florida Ave. and includes an occupied single-family home at 3155 W. Florida Ave.

2007: Zone Map Amendment application was submitted by the owners Florina and Ricardo Silvas to do the following:

- Change the existing zoning for the childcare center located on 3151 & 3155 (Parcel A) from R-1 to PUD
- Add adjoining lot 3145 W. Florida Ave (Parcel B), owned by Ricardo Silvas to the PUD

2009-2010: Single family home on lot 3145 is demolished and new 2-story building to expand the childcare center is completed.

May 2021: Flo Silvas purchases the adjoining property to the west, 3237 W. Florida Ave. The large 116,685 SF lot contains a small single family detached house and is currently zoned as S-SU-D.

As the need for safe reliable childcare in the community continues to grow, the applicant seeks to expand the current childcare center by adding a gymnasium and parking.

The path forward starts by re-zoning all four lots to S-MU-3. This will eliminate the PUD zoning based off the 1956 Former Chapter 59 Code.

If the rezoning is successful, then applications for a Zone Lot Amendment and Site Plan will follow.

Review Criteria Narrative

12.4.10.7 - A. Consistency with Adopted Plans

1. Denver Comprehensive Plan 2040

Equitable, Affordable, and Inclusive

- Goal 1 ensure all Denver residents have safe, convenient and affordable access to basic services and a variety of amenities.
 - Strategy C: Improve equitable access to resources that improve quality of life, including cultural and natural amenities, health care, education, parks, recreation, nutritious food and the arts. (p. 28)

The proposed zoning will allow for an improved quality of life through creating safe access for the adjacent childcare center to learn, exercise, interact and engage in healthy play year-round.

- Goal 9 improve equitable access to quality education and lifelong learning opportunities.
 - Strategy B: Improve the quality, availability and affordability of early childhood care, education and child development services. (p. 30)

This proposed zoning expands the opportunity for those children ages six months to 12 years to receive affordable, safe, high quality pre-education care and socialization opportunities.

Strong and Authentic Neighborhoods

- Goal 4 ensure every neighborhood is economically strong and dynamic.
 - Strategy A: Grow and support neighborhood-serving businesses. (p. 34)

The adjacent childcare center has been serving the neighborhood since 1960. The proposed zoning will allow for them to expand the services offered onsite year-round while maintaining the same number of children.

Economically Diverse and Vibrant

- Goal 3 sustain and grow Denver's local neighborhood businesses.
 - Strategy B: Target investments and small business support to the most underserved or distressed neighborhoods. (p. 46)

The adjacent childcare center has one of the largest enrollments of children in the Colorado Childcare Assistance Program (CCAP) in Southwest Denver. The proposed zoning will allow for the center to continue providing quality childcare in a distressed area.

Environmentally Resilient

- Goal 8 Clean our soils, conserve land and grow responsibly.
 - Strategy A: Promote infill development where infrastructure and services are already in place. (p. 54)

This lot is currently surrounded by others with a higher and better use. The proposed zoning would provide quality infill near current infrastructure, allowing for expanded services without increased traffic.

2. Blueprint Denver 2019

- Future Neighborhood Context Suburban (S)
 - Range of uses from single-unit and multi-unit residential to commercial corridors and centers. Block patterns are generally irregular with curvilinear streets. Alleys are not commonly found. Buildings are typically setback from the street and range in scale. (p. 136)

This location is consistent with the suburban context, it is consistent with the surrounding neighborhood and is located on a residential connector (W. Florida Ave) that directly connects to a mixed-use arterial (S. Federal Blvd).

- Future Places Concept Low Medium Residential
 - Mix of low- to mid-scale multi-unit residential options. Small-scale multi-unit buildings are interspersed between single- and two-unit residential. Limited mixed-use along some arterial and collector streets and some intersections. Vacant institutional uses at intersections or select sites along some residential arterial and collector streets may be appropriate locations to introduce additional residential intensity. A variety of lower scale residential forms including row houses and small multi-unit buildings are found. Buildings are generally 3 stories or less in height. (p. 201)

The proposed zoning of S-MU-3 will allow for smaller mixed-use which is appropriate as the adjacent childcare center currently stands at 2 stories and will provide appropriate height for future expansion of the childcare campus accordingly. This will create an appropriate transition from the surrounding single and multi-unit buildings to the mixed-use area on S. Federal Blvd.

- Growth Area Strategy All other areas of the city
 - 10% of new jobs by 2040
 - o 20% of new households by 2040

This site is in an area designated for 20% household growth by 2040 within a suburban neighborhood context. The proposed zoning change to S-MU-3 will allow for the needed expansion of the childcare center to support the increase in households and increased need for subsidized and unsubsidized childcare.

- Future Street Type W. Florida Ave: Residential Collector
 - Primarily residential uses, but may also include schools, civic uses, parks, small retail nodes and other similar uses. Buildings on residential streets usually have a modest setback. The depth of the setback varies by neighborhood context. (p. 160)

12.4.10.7 – B. Uniformity of District Regulations and Restrictions

The proposed site is currently zoned under S-SU-D and the owner's adjacent site is zoned as PUD under Former Chapter 59 zoning regulations. The rezoning of the sites to S-MU-3 will allow for the removal of the current custom PUD zoning. This will enable the sites to be brought into the current Denver Zoning Code Regulations while creating uniformity with the surrounding zoning.

12.4.10.7 - C. Public Health, Safety and General Welfare

The proposed official map amendment will further public health, safety and general welfare of the city through creating new opportunities to improve on the basic goods and services provided with in the Southwest area and Mar Lee neighborhood. The proposed rezoning would allow for improvements that would provide a safe area for play and exercise year-round on a childcare campus that has been a neighborhood staple since 1960.

12.4.10.8 - A. Justifying Circumstances

- 4. Since the date of the approval of the existing Zone District, there has been a change to such a degree that the proposed rezoning is in the public interest. Such change may include:
 - b. A City adopted plan
 - The original PUD 611 for a large portion of the site was approved in 2008. Since that time, the Comprehensive Plan 2040 and Blueprint Denver have been adopted. The proposed rezoning plan is consistent with these plans. There is not currently an updated Southwest Area Plan.
 - c. That the City adopted the Denver Zoning Code and the property retained Former Chapter 59 zoning.
 - A portion of the site is currently zoned PUD under the Former Chapter 59 zoning. The proposed rezoning would bring the entire site into the current Denver Zoning Code as S-MU-3.

12.4.10.8 – Consistency with Neighborhood Context Description, Zone District Purpose and Intent Statements

The proposed official map amendment is consistent with the description of the applicable neighborhood context, and with the stated purpose and intent of the proposed zone district.

- 3.1.1 Suburban Neighborhood Context General Character
 - The Suburban Neighborhood Context is characterized by single-unit and multi-unit residential, commercial strips and centers, and office parks. Single-unit residential consists typically of the Suburban House building form with street-facing garages. Multiunit building forms are typically separated from single-unit residential and consist of Row

House and occasional mid-and high-rise Apartment building forms. Commercial buildings are typically separated from residential and consist of Shopfront and General forms. Single-unit residential uses are primarily located away from residential and commercial arterial streets. Multi-unit residential and commercial uses are primarily located along arterial and collector streets.

3.2.1 Residential Districts

3.2.2.2 Specific Intent

I. Multi-Unit 3 – (S-MU-3) S-MU-3 is a multi-unit district and allows suburban house, duplex, row house, and apartment building forms up to 3 stories in height.

	Zone Map Am ounty of Denver Administration	endment	1. App 07I-001	olication Num 33	ber
201W. Colfax Phone: 720-865-30	Avenue, Dept. 205 000 Fax: 720-865-		2. Date 12-12-0 2-11-08 3-26-08		3. Fee 2000
4. Applicant (attach completed ownership information sheet) Parcel A: Florida LLC, Florina Silvas Parcel B: Ricardo G. Silvas	5. Address 3243 S. KING WAY DENVER, CO 80236		6. Phor 303-936 720-34		7. Interest Owners
8. Contact Person Glen Gidley, Zoning And Planning Associates 9. Contact Person's Address 8684 W. Warren Dr., Lakewood, Co. 80227			10. Contact's Phone Number 303-763-5221 (O) 303-204-7342 (C) 866-903-8218 (F)		
11. Location of proposed change 3151 & 3155 W. Florida Ave. (Parcel A) 3145 W. Florida Ave. (Parcel B)	1				
12. Legal Description of property: (If Leg lot, block and addition form fields use the Lots:			ional Shee	t. If your text	does not fit in the
* SEE ATTACHED LEGAL DESCRIPT	TION				
13. Area of subject property.	***************************************	14. Present Zone.	······································	15. Propose	ed Zone:
66,340 sq. ft. <u>1.52</u> acres		R-1	PUD		
15. Describe the nature and effect of the The existing large child care center, Den a brick building used as the child care ce area behind the home and the driveway proposed changes to 3151/3155 W. Flor from legal non-conforming to a permitted property is currently a tenant occupied signame, and construct a new 2 story building	over Child Care Center enter, and a singe fam have been used for the ida Ave, other than chall use. The adjoining pringle family home. The	r, has been operating at ily home at 3155, which he child care business all anging the zoning from roperty to the east, 3145 a plan is to extend the control of the cast.	n is tenant so since the existing R on is owned hild care un	occupied, ho le early 1960 -1 to PUD to l by Florina S se to 3145, re	wever the ground 's. There will be no change the status ilva's son. That emove the existing
16. Explain in detail the legal basis for the changed or changing conditions that conditions make the map amendme large child care center since the ear Rezoning will fully legalize the existing years, such as more intensive land to	t make the map amen nt necessary. The ma ly 1960's. At some poi ng use. Additionally, tl	dment necessary. In this jority of the subject property of the subject property of the factorian through the subject property of the subject through the subject throu	s application erty has buse became anges to	on, changed of een continuo le "legal non- the neighbork	or changing usly used as a conforming". nood in the past 47

17. State the land use and development proposed for the property to be rezoned. Include the time schedule (if any) for development. The primary land use will be "Child Care Center" as permitted in the R-2 zone. This will extend throughout the entire 1.52 acres, and will include the existing facilities on 3151/3155 W. Florida Ave. (Parcel A), and the new building proposed for 3145 W. Florida Ave. (Parcel B). The new building will be 2 stories, plus a basement, which will be used primarily for younger children (3 years and under), as well as administrative offices and service areas. Residential use of the home located at 3155 W. Florida may continue, or may be converted to additional child care space as future demand increases. If converted, only modifications required for building access and interior remodeling would occur. Construction

and north west. These newer uses have contributed to a change in character of the neighborhood.

parking wrapping around to the north. Also, several large apartment buildings and an office building were built to the north

of the new building is anticipated to occur in 2009.

19. List all the attached exhibits

20. Applicant' signature:

wall sign will be placed on the proposed new building.

The existing single family home on 3145 W. Florida Ave. will be removed for construction of the new building, however the garage will remain. The existing single

family home on 3155 W. Florida Ave., west of the existing child care center, may continue as a home, or may be converted to child care space if needed.

b. Although the MarLee neighborhood does not currently have a formally adopted Neighborhood Plan, it has a distinctive character of its own. Denver's Comprehensive Plan provides that such neighborhoods should strive to strengthen the positive attributes so as to sustain neighborhood health and vitality. Denver Child Care Center is a neighborhood-based facility that provides needed services to residents who must find safe, affordable and personalized child care. The owners live in the neighborhood and care deeply for the welfare of the children entrusted to their care, and they care for the welfare of their neighborhood, as well. The expansion of Denver Child Care Center will allow for families to earn a living, which in turn, improves the economic health of the City.

The large church built immediately to the east of Denver Child Care Center is also a positive community attribute. Although it is much larger in scale and impact to the neighborhood than DCCC, it also provides for a good physical transition between commercial uses to the east, and residential uses to the west. The large apartment buildings developed to the north and northwest have physically changed the character of the neighborhood, however, have also created additional need for local child care services so that those residents may also pursue employment.

In conclusion, the applicant believes that the requested rezoning and subsequent expansion of the Denver Child Care Center is not just in compliance with Denver's Comprehensive Plan, but is helping to implement it's goals, objectives and strategies!

c. Within 50 to 150 feet of the Denver Child Care center, there are 2 other PUD zone districts and O-1 zoning, in addition to R-2 zoning. The PUD district requested by the Denver Child Care center will not negatively affect the character of the surrounding neighborhood. In fact, it will remove an existing dilapidated home and replace it with a new building that will be a neighborhood asset. To ensure that the proposed new building at 3145 W. Florida Ave. will be in context and compatible with the nearby residential neighborhood, the applicant shall submit to the provisions of Section 59-313(c)(5)c. of the Denver Revised Municipal Code (Building Design Criteria in the Mixed-Use Zones) during the PUD Site Plan review process.

1. SCHEDULE

a.	Date of pre-application conference City representative(s) present	MAY 30, 2007.
b.	Submittal date of preliminary application	DEC. 12, 2007.
c.	Submittal date of completed application	FEB. 11, 2008.
d.	Application is scheduled for a: X Planning Board Hearing on Planning Office Hearing on Planning Staff Review	MAR. 19, 2008.

2. DESCRIPTION OF PLANNED UNIT DEVELOPMENT (PUD)

The use of terms "Article" or "Section" refer to portions of the Revised Municipal Code of the City and County of Denver. It is required that the current terms and uses already defined in Section 59-2 of the Zoning Ordinance be used in describing this proposal. Terms like "retail" or "light industrial" require further definition. Gross floor area shall include interior balconies and mezzanines, but shall not include parking garages, any story of a building where at least seventy-five percent (75%) of that floor is occupied by mechanical equipment or any story where the ceiling is less than four (4) feet above grade. Attach additional sheets if necessary.

a. MAXIMUM GROSS FLOOR AREA FOR EACH PROPOSED USE

	Use			Maximum Square Feet
A.	DWELLING, SINGLE-UNIT			962
В.	CHILD CARE CENTER ADMINISTRATIVE OFFICES	&	RELATED	14762*
C.				
D.				
.*		Tot	al Square Feet	14762

MAXIMUM FLOOR AREA RATIO (F.A.R) = $\underline{.22}$

The floor area ratio is the ratio between the gross floor area of a building to the area of the zone lot on which the building is constructed. NOTE: Land area dedicated for public streets is not included in the area of the zone lot.

MAXIMUM NUMBER OF DWELLING UNITS: 1.

MAXIMUM NUMBER OF DWELLING UNITS PER ACRE 0.66 D.U./AC.

^{*}Existing Bldg. SF 3915 + Proposed Bldg SF 9885 + Conversion of Existing Single Family Residence SF 962 = 14,762 SF

LAND COVERAGE BY BUILDINGS AND IMPERVIOUS SURFACES b.

	SQUARE FT	% OF SITE AREA
Maximum area of building coverage (including garage(s) and all other accessory structures):	10680	16.1
Maximum area of drives and parking:	13342	20.1
Maximum area of other impervious surfaces:	5168	7.8
MAXIMUM TOTAL OF BUILDING AND IMPERVIOUS SURFACES	29180	44.0

c. LANDSCAPED AND/OR PERMEABLE AREAS

	SQUARE	% OF
	FEET	SITE
		AREA.
Minimum area of live or organic landscaped lot coverage:	23817	35.9
Approximate area of non-live material coverage (graveled or other areas		
with permeable surfaces):	13343	20.1
MINIMUM TOTAL OF LANDSCAPED AND/OR PERMEABLE		
AREAS:	37160	56.0

PROJECT AREA TOTALS (totals of "b" and "c" above) d.

	SQUARE FEET
Building and impervious surfaces:	29180
Landscaped and/or permeable areas:	37160
TOTAL SITE AREA: (This area must equal the site area listed on page 1)	66340

SETBACKS e.

The minimum setbacks for buildings are shown on the District Plan and the District Plan shall apply. A building envelope may be used to graphically depict the minimum setbacks required.

North:	feet	Front:	fee
South:	feet	OR Rear:	fee
East:	feet	Side:	fee
West	foot		

The minimum spacing between buildings shall be 6.0 feet

Permitted encroachments into the minimum setbacks for buildings shall conform to Section $59 - \underline{120(b)(4)}$ of the R-1 zone district.

Official Parkway Setback requirements for this P.U.D. are: \underline{NA} feet for buildings and \underline{NA} feet for signs.

f. MAXIMUM HEIGHTS OF STRUCTURES

The maximum height of structures shall be 2 stories, which shall not exceed a total of 25 feet. NOTE: The height of a building shall be determined by the vertical distance from the highest point of a pitched roof or the top of parapet around a flat roof to the average elevation of the corners of the proposed building at the finished grade.

Rooftop features (such as solar collectors, antennas, chimneys, flues, vents and air conditioning equipment) may exceed the maximum height of structures by $\underline{6.0}$ feet. However, if an elevator is required, an elevator shaft may exceed the maximum height of structures by $\underline{10.0}$ feet.

Bulk plane restrictions shall shall not be required. If required, bulk plane restrictions shall conform to Section 59 NA of the NA zone district. NOTE: Solar collectors and mechanical equipment are not exempted from bulk plane regulations!!

g. OFF-STREET PARKING

This project shall contain off-street parking spaces at the ratios shown in the following chart. If completed to the maximum floor area, the project shall contain a minimum of **24** off-street parking spaces, of which 2 parking spaces will be provided for and used by vans used by the child care center. (See location on District Plan). Parking for residential uses should be expressed in number of spaces per dwelling unit. NOTE: Any floor area utilized by a permitted use listed under 2.a. in a story where the ceiling is less than four (4) feet above grade shall be calculated into the off-street parking requirement.

*In regards to those vehicular parking spaces shown on the District Plan Map which adjoin either W. Florida Ave. or the residence to the west of the subject property, a 42" to 48" solid decorative wall or fence, or evergreen hedge shall be placed between the head-in parking spaces and the adjoining street or residence so as to mitigate effects of headlights.

Use A	<u>2</u> spaces/du Parking Ratio	
CHILD CARE CENTER & OFFICES Use B	1 space/615 gfa Parking Ratio	ì
Use C	<u>NA</u> square fe Parking Ratio	et

h. OFF-STREET LOADING

This project contains $\underline{0}$ off-street loading space(s). Will this (these) space(s) conform with dimensions required in Section 59-599? Yes $\underline{}$ No $\underline{}$ If not, off-street loading space dimension requirements shall be: \underline{NA} .

Ą¢

i. SURFA

j.

k.

l.

ACE DRAINAGE
The rules and regulations of the Wastewater Management Division will require certain design and construction considerations to control surface water runoff. Does the site contain a flood hazard area as identified by the Federal Emergency Management Agency? Yes No Does the site contain wetland areas? Yes No For assistance in answering these questions, contact the Wastewater Management Division at 303-446-3400.
INTERIOR STREETS, DRIVES, PARKING AREAS AND PEDESTRIAN WALKWAYS
Interior streets, drives, parking areas and pedestrian walkways within the P.U.D. district, if any, are shown on the District Plan. *YES EASEMENTS
Existing and/or proposed utility and/or access easements are shown on the District Plan or are located as follows: NONE.
LANDSCAPING AND BUFFERING
Areas to be landscaped must be shown on the District Plan. However, a more detailed landscaping plan may be required by the Planning Office as a part of this application. All foliage shall be maintained in a healthy, growing and safe condition. NOTE: A detailed landscaped plan is required as a part of the site plan review phase after the rezoning is approved.
NUMBER OF EXISTING TREES: 19.
MINIMUM NUMBER OF TREES TO BE PLANTED:
On private property: 2.
On public right of way or in tree lawns: $\underline{0}$.
If street trees are proposed or required in the public right-of-way, such trees shall be installed in accordance with the requirements of the City Forester (303-964-2480). If street tree plantings are required within the right-of-way of a state highway, contact the Colorado Department of Transportation for approval (303-757-9930).
MINIMUM SIZE OF TREES AT TIME OF PLANTING:

Evergreens/Coniferous (height):.

<u>0</u>.

Deciduous (caliper):

<u>0</u>.

n. DEDICATIONS AND IMPROVEMENTS

The owner understands that City ordinances and agency rules and regulations may require the dedication of additional street right-of-way and the construction of certain public improvements. VACATIONS AND/OR DEDICATIONS MUST BE APPROVED PRIOR TO OR AT THE PUBLIC HEARING ON THIS PROPOSAL. If this proposal involves the vacation of certain public rights-of-way for incorporation into the project area, contact the Public Works Department at 720-865-3124.

o. EXTERNAL EFFECTS

Vibration, heat, glare, radiation and fumes shall be regulated by Section 59-92of the R-1 zone district.

Reflective glass shall not be used.

Every use, unless expressly exempted, shall be operated within a completely enclosed structure. \square Yes \boxtimes No

*Outdoor play areas shall not be enclosed by buildings.

p. NATURAL TERRAIN

The existing grade of the site will not be altered.

*

q. UTILITIES

Describe where the utilities (public and private) serving the property are located <u>All utilities are</u> served from W. Florida Ave..

For information contact the following:

 Denver Water Board
 303-628-6100

 Qwest
 303-451-2706

 Excel Energy
 303-571-7502

 Wastewater Management
 303-446-3590

*

r. SIGNS

The project is regulated by the following:

Section 59-537, Signs permitted in all districts

Section 59-538, Sign area measurement

Section 59- $\underline{548}$, Sign regulations for the $\underline{R-1}$ zone district (except as modified below).

If no specific regulations are referenced above, please indicate the following:

MAXIMUM NUMBER OF SIGNS:

<u>3</u>.

MAXIMUM SIGN AREA:	<u>32 SF/Sign</u> .
TOTAL MAXIMUM SIGN AREA:	<u>96 SF</u> .
NUMBER OF GROUND SIGNS ALLOWED:	1.
NUMBER OF JOINT ID SIGNS ALLOWED:	$\underline{0}$.
MAXIMUM SIGN AREA PER JOINT ID SIGN:	$\underline{0}$.
TOTAL MAXIMUM JOINT ID SIGN AREA:	$\underline{0}$.
TEMPORARY SIGNS ALLOWED:	0.
NUMBER OF CANOPIES AND AWNINGS:	1.
CANOPIES AND AWNINGS WILL BE BACKLIT?	☐ Yes ☐ No

<u>NOTE</u>: All ground, monument, and joint ID sign locations and setbacks must be shown on the District Plan.

s. OUTDOOR STORAGE OF PRODUCTS, MATERIALS OR SOLID WASTE

Outdoor storage of products and/or materials
is is not permitted. If permitted, what products and/or materials are allowed? NA

Fences for outdoor storage areas shall be provided. Said fences are solid and shall be a minimum of <u>NA</u> feet and a maximum of <u>NA</u> feet in height.

Outdoor storage of solid waste is permitted. If permitted, fences for such outdoor storage areas shall be provided. Said fences shall be solid and shall be a minimum of <u>6.0</u> feet and a maximum of <u>6.0</u> feet in height.

NOTE: All outdoor storage areas must be shown on the District Plan.

*The only outdoor storage will be the trash bin within the solid fence enclosure.

t. TRANSPORTATION

The current traffic volumes on streets in or adjacent to the project must be shown on the Existing Conditions Map. These volumes are available for major streets from the Transportation Engineering Division (720-865-3150), the Community Planning & Development Agency Office (720-865-2915) or may be estimated by the applicant based on a professional traffic study. Streets for which no estimate is available should be so noted on the Existing Conditions Map.

The projected traffic volumes (current traffic volumes on streets in or adjacent to the project + site generated traffic) must be shown on the District Plan. Site generated traffic should be estimated based on the proposed project type, size, and other relevant factors. Ratios for estimating traffic are available in the Institute of Transportation Engineers reference books at the library.

For projects with total daily site generated traffic of more than 200 vehicle trips, or for projects in areas with special problems, a more detailed analysis may be required, and the applicant should contact the Transportation Engineering Division for further guidance.

PUBLIC TRANSPORTATION

The nearest bus stop is located (where?): West Bound – 175 feet east of the property; East Bound – 100 feet east of the property.

u. SCHOOLS

Future school sites will not be dedicated as a part of this project.

v. HOME OCCUPATIONS

Home occupations **are** permitted. If so permitted, home occupations shall conform to Section 59-<u>89</u> of the <u>R-1</u> zone district.

w. USES BY TEMPORARY PERMIT

Uses by temporary permit are regulated by Section $59-\underline{89(b)}$ of the $\underline{R-1}$ zone district.

ACCÉSSORY USES

Accessory uses are regulated by Section 59-87(b) of the $\underline{R-1}$ zone district.

y. INTERIM USES

Prior to the development of this project, the property will be used on an interim basis for the following uses within the existing buildings: NA.

z. PHASING

Х.

Will the project be developed in phases?

Yes

No If yes, specify the phasing and the improvements to be constructed in each phase.

NA.

Anticipated starting date
Anticipated completion date

JAN 2009. DEC 2009.

<u>NOTE</u>: A separate site plan review is required for all P.U.D.'s prior to obtaining zoning or building permits for construction. Contact the Zoning Administration (720-865-3000) for more details. This process may be started after the Planning Board hearing has been completed.

3. WRITTEN STATEMENT

On an attached page a written statement is given generally describing:

a. The proposed P.U.D. and the market which it is intended to serve.

- b. The proposed P.U.D. and its relationship to the Denver Comprehensive Plan. Where the applicant's objectives are not in substantial conformance with the Denver Comprehensive Plan, the applicant should discuss the changing conditions that justify approval of the proposed P.U.D. District. For help on this contact the Community Planning & Development Agency Office (720-865-2915).
- e. How, the proposed P.U.D. District is to relate to the character of the surrounding neighborhood.

4. EXISTING CONDITIONS MAP

The Existing Conditions Map is attached following the written statement described above.

5. DISTRICT PLAN

The District Plan is attached following the Existing Conditions Map.

This application includes the following listed and attached drawings or renderings:

architectural concepts		
building elevations		
facade treatments		
exterior building materials		
and/or other important features (list):	Sm/re	

6. ACKNOWLEDGMENT

The applicant for this P.U.D. is the owner or owners of all the property contained within the proposed P.U.D. District or is the agent for the owner of owners of all the property contained within the proposed P.U.D. District. <u>NOTE</u>: Agents must supply proof of agency from the owner or owners of the property at the time of application.

The applicant understands that vested property rights shall be created ninety (90) days after the approval of this District Plan by the Denver City Council. These vested property rights shall remain vested for a period of three (3) years in accordance with Section 59-29.

FLORIDA, LLC. By Florina Silvas, President	
Ricardo Silvas	
Print or type Applicant's Name(s)	
Slama Silver	
The same of the sa	
Applicant's Signature(s)	

K:\zoning\shared\PUD\pudappl7.doc Rev.10/01

PUD SUMMARY SHEET

Application # Address/Location

07I-00133

3145,31251&3155 W. Florida Ave.

Total Land Area 66,340 SF

	Permitted Uses
Use A	DWELLING; SINGLE-UNIT
Use B	CHILD CARE CENTER & RELATED ADMINISTRATIVE OFFICES
Use C	

	Proposed Uses			
	Use A	Use B	Use C	Total
Maximum Gross Floor Area (sq. ft.)	962	14,762		14,762
Floor Area Ratio (nonresidential uses)		.22		.22
Maximum Number of Dwelling Units	1			1
Density (dwelling units per acre)	.66		7.70	.66
Land Coverage				***************************************
Buildings:	962	9718		10,680
Drives and Parking:		13,342		13,342
Other		5168		5168
Parking				
Number of Spaces	2	22		24
Ratios (spaces:gross floor area):	2/du	1/615		
Landscaping				
Area of Live Landscaping (sq. ft.):	2500	21,317		23,817
Area of Non-Live Landscaping (sq.ft.):	300	13,043		13,343

North	NA	Feet	Front	NA	feet
South	NA	Feet	Rear	NA	feet
East	NA	Feet	Side	NA	feet
West	NA	Feet			

		Parl	way Setbacks		
Buildings	NA	Feet	Signs	NA NA	feet
Required S	Separation I	Between Buildi	ings:	6.0	feet
				1.4	
Maximum	Building H	eight			
Stories	2		Feet	25	

NOTE: FOR COMPLETE PUD REQUIREMENTS, REFER TO APPLICATION # 07I-00133



Community Planning and Development

Planning Services
Plan Implementation

201 W Colfax Ave, Dept 205 Denver, CO 80202 p: 720-865-2915 f: 720-865-3056 www.denvergov.org/planning

APPLICANT & OWNER INFORMATION SHEET

[1] Section 59-648(c) of the Denver Zoning Code requires an applicant for rezoning to provide the applicant's name, address, and respective ownership interest, if any, in the application. In addition, unless subject to paragraph [2] below, the applicant must provide, in the space provided on this form, a list of all the owners of the property and the holders of deeds of trust, identifying which owners and holders of deeds of trust are represented by the applicant.

[2] If the application is for the designation of an area as a B-2, B-3, R-X or PUD zone district, the applicant must submit the concurrence of the owners and holders of deeds of trust of the entire land area, and any structures thereon, to be included in the proposed district. In such cases, this form must be completed for each individual owner, together with sufficient evidence of ownership for each owner and holder of a deed of trust. Documentation of ownership interest includes, but is not limited to: copies of deeds, powers of attorney, and or corporate and partnership registrations with the Secretary of State may be required to verify ownership.

Application Number	Applicant's Name			
07I-00133	FLORINA SLIVAS, P	RESIDEN	T - FLORIDA LLO	2
Property Address				
3145, 3151 & 3155 W. FLORIDA AVE	., DENVER, CO 80219			
Applicant's Address				
3243 S. KING WAY, DENVER, CO 80	236			
Indicate as accurately as possible the entity listed as "applicant" above.	form of interest in the	property,	and the amoun	t held by the individual o
Fee Title Owner (has deed of o	wnership)	▼ a	II	
		r a	portion	%
Contract Holder		Γa	<u>.</u> [[formania e e e e e e e e e e e e e e e e e e e
		Г a	portion	%
Holder of a security interest		☐ a	 	
		r la	portion	%
51.1				

APPLICANT & OWNER INFORMATION SHEET

Page Two

List the names and addresses of all owners and holders of deeds of trusts for the property, if any, and indicate which owners or holders of deeds of trust are represented by the applicant in the space below (please add additional pages, as needed).

(please add additional pages, as needed).		
EDYTHE O. BLANKENSHIP RESIDUARY TRUST 4501 E. WARREN AVE. DENVER, CO 80222		
THE ABOVE HOLD OF DEED OF TRUST IS REPRESENTED BY TO ONLY TO 3151 & 3155 W. FLORIDA AVE.	ГНЕ	BELOW SIGNED APPLICANT RELATING
	Contract (Contract of Contract	
This is to certify that the above information is true and correct the date of this application.	t t	o the best of the applicant's knowledge as o
Signature of Applicant		Date Signed
Hours Selver		2/1/08



Community Planning and Development

Planning Services
Plan Implementation

201 W Colfax Ave, Dept 205
Denver, CO 80202
p: 720-865-2915
f: 720-865-3056
www.denvergov.org/planning

APPLICANT & OWNER INFORMATION SHEET

[1] Section 59-648(c) of the Denver Zoning Code requires an applicant for rezoning to provide the applicant's name, address, and respective ownership interest, if any, in the application. In addition, unless subject to paragraph [2] below, the applicant must provide, in the space provided on this form, a list of all the owners of the property and the holders of deeds of trust, identifying which owners and holders of deeds of trust are represented by the applicant.

[2] If the application is for the designation of an area as a B-2, B-3, R-X or PUD zone district, the applicant must submit the concurrence of the owners and holders of deeds of trust of the entire land area, and any structures thereon, to be included in the proposed district. In such cases, this form must be completed for each individual owner, together with sufficient evidence of ownership for each owner and holder of a deed of trust. Documentation of ownership interest includes, but is not limited to: copies of deeds, powers of attorney, and or corporate and partnership registrations with the Secretary of State may be required to verify ownership.

Application Number	Applicant's Nan	me	
07I-00133	RICARDO G. SI	ILVAS	
Property Address			
3145, 3151 & 3155 W. FLORIDA A	AVE., DENVER, CO 802	219	
Applicant's Address			
3243 S. KING WAY, DENVER, CO	80236		A DESCRIPTION OF THE PROPERTY
ndicate as accurately as possible intity listed as "applicant" above.	the form of interest in	the property, and the amount	held by the individual or
Fee Title Owner (has deed o	of ownership)	ī ≍ all	
		a portion	%
Contract Holder		T all	
		a portion	%
Holder of a security interest	t	┌ all	1 2 5
,		a portion	%
311			
for City Services Denver gets it done! icant & Owner Information Sheet	Rev 10/07		Page 1 of 2

APPLICANT & OWNER INFORMATION SHEET

Page Two

List the names and addresses of all owners and holders of deeds of trusts for the property, if any, and indicate which owners or holders of deeds of trust are represented by the applicant in the space below (please add additional pages, as needed).

COUNTRYWIDE MORTGAGE LOAN #079112332 SVB-314 P.O. BOX 5170 SIMI VALLEY, CA. 93062-5170		
THE ABOVE HOLD OF DEED OF TRUST IS REPRESENTED BY TO 00 ONLY TO 3145 W. FLORIDA AVE.	HI	E BELOW SIGNED APPLICANT RELATING
This is to certify that the above information is true and correct	ιt	to the best of the applicant's knowledge as a

the date of this application.

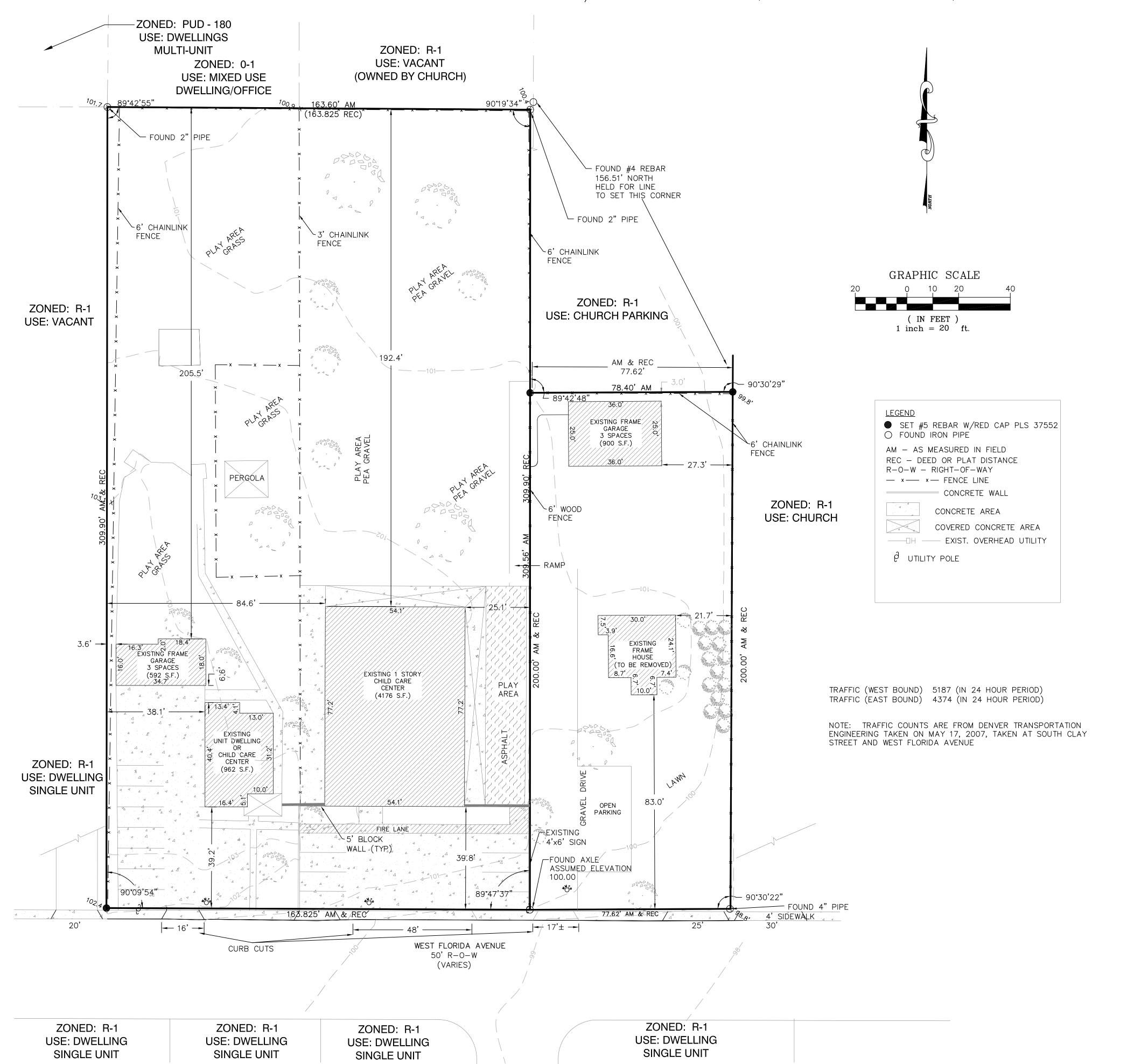
Signature of Applicant

Date Signed

2-7-08

EXISTING CONDITIONS MAP

PARCEL LOCATED IN THE NW 1/4 OF SECTION 20, TOWNSHIP 4 SOUTH, RANGE 68 WEST OF THE 6TH P.M.



LEGAL DESCRIPTION

PARCEL A:

THE SOUTH 1/2 OF THE EAST 1/2 OF LOT 43, GARFIELD HEIGHTS NEW FILING, CITY AND COUNTY OF DENVER, STATE OF COLORADO.

PARCEL B: PART OF THE SOUTH 1/2 OF PLOT 42, GARFIELD HEIGHTS NEW FILING, DESCRIBED AS FOLLOWS: BEGINNING AT THE SW CORNER OF PLOT 42, THENCE NORTH 200 FEET; THENCE EAST 77.62 FEET; THENCE SOUTH 200 FEET; THENCE WEST 77.62 FEET TO THE POINT OF BEGINNING, CITY AND COUNTY OF DENVER, STATE OF COLORADO.

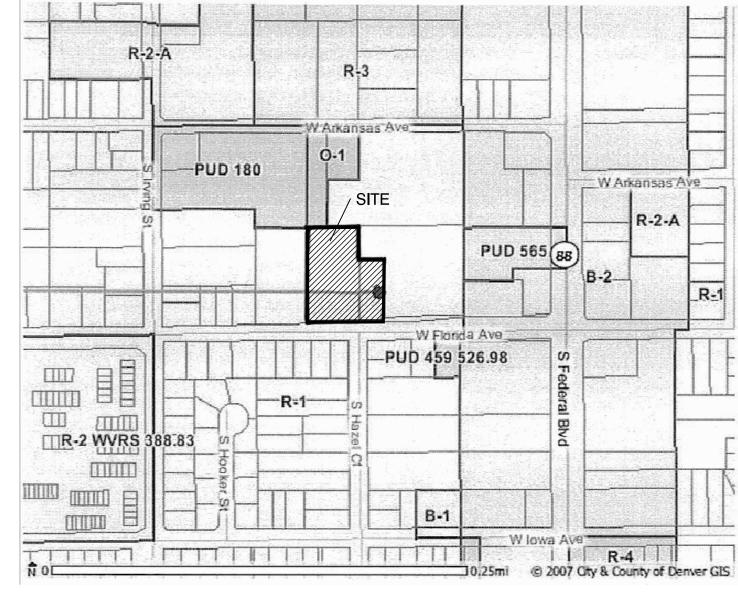
I HEREBY CERTIFY THAT ON APRIL 25, 2007, A SURVEY WAS MADE OF THE ABOVE DESCRIBED PROPERTY UNDER MY DIRECT SUPERVISION AND THE CORNERS WERE SET AS SHOWN, HOLDING FOUND POINTS AND PLAT DISTANCES WHEREVER POSSIBLE. I FURTHER CERTIFY THAT THE IMPROVEMENTS ON THE ABOVE PARCEL ON THIS DATE, APRIL 25, 2007, EXCEPT UTILITY CONNECTIONS, ARE ENTIRELY WITHIN THE BOUNDARIES OF THE PARCEL, EXCEPT AS SHOWN, THAT THERE ARE NO ENCROACHMENTS UPON THE DESCRIBED PREMISES EXCEPT AS INDICATED, AND THAT THERE IS NO EVIDENCE OR SIGN OF ANY EASEMENT CROSSING OR BURDENING ANY PART OF SAID PARCEL, EXCEPT AS NOTED.

CURTIS E CARROLL, PLS COLORADO #37552

ACCORDING TO COLORADO LAW, YOU MUST COMMENCE ANY LEGAL ACTION BASED UPON ANY DEFECT IN THIS SURVEY WITHIN THREE YEARS AFTER YOU FIRST DISCOVER SUCH DEFECT. IN NO EVENT MAY ANY ACTION BASED UPON ANY DEFECT IN THIS SURVEY BE COMMENCED MORE THAN TEN YEARS FROM THE DATE OF THE CERTIFICATION SHOWN HEREON.

2. MONUMENT DEFACING STATEMENT:
ANY PERSON WHO KNOWINGLY REMOVES, ALTERS
OR DEFACES ANY PUBLIC LAND SURVEY
MONUMENT OR LAND BOUNDARY MONUMENT OR
ACCESSORY, COMMITS A CLASS TWO (2)
MISDEMEANOR PURSUANT TO STATE STATUTE
18-4-508, C.R.S.

3. THIS SURVEY DOES NOT CONSTITUTE A TITLE SEARCH BY BEAR CREEK LAND SURVEYING (SURVEYOR) TO DETERMINE OWNERSHIP OR EASEMENTS OF RECORD. FOR ALL INFORMATION REGARDING EASEMENTS, RIGHT-OF-WAY OR TITLE OF RECORD, THE SURVEYOR RELIED UPON RECORDED PLAT AND INFORMATION SUPPLIED BY CLIENT



ZONING MAP

ZAPA Zoning And Planning Associates

Consulting Services in Zoning, Entitlement, Land Use & Real Estate Matters Rezoning, Subdivision, Special Exceptions, Variances, Site Plans, PUDs, etc.

GLEN GIDLEY, AICP

303-763-5221 (Office) 303-204-7342 (Cell) 866-903-8218 (Fax) EMAIL: glengidley@comcast.net Denver, Colorado

PROJECT NAME PLANNED UNIT DEVELOPMENT DENVER CHILDCARE CENTER, INC. 3151 WEST FLORIDA AVENUE

DRAWING TITLE

EXISTING CONDITIONS

DRAWN BY

SleddCAD

Lakewood, CO

B0227

B027

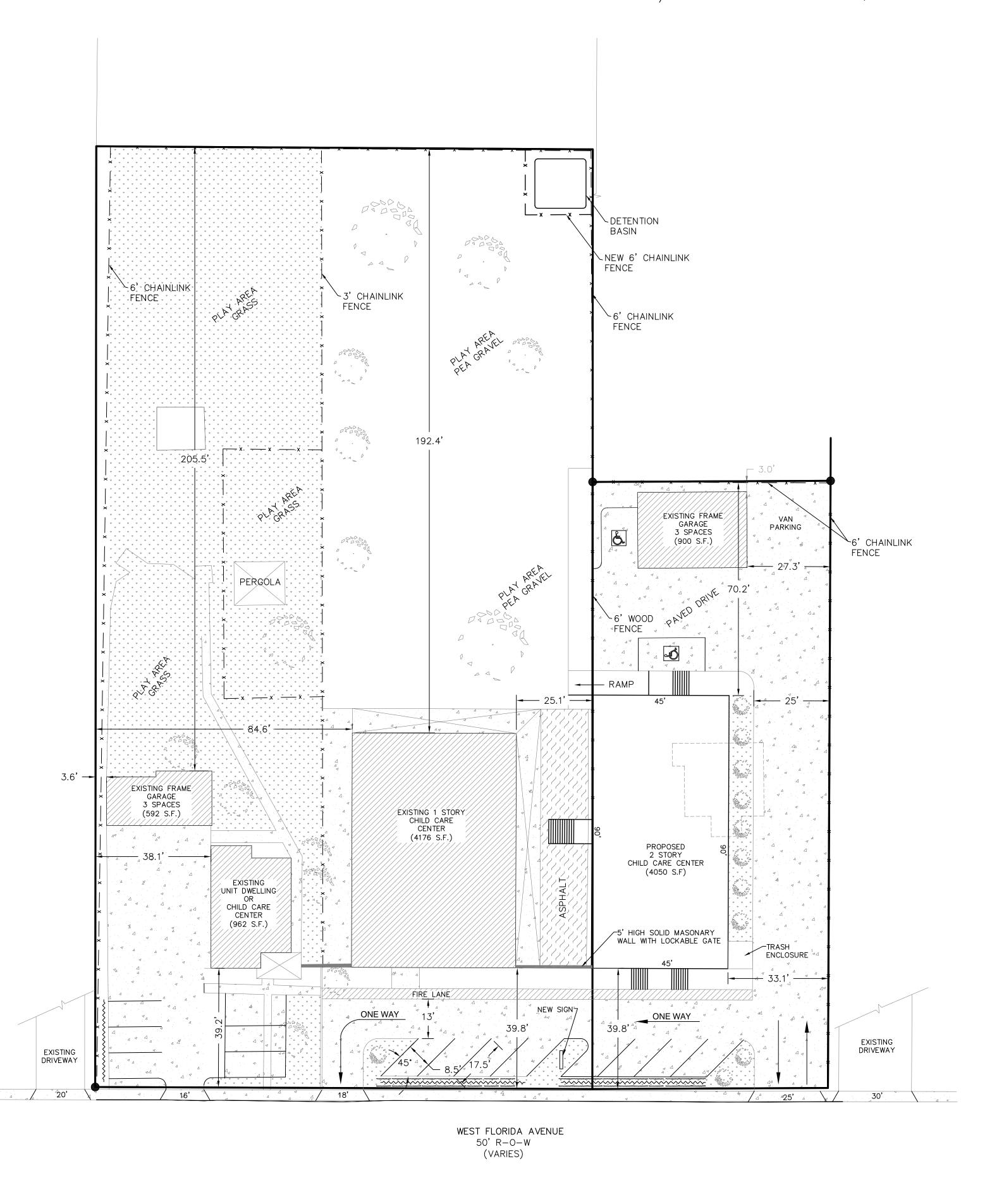
B027

DATE
February 11, 2008

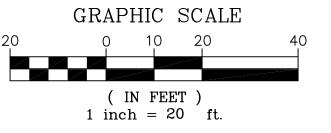
D:\PROJECTS\ZAPA\3151 FLORIDA AVENUE\3151 W FLORIDA.DWG

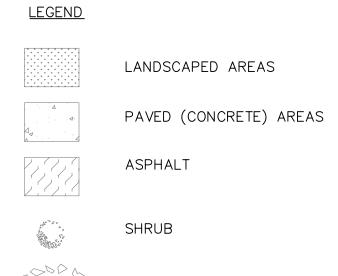
DISTRICT PLAN MAP

PARCEL LOCATED IN THE NW 1/4 OF SECTION 20, TOWNSHIP 4 SOUTH, RANGE 68 WEST OF THE 6TH P.M.











NOTES:

1. AREAS MARKED ****** SHALL HAVE A SOLID WALL, FENCE OR EVERGREEN HEDGEROW OF 42"-48" TALL TO SCREEN HEADLIGHTS.

2. PROPOSED TWO STORY CHILD CARE CENTER BUILDING IS SUJECT TO THE PROVISIONS OF ITEM 3.C OF THE PUD NARRATIVE.

3. THE DIMENSIONS AND DESIGN OF ALL CURB CUTS SHALL BE SUBJECT TO THE REVIEW AND APPROVAL BY PUBLIC WORKS -DES (TRANPORTATION)

LEGAL DESCRIPTION

PARCEL A:
THE SOUTH 1/2 OF THE EAST 1/2 OF LOT 43, GARFIELD HEIGHTS NEW
FILING, CITY AND COUNTY OF DENVER, STATE OF COLORADO.

PARCEL B: PART OF THE SOUTH 1/2 OF PLOT 42, GARFIELD HEIGHTS NEW FILING, DESCRIBED AS FOLLOWS: BEGINNING AT THE SW CORNER OF PLOT 42, THENCE NORTH 200 FEET; THENCE EAST 77.62 FEET; THENCE SOUTH 200 FEET; THENCE WEST 77.62 FEET TO THE POINT OF BEGINNING, CITY AND COUNTY OF DENVER, STATE OF COLORADO.

I HEREBY CERTIFY THAT ON APRIL 25, 2007, A SURVEY WAS MADE OF THE ABOVE DESCRIBED PROPERTY UNDER MY DIRECT SUPERVISION AND THE CORNERS WERE SET AS SHOWN, HOLDING FOUND POINTS AND PLAT DISTANCES WHEREVER POSSIBLE. I FURTHER CERTIFY THAT THE IMPROVEMENTS ON THE ABOVE PARCEL ON THIS DATE, APRIL 25, 2007, EXCEPT UTILITY CONNECTIONS, ARE ENTIRELY WITHIN THE BOUNDARIES OF THE PARCEL, EXCEPT AS SHOWN, THAT THERE ARE NO ENCROACHMENTS UPON THE DESCRIBED PREMISES EXCEPT AS INDICATED, AND THAT THERE IS NO EVIDENCE OR SIGN OF ANY EASEMENT CROSSING OR BURDENING ANY PART OF SAID PARCEL, EXCEPT AS NOTED.

CURTIS E CARROLL, PLS COLORADO #37552

1. NOTICE:
ACCORDING TO COLORADO LAW, YOU MUST
COMMENCE ANY LEGAL ACTION BASED UPON ANY
DEFECT IN THIS SURVEY WITHIN THREE YEARS
AFTER YOU FIRST DISCOVER SUCH DEFECT. IN NO
EVENT MAY ANY ACTION BASED UPON ANY
DEFECT IN THIS SURVEY BE COMMENCED MORE
THAN TEN YEARS FROM THE DATE OF THE
CERTIFICATION SHOWN HEREON.

2. MONUMENT DEFACING STATEMENT:
ANY PERSON WHO KNOWINGLY REMOVES, ALTERS
OR DEFACES ANY PUBLIC LAND SURVEY
MONUMENT OR LAND BOUNDARY MONUMENT OR
ACCESSORY, COMMITS A CLASS TWO (2)
MISDEMEANOR PURSUANT TO STATE STATUTE
18-4-508, C.R.S.

3. THIS SURVEY DOES NOT CONSTITUTE A TITLE SEARCH BY BEAR CREEK LAND SURVEYING (SURVEYOR) TO DETERMINE OWNERSHIP OR EASEMENTS OF RECORD. FOR ALL INFORMATION REGARDING EASEMENTS, RIGHT—OF—WAY OR TITLE OF RECORD, THE SURVEYOR RELIED UPON RECORDED PLAT AND INFORMATION SUPPLIED BY CLIENT

TOTAL LAND AREA 66,340 SQ. FT. (1.52 ACRES)

TOTAL BUILDING AREA 10,680 SQ. FT.

MAXIMUM GROSS FLOOR AREA 14,762 SQ. FT.

MINIMUM NO OF PARKING SPACES 24

ZAPA

Zoning And Planning Associates

Consulting Services in Zoning, Entitlement,
Land Use & Real Estate Matters

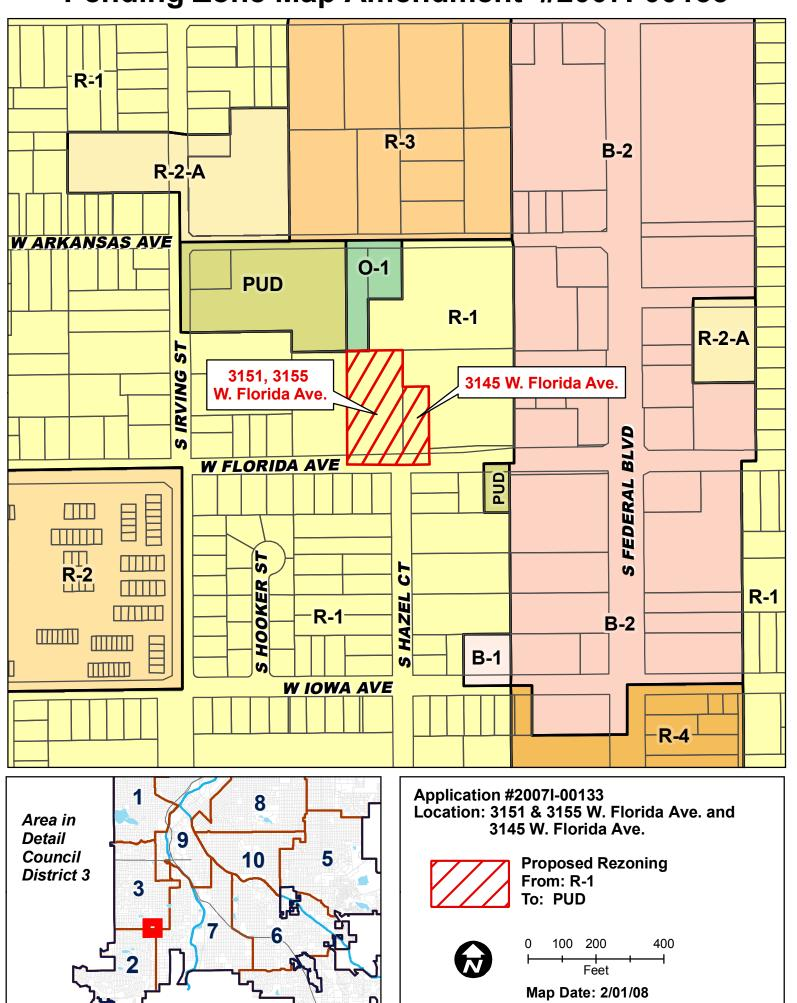
Rezoning, Subdivision, Special Exceptions,
Variances, Site Plans, PUDs, etc.

GLEN GIDLEY, AICP

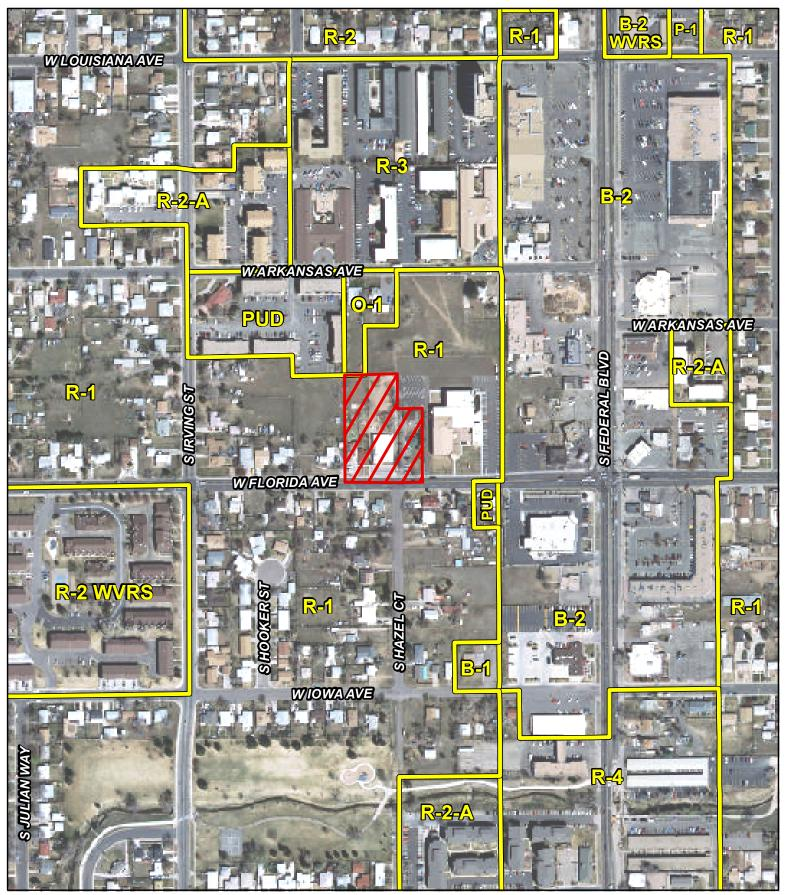
303-763-5221 (Office) 303-204-7342 (Cell) 866-903-8218 (Fax) EMAIL: glengidley@comcast.net Denver, Colorado PLANNED UNIT DEVELOPMENT
DENVER CHILDCARE CENTER, INC.
3151 WEST FLORIDA AVENUE

PROPOSED DEVELOPMENT

Pending Zone Map Amendment #2007I-00133



Pending Zone Map Amendment - Aerial & Zoning Overlay Application #2007I-00133



Aerial Photo: April 2006 Community Planning and Development

