3237, 3145, 3151 & 3155 W. Florida Ave.

20221-00056

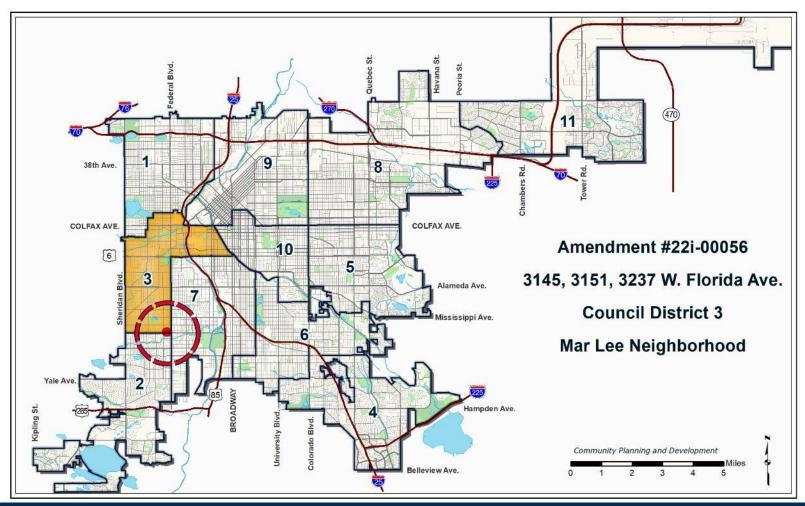
Request: S-SU-D & PUD 611 to S-MU-3

LUTI: November 29, 2022

Presenter: Andrew Webb



Council District 3 (Jamie Torres)





Request: S-MU-3



Location

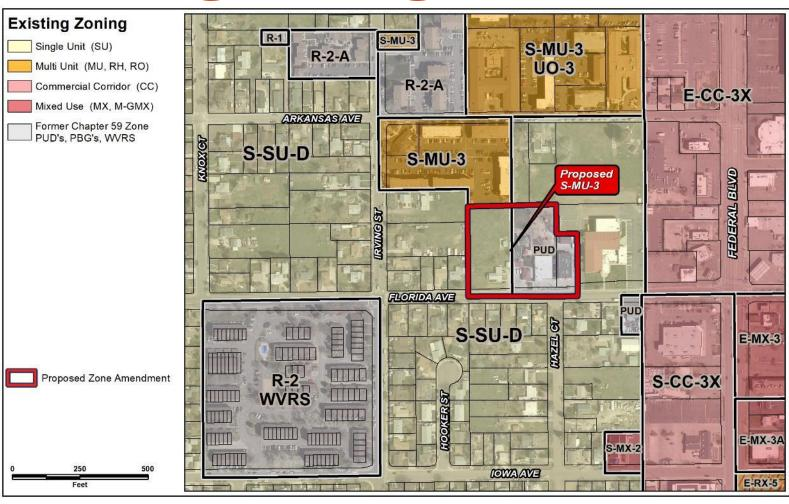
- Approx. 116,685 square feet or 2.67 acres
- Single-unit residential and Ch.59

Proposal

- Rezoning from S-SU-D and PUD611 to S-MU-3
 - Allows Suburban House,
 duplex, row house and
 apartment building forms
 Max. building height 40 feet
 or 3 stories



Existing Zoning



Current Zoning: S-SU-D and PUD 611

Surrounding Zoning:

- S-SU-D
- S-MU-3
- E-CC-3x
- R-2 w/waivers



Existing Land Use



Land Use: Single-Unit Residential and Public/Quasi public

Surrounding Land Uses:

- Single-Unit Residential
- Multi Unit Residential
- Commercial/Retail



Existing Building Form/Scale





Process

- Informational Notice: 08/30/2022
- Planning Board Notice: 10/18/2022
- Planning Board Public Hearing: 11/02/2022
- LUTI Committee: 11/29/2022
- City Council Public Hearing: 01/17/2023 (tentative)
- Public Comment
 - None

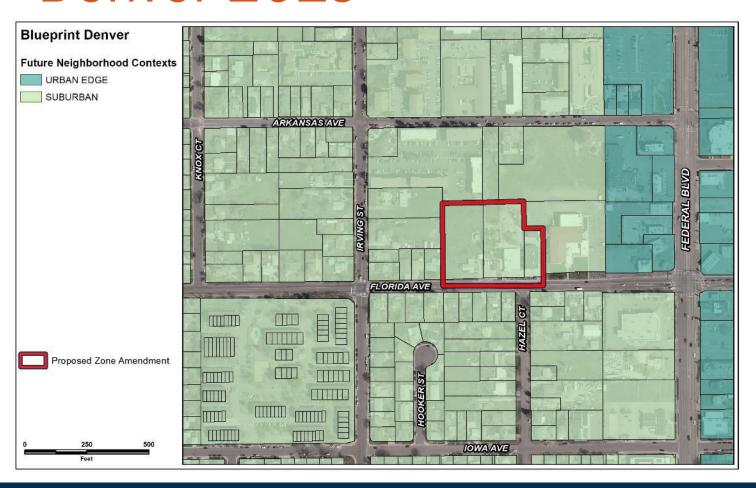


- 1. Consistency with Adopted Plans
- 2. Uniformity of District Regulations
- 3. Further Public Health, Safety and Welfare
- 4. Justifying Circumstances
- 5. Consistency with Neighborhood Context, Zone District Purpose and Intent



- 1. Consistency with Adopted Plans
 - Comprehensive Plan 2040
 - Blueprint Denver: A Land Use and Transportation Plan (2019)
- 2. Uniformity of District Regulations
- 3. Further Public Health, Safety and Welfare
- 4. Justifying Circumstances
- 5. Consistency with Neighborhood Context, Zone District Purpose and Intent

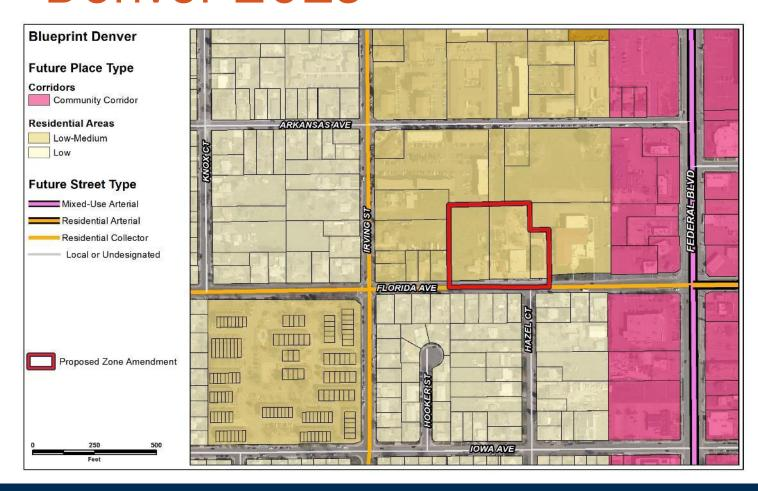




Suburban (S-) Neighborhood Context

- Range of uses from singleunit to commercial corridors and centers
- Block patterns are generally irregular with curvilinear streets
- More urban in nature than other suburban places





Low Medium

- Mix of low to mid scale multi unit residential options
- Buildings are generally 3 stories or less in height

Future Street Type

Florida Ave: Residential Collector





- Growth Areas Strategy:
 All other areas of the city
 - 10% jobs by 2040
 - 20% housing by 2040



Custom Zoning

- Limit the use of site-specific, customized zoning tools—such as Planned Unit Developments (PUDs) and waivers/conditions—to unique and extraordinary circumstances
- Custom zoning tools are most effective when a standard zone district does not exist to implement the adopted plans for an area



- 1. Consistency with Adopted Plans
- 2. Uniformity of District Regulations
- Proposed rezoning will result in uniform application of zone district building form, use and design regulations
- 3. Further Public Health, Safety and Welfare
- Implements adopted plans
- Provides an additional housing unit that is compatibly integrated into the surrounding neighborhood
- 4. Justifying Circumstances
- 5. Consistency with Neighborhood Context, Zone District Purpose and Intent



Denver Zoning Code Review Criteria

- 1. Consistency with Adopted Plans
- 2. Uniformity of District Regulations
- 3. Further Public Health, Safety and Welfare

4. Justifying Circumstances

- 5. Since the date of the approval of the existing Zone District, there has been a change to such a degree that the proposed rezoning is in the public interest. Such change may include:
 - a) Changed or changing conditions in a particular area, or in the city generally; or,
 - b) A City adopted plan; or,
 - c) That the City adopted the Denver Zoning Code and the property retained Former Chapter 59 zoning.
- 5. Consistency with Neighborhood Context, Zone District Purpose and Intent



- 1. Consistency with Adopted Plans
 - Comprehensive Plan 2000
 - Blueprint Denver: A Land Use and Transportation Plan (2002)
 - Small Area Plans
 - Others, as applicable: e.g., General Development Plan
- 2. Uniformity of District Regulations
- 3. Further Public Health, Safety and Welfare
- 4. Justifying Circumstances
- 5. Consistency with Neighborhood Context, Zone District Purpose and Intent Suburban Neighborhood Context primarily consists of single-unit and multi-unit uses, commercial strips and centers, and office parks
 - Residential districts are intended to
 - Promote and protect residential neighborhoods within the character of the Urban Neighborhood context
 - The building form standards, design standards, and uses work together to promote desirable residential areas
 - S-MU-3 is a multi unit district and allows suburban house, duplex, row house and apartment building forms up to 3 stories in height.



CPD Recommendation

- CPD recommends approval, based on finding all review criteria have been met
- 1. Consistency with Adopted Plans
- 2. Uniformity of District Regulations
- 3. Further Public Health, Safety and Welfare
- 4. Justifying Circumstances
- 5. Consistency with Neighborhood Context, Zone District Purpose and Intent

