2107 - 2119 West 29th Avenue

2020i-00178

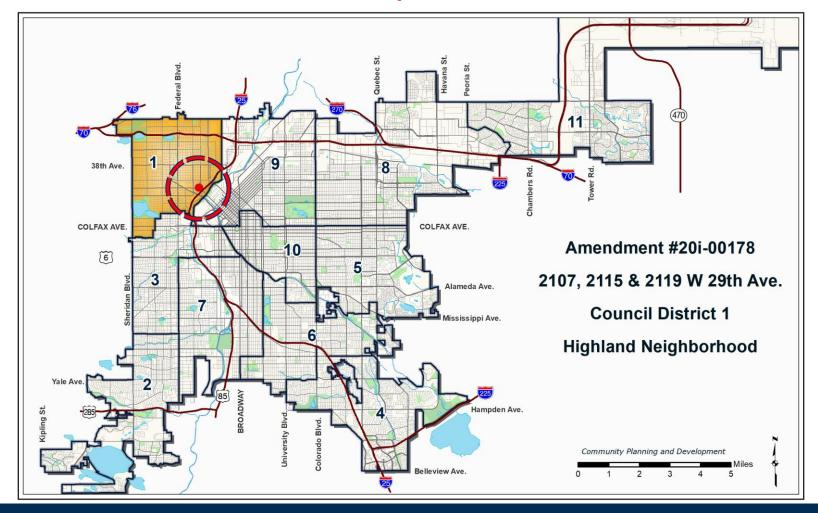
Request: U-MS-3 & G-MU-3, UO-3 to U-MS-3, DO-8

LUTI Committee: January 3, 2023

Presenter: Brandon Shaver



Council District 1 (Amanda Sandoval)





Request: U-MS-3, DO-8



Location

Approx. 14,000 square feet or 0.32 acres

Proposal

- Rezoning from U-MS-3 & G-MU-3, UO-3 to U-MS-3, DO-8
 - Allows Town House, Drive
 Thru Services, Drive Thru
 Restaurant and Shopfront
 building forms with a
 maximum building height of
 45 feet or 3 stories



Request: U-MS-3, DO-8

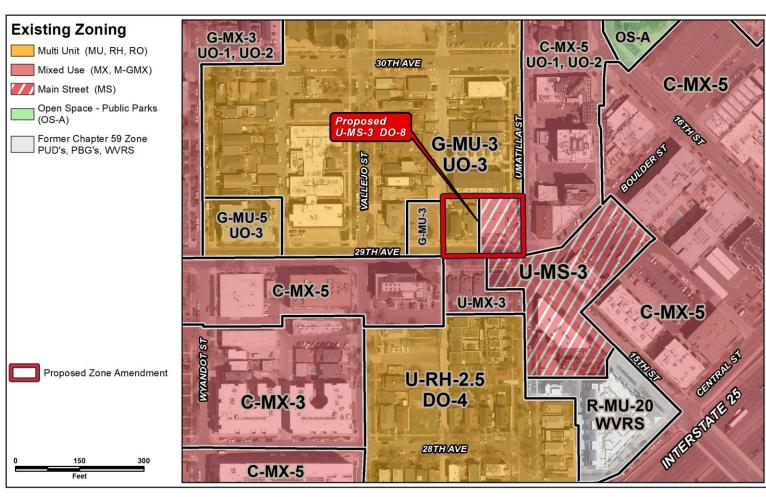


DO-8 (Active Centers and Corridors Design Overlay)

The Active Centers and Corridors **D**esign **O**verlay District (DO-**8**) will be applied and is intended to encourage neighborhood mixed-use areas that support nonresidential active uses at the Street Level, promote active pedestrian-oriented building frontages, and provide sufficient space for transitions between the public realm and private residential Dwellings.



Existing Zoning



Current Zoning: G-MU-3, UO-3 and U-MS-3

Surrounding Zoning:

- G-MU-3
- G-MU-3, UO-3
- C-MX-5, UO-1, UO-2
- U-MS-3
- U-MX-3



51st & Zuni View Plane

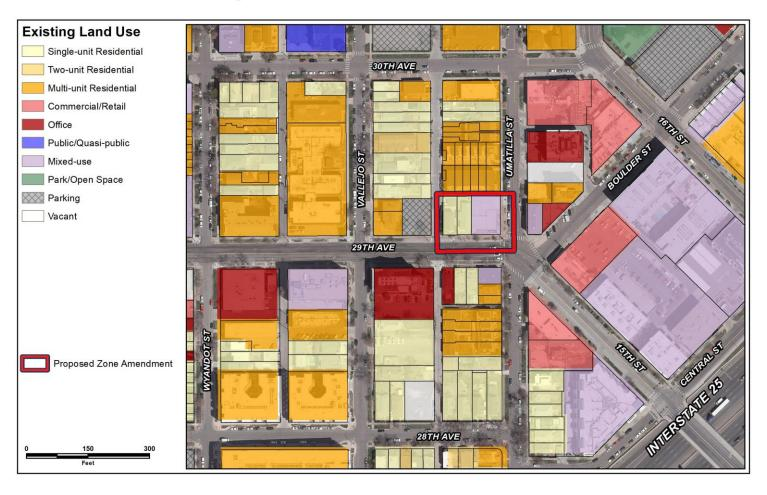
Preserves the view of the Central Business District to the southeast

- Maximum building height restriction of 88 to 94 feet at the subject property
- Proposed U-MS-3, DO-8 has a maximum height of 45 feet and would not exceed the view plane





Existing Land Use



Land Use: Single-Unit Residential and Mixed-Use

Surrounding Land Uses:

- Single-Unit Residential
- Multi Unit Residential
- Mixed-Use
- Parking
- Office
- Commercial/Retail



Existing Building Form/Scale





Process

- Informational Notice: 6/10/2021
- Revised application: 7/29/2022
- Planning Board Notice: 11/01/2022
- Planning Board Public Hearing: 11/16/2022
- LUTI Committee: 01/03/2023
- City Council Public Hearing: 02/13/2023 (tentative)
- Public Comment
 - Letter of support from HUNI
 - Four letters of opposition from surrounding neighbors



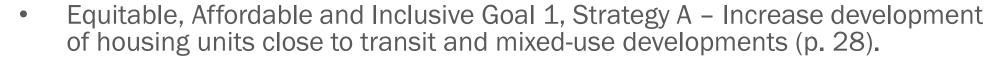
Denver Zoning Code Review Criteria

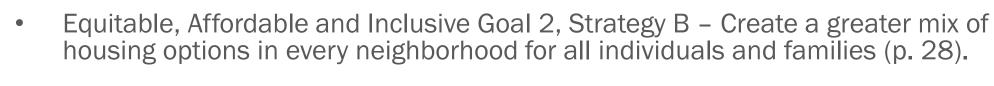
- 1. Consistency with Adopted Plans
 - Comprehensive Plan 2040
 - Blueprint Denver: A Land Use and Transportation Plan (2019)
 - Highland Neighborhood Plan (1986)
- 2. Uniformity of District Regulations
- 3. Further Public Health, Safety and Welfare
- 4. Justifying Circumstances
- 5. Consistency with Neighborhood Context, Zone District Purpose and Intent



Consistency with Adopted Plans: Comprehensive Plan









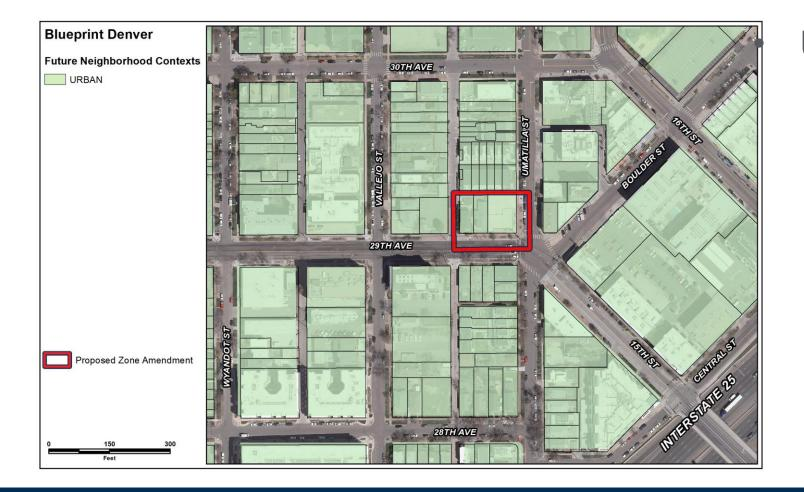
• Strong and Authentic Neighborhoods Goal 1, Strategy B – Ensure neighborhoods offer a mix of housing types and services for a diverse population (p. 34).



• Environmentally Resilient Goal 8, Strategy A – Promote infill development where infrastructure and services are already in place (p. 54).



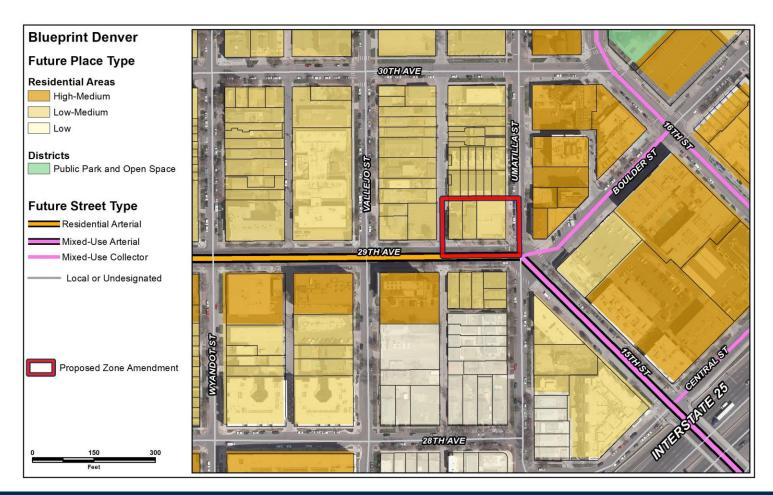




Urban (U-)

- Contains elements of the suburban and urban contexts.
- Small multi-unit residential and commercial areas are typically embedded in 1-unit and 2-unit residential areas.
- Block patterns are generally regular with a mix of alley access. Buildings are lower scale and generally set back farther from the street.





Low-Medium Residential

- Mix of low to mid-scale multi-unit residential options
- Limited mixed-use along arterial and collector streets
- Buildings are generally 3 stories or less in height
- Higher intensity buildings should be compatibly integrated

Future Street Type

- W 29th Ave: Residential Arterial
- 15th St: Mixed-Use Arterial
- N Umatilla St: Undesignated/Local



Blueprint Denver Future Growth Strategy 30THAVE **Future Growth Areas** All other areas of the city 29TH AVE Proposed Zone Amendment 28TH AVE

- Growth Areas Strategy:
 All other areas of the city
 - 10% jobs by 2040
 - 20% housing by 2040



- Land Use and Built Form, Design Quality and Preservation Policy 02 Strategy C: Use design overlays as targeted tools in developing or redeveloping areas that have a specific design vision, ideally one articulated through a planning process. Although these overlays tend to be specific to a particular area ... it is also appropriate to create design overlays for multiple areas where common design outcomes are desired.
- Land Use and Built Form, Design Quality and Preservation Policy 03 Strategy D:
 Use design overlays in limited areas to direct new development towards a desired
 design character unique to that area that cannot be achieved through other tools.
 Design overlays are most effective where a design vision has been articulated
 through a planning process.

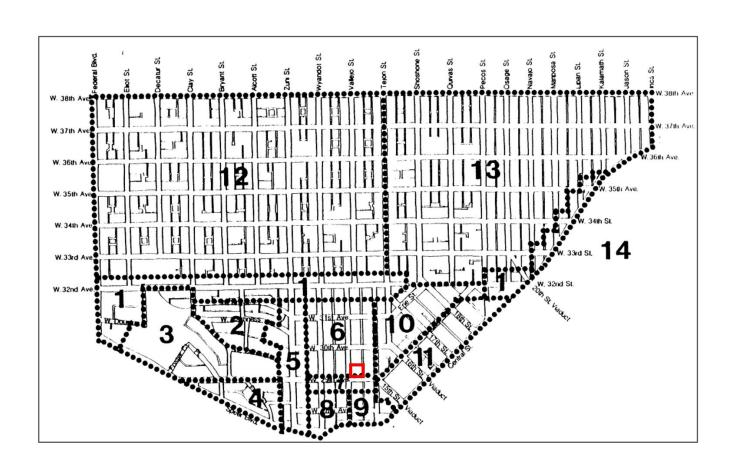


Highland Neighborhood Plan (1986)

HIGHLAND NEIGHBORHOOD PLAN



DENVER PLANNING AND COMMUNITY DEVELOPMENT
APRIL 1986





Denver Zoning Code Review Criteria

- 1. Consistency with Adopted Plans
- 2. Uniformity of District Regulations
- Proposed rezoning will result in uniform application of zone district building form, use and design regulations
- 3. Further Public Health, Safety and Welfare
- Implements adopted plans
- Foster reinvestment on a site that would benefit from assemblage and thoughtful redevelopment
- 4. Justifying Circumstances
- 5. Consistency with Neighborhood Context, Zone District Purpose and Intent



Denver Zoning Code Review Criteria

- 1. Consistency with Adopted Plans
- 2. Uniformity of District Regulations
- 3. Further Public Health, Safety and Welfare

4. Justifying Circumstances

- 5. Since the date of the approval of the existing Zone District, there has been a change to such a degree that the proposed rezoning is in the public interest. Such change may include:
 - a) Changed or changing conditions in a particular area, or in the city generally; or,
 - b) A City adopted plan; or,
 - c) That the City adopted the Denver Zoning Code and the property retained Former Chapter 59 zoning.
- 5. Consistency with Neighborhood Context, Zone District Purpose and Intent



Denver Zoning Code Review Criteria

- 1. Consistency with Adopted Plans
 - Comprehensive Plan 2000
 - Blueprint Denver: A Land Use and Transportation Plan (2002)
 - Small Area Plans
 - Others, as applicable: e.g., General Development Plan
- 2. Uniformity of District Regulations
- 3. Further Public Health, Safety and Welfare
- 4. Justifying Circumstances
- Consistency with Neighborhood Context, Zone District Purpose and Intent



CPD Recommendation

<u>CPD recommends that the LUTI committee move the application</u> <u>forward for consideration by the full City Council, based on finding all review criteria have been met.</u>

- 1. Consistency with Adopted Plans
- 2. Uniformity of District Regulations
- 3. Further Public Health, Safety and Welfare
- 4. Justifying Circumstances
- Consistency with Neighborhood Context, Zone District Purpose and Intent

