## 365 South Ogden Street

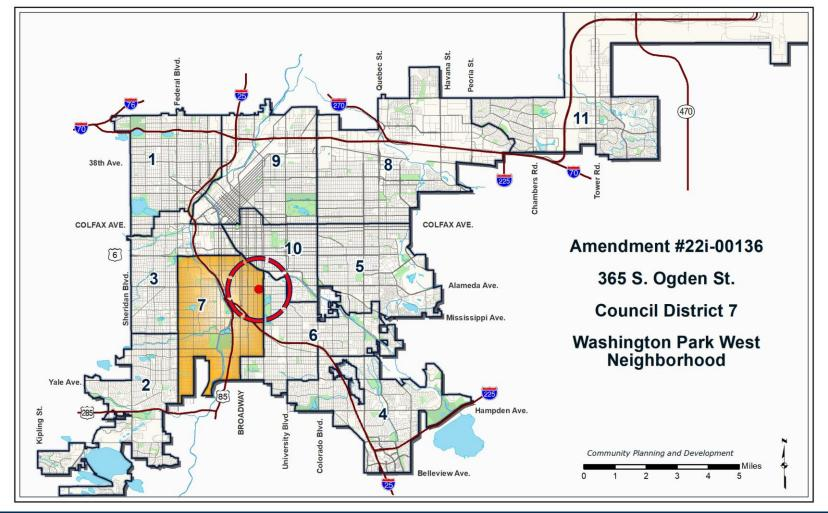
Request: U-SU-B to U-SU-B1

Date: 1/30/2023

20221-00136



## Council District 7: Councilmember Clark





## Washington Park West Neighborhood





## Request: U-SU-B1



#### Location

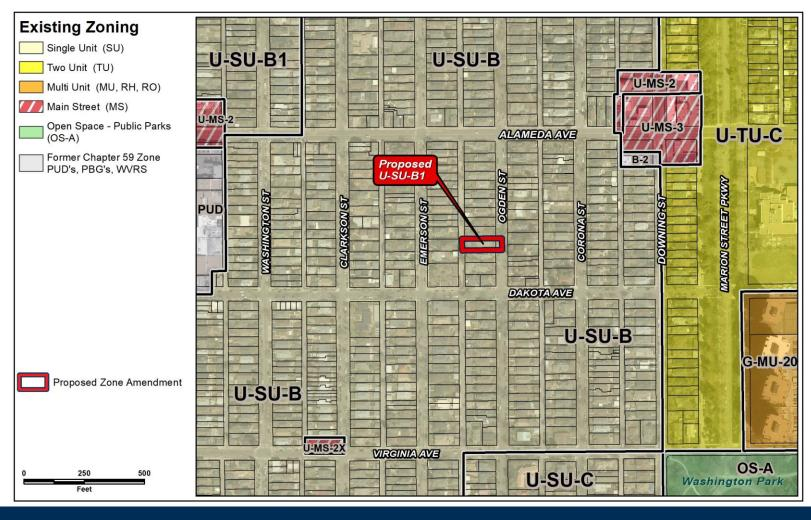
- Approx. 6,350 square feet or 0.15 acres
- Single-unit residential

#### Proposal

- Rezoning from U-SU-B to U-SU-B1
  - Allows Urban House and Detached Accessory
     Dwelling Unit building forms
  - Max. building height 30-35 feet, 24 feet for ADU
  - Min. lot size of 4,500ft²



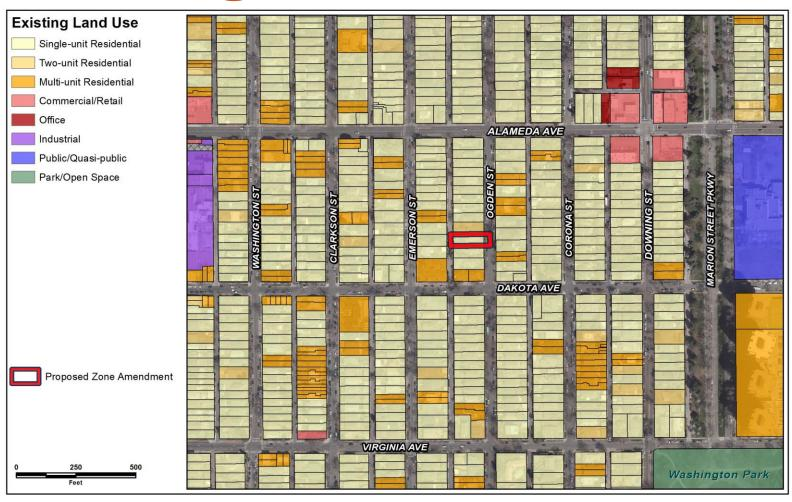
## **Existing Zoning**



- Current Zoning: U-SU-B
  - Allows Urban House building form
  - Max. building height 30-35 feet
  - Min. lot size of 4,500ft²



## **Existing Land Use**



Land Use: Single-unit Residential

### **Surrounding Land Uses:**

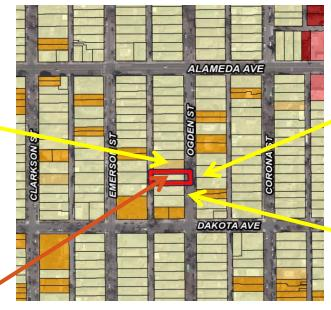
- Single-unit Residential
- Two-unit Residential
- Multi-unit Residential
- Public/Quasi-public
- Office
- Commercial/Retail
- Park/Open Space



# Existing Building Form/Scale:











**Subject Property** 



### Process

- Informational Notice: 8/30/2022
- Planning Board Notice: 11/1/2022
- Planning Board Public Hearing: 11/16/2022
- LUTI Committee: 12/6/2022
- City Council Public Hearing: 1/30/2023

- Public Comment
  - No public comments



- 1. Consistency with Adopted Plans
- 2. Uniformity of District Regulations
- 3. Further Public Health, Safety and Welfare
- 4. Justifying Circumstances
- 5. Consistency with Neighborhood Context, Zone District Purpose and Intent



- 1. Consistency with Adopted Plans
  - Comprehensive Plan 2040
  - Blueprint Denver(2019)
  - West Washington Park Neighborhood Plan (1991)
- 2. Uniformity of District Regulations
- 3. Further Public Health, Safety and Welfare
- 4. Justifying Circumstances
- 5. Consistency with Neighborhood Context, Zone District Purpose and Intent



# Consistency with Adopted Plans: Comprehensive Plan 2040

### **Equity**

• Equitable, Affordable and Inclusive Goal 2, Strategy A: Create a greater mix of housing options in every neighborhood for all individuals and families (p. 28).



#### Climate

• Environmentally Resilient Goal 8, Strategy A: Promote infill development where infrastructure and services are already in place (p. 54).



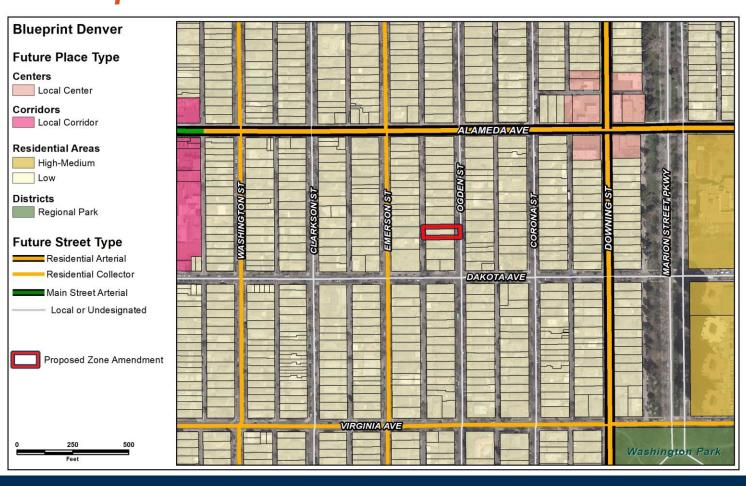




# Urban (U-) Neighborhood Context

- Small multi-unit residential and mixed-use areas are typically embedded in 1-unit and 2-unit residential areas.
- Block patterns are generally regular with alley access.






#### Low Residential

- Predominantly single- and two-unit uses
- Accessory dwelling units are appropriate

### Future Street Type

 South Ogden Street: Local – characterized by residential use





- Growth Areas Strategy:
  All other areas of the
  city
  - 10% jobs by 2040
  - 20% housing by 2040



Land Use & Built Form, Housing Policy 4: Diversify housing choice through the expansion of accessory dwelling units throughout all residential areas.

Strategy E: A citywide approach to enable ADUs is preferred. Until a holistic approach is in place, individual rezoning to enable ADUs in all residential areas, especially where proximate to transit, are appropriate. Unless there is a neighborhood plan supporting ADUs, rezonings should be small in area in order to minimize impact to the surrounding residential area.



# Consistency with Adopted Plans: West Washington Park Neighborhood Plan (1991)

**Residential Land Use Recommendation 4:** Include compatible setbacks, significant buffering, and landscaping in site-plans for new moderate density residential development to ensure compatibility with adjacent low-density residential uses" (p. 18).



- 1. Consistency with Adopted Plans
- 2. Uniformity of District Regulations
- Proposed rezoning will result in uniform application of zone district building form, use and design regulations
- 3. Further Public Health, Safety and Welfare
- Implements adopted plans
- Provides a new type of housing unit in a largely single-unit residential area
- 4. Justifying Circumstances
- 5. Consistency with Neighborhood Context, Zone District Purpose and Intent



- 1. Consistency with Adopted Plans
- 2. Uniformity of District Regulations
- 3. Further Public Health, Safety and Welfare
- 4. Justifying Circumstances
  - A City adopted plan:
    - Blueprint Denver (2019)
- 5. Consistency with Neighborhood Context, Zone District Purpose and Intent



- 1. Consistency with Adopted Plans
- 2. Uniformity of District Regulations
- 3. Further Public Health, Safety and Welfare
- 4. Justifying Circumstances
- 5. Consistency with Neighborhood Context, Zone District Purpose and Intent
- Urban Neighborhood Context primarily consists of single-unit and two-unit residential uses
- Residential Districts are intended to
  - Promote and protect residential neighborhoods within the character of the Urban Neighborhood context
  - The building form standards, design standards, and uses work together to promote desirable residential areas
- U-SU-B1 is a single-unit district allowing urban houses and detached accessory dwelling units with a minimum zone lot area of 4,500 square feet. Setbacks and lot coverage standards accommodate front and side yards similar to U-SU-B and allow a detached accessory dwelling unit in the rear yard.



### **CPD** Recommendation

- <u>CPD recommends approval, based on finding all review criteria have been met</u>
- 1. Consistency with Adopted Plans
- 2. Uniformity of District Regulations
- 3. Further Public Health, Safety and Welfare
- 4. Justifying Circumstances
- 5. Consistency with Neighborhood Context, Zone District Purpose and Intent

