750 East 9th Avenue

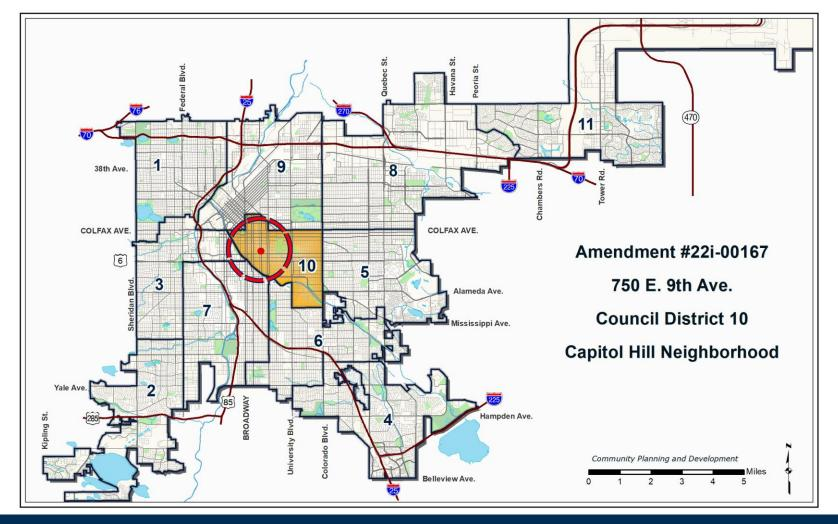
2022I-00167

Request: PUD 499 to G-MU-3

LUTI: 2/28/2023

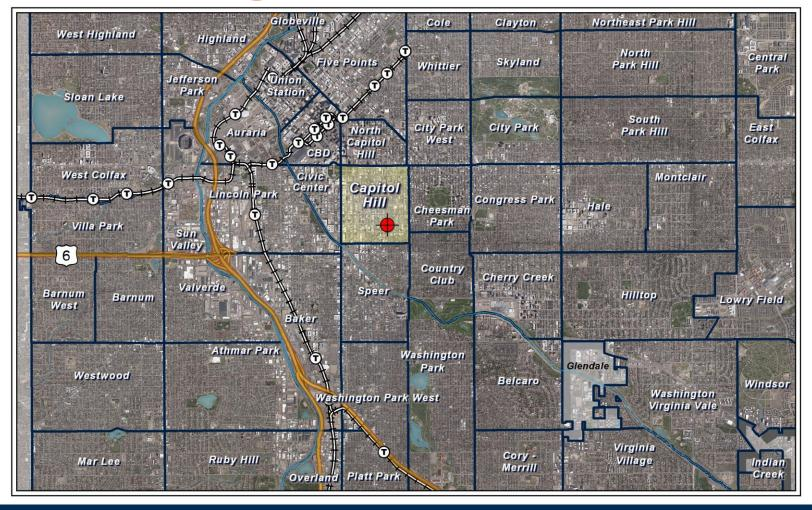


Council District 10: Councilmember Hinds





Capitol Hill Neighborhood





Request: G-MU-3



Location

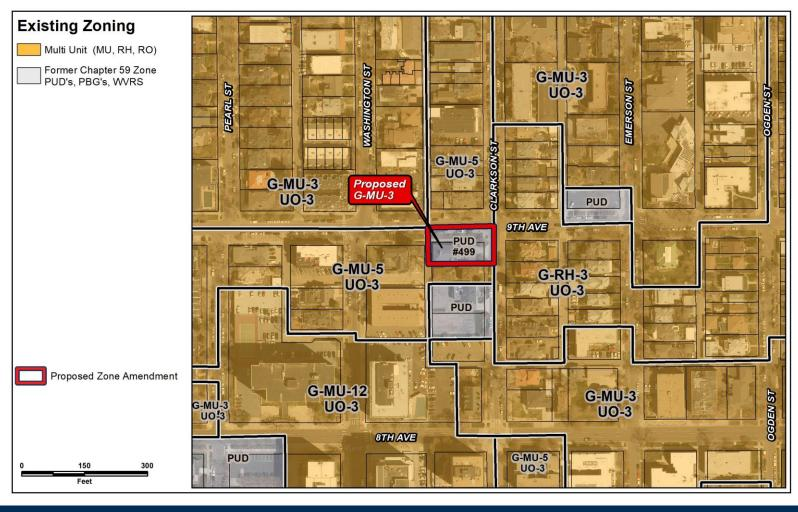
- Approx. 6,257 square feet
- Office

Proposal

- Rezoning from PUD 499 to G-MU-3
 - Allows Urban House, duplex, garden court, town house, and apartment
 - Max. building height 30-40 feet



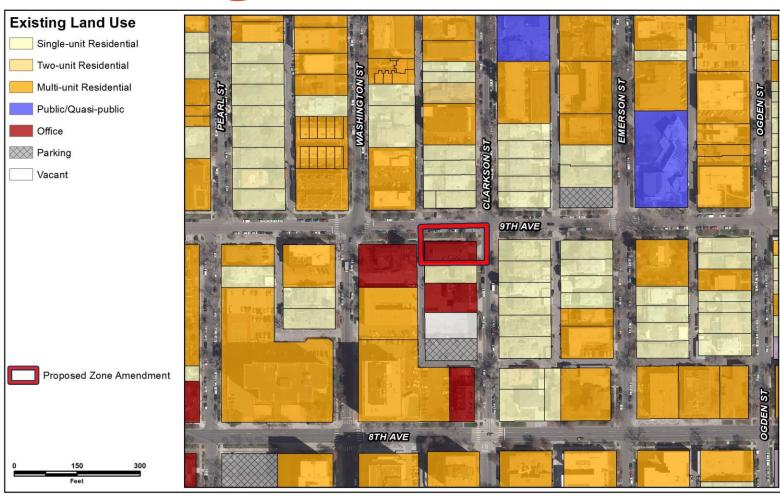
Existing Zoning



- Current Zoning: PUD 499
 - 2-story
 - Up to 35 feet
 - Used as clinic or office for "holistic, naturopathic practitioners"



Existing Land Use



Land Use: Office

Surrounding Land Uses:

- Single-unit Residential
- Two-unit Residential
- Multi-unit Residential
- Public/Quasi-public
- Office



Existing Building Form/Scale:





Process

- Informational Notice: 11/29/2022
- Planning Board Notice: 1/30/2023
- Planning Board Public Hearing: 2/15/2023
- LUTI Committee: 2/28/2023
- City Council Public Hearing: 4/10/2023 (tentative)
- Public Comment
 - One letter of support from an RNO
 - Nine letters of opposition



- 1. Consistency with Adopted Plans
- 2. Uniformity of District Regulations
- 3. Further Public Health, Safety and Welfare
- 4. Justifying Circumstances
- 5. Consistency with Neighborhood Context, Zone District Purpose and Intent



- 1. Consistency with Adopted Plans
 - Comprehensive Plan 2040
 - Blueprint Denver(2019)
 - East Central Area Plan (2020)
- 2. Uniformity of District Regulations
- 3. Further Public Health, Safety and Welfare
- 4. Justifying Circumstances
- 5. Consistency with Neighborhood Context, Zone District Purpose and Intent



Consistency with Adopted Plans: Comprehensive Plan 2040

Equity

 Equitable, Affordable and Inclusive Goal 2, Strategy A: Create a greater mix of housing options in every neighborhood for all individuals and families (p. 28).

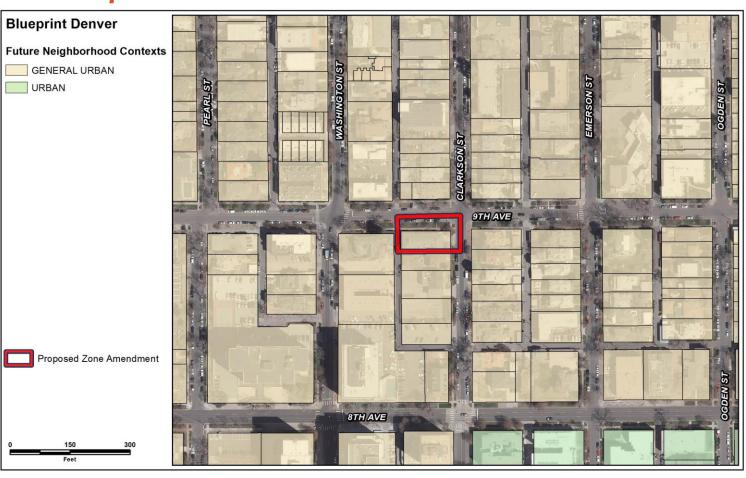


Neighborhoods

 Strong and Authentic Neighborhoods Goal 1, Strategy B – Ensure neighborhoods offer a mix of housing types and services for a diverse population (p. 34).







- General Urban (G-)
 Neighborhood Context
 - Predominantly multi-unit structures
 - Block patterns are generally regular with alley access.





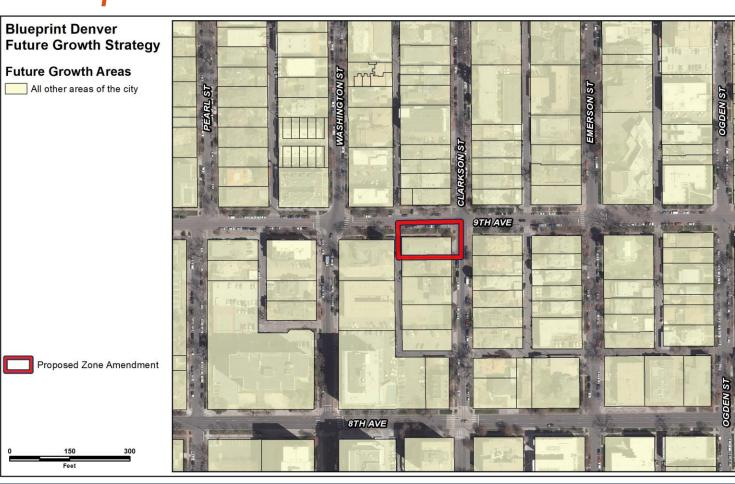
High Residential

- Predominantly multi-unit residential
- Compatible commercial interspersed

Future Street Type

East 9th Avenue: Local –
 characterized by residential use





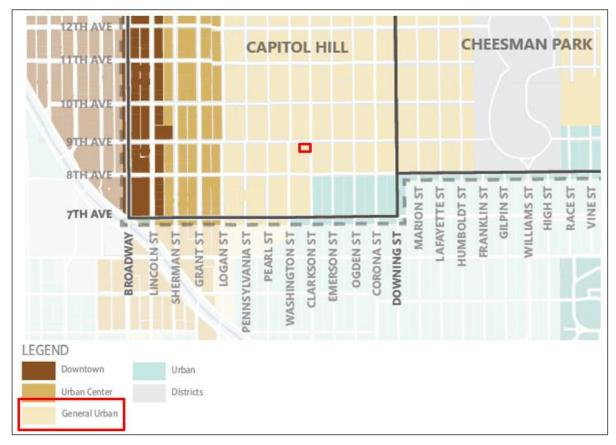
- Growth Areas Strategy:
 All other areas of the city
 - 10% jobs by 2040
 - 20% housing by 2040



- Land Use & Built Form: General Policy 3, Strategy B: Rezone properties from the Former Chapter 59 zoning code so that the entire city is covered by the DZC, including continuing to incentivize owners to come out of the old code (p. 73).
- Land Use & Built Form: General Policy 3, Strategy B: Limit the use of site-specific, customized zoning tools—such as Planned Unit Developments (PUDs) and waivers/conditions—to unique and extraordinary circumstances. The zoning code offers a wide variety of zone districts that cover the diverse contexts and places of Denver. Custom zoning tools are most effective when a standard zone district does not exist to implement the adopted plans for an area (p. 73).



Consistency with Adopted Plans: East Central Area Plan (2020)



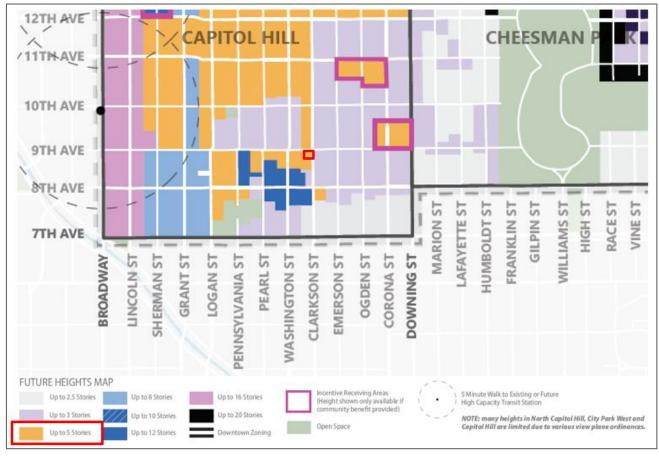
11TH AVE 10TH AVE 801 9TH AVE 8TH AVE FRANKLIN ST GILPIN ST WILLIAMS ST RACE ST HUMBOLDT 7TH AVE PENNSYLVANIA ST **NASHINGTON ST** CLARKSON ST **EMERSON ST** DOWNING ST LEGEND Refinements from Blueprint Map Parks and Open Space Low Residential - Single Unit

Future Neighborhood Context Map

Future Places Map



Consistency with Adopted Plans: East Central Area Plan (2020)



Future Heights Map



- 1. Consistency with Adopted Plans
- 2. Uniformity of District Regulations
- Proposed rezoning will result in uniform application of zone district building form, use and design regulations
- 3. Further Public Health, Safety and Welfare
- Implements adopted plans
- Allows for a broader number of uses including multi-unit residential
- 4. Justifying Circumstances
- 5. Consistency with Neighborhood Context, Zone District Purpose and Intent



- 1. Consistency with Adopted Plans
- 2. Uniformity of District Regulations
- 3. Further Public Health, Safety and Welfare
- 4. Justifying Circumstances
 - Former Ch. 59 Zoning
 - A City adopted plan:
 - Blueprint Denver (2019)
 - East Central Area Plan (2020)
- 5. Consistency with Neighborhood Context, Zone District Purpose and Intent



- 1. Consistency with Adopted Plans
- 2. Uniformity of District Regulations
- 3. Further Public Health, Safety and Welfare
- 4. Justifying Circumstances
- 5. Consistency with Neighborhood Context, Zone District Purpose and Intent
- General Urban Neighborhood Context primarily consists of multi-unit residential
- Residential Districts are intended to
 - Promote and protect residential neighborhoods within the character of the General Urban Neighborhood context
 - The building form standards, design standards, and uses work together to promote desirable residential areas
- G-MU-3 zoning's intent is to provide certainty to property owners and neighborhoods about the limits of what is allowed in a residentially-zoned area and reinforce desired patterns in existing neighborhoods.



CPD Recommendation

- <u>CPD recommends approval, based on finding all review criteria have been met</u>
- 1. Consistency with Adopted Plans
- 2. Uniformity of District Regulations
- 3. Further Public Health, Safety and Welfare
- 4. Justifying Circumstances
- 5. Consistency with Neighborhood Context, Zone District Purpose and Intent

