640 W Tennessee Avenue

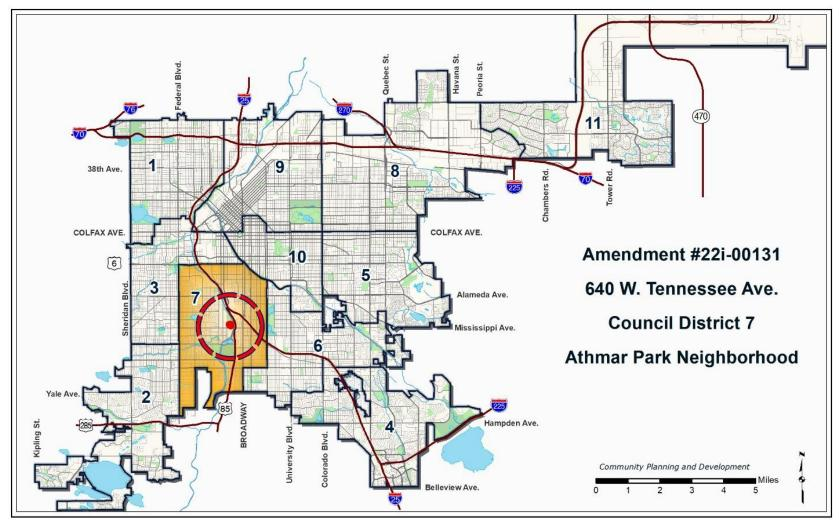
Request: I-A UO-2 to I-MX-5

LUTI Hearing: 3/14/2023

Case #: 2022i00131

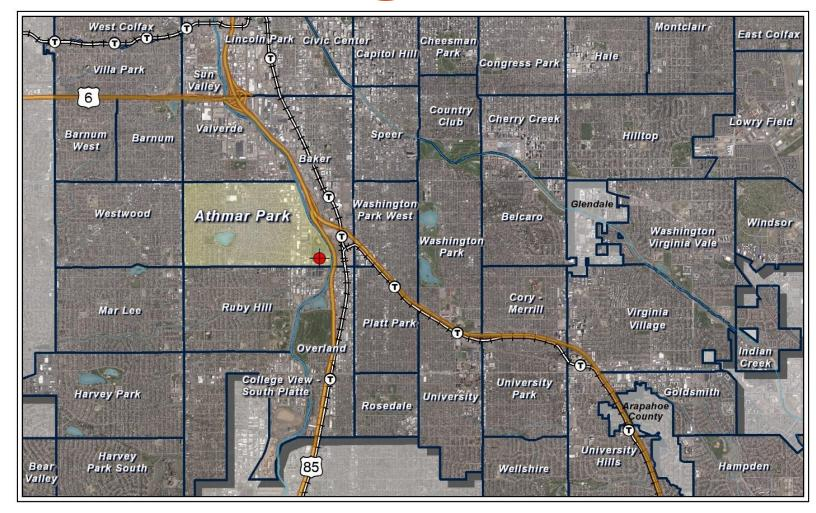


Council District 7 – CM Clark





Athmar Park Neighborhood





Request: I-A UO-2 to I-MX-5



Subject Property

- Industrial (Auto Repair and Flooring Shop)
- 70,320 square feet or 1.61 acres

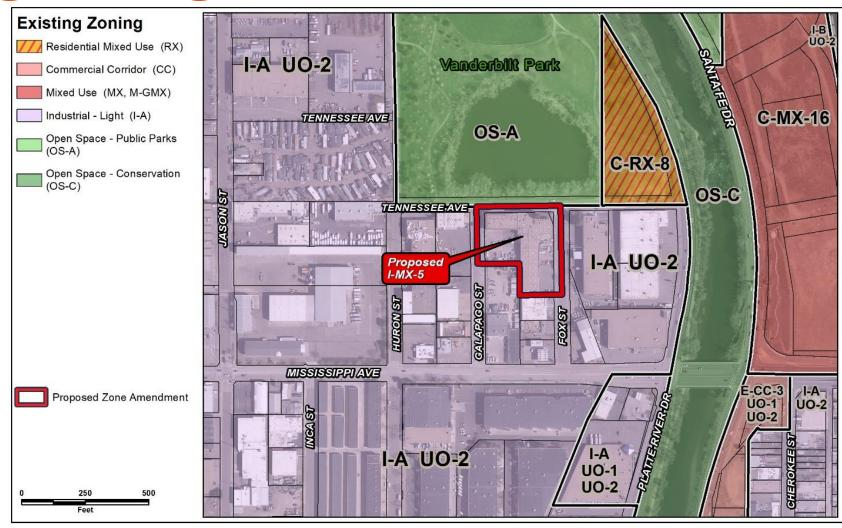
Proposal

- I-MX-5
- Industrial Mixed Use –
 Up to 5 stories in height
- Building Forms allowed: Industrial, General and Townhouse

Reminder: Approval of a rezoning is not approval of a proposed specific development project



Existing Zoning





Existing Context - Use/Building Form/Scale

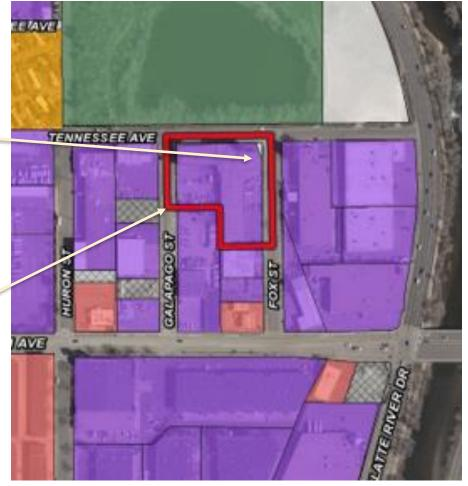


Subject property looking southwest



Subject Property looking east





Existing Context - Use/Building Form/Scale



Vanderbilt Park to the North



West of the subject property





Process

- Informational Notice: 9/20/2022 (Revised 11/09/22)
- Planning Board Notice: 2/15/2023
- Planning Board Public Hearing: 3/1/2023
- LUTI Committee: 3/14/23
- City Council Public Hearing: 4/24/23 (tentative)
- Public Comment:
 - Two Letters of Support



Denver Zoning Code Review Criteria

- 1. Consistency with Adopted Plans
- 2. Uniformity of District Regulations
- 3. Further Public Health, Safety and Welfare
- 4. Justifying Circumstances
- 5. Consistency with Neighborhood Context, Zone District Purpose and Intent



Denver Zoning Code Review Criteria

- 1. Consistency with Adopted Plans
 - Comprehensive Plan 2040
 - Blueprint Denver 2019
 - I-25 and Broadway Station Area Plan (2016)
- 2. Uniformity of District Regulations
- 3. Further Public Health, Safety and Welfare
- 4. Justifying Circumstances
- 5. Consistency with Neighborhood Context, Zone District Purpose and Intent



Consistency with Adopted Plans: Comprehensive Plan

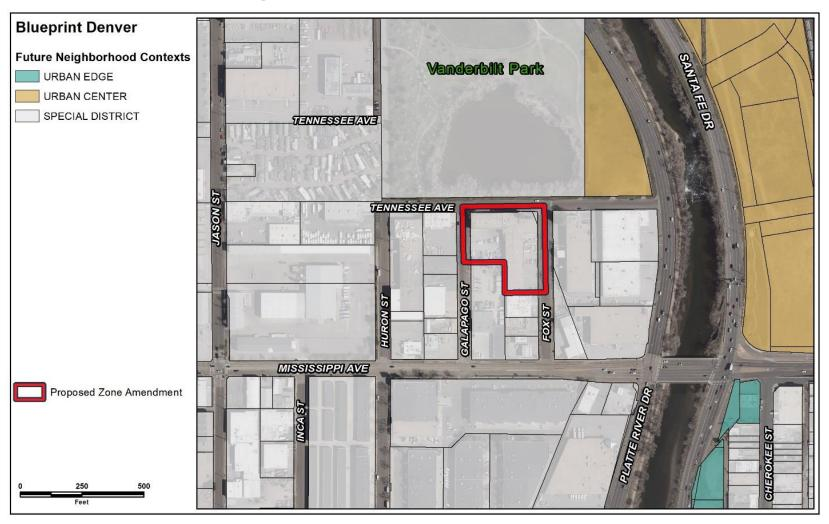


- Equitable, Affordable and Inclusive Goal 1, Strategy A Increase development of housing units close to transit and mixed-use developments
- Equitable, Affordable and Inclusive Goal 2, Strategy A Create a greater mix of housing options in every neighborhood for all individuals and families



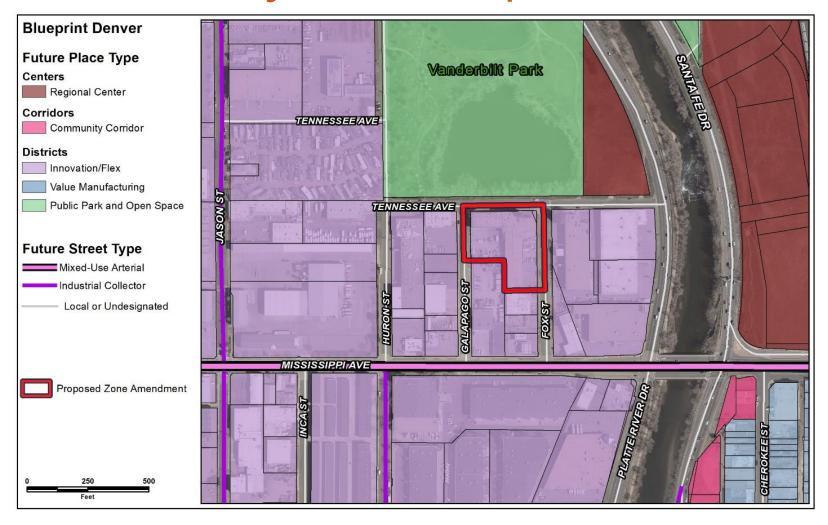
- Environmentally Resilient Goal 8, Strategy A Promote infill development where infrastructure and services are already in place
- **Environmentally Resilient** Goal 8, Strategy B Encourage mixed-use communities where residents can live, work and play in their own neighborhoods.





District Future Neighborhood Context

- Districts are areas with a specially designed purpose, such as educational campuses, civic centers or manufacturing areas
- Residential uses are largely limited to the campus and innovation/flex districts



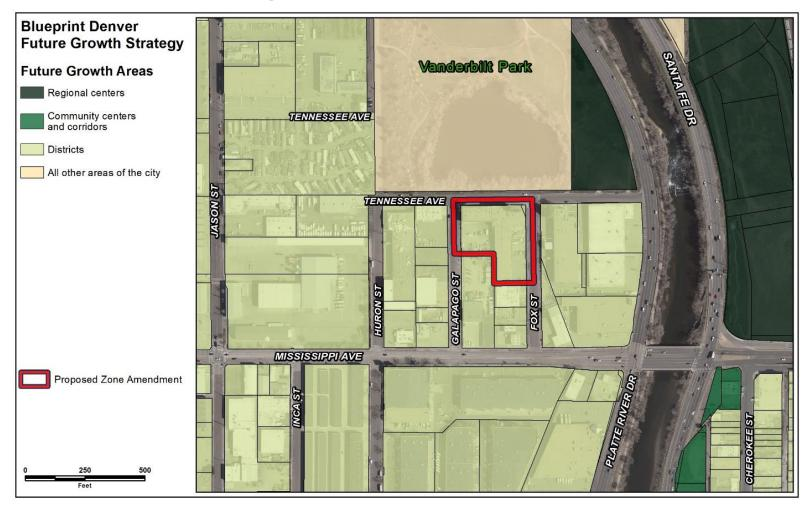
Innovation Flex Future Place Type

- An ideal location for businesses that need to mix research/design, manufacturing and logistics with an area that has more urban amenities, a greater mix of uses and strong transit connections
- Multi-unit residential is compatible

Future Street Type

Local / Undesignated





Districts

- 15% of new employment
- 5% of new housing

Most growth is guided to regional centers, community centers and corridors, select districts and high and medium-high intensity residential areas. Other areas of the city are still expected to see some growth, however more limited.



• Land Use & Built Form: Economics Policy 3, Strategy D – Within innovation/flex districts, enable housing and other uses to complement manufacturing. Promote urban, pedestrian-friendly building forms that are appropriate for vibrant, mixed-use districts



I-25 and Broadway Station Area Plan (2016)







I-25 and Broadway Station Area Plan (2016)

Industrial Mixed-Use Recommendations

- Continue to Support Industrial and Industrial mixed-use uses at strategic location.
 - Rezone the parcels immediately south of Tennessee to industrial mixed use in order to help activate Vanderbilt Park West by allowing these blocks to transition to residential, commercial, or industrial mixed-use projects.



Denver Zoning Code Review Criteria

- 1. Consistency with Adopted Plans
- 2. Uniformity of District Regulations
- 3. Further Public Health, Safety and Welfare
- 4. Justifying Circumstances
- Changed or changing conditions
- City Adopted Plan
- 5. Consistency with Neighborhood Context, Zone District Purpose and Intent



CPD Recommendation

<u>CPD recommends approval</u>, based on finding that all review criteria have been met:

Rezoning Criteria

- 1. Consistency with Adopted Plans
- 2. Uniformity of District Regulations
- 3. Further Public Health, Safety and Welfare
- 4. Justifying Circumstances
- 5. Consistency with Neighborhood Context, Zone District Purpose and Intent

