## 1085 N. Lowell Boulevard

2022I-00146

Request: E-SU-D1x to U-RH-2.5

LUTI: March 21, 2023

Presenter: Fran Peñafiel



## Agenda

- Request
- Location and Context
- Process
- Review Criteria







## Agenda

- Request
- Location and Context
- Process
- Review Criteria







## Request to Rezone from E-SU-D1x to U-RH-2.5



#### Location

- Approx. 9,370 sq.ft.
- Single-unit Residential

#### **Proposal**

- Rezone from E-SU-D1x to U-RH-2.5
  - Max. building height 2.5 stories or up to feet
  - Row House, Urban House,
     Detached Accessory Dwelling
     Unit, Duplex and Tandem
     Building Forms



## Agenda

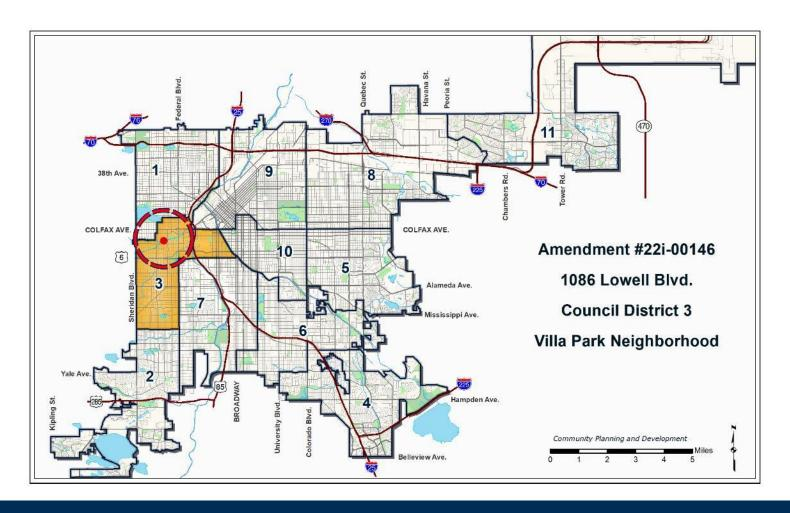
- Request
- Location and Context
- Process
- Review Criteria





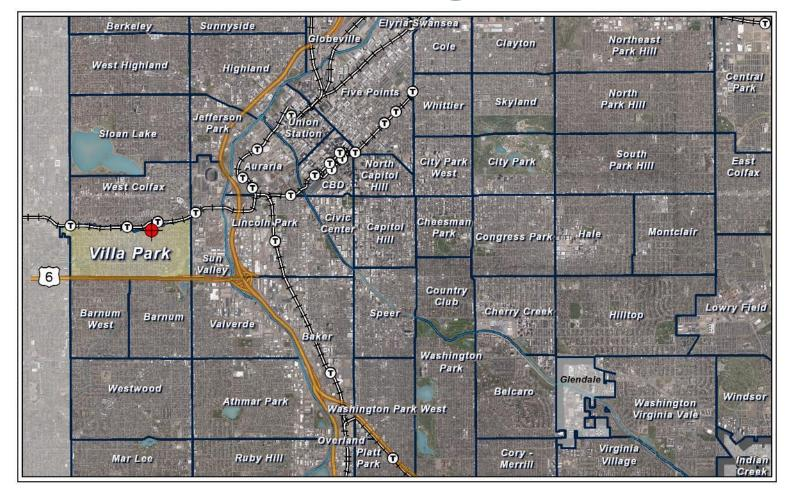


## Council District 3 (Jamie Torres)



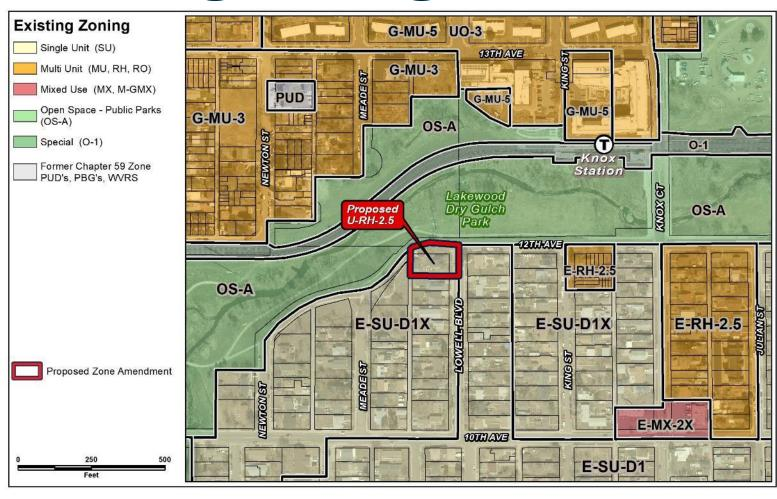


## Villa Park Neighborhood





## **Existing Zoning**



Current Zoning: E-SU-D1x

#### Surrounding Zoning:

- E-SU-D1x
- E-SU-D1
- OS-A



## **Existing Land Use**



Land Use: Single-Unit Residential

#### Surrounding Land Uses:

- Single-Unit Residential
- Multi-Unit Residential
- Two-Unit Residential
- Open Space (Lakewood Dry Gulch)



## Existing Building Form/Scale





## Agenda

- Request
- Location and Context
- Process
- Review Criteria







#### Process

- Informational Notice: 12/19/2022
- Planning Board Notice: 2/13/23
- Planning Board Public Hearing: 3/1/23
- LUTI Committee: 3/21/23
- City Council Public Hearing: 5/8/23 (tentative)
- Public Comment
  - One letter in support from Strong Denver RNO
  - Two letters of opposition from neighbors



## Agenda

- Request
- Location and Context
- Process
- Review Criteria







- 1. Consistency with Adopted Plans
- 2. Uniformity of District Regulations
- 3. Further Public Health, Safety and Welfare
- 4. Justifying Circumstances
- 5. Consistency with Neighborhood Context, Zone District Purpose and Intent



- 1. Consistency with Adopted Plans
  - Comprehensive Plan 2040
  - Blueprint Denver (2019)
  - Villa Park Neighborhood Plan (1991)
  - West Colfax Plan (2006)
- 2. Uniformity of District Regulations
- 3. Further Public Health, Safety and Welfare
- 4. Justifying Circumstances
- 5. Consistency with Neighborhood Context, Zone District Purpose and Intent



- 1. Consistency with Adopted Plans
  - Comprehensive Plan 2040
  - Blueprint Denver (2019)
  - Villa Park Neighborhood Plan (1991)
  - West Colfax Plan (2006)
- 2. Uniformity of District Regulations
- 3. Further Public Health, Safety and Welfare
- 4. Justifying Circumstances
- 5. Consistency with Neighborhood Context, Zone District Purpose and Intent



#### Comprehensive Plan 2040

#### **Equity**

- Equitable, Affordable and Inclusive Goal 2, Strategy A: Create a greater mix of housing options in every neighborhood for all individuals and families (p. 28).
- Equitable, Affordable and Inclusive Goal 3, Strategy B Use land use regulations to enable and encourage the private development of affordable, missing middle and mixedincome housing, especially where close to transit (p. 28).

# Affordable and Inclusive

# Aesilient.

#### Climate

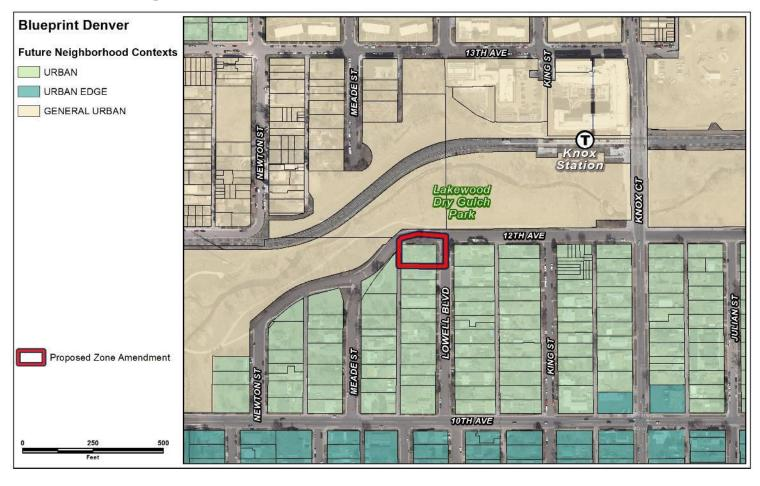
• Environmentally Resilient Goal 8, Strategy A: Promote infill development where infrastructure and services are already in place (p. 54).



- 1. Consistency with Adopted Plans
  - Comprehensive Plan 2040
  - Blueprint Denver (2019)
  - Villa Park Neighborhood Plan (1991)
  - West Colfax Plan (2006)
- 2. Uniformity of District Regulations
- 3. Further Public Health, Safety and Welfare
- 4. Justifying Circumstances
- 5. Consistency with Neighborhood Context, Zone District Purpose and Intent



## Blueprint Denver 2019

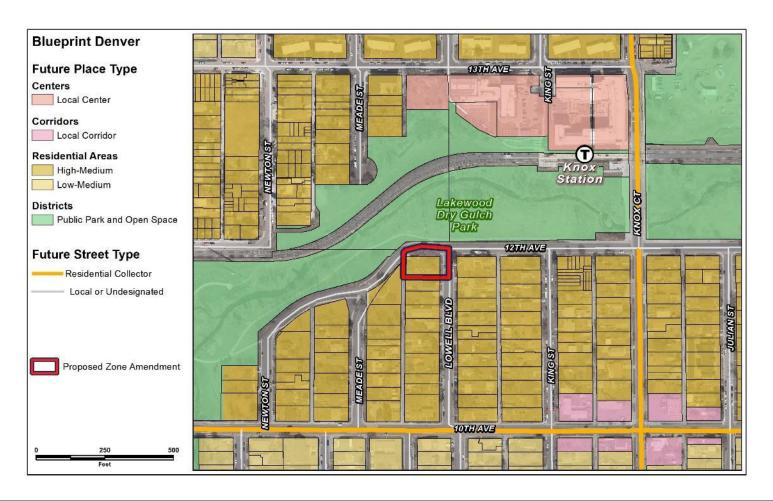


#### **Urban Neighborhood Context**

 Small multi-unit residential and mixed-use areas are typically embedded in 1-unit and 2-unit residential areas.



## Blueprint Denver 2019



#### **High-Medium Residential**

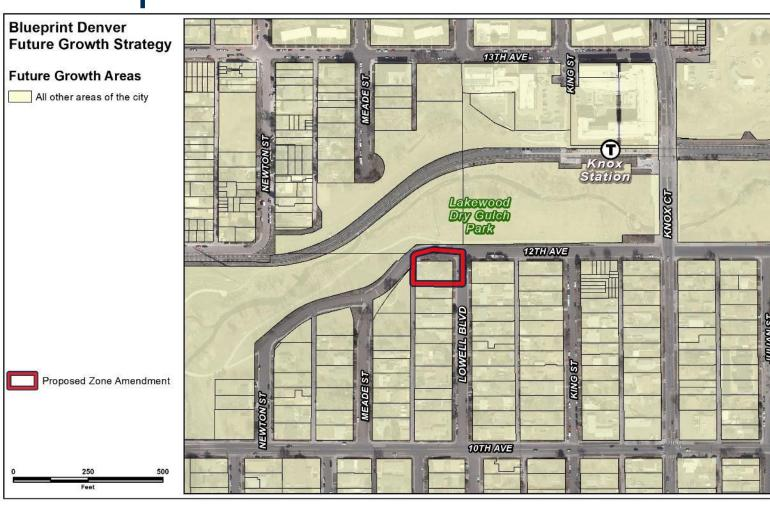
- Mix of mid-scale multi-unit residential options
- Buildings generally up to 5 stories in height

#### **Future Street Type**

Lowell Blvd. & 12<sup>th</sup> Ave:
 Local or Undesignated



### **Blueprint Denver**



## Growth Areas Strategy: All other areas of the city

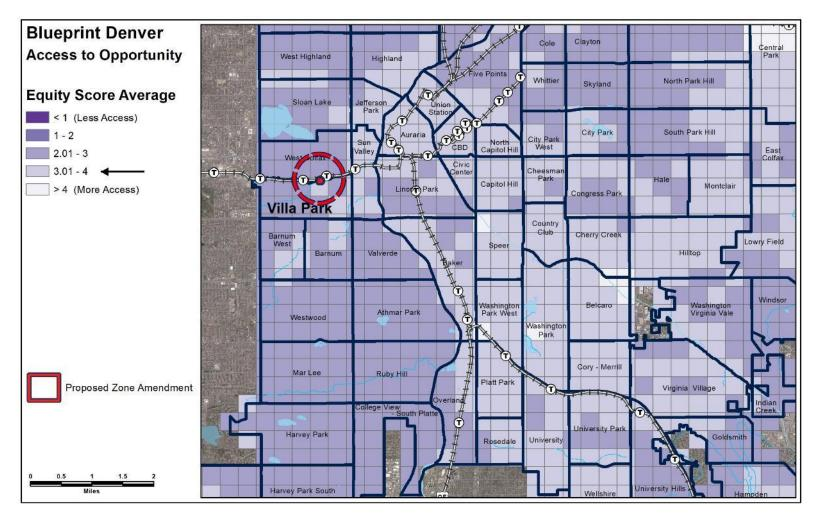
- 10% jobs by 2040
- 20% housing by 2040

# Blueprint Denver Contains Three Major Equity Concepts

Integrating these concepts into planning and implementation will

**Expanding Improving** Reducing Access to **Housing and** Vulnerability to **Jobs Diversity** Opportunity Displacement stabilizing residents and providing a better and creating more equitable businesses who are more inclusive range of access to quality-of-life vulnerable to housing and employment amenities, health and involuntary options in all quality education. displacement due to neighborhoods. increasing property values and rents.

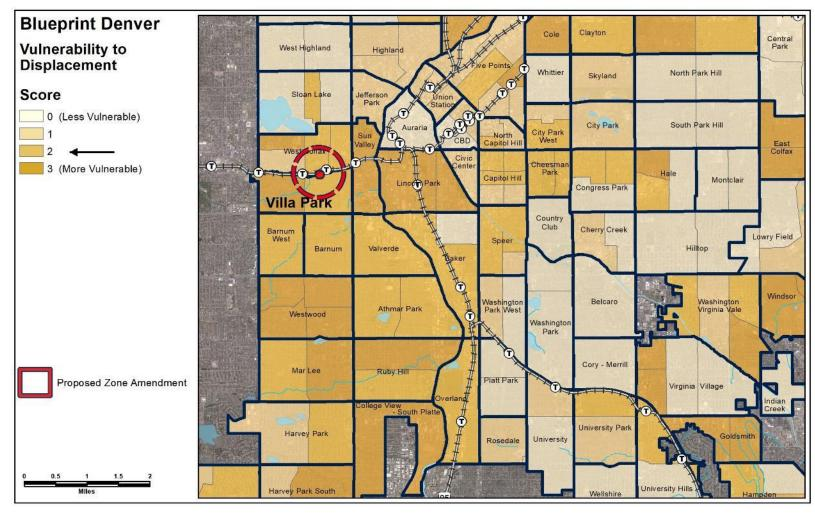




#### **Access to Opportunity**

- Generally high Access to Opportunity
- Built Environment (access to parks and fresh food)
- Access to Transit

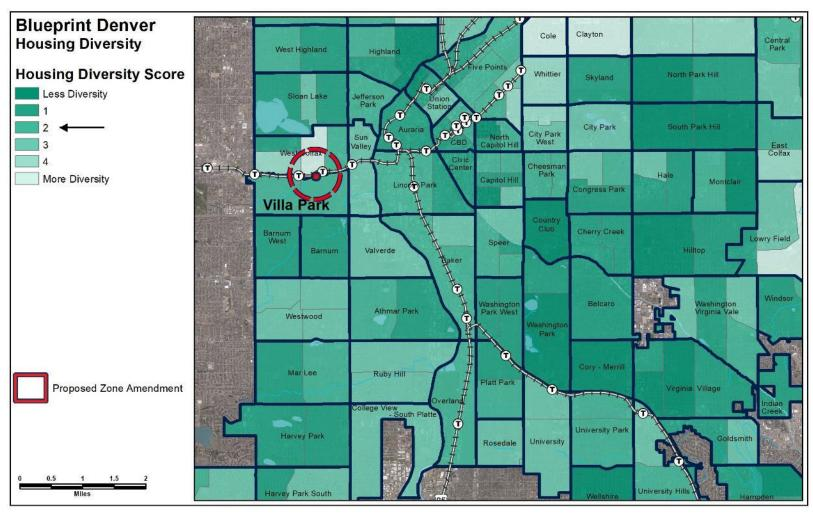




# Vulnerability to Involuntary Displacement

- Higher vulnerability
- Median household income
- Educational attainment





## **Expanding Housing Diversity**

- Lower diversity
- Higher percentage renters to owners
- Less diverse housing costs



- 1. Consistency with Adopted Plans
  - Comprehensive Plan 2040
  - Blueprint Denver (2019)
  - Villa Park Neighborhood Plan (1991)
  - West Colfax Plan (2006)
- 2. Uniformity of District Regulations
- 3. Further Public Health, Safety and Welfare
- 4. Justifying Circumstances
- 5. Consistency with Neighborhood Context, Zone District Purpose and Intent



#### Villa Park Neighborhood Plan (1991)

LZ-1 - 'Compatibility of zoning to land use" and "Protection of residential character of the neighborhood"

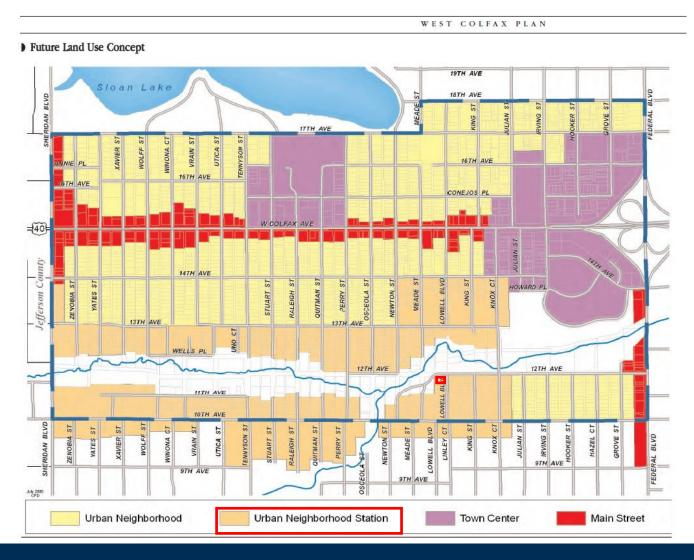




- 1. Consistency with Adopted Plans
  - Comprehensive Plan 2040
  - Blueprint Denver (2019)
  - Villa Park Neighborhood Plan (1991)
  - West Colfax Plan (2006)
- 2. Uniformity of District Regulations
- 3. Further Public Health, Safety and Welfare
- 4. Justifying Circumstances
- 5. Consistency with Neighborhood Context, Zone District Purpose and Intent



#### West Colfax Plan (2006)




- Area identified as "Urban Neighborhood Station"
  - Single and multi-family residential 1-5 stories
- Identified as "Residential Growth Opportunity Area"



- 1. Consistency with Adopted Plans
  - West Area Plan (Planned for adoption in Spring of 2023)
- 2. Uniformity of District Regulations
- 3. Further Public Health, Safety and Welfare
- 4. Justifying Circumstances
- 5. Consistency with Neighborhood Context, Zone District Purpose and Intent



#### West Area Plan (Expected adoption: Spring 2023)





- 1. Consistency with Adopted Plans
- 2. Uniformity of District Regulations
- 3. Further Public Health, Safety and Welfare
- 4. Justifying Circumstances
- 5. Consistency with Neighborhood Context, Zone District Purpose and Intent



- 1. Consistency with Adopted Plans
- 2. Uniformity of District Regulations
- 3. Further Public Health, Safety and Welfare
- 4. Justifying Circumstances
- 5. Consistency with Neighborhood Context, Zone District Purpose and Intent



- 1. Consistency with Adopted Plans
- 2. Uniformity of District Regulations
- 3. Further Public Health, Safety and Welfare
- 4. Justifying Circumstances
- 5. Consistency with Neighborhood Context, Zone District Purpose and Intent



### **CPD** Recommendation

- <u>CPD recommends approval, based on finding all review criteria have been met</u>
- 1. Consistency with Adopted Plans
- 2. Uniformity of District Regulations
- 3. Further Public Health, Safety and Welfare
- 4. Justifying Circumstances
- 5. Consistency with Neighborhood Context, Zone District Purpose and Intent

