# 1085 N Knox Court

2022I-00145

Request: E-SU-D1x to U-RH-2.5

City Council: March 3, 2023

Presenter: Fran Peñafiel



# Agenda

- Request
- Location and Context
- Process
- Review Criteria







# Request to Rezone from E-SU-D1x to U-RH-2.5



#### Location

- Approx. 6,250 sq.ft.
- Single-unit Residential

#### **Proposal**

- Rezone from E-SU-D1x to U-RH-2.5
  - Max. building height 2.5 stories or up to feet
  - Row House, Urban House,
     Detached Accessory Dwelling
     Unit, Duplex and Tandem
     Building Forms



# Agenda

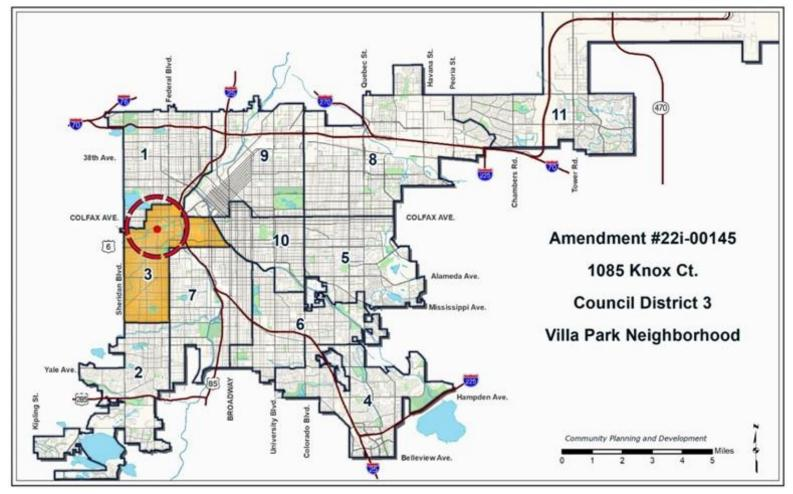
- Request
- Location and Context
- Process
- Review Criteria





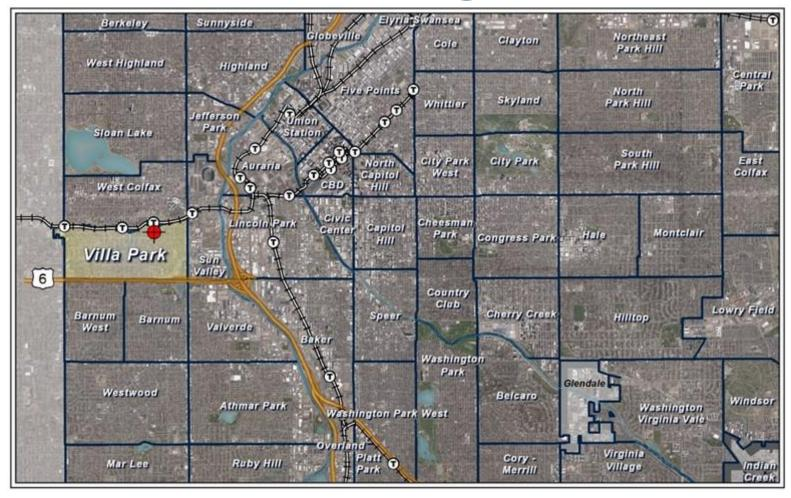


# Council District 3 (Jamie Torres)



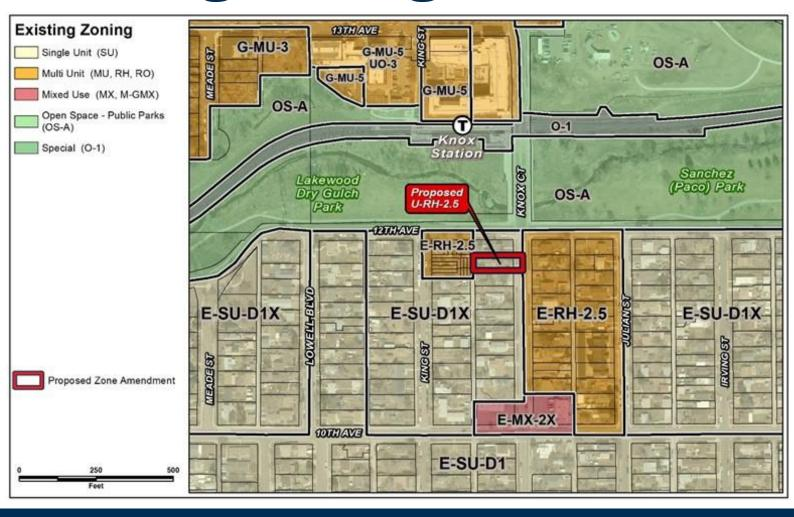


# Villa Park Neighborhood





# **Existing Zoning**



Current Zoning: E-SU-D1x

#### Surrounding Zoning:

- E-SU-D1x
- E-RH-2.5
- OS-A



# **Existing Land Use**



Land Use: Single-Unit Residential

#### Surrounding Land Uses:

- Single-Unit Residential
- Multi-Unit Residential
- Two-Unit Residential
- Open Space (Lakewood Dry Gulch)



# Existing Building Form/Scale





# Agenda

- Request
- Location and Context
- Process
- Review Criteria







#### **Process**

- Informational Notice: 10/12/2022
- Planning Board Notice: 1/17/23
- Planning Board Public Hearing: 2/1/23
- Planning Board Vote: 8-1 (motion passes)
- LUTI Committee: 2/14/23
- City Council Public Hearing: 4/3/23



# Agenda

- Request
- Location and Context
- Process
- Review Criteria







- 1. Consistency with Adopted Plans
- 2. Uniformity of District Regulations
- 3. Further Public Health, Safety and Welfare
- 4. Justifying Circumstances
- 5. Consistency with Neighborhood Context, Zone District Purpose and Intent



- 1. Consistency with Adopted Plans
  - Comprehensive Plan 2040
  - Blueprint Denver (2019)
  - West NPI Plan (2023)
- 2. Uniformity of District Regulations
- 3. Further Public Health, Safety and Welfare
- 4. Justifying Circumstances
- 5. Consistency with Neighborhood Context, Zone District Purpose and Intent



- 1. Consistency with Adopted Plans
  - Comprehensive Plan 2040
  - Blueprint Denver (2019)
  - West NPI Plan (2023)
- 2. Uniformity of District Regulations
- 3. Further Public Health, Safety and Welfare
- 4. Justifying Circumstances
- 5. Consistency with Neighborhood Context, Zone District Purpose and Intent



### Comprehensive Plan 2040

#### **Equity**

- Equitable, Affordable and Inclusive Goal 2, Strategy A: Create a greater mix of housing options in every neighborhood for all individuals and families (p. 28).
- Equitable, Affordable and Inclusive Goal 3, Strategy B Use land use regulations to enable and encourage the private development of affordable, missing middle and mixed-income housing, especially where close to transit (p. 28).



# Wallon Mesille II.

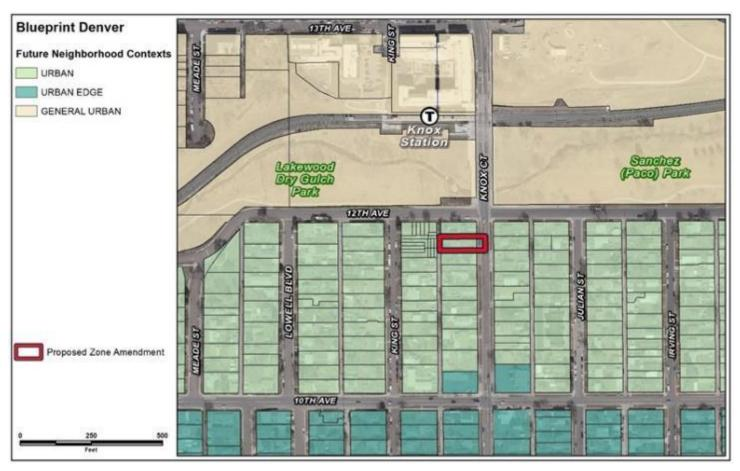
#### Climate

• Environmentally Resilient Goal 8, Strategy A: Promote infill development where infrastructure and services are already in place (p. 54).



- 1. Consistency with Adopted Plans
  - Comprehensive Plan 2040
  - Blueprint Denver (2019)
  - West NPI Plan (2023)
- 2. Uniformity of District Regulations
- 3. Further Public Health, Safety and Welfare
- 4. Justifying Circumstances
- 5. Consistency with Neighborhood Context, Zone District Purpose and Intent

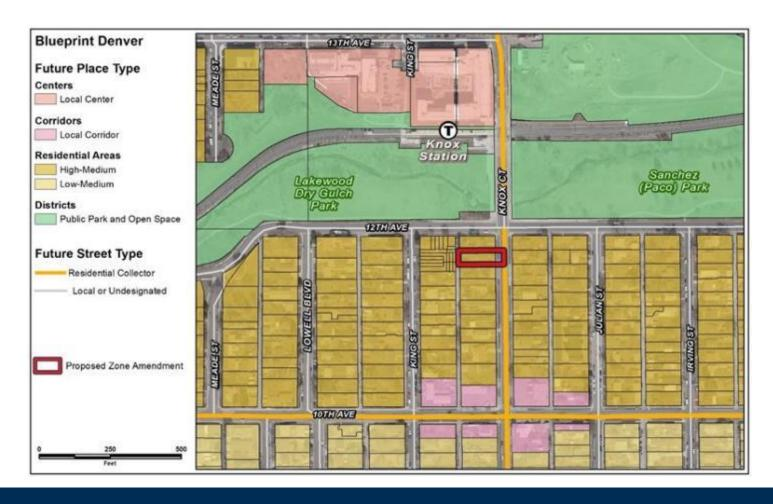




#### **Urban Neighborhood Context**

 Small multi-unit residential and mixed-use areas are typically embedded in 1-unit and 2-unit residential areas.





#### **High-Medium Residential**

- Mix of mid-scale multi-unit residential options
- Buildings generally up to 5 stories in height

#### **Future Street Type**

 Knox Court: Residential Collector





# Growth Areas Strategy: All other areas of the city

- 10% jobs by 2040
- 20% housing by 2040



• Land Use & Built Form – Housing Goal 2: Integrate missing middle housing into low and low-medium residential areas, especially those that score low in housing diversity. (p. 82).

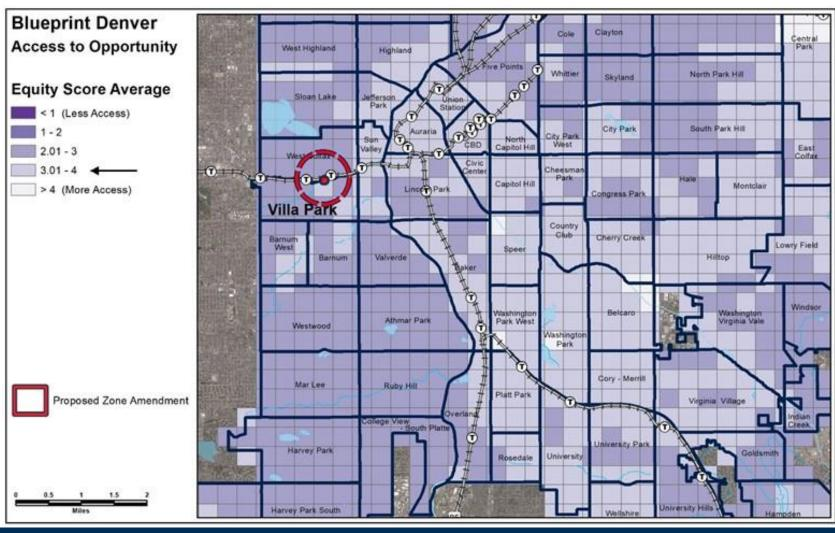


# Blueprint Denver Contains Three Major Equity Concepts

Integrating these concepts into planning and implementation will



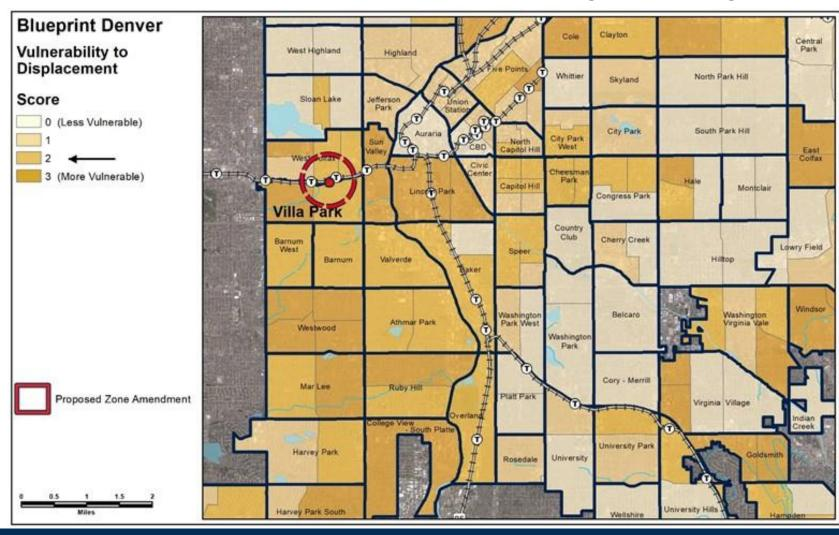




#### **Access to Opportunity**

- Generally high Access to Opportunity
- Built Environment (access to parks and fresh food)
- Access to Transit

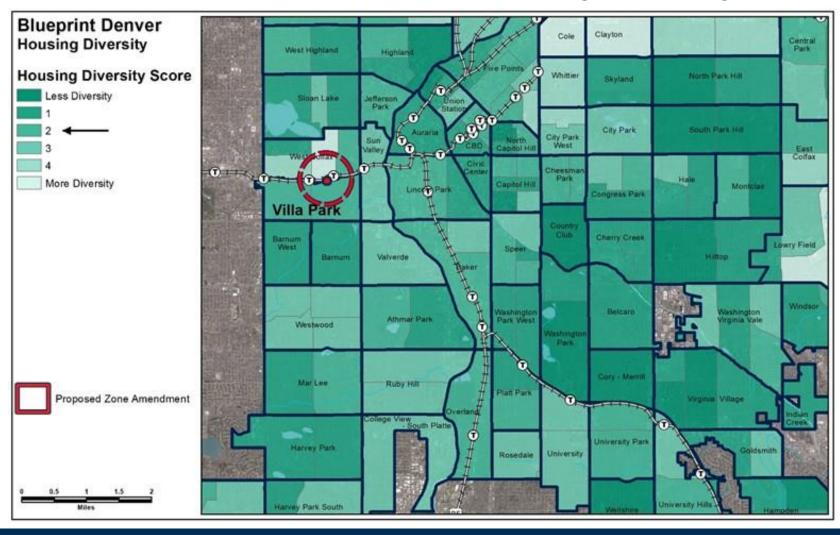




# Vulnerability to Involuntary Displacement

- Higher vulnerability
- Median household income
- Educational attainment





# **Expanding Housing Diversity**


- Lower diversity
- Higher percentage renters to owners
- Less diverse housing costs



- 1. Consistency with Adopted Plans
  - Comprehensive Plan 2040
  - Blueprint Denver (2019)
  - West NPI Plan (2023)
- 2. Uniformity of District Regulations
- 3. Further Public Health, Safety and Welfare
- 4. Justifying Circumstances
- 5. Consistency with Neighborhood Context, Zone District Purpose and Intent



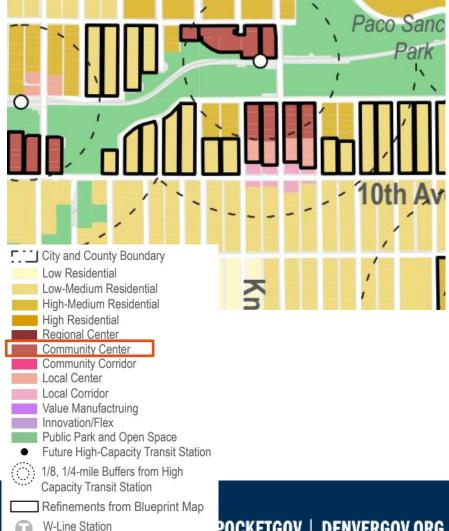
## West Area Plan





### West Area Plan







- 1. Consistency with Adopted Plans
- 2. Uniformity of District Regulations
- 3. Further Public Health, Safety and Welfare
- 4. Justifying Circumstances
- 5. Consistency with Neighborhood Context, Zone District Purpose and Intent



- 1. Consistency with Adopted Plans
- 2. Uniformity of District Regulations
- 3. Further Public Health, Safety and Welfare
- 4. Justifying Circumstances
- 5. Consistency with Neighborhood Context, Zone District Purpose and Intent



- 1. Consistency with Adopted Plans
- 2. Uniformity of District Regulations
- 3. Further Public Health, Safety and Welfare
- 4. Justifying Circumstances
- 5. Consistency with Neighborhood Context, Zone District Purpose and Intent



### **CPD** Recommendation

- CPD recommends approval, based on finding all review criteria have been met
- 1. Consistency with Adopted Plans
- 2. Uniformity of District Regulations
- 3. Further Public Health, Safety and Welfare
- 4. Justifying Circumstances
- 5. Consistency with Neighborhood Context, Zone District Purpose and Intent

