### 159 North Adams Street

20221-00258

Request: CCN with waivers to C-MX-5

City Council: July 31, 2023

Presenter: Fran Peñafiel



# Agenda

- Request
- Location and Context
- Process
- Review Criteria







### Request to Rezone from CCN w/waivers to C-MX-5



#### Location:

- Approx. 6,250 square
  feet or 0.14 acres
- Commercial/retail

### Proposal:

 Rezoning to C-RX-5 to allow residential mixed use



# Agenda

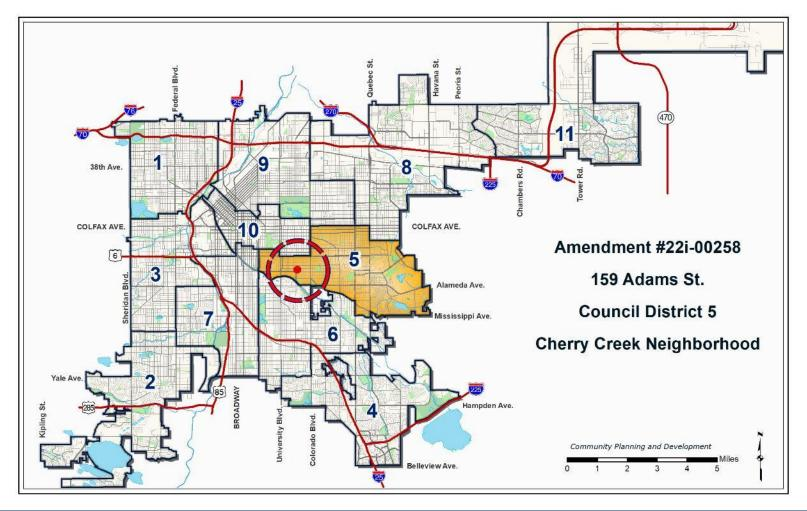
- Request
- Location and Context
- Process
- Review Criteria





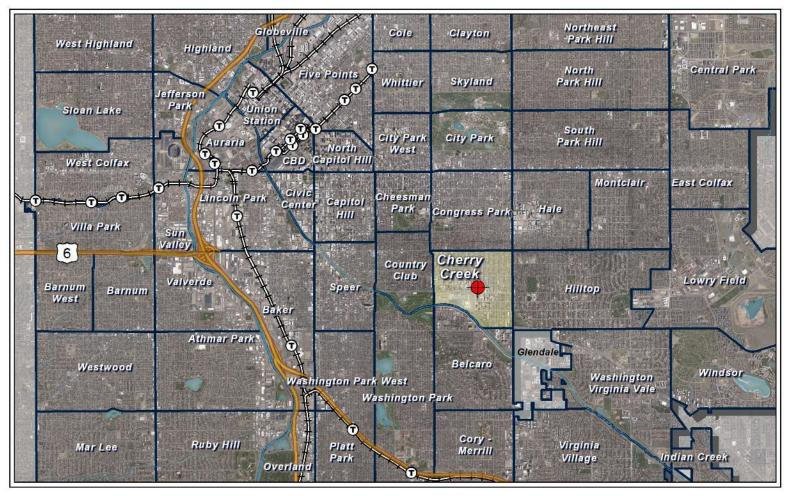


### Council District 5



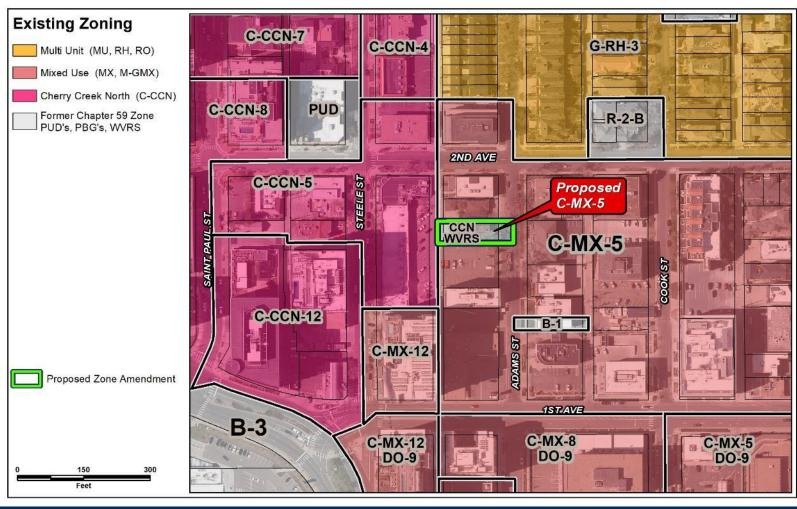


# Cherry Creek Neighborhood





## **Existing Zoning**



### Current zoning:

• I-A, UO-2

### Adjacent zoning:

- I-A, UO-2
- C-MX-8
- U-RH-2.5



## **Existing Land Use**



### Current land use:


Industrial

### Adjacent land uses:

- Industrial
- Single-unit Residential
- Two Unit Residential
- Multi unit Residential
- Public/Quasi-public



# Existing Building Form/Scale



# Agenda

- Request
- Location and Context
- Process
- Review Criteria







### **Process**

- Informational Notice: 2/28/2023
- Planning Board Public Hearing: 5/3/23

(Recommended for approval unanimously on consent agenda)

- LUTI Committee: 6/13/23
- City Council Public Hearing: 7/31/23
- Public Comment
  - Five letters of support and one in opposition from neighbors
  - One letter of support from Cherry Creek North Neighborhood Association



# Agenda

- Request
- Location and Context
- Process
- Review Criteria







- 1. Consistency with Adopted Plans
- 2. Uniformity of District Regulations
- 3. Further Public Health, Safety and Welfare
- 4. Justifying Circumstances
- 5. Consistency with Neighborhood Context, Zone District Purpose and Intent



- 1. Consistency with Adopted Plans
  - Comprehensive Plan 2040
  - Blueprint Denver (2019)
  - Cherry Creek Area Plan (2012)
- 2. Uniformity of District Regulations
- 3. Further Public Health, Safety and Welfare
- 4. Justifying Circumstances
- 5. Consistency with Neighborhood Context, Zone District Purpose and Intent



- 1. Consistency with Adopted Plans
  - Comprehensive Plan 2040
  - Blueprint Denver (2019)
  - Cherry Creek Area Plan (2012)
- 2. Uniformity of District Regulations
- 3. Further Public Health, Safety and Welfare
- 4. Justifying Circumstances
- 5. Consistency with Neighborhood Context, Zone District Purpose and Intent



# Consistency with Adopted Plans: Comprehensive Plan 2040

### **Equity**

 Equitable, Affordable and Inclusive Goal 2, Strategy A: Create a greater mix of housing options in every neighborhood for all individuals and families (p. 28).



### Climate

• Environmentally Resilient Goal 8, Strategy A: Promote infill development where infrastructure and services are already in place (p. 54).





- 1. Consistency with Adopted Plans
  - Comprehensive Plan 2040
  - Blueprint Denver (2019)
  - Cherry Creek Area Plan (2012)
- 2. Uniformity of District Regulations
- 3. Further Public Health, Safety and Welfare
- 4. Justifying Circumstances
- 5. Consistency with Neighborhood Context, Zone District Purpose and Intent



### Blueprint Denver 2019

# **Blueprint Denver Future Neighborhood Contexts GENERAL URBAN** URBAN CENTER 2ND AVE Proposed Zone Amendment **ISTAVE**

### Urban Center Neighborhood Context

- High mix of uses throughout with good street activation and connectivity
- Buildings are usually multistory with a high degree of lot coverage



### Blueprint Denver 2019



### **Regional Center**

- Typically provides a mix of office, commercial and residential uses
- Building footprints are typically larger and heights are generally up to 5 stories

### **Street Types**

- Adams St: Local or Undesignated
- 2<sup>nd</sup> Ave.: Main Street
  Collector/Mixed Use collector
- 1<sup>st</sup> Ave.: Mixed Use Collector



### Blueprint Denver 2019



# Growth Area Strategy: Regional Centers

- 30% of new housing
- 50% of new employment

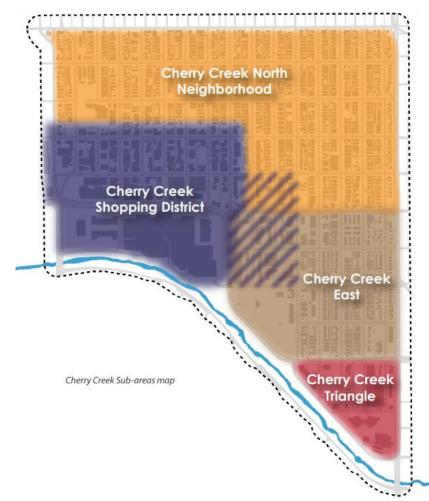
Most growth is guided to regional centers, community centers and corridors, select districts and high and medium-high intensity residential areas. Other areas of the city are still expected to see some growth, however more limited.



- 1. Consistency with Adopted Plans
  - Comprehensive Plan 2040
  - Blueprint Denver (2019)
  - Cherry Creek Area Plan (2012)
- 2. Uniformity of District Regulations
- 3. Further Public Health, Safety and Welfare
- 4. Justifying Circumstances
- 5. Consistency with Neighborhood Context, Zone District Purpose and Intent



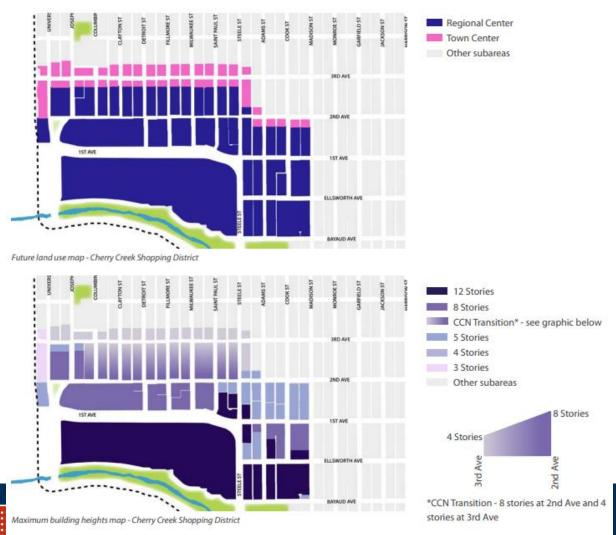
### Cherry Creek Area Plan (2012)



- Vision for transit-oriented development around light rail
- Recommends "transformation of industrial and commercial property to an active, pedestrianoriented mixed-use community" (p 14).
- Land Use: Mixed-Use Residential
  - Primary use is intended to be residential, but office and retail may also be supported
  - Mix of housing types, active ground floor and urban form



### Cherry Creek Area Plan (2012)



- Vision for transit-oriented development around light rail
- Recommends "transformation of industrial and commercial property to an active, pedestrianoriented mixed-use community" (p 14).
- Land Use: Mixed-Use Residential
  - Primary use is intended to be residential, but office and retail may also be supported
  - Mix of housing types, active ground floor and urban form

- 1. Consistency with Adopted Plans
- 2. Uniformity of District Regulations
- 3. Further Public Health, Safety and Welfare
- 4. Justifying Circumstances
- 5. Consistency with Neighborhood Context, Zone District Purpose and Intent



- 1. Consistency with Adopted Plans
- 2. Uniformity of District Regulations
- 3. Further Public Health, Safety and Welfare
- 4. Justifying Circumstances
- 5. Consistency with Neighborhood Context, Zone District Purpose and Intent



- 1. Consistency with Adopted Plans
- 2. Uniformity of District Regulations
- 3. Further Public Health, Safety and Welfare
- 4. Justifying Circumstances
- 5. Consistency with Neighborhood Context, Zone District Purpose and Intent



### **CPD** Recommendation

- CPD recommends approval, based on finding all review criteria have been met
- 1. Consistency with Adopted Plans
- 2. Uniformity of District Regulations
- 3. Further Public Health, Safety and Welfare
- 4. Justifying Circumstances
- 5. Consistency with Neighborhood Context, Zone District Purpose and Intent

