

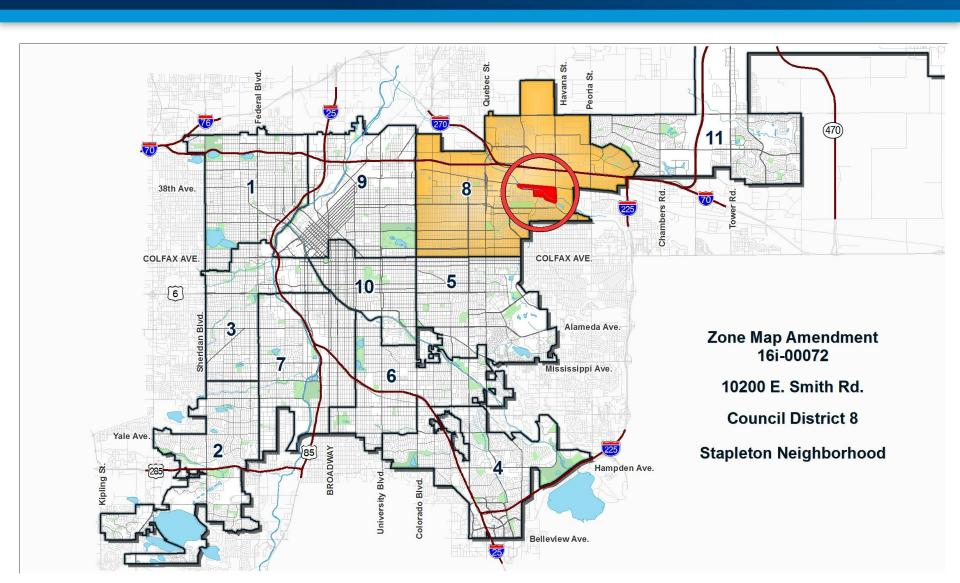
# 10200 Smith Road, 9507 E. 35th Avenue 2016I-00072

OS-B to OS-A



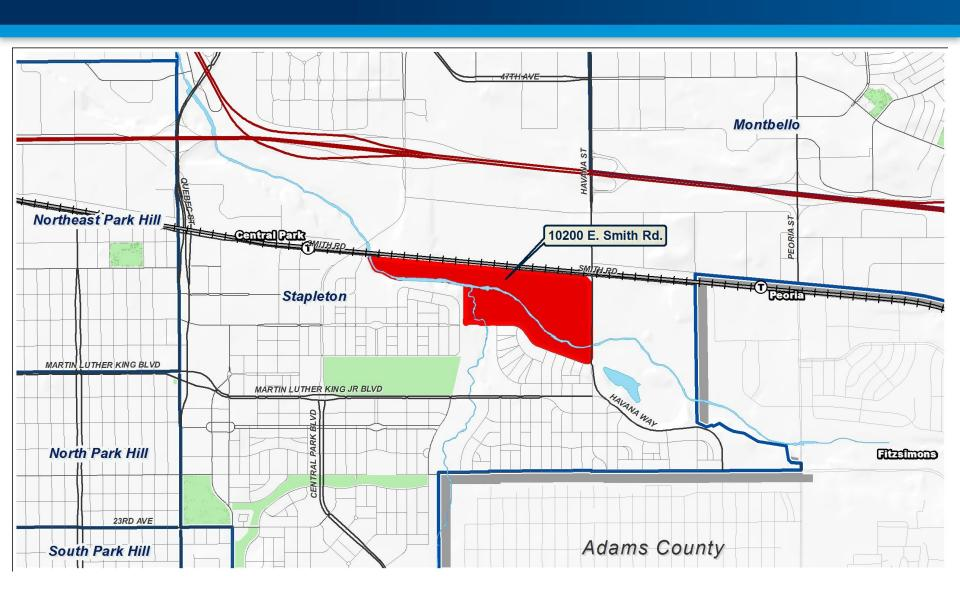


### **Council District 8**



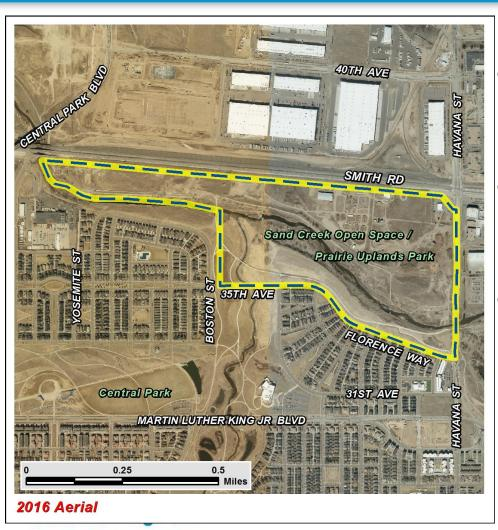


## **Stapleton Neighborhood**





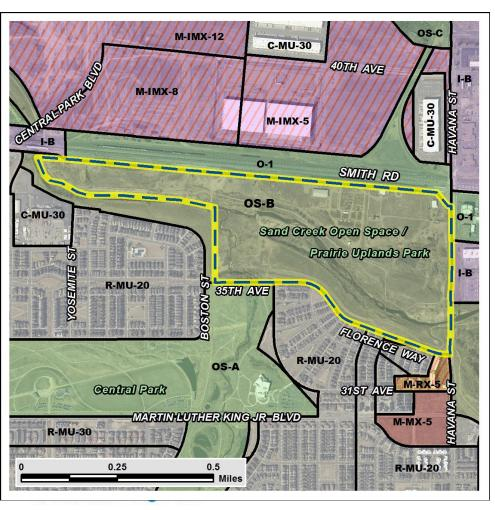




- 10200 Smith Rd, 9507 E. 35<sup>th</sup> Avenue
- SW corner of Smith Rd and Havana St
- Stapleton
   Development Plan area







#### 10200 Smith Road

- 4,492,976 SF (103 acres)
- Warehouse, Urban Garden,
   Open Space

#### 9507 E. 35th Avenue

- 1,983,314 SF (46 acres)
- Open space

#### **Property Owner:**

Requesting rezoning due to recent city acquisition

Rezone from OS-B to OS-A



# Request: OS-A Open Space Public Parks District

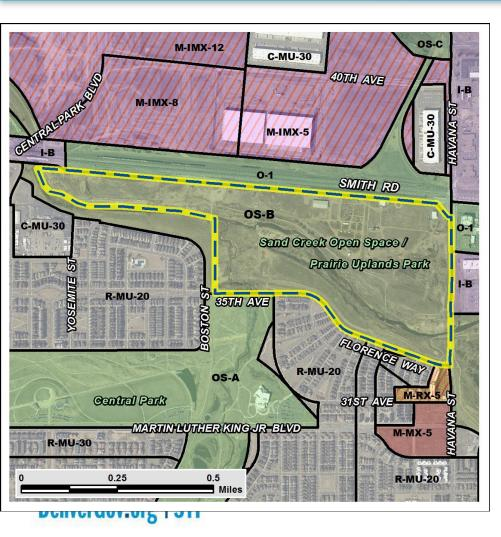


- Protect and preserve parks
- Specifically for parks owned, operated, or maintained by the City
- OS-B (current zoning of subject property) is for non city owned parks and open space

DenverGov.org 311



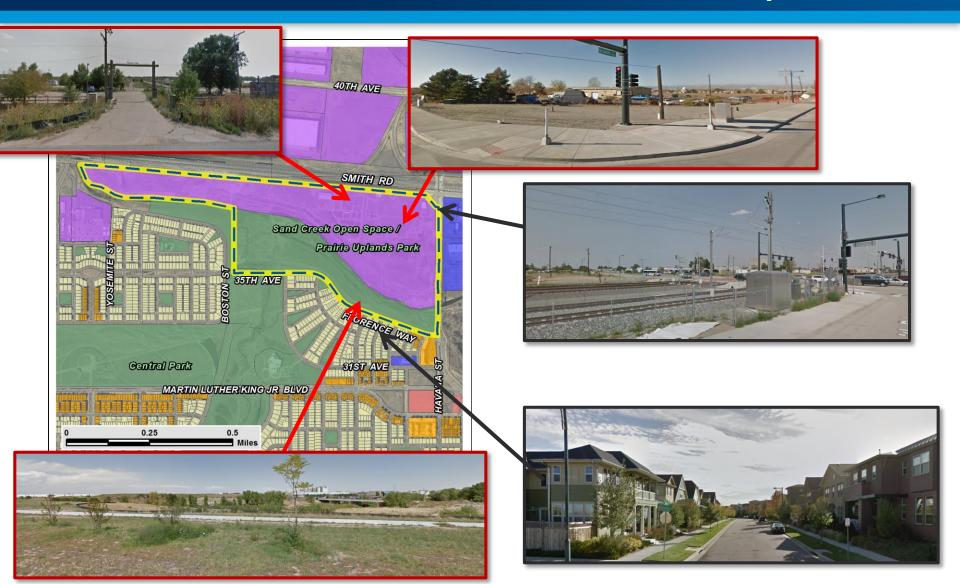
# Existing Context – Zoning



- Subject site: OS-B
- Surrounding sites:
  - -0-1
  - OS-A
  - -0S-1
  - R-MU-20 w/c
  - M-RX-5
  - C-MU-30
  - U0-1
  - I-B



# Existing Context – Form/Scale







- Planning Board
  - January 4, 2017 Recommended approval by a vote of 7-0
- City Council
  - First Reading: February 6, 2017
  - Action: March 6, 2017



- 1. Consistency with Adopted Plans
- 2. Uniformity of District Regulations
- 3. Further Public Health, Safety and Welfare
- 4. Justifying Circumstances
- 5. Consistency with Neighborhood Context, Zone District Purpose and Intent



- 1. Consistency with Adopted Plans
  - Comprehensive Plan 2000
  - Blueprint Denver: A Land Use and Transportation Plan
  - Denver Parks Game Plan (2003)
  - Stapleton Development Plan (1995)
  - Central Park Boulevard Station Area Plan (2012)
- 2. Uniformity of District Regulations
- 3. Further Public Health, Safety and Welfare
- 4. Justifying Circumstances
- 5. Consistency with Neighborhood Context, Zone District Purpose and Intent





# Review Criteria: Consistency with Adopted Plans



#### Blueprint Denver (2002)

- Land Use Concept:
  - Park and Open Space
- Area of Stability
  - Changes in zoning are appropriate to align existing conditions with zone district
  - Current OS-B zoning inconsistent with city ownership



- 1. Consistency with Adopted Plans
  - CPD finds the rezoning is consistent with Comprehensive Plan 2000, Blueprint Denver: A Land Use and Transportation Plan, Stapleton Development Plan
- 2. Uniformity of District Regulations
- 3. Further Public Health, Safety and Welfare
- 4. Justifying Circumstances
- 5. Consistency with Neighborhood Context, Zone District Purpose and Intent





- 1. Consistency with Adopted Plans
- 2. Uniformity of District Regulations
- 3. Further Public Health, Safety and Welfare
- 4. Justifying Circumstances
  - CPD finds that the rezoning is consistent with the changed condition of the recent city acquisition of the subject properties.
- 5. Consistency with Neighborhood Context, Zone District Purpose and Intent



- 5. Consistency with Neighborhood Context, Zone District Purpose and Intent
  - OS-A zone district purpose is for city-owned, operated, or maintained property.
  - The November 2015 city acquisition of the subject properties from private ownership creates inconsistency with the current OS-B zoning, which is for parks and open space not owned by the city



#### **CPD Recommendation**

# CPD recommends Approval, based on finding all review criteria have been met

- 1. Consistency with Adopted Plans
- 2. Uniformity of District Regulations
- 3. Further Public Health, Safety and Welfare
- 4. Justifying Circumstances
- Consistency with Neighborhood Context,Zone District Purpose and Intent