#### **Community Planning and Development**

Planning Services



201 W. Colfax Ave., Dept. 205 Denver, C0 80202 p: 720.865.2915 f: 720.865.3052 www.denvergov.org/CPD

TO:	Land Use, Transportation & Infrastructure Committee
FROM:	Sara White, AICP, Associate City Planner
DATE:	February 16, 2017
RE:	Official Zoning Map Amendment Application #2016I-00130

#### **Staff Report and Recommendation**

Based on the criteria for review in the Denver Zoning Code, Staff recommends approval for Application #2016I-00130.

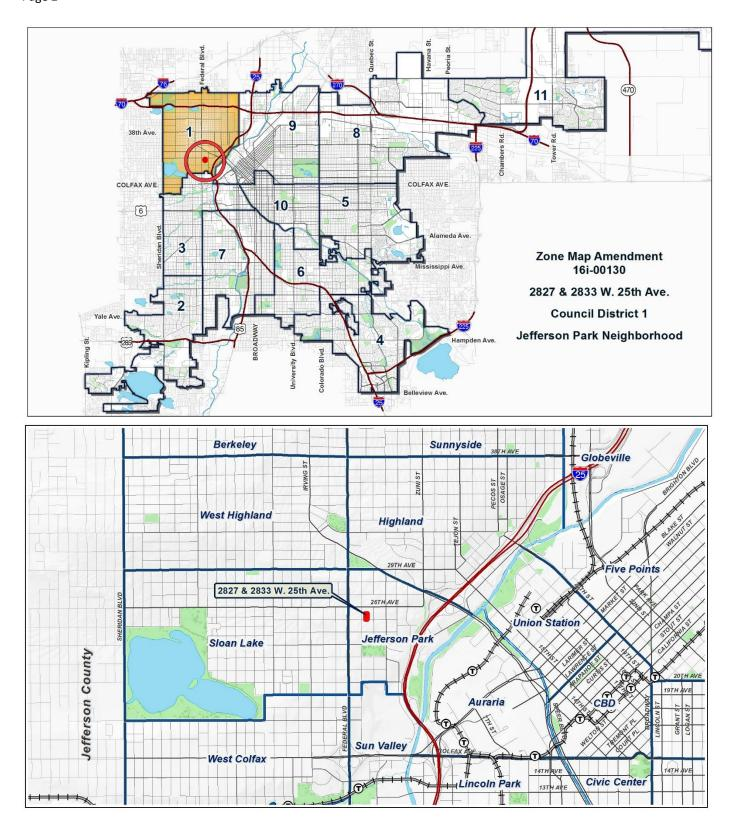
#### **Request for Rezoning**

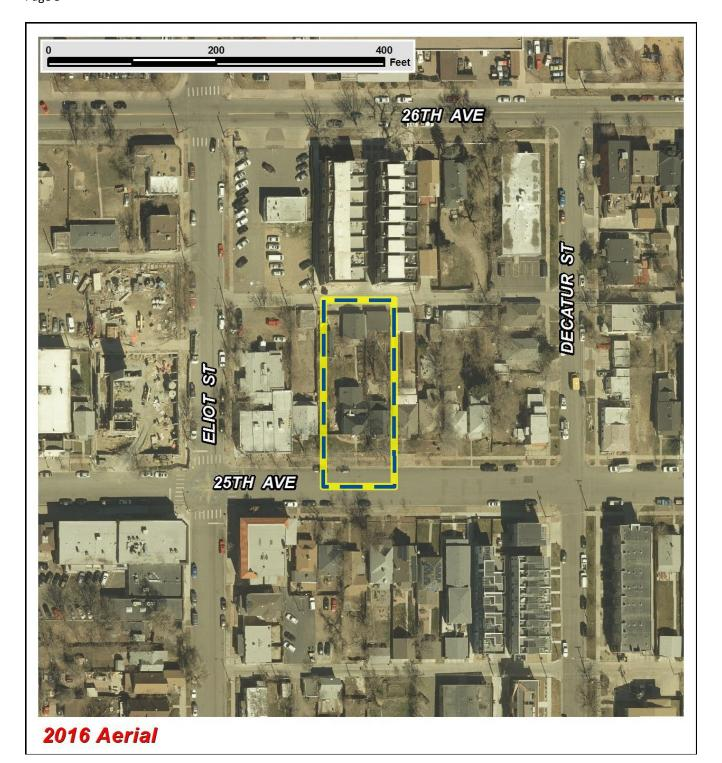
Address: Neighborhood/Council District: RNOs:	2827 & 2833 West 25 <sup>th</sup> Avenue Jefferson Park / Council District 1 Jefferson Park United Neighbors, United North Side Neighborhood, Federal Boulevard Corridor Improvement Partnership, Denver Neighborhood Association Inc., Denver Urban Resident Association, Inter-Neighborhood Cooperation (INC)
Area of Property:	15,312 square feet
Current Zoning:	G-MU-3, UO-3
Proposed Zoning:	G-MS-3
Property Owner(s):	Jaman Solutions, LLC
Owner Representative:	City Councilman Rafael Espinoza

#### **Summary of Rezoning Request**

- The subject property is located on West 25<sup>th</sup> Avenue, just east of Eliot street in the Jefferson Park neighborhood.
- The properties to be rezoned consist of two single family homes and detached accessory structures.
- The proposed rezoning will allow for the property owners to develop neighborhood serving mixed use that will expand upon the existing commercial node at 25<sup>th</sup> and Eliot.
- The <u>G-MS-3 (G</u>eneral Urban, <u>M</u>ain <u>S</u>treet, <u>3</u> story) zone district is intended for use in the General Urban Neighborhood Context and is characterized by multi-unit, single-unit, and two-unit residential uses in a variety of building forms as well as low-scale commercial areas embedded within residential areas. Further details of the zone district can be found in Article 6 of the Denver Zoning Code (DZC).
- The current Historic Structure Use Overlay District, UO-3, allows additional uses for Historic Structures. These additional uses are allowed in the proposed G-MS-3 zone district, and the structures are not Historic, so the UO-3 will be removed and will no longer apply if the property is rezoned.







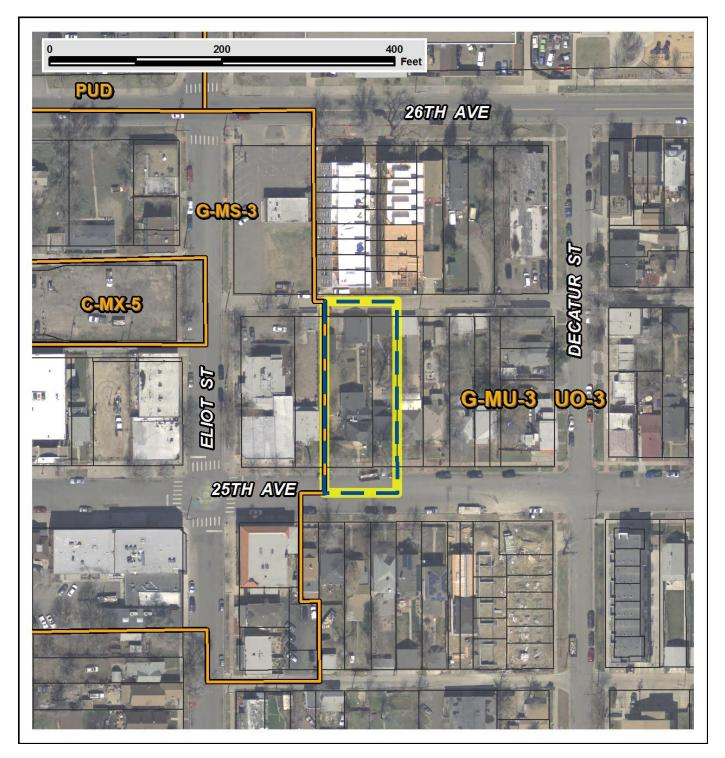
## **Existing Context**

The Jefferson Park neighborhood primarily consists of a residential core, bounded by areas that transition to surrounding commercial and entertainment districts, as well as the large central park. It is generally consistent with the General Urban Neighborhood Context with small-scale neighborhood commercial areas embedded within or bordering residential areas. Located in central-western Jefferson Park, the property lies on the boundary of a neighborhood commercial node and the residential core. The subject property is 2 blocks east of the Federal Boulevard corridor, which provides access to high frequency transit services.

	Existing Zoning	Existing Land Use	Existing Building Form/Scale	Existing Block, Lot, Street Pattern	
Site	G-MU-3, UO-3	Single family residential	<ul><li>2 single family houses</li><li>with detached garages. 1-</li><li>2 stories</li></ul>	Generally regular grid of streets; Block sizes and shapes	
North	G-MU-3, UO-3	Multi-family residential	3 story inward facing multi-family residential, O' setback from alley	are consistent and rectangular. Vehicle parking to the	
South	G-MU-3, UO-3	Single family residential	Single family houses, 1-2 stories	side or rear of buildings (alley access).	
East	G-MU-3, UO-3	Single family residential, multi- family residential	Single family houses, planned 3 story multi- family buildings		
West	G-MS-3	Mixed-use, restaurant, multi- family residential, single-family residential	Mixed use commercial buildings, newly constructed apartment building, 1-3 stories, 0' setbacks. Federal commercial corridor 2 blocks away.		

The following table summarizes the existing context proximate to the subject site:

## 1. Existing Zoning



The current G-MU-3 is a multi-unit zone district allowing urban house, duplex, row house, garden court, and apartment building forms. It has a maximum building height of 3 stories and 40 feet. The zone district is a residential district, not allowing for new commercial uses to be established. It establishes additional standards for Garden Court and Apartment buildings forms that are adjacent to protected districts. For more details of the zone district, see DZC Section 6.2.5.



## 2. Existing Land Use Map

## **3. Existing Building Form and Scale** *Photos from Google street view*











## **Summary of City Agency Referral Comments**

As part of the DZC review process, the rezoning application is referred to potentially affected city agencies and departments for comment. A summary of agency referral responses follows:

Assessor: Approved – No Comments

**Asset Management:** Approved – No Comments

Denver Public Schools: Approved – No Comments

**GIS:** Approved – No Comments

#### Environmental Health (Dave Erickson): Approved - See Comments

Notes. DEH is not aware of environmental concerns that would impact the rezoning and does not object to the request. However, dry cleaners have historically been located near the property and impacted soil and groundwater could be encountered during redevelopment activities.

General Notes: Most of Colorado is high risk for radon, a naturally occurring radioactive gas. Due to concern for potential radon gas intrusion into buildings, DEH suggests installation of a radon mitigation system in structures planned for human occupation or frequent use. It may be more cost effective to install a radon system during new construction rather than after construction is complete.

Denver's Noise Ordinance (Chapter 36–Noise Control, Denver Revised Municipal Code) identifies allowable levels of noise. Properties undergoing Re-Zoning may change the acoustic environment, but must maintain compliance with the Noise Ordinance. Compliance with the Noise Ordinance is based on the status of the receptor property (for example, adjacent Residential receptors), and not the status of the noise-generating property. Violations of the Noise Ordinance commonly result from, but are not limited to, the operation or improper placement of HV/AC units, generators, and loading docks. Construction noise is exempted from the Noise Ordinance during the following hours, 7am–9pm (Mon–Fri) and 8am–5pm (Sat & Sun). Variances for nighttime work are allowed, but the variance approval process requires 2 to 3 months. For variance requests or questions related to the Noise Ordinance, please contact Paul Riedesel, Denver Environmental Health (720-865-5410).

Scope & Limitations: DEH performed a limited search for information known to DEH regarding environmental conditions at the subject site. This review was not intended to conform to ASTM standard practice for Phase I site assessments, nor was it designed to identify all potential environmental conditions. In addition, the review was not intended to assess environmental conditions for any potential right-of-way or easement conveyance process. The City and County of Denver provides no representations or warranties regarding the accuracy, reliability, or completeness of the information provided.

Parks and Recreation: Approved – No Comments

Public Works – ROW – Surveyor (Jon Spirk): Legal Approved

#### Public Works - Wastewater: Approved - See Comments

There is no objection to the rezone, however applicant should be under notice that the Public Works will not approve any development of this property without assurance that there is sufficient sanitary and storm sewer capacity. A sanitary study and drainage study may be necessary. These studies may result in a requirement for the developer to install major infrastructure improvements or a limit to development if current infrastructure is insufficient.

**Development Services:** Approved – No Comments

**Office of Economic Development:** Approved – No Comments

City Attorney's Office: Approved - No Comments

## **Public Review Process**

- CPD staff provided Informational notice of receipt of the rezoning application to affected members of City Council and registered neighborhood organizations on December 1, 2016.
- The property has been legally posted for a period of 15 days announcing the February 1, 2017, Denver Planning Board public hearing, and written notification of the hearing was sent to all affected registered neighborhood organizations and City Council members. Planning Board voted 7-1 to recommend approval of the request at their February 1, 2017 meeting.
- Following Planning Board review, the rezoning application is referred to the Land Use, Transportation and Infrastructure Committee of the City Council for review at a public meeting. The Committee meeting is scheduled for February 21, 2017
- Following committee review, the rezoning application is typically referred to the full City Council for final action at a public hearing, which is tentatively scheduled for April 3, 2017.
- Other Public Outreach and Input
  - Registered Neighborhood Organizations (RNOs)
    - Jefferson Park United Neighbors, a registered neighborhood organization, submitted a letter of support with the application and an additional updated letter dated February 13.
  - Other Public Comment
    - Letter of opposition received from adjacent neighbor with concern about potential development under the proposed rezoning being out of context with the area.
    - Letter of support received from the Federal Boulevard Business Improvement District.
    - Email received with questions about the historic nature of the property. No stated position.

## **Criteria for Review / Staff Evaluation**

The criteria for review of this rezoning application are found in DZC, Sections 12.4.10.7 and 12.4.10.8, as follows:

#### DZC Section 12.4.10.7

- 1. Consistency with Adopted Plans
- 2. Uniformity of District Regulations and Restrictions
- 3. Public Health, Safety and General Welfare

#### DZC Section 12.4.10.8

- 1. Justifying Circumstances
- 2. Consistency with Neighborhood Context Description, Zone District Purpose and Intent Statements

### 1. Consistency with Adopted Plans

The following adopted plans apply to this property:

- Denver Comprehensive Plan 2000
- Blueprint Denver (2002)
- Jefferson Park Neighborhood Plan (2005)

#### **Denver Comprehensive Plan 2000**

The proposal is consistent with many Denver Comprehensive Plan strategies, including:

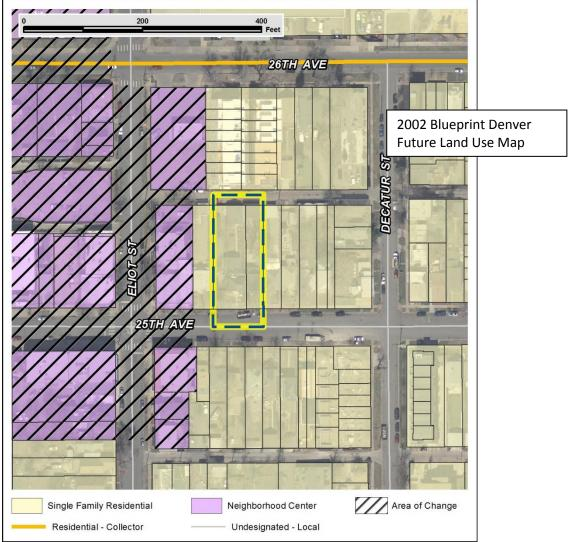
- Environmental Sustainability Strategy 2-F Conserve land by promoting infill development with Denver at sites where services and infrastructure are already in place; designing mixed use communities and reducing sprawl so that residents can live, work and play within their own neighborhoods.
- Land Use Strategy 3-B Encourage quality infill development that is consistent with the character of the surrounding neighborhood; that offers opportunities for increased density and more amenities; and that broadens the variety of compatible uses.
- Land Use Strategy 3-C Identify and enhance focal points in the neighborhoods, and encourage the development of such focal points where none exist.
- Mobility Strategy 4-E Continue to promote mixed-use development, which enables people to live near work, retail and services.
- Legacies 3-A Identify areas in which increased density and new uses are desirable and can be accommodated.

The proposed map amendment will enable mixed-use development at an infill location where services and infrastructure are already in place. The G-MS zone districts broaden the variety of uses and encourages neighborhood-focused development. The rezoning is consistent with these plan recommendations.

#### **Blueprint Denver**

According to the 2002 Plan Map adopted in Blueprint Denver, this site has a concept land use of Single Family Residential and is located in an Area of Stability.





Single Family Residential areas have single-family as the predominant residential type. They have densities fewer than 10 units per acre neighborhood-wide and the employment base is significantly smaller than the housing base. Although the proposed G-MS-3 zone district allows more than just residential uses, its limited application adjacent to a node already zoned G-MS-3 will not affect the overall character of Single Family Residential designated area of Jefferson Park. Blueprint Denver calls for a small, but not inexistent employment base. Additionally, the boundaries of the land use building blocks provided in the plan are not fixed; some areas are in a state of transition (p.38). Given that Blueprint Denver is a citywide plan and that the small area plan provides finer grained recommendations, the request is generally consistent with Blueprint Denver's land use building block recommendations.

#### Area of Change / Area of Stability

As noted, the site is in an Area of Stability. In general, "The goal for Areas of Stability is to identify and maintain the character of an area while accommodating some new development and redevelopment" (p. 127).

The rezoning application is consistent with the Blueprint Denver Area of Stability recommendations. The G-MS-3 zone district allows for limited development adjacent to an existing small-scale commercial node while also respecting the scale of the existing surrounding residential.

#### **Street Classifications**

Blueprint Denver classifies West 25<sup>th</sup> Avenue as an Undesignated Local street. According to Blueprint Denver, "local streets are influenced less by traffic volumes and are tailored more to providing local access." The low-scale G-MS-3 zone district proposed is appropriate for the smaller scale neighborhood development intended along local streets.

In summary, the proposed map amendment to G-MS-3 will enable low-scale development in an area that Blueprint Denver identifies as appropriate for neighborhood access.

#### Small Area Plan: Jefferson Park Neighborhood Plan

The 2005 Jefferson Park Neighborhood Plan (JPNP) was adopted by City Council in July 2005, and applies to the subject property. The format of the JPNP includes framework plan recommendations that apply throughout the planning area and subarea recommendations that apply in smaller subareas.

#### JPNP Framework Plan Goals and Recommendations

- Maintain and enhance the character and identity of the historic Jefferson Park neighborhood (p. 25)
- "Create focal points within the neighborhood. The primary focal point is Jefferson Park, and a secondary focal point is the neighborhood commercial area at West 25<sup>th</sup> and Eliot" (p. 25).
- "Develop the potential of West 25<sup>th</sup> Avenue as the principal neighborhood corridor anchored at one end by the West 25<sup>th</sup> and Eliot neighborhood commercial area and at the other by redevelopment at Diamond Hill." (p. 36)

The proposed G-MS-3 zone district at this location will expand and enhance the commercial node at West 25<sup>th</sup> and Eliot. By expanding this neighborhood focal point to the proposed extent, West 25<sup>th</sup> will continue to be a principle neighborhood street, enhanced by the design and transparency requirements provided for in Main Street zone districts.

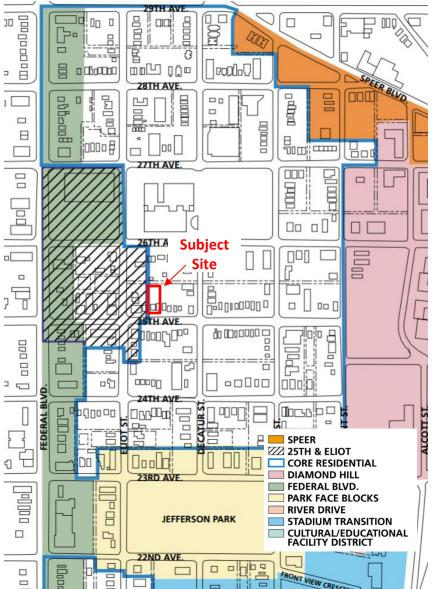
#### JPNP Subarea Goals and Recommendations

Although the plan maps the subject sites as part of the Core Residential subarea, they are directly adjacent to the 25<sup>th</sup> and Eliot subarea. The plan acknowledges that "boundaries between the sub-areas are not absolute and that characteristics overlap sub-area boundaries." (p.38) In the attached comment letter, the Jefferson Park United Neighbors registered neighborhood organization reinforces this plan acknowledgment, stating that "expanding the commercial zone westward [sic] down 25<sup>th</sup> creates the commercial focal point that is the goal in the Plan." Given the documented desire of the neighborhood to encourage the 25<sup>th</sup> and Eliot commercial node to expand further east on 25<sup>th</sup> Avenue, it is appropriate to evaluate the subject site under the desired goals of the 25<sup>th</sup> and Eliot subarea.

• "The vision for the

neighborhood commercial subarea includes older buildings that will have been carefully restored and vacant lots developed in a manner that reinforces the historic character of this small neighborhood commercial district." (p.48)

- "Strengthen the neighborhood retail center to support the neighborhood as a self-contained community with a healthy activity center." (p.50)
- "Minimize impacts of new development, redevelopment, and new uses on the residential core of the neighborhood." (p.50)
- "Encourage new construction to be mixed use with residential and retail." (p.50)
- "New buildings in this area should be compatible in scale and character with the existing buildings." (p.51)
- "Allow either residential or commercial use in existing residential properties." (p.51)



Although no zone district requires a mix of uses, the proposed Main Street district does allow for a variety of uses to be mixed in a single structure. The standards for the Shopfront building form requiring 75% build-to, 60% primary street transparency, and pedestrian access from the primary street will ensure that new construction will be of a similar, pedestrian-friendly character of the existing mixed use buildings at 25<sup>th</sup> and Eliot. The 3 story height limit will provide appropriate transition into the adjacent residential area, which is also a 3 story zone district. The proposed G-MS-3 zone district is appropriate to achieve the character and goals of the 25<sup>th</sup> and Eliot subarea.

## 2. Uniformity of District Regulations and Restrictions

The proposed rezoning to G-MS-3 will result in the uniform application of zone district building form, use and design regulations.

## 3. Public Health, Safety and General Welfare

The proposed official map amendment furthers the public health, safety, and general welfare of the City, primarily through implementation of the city's adopted land use plans.

## 4. Justifying Circumstance

The application identifies several changed or changing conditions as the Justifying Circumstance under DZC Section 12.4.10.8.A.4, "The land or its surrounding environs has changed or is changing to such a degree that it is in the public interest to encourage a redevelopment of the area or to recognize the changed character of the area." As discussed above, many adopted plan recommendations state that some redevelopment of the area is desired. Additionally, there has been a significant amount of residential redevelopment within the Jefferson Park neighborhood. The additional density created from the new units creates a need for additional neighborhood services for the new residents. This is an appropriate justifying circumstance for the expansion of the existing neighborhood commercial node that is proposed in this rezoning.

### 5. Consistency with Neighborhood Context Description, Zone District Purpose and Intent Statements

The requested G-MS-3 zone district is within the General Urban Neighborhood Context. The neighborhood context generally consists of multi-unit residential, single-unit and two-unit residential as well as low-scale commercial areas embedded within residential areas (DZC, Division 6.1). The current zone district, G-MU-3, is also within the General Urban Neighborhood Context. The proposed rezoning to G-MS-3 is consistent with the neighborhood context description.

According to the zone district intent stated in the Denver Zoning Code, the G-MS-3 district "applies to primarily local or collector street corridors, or may be embedded within a commercial shopping center or mixed-use area, where a building scale of 1 to 3 stories is desired" (DZC Section 6.2.5.2.A). The street

classifications and desired building heights in this area are consistent with the zone district purpose and intent statements.

### **Staff Recommendation**

Based on the analysis set forth above, CPD staff finds that the application for rezoning the property located at 2827 and 2833 W. 25<sup>th</sup> Ave. to a G-MS-3 zone district meets the requisite review criteria. Accordingly, staff recommends **approval.** 

#### **Attachments**

- 1. Application, including JPUN letter of support
- 2. Additional letters of public comment





**REZONING GUIDE** 

**Rezoning Application Page 1 of 3** 

## **Zone Map Amendment (Rezoning) - Application**

PROPERTY OWNER	R INFORMATION*
CHECK IF POINT O	F CONTACT FOR APPLICATION
Property Owner Name	Jaman Solutions, LLC
Address	2827 & 2833 W 25th Ave
City, State, Zip	Denver, CO 80211
Telephone	(303)925-1806
Email	spham@jamansolutions.com
*If More Than One P	roperty Owner: mendment applications shall be initiated

PROPERTY OWNER(S) REPRESENTATIVE**				
Representative Name	Councilman Rafael Espinoza			
Address	1437 Bannock St #451			
City, State, Zip	Denver, CO 80202			
Telephone	720-337-7701			
Email	rafael.espinoza@denvergov.org			
**Property owner shall provide a written letter authorizing the repre- sentative to act on his/her behalf.				

All standard zone map amendment applications shall be initiated by all the owners of at least 51% of the total area of the zone lots subject to the rezoning application, or their representatives authorized in writing to do so. See page 3.

Please attach Proof of Ownership acceptable to the Manager for each property owner signing the application, such as (a) Assessor's Record, (b) Warranty deed or deed of trust, or (c) Title policy or commitment dated no earlier than 60 days prior to application date.

## SUBJECT PROPERTY INFORMATION

	and the second sec	the second secon	
Location (address and/or boundary description):	2827 & 2833 W 25th Ave, Denver CO 80211		
Assessor's Parcel Numbers:	2321-06-012 & 2321-06-010		
Area in Acres or Square Feet:	15,312 s.f.		
Current Zone District(s):	G-MU-3, UO-3		
PROPOSAL			
Proposed Zone District:	G-MS-3 (not keeping overlay)		
Does the proposal comply with the minimum area requirements specified in DZC Sec. 12.4.10.3:	Ves	No	

Last	upda	ed:	Sept	ember	29.	2015	

## Return completed form to rezoning@denvergov.org



#### **COMMUNITY PLANNING & DEVELOPMENT**

# **REZONING GUIDE**

**Rezoning Application Page 2 of 3** 

<b>REVIEW CRITERIA</b>	
Concrol Daview Crite	Consistency with Adopted Plans: The proposed official map amendment is consistent with the City's adopted plans, or the proposed rezoning is necessary to provide land for a community need that was not anticipated at the time of adoption of the City's Plan.
General Review Crite- ria: The proposal must comply with all of the general review criteria	Please provide an attachment describing relevant adopted plans and how proposed map amendment is consistent with those plan recommendations; or, describe how the map amendment is necessary to provide for an unanticipated community need.
DZC Sec. 12.4.10.7	✓ Uniformity of District Regulations and Restrictions: The proposed official map amendment results in regulations and restrictions that are uniform for each kind of building throughout each district having the same classification and bearing the same symbol or designation on the official map, but the regulations in one district may differ from those in other districts.
	Public Health, Safety and General Welfare: The proposed official map amendment furthers the public health, safety, and general welfare of the City.
Additional Review Cri- teria for Non-Legislative Rezonings: The proposal must comply with both of the additional review criteria DZC Sec. 12.4.10.8	<ul> <li>Justifying Circumstances - One of the following circumstances exists:</li> <li>The existing zoning of the land was the result of an error.</li> <li>The existing zoning of the land was based on a mistake of fact.</li> <li>The existing zoning of the land failed to take into account the constraints on development created by the natural characteristics of the land, including, but not limited to, steep slopes, floodplain, unstable soils, and inadequate drainage.</li> <li>✓ The land or its surroundings has changed or is changing to such a degree that it is in the public interest to encourage a redevelopment of the area to recognize the changed character of the area.</li> <li>It is in the public interest to encourage a departure from the existing zoning through application of supplemental zoning regulations that are consistent with the intent and purpose of, and meet the specific criteria stated in, Article 9, Division 9.4 (Overlay Zone Districts), of this Code.</li> <li>Please provide an attachment describing the justifying circumstance.</li> <li>✓ The proposed official map amendment is consistent with the description of the applicable neighborhood context, and with the stated purpose and intent of the proposed Zone District.</li> </ul>
REQUIRED ATTACH	
	g required attachments are submitted with this application:
<ul> <li>✓ Legal Description (rec</li> <li>✓ Proof of Ownership D</li> <li>✓ Review Criteria</li> </ul>	juired to be attached in Microsoft Word document format) ocument(s)
ADDITIONAL ATTAC	HMENTS
Please identify any addition	nal attachments provided with this application:
Written Authorization	to Represent Property Owner(s)
Please list any additional at	
Statement from RN	O - Jefferson Park United Neighbors
Last updated: September 29, 201	5 Return completed form to rezoning@denvergov.org



### Return completed form to rezoning@denvergov.org

201 W. Colfax Ave., Dept. 205 Denver, CO 80202

720-865-2974 · rezoning@denvergov.org



#### **COMMUNITY PLANNING & DEVELOPMENT**

# **REZONING GUIDE**

**Rezoning Application Page 3 of 3** 

## PROPERTY OWNER OR PROPERTY OWNER(S) REPRESENTATIVE CERTIFICATION/PETITION

We, the undersigned represent that we are the owners of the property described opposite our names, or have the authorization to sign on behalf of the owner as evidenced by a Power of Attorney or other authorization attached, and that we do hereby request initiation of this application. I hereby certify that, to the best of my knowledge and belief, all information supplied with this application is true and accurate. I understand that without such owner consent, the requested official map amendment action cannot lawfully be accomplished.

Property Owner Name(s) (please type or print legibly)	Property Address City, State, Zip Phone Email	Property Owner In- terest % of the Area of the Zone Lots to Be Rezoned	Please sign below as an indication of your consent to the above certification statement (must sign in the exact same manner as title to the property is held)	Date	Indicate the type of owner- ship documen- tation provided: (A) Assessor's record, (B) war- ranty deed or deed of trust, (C) title policy or commitment, or (D) other as approved	Property owner repre- sentative written authori- zation? (YES/NO)
<b>EXAMPLE</b> John Alan Smith and Josie Q. Smith	123 Sesame Street Denver, CO 80202 (303) 555-5555 sample@sample.gov	100%	John Alan Smith Josie O. Smith	01/01/12	(A)	NO
			member of City Co per DZC Section 1			

Last updated: February 4, 2015

Return completed form to rezoning@denvergov.org



## 2827 & 2833 W 25th Ave, Denver Colorado, 80211

## Legal Description:

Parcel A

Lot 18, except rear 8 feet of said lot, Block 25 Town of Highland, City and County of Denver, State of Colorado.

Parcel B

Lot 17 and the east 28 feet of Lot 16, except the rear 8 feet thereof, Block 25 Town of Highland, City and County of Denver, State of Colorado.

## Proof of Ownership: 2827 & 2833 W 25<sup>th</sup> Ave, Denver Colorado, 80211

## Parcel A

#### 2827 W 25TH AVE

Owner Schedule Number Legal Description Property Type Tax District

		JAMAN SOLUTIONS LLC 0232106012000 14910 W EVANS PL LAKEWOOD , CO 80228-8463	TOWN OF HIGHLAND 02321 B25 L18EXC R
roperty Summary	Assessment Data		
ummary			
Style:	ONE-STORY	Reception No:	2016114400
Recording Date:	8/25/2016	Building Sqr. Foot:	828
Bedrooms:	2	Sale Price:	001750000
Mill Levy:	78.127	Basement/Finish:	252/0
Lot Size:	5,220	Zoning Used for Valuation:	GMU
/ear Built:	1886	Document Type:	sw
		Baths Full/Half:	1/0
Note: Valuation zor	ning may be different from City's new zoning code.		

## Parcel B

#### 2833 W 25TH AVE

		JAMAN SOLUTIONS LLC 0232106010 14910 W EVANS PL LAKEWOOD, CO 80228-6463	000 TOWN OF HIGHLAND B25 L17 & E 28FT O
Property Summary	Assessment Data		
Summary			
Style:	TWO-STORY	Reception No:	2016114400
Recording Date:	8/25/2016	Building Sqr. Foot:	1943
Bedrooms:	2	Sale Price:	001750000
Mill Levy:	78.127	Basement/Finish:	0/0
Lot Size:	10,100	Zoning Used for Valuation:	GMU
Year Built:	1891	Document Type:	sw
		Baths Full/Half:	3/0
Note: Valuation zo	ning may be different from City's new zoning code.		



#### **Special Warranty Deed**

(Pursuant to 38-30-115 C.R.S.)

State Documentary Fee Date:

\$ 175.00

THIS DEED, made on <u>SSIN</u> by ROCKING HORSE, LLC, A COLORADO LIMITED LIABILITY COMPANY Grantor(s), of the CITY AND County of DENVER and State of COLORADO for the consideration of (\$1,750,000.00) \*\*\* One Million Seven Hundred Fifty Thousand and 00/100 \*\*\* dollars in hand paid, hereby sells and conveys to JAMAN SOLUTIONS, LLC, A COLORADO LIMITED LIABILITY COMPANY Grantee(s), whose street address is 14910 W EVANS PL LAKEWOOD, CO 80228, County of <u>Stateson</u>, and State of COLORADO, the following real property in the CITY AND County of Denver, and State of Colorado, to wit:

PARCEL A:

LOT 18. EXCEPT THE REAR 8 FEET OF SAID LOT, BLOCK 25, TOWN OF HIGHLAND, CITY AND COUNTY OF DENVER, STATE OF COLORADO.

#### PARCEL B:

LOT 17, AND THE EAST 28 FEET OF LOT 16, EXCEPT THE REAR 8 FEET THEREOF, BLOCK 25, TOWN OF HIGHLAND, CITY AND COUNTY OF DENVER, STATE OF COLORADO.

also known by street and number as: 2827 AND 2833 WEST 25TH AVENUE DENVER CO 80211

) 55

with all its appurtenances and warrants the title against all persons claiming under the Grantor(s), subject to general taxes for the year 2016 and those specific Exceptions described by reference to recorded documents as reflected in the Title Documents accepted by Grantee(s) in accordance with Record Title Matter (Section 8.1) of the Contract to Buy and Sell Real Estate relating to the above described real property; distribution utility easements, (including cable TV); those specifically described rights of third parties not shown by the public records of which Grantee(s) has actual knowledge and which were accepted by Grantee(s) in accordance with Off-Record Title Matters (Section 8.2) and Current Survey Review (Section 9) of the Contract to Buy and Sell Real Estate relating to the above described real property; inclusion of the Property within any special tax district; and other

ROCKING HORSE, LLC, A COLORADO LIMITED LIABILITY COMPANY

FRÉDERICK S. MCNAB, MANAGER

State of COLORADO

City and County of DENVER

KAREN SPAID NOTARY PUBLIC STATE OF COLORADO NOTARY ID 20134008295 MY COMMISSION EXPIRES 02/14/2017

The foregoing instrument was acknowledged before me on this day of \_\_\_\_\_\_ (J-S) // 6 by FREDERICK S. MCNAB AS MANAGER OF ROCKING HORSE, LLC, A COLORADO LIMITED LIABILITY COMPANY

Witness my hand and official seal.	2	],	Ч	$\square$	
My commission expires	_	<u> </u>		1 /	

	Kun	an	L
Notary	Public		



**{24905570}** 

K70481784.1



## Colorado Secretary of State Wayne W. Williams



#### For this Record...

Filing history and documents Trade names Get a certificate of good standing File a form Subscribe to email notification Unsubscribe from email notification

Business Home Business Information Business Search

FAQs, Glossary and Information

## Summary

Details				
Name	JAMAN SOLUTIONS, LLC			
Status	Good Standing	Formation date	08/19/2008	
ID number	20081442813	Form	Limited Liability Company	
Periodic report month	August	Jurisdiction	Colorado	
Principal office street address	14910 W Evans PI, Lakewood, CO 80228, CO, United States			
Principal office mailing address	n/a			

Registered Agent		
Name	Steve Pham	
Street address 14910 W Evans PI, Lakewood, CO 80228, United States		
Mailing address	n/a	

Filing history and documentsTrade namesGet a certificate of good standingGet certified copies of documentsFile a formSet up secure business filingSubscribe to email notificationUnsubscribe from email notification

#### Terms & conditions | Browser compatibility

## Zone Map Amendment Request for 2827 & 2833 W 25<sup>th</sup> Ave., Denver, 80211 From G-MU-3 to G-MS-3

The current G-MU-3 zoning allows for multi-unit residential development only and lacks any option for commercial mixed use, and like much of the Jefferson Park neighborhood, was rezoned to allow building forms that are inconsistent with the 2005 adopted small area plan. The proposed rezoning to G-MS-3 is necessary to provide land for a community need that was not anticipated at the time of adoption of the City's Plan. The proposed rezoning is intended to address the need for additional mixed use development adjacent to the historic neighborhood business center at W 25<sup>th</sup> & Eliot with appropriate Main Street-style Commercial/Retail forms facing W. 25<sup>th</sup> Ave, in addition to the residential development currently allowed.

The proposed zone map amendment consists of 2 parcels, situated adjacent to an existing G-MS-3 zone lot, and adjacent to small area plan sub-area called the 25<sup>th</sup> and Elliot Neighborhood Commercial Area. While the property is situated on the transition from Blueprint identified area of Change to an Area of Stability, the failure of the 2010 legislative rezoning to honor the Blueprint and Jefferson Park Neighborhood Plan recommendations of single unit/duplex development has resulted in a dramatic densification of the Residential Core Sub-Area, whereby formerly single family parcels are being converted into townhomes perpendicular to the street utilizing the "Apartment" form allowed in the current G-MU-3 zone district. This radical departure from the adopted plan recommendations have resulted in the unanticipated community need that is in part the basis for this rezoning request.

Additionally, this request has the support of the Registered Neighborhood Organization, Jefferson Park United Neighbors (JPUN), and the business improvement district, Federal Boulevard Partnership. The support of residents and stakeholders is vital to this type of rezoning request and was anticipated by the 2005 adopted Jefferson Park Neighborhood plan with the following language:

"Developers and designers are expected to meet with neighborhood associations and with immediate neighbors to discuss their projects and to solicit input... The plan identifies nine sub-areas with relatively distinct characteristics. *It acknowledges that boundaries between the sub-areas are not absolute*..." (emphasis added, pgs 18 & 38, respectively)

The proposed zone map amendment is consistent with the City's adopted plans (Denver Comprehensive Plan 2000, Blueprint Denver 2002, and Jefferson Park Neighborhood Plan 2005) in the following ways:

## **Consistency with the Denver Comprehensive Plan 2000**

The proposed rezoning will allow for a community desired expansion the existing Neighborhood Business Center which is consistent with the comp plan's goal to enable thriving neighborhood business centers that support both the creation and growth of neighborhood businesses that serve adjacent residential areas in existing neighborhoods. Additionally, it is consistent with the Neighborhood Business vision of Environmental Sustainability and local mobility, the proposed rezoning is readily bikeable and walkable for the entirety of the neighborhood.

## **Consistency with the Blueprint Denver 2002**

While the proposed rezoning is currently a residential Land Use Building Block type, it directly abuts to a Neighborhood Center Building Block type at 25<sup>th</sup> Ave and Eliot. The Boundaries of Building Blocks are not fixed (ref. DBP page 38) and this proposed rezoning will alter the Neighborhood Center to address the community needed for additional mixed-use retail/commercial space. The existing neighborhood center is quaint but serves many everyday shopping, service and entertainment needs of the adjacent neighborhoods.

The proposed rezoning is at the transition between an Area of Stability and Area of Change, but mapped entirely in the Area of Stability side of the line. However, on the on which the proposed rezoning is located, approximately seventy (70) percent of the block is currently being developed into multi-unit residential, contrary to Blueprint plan recommendations for this area of stability. Similar contrary redevelopment has occurred throughout the neighborhood's Areas of Stability which have created greater demand for neighborhood serving retail. Given the degree of change that has been experienced in the Areas of Stability, the proposed rezoning is consistent with the Blueprint Key Concept that when growth occurs in stable residential areas, it should be focused in centers, in activity nodes and near transit routes (ref BP Guidebook pg 20).

## **Consistency with the Jefferson Park Neighborhood Plan 2005**

The proposed rezoning is consistent with the Jefferson Park Neighborhood Plan Goals of creating focal points within the neighborhood – the retail core for the neighborhood at West 25th & Eliot – and enhancing residents' ability to work, shop and recreate within the neighborhood.

The proposed rezoning is consistent with the sub-area goal to "Strengthen the neighborhood retail center to support the neighborhood as a self-contained community with a healthy activity center" and consistent with the plan recommendation to "Encourage new construction to be mixed use with residential and retail." (JPNP pg 49).

Rezoning Criteria for proposal 20161-00130

2. Uniformity of District Regulations and Restrictions

The proposed rezoning from G-MU-3, UO-3 to G-MS-3 will match the adjoining G-MS-3 zone district to the west and result in the uniform application of zone district building form, use and design regulations. Furthermore, the stated intent of the G-MS-3 zone district will be reinforced by a separate agreement with the community and the Federal Business Improvement District.

## 3. Public Health, Safety and General Welfare

The proposed official map amendment maintains the public health and safety, and improves the general welfare of the City through implementation of the city's adopted land use plans as described earlier in this application.

4. Justifying Circumstance

This application identifies several changed and changing conditions as the justifying circumstances under DZC Section 12.4.10.8.A.4, "The land or its surrounding environs has changed or is changing to such a degree that it is in the public interest to encourage a redevelopment of the area or to recognize the changed character of the area." While the property is situated on the transition from a Blueprint identified area of change to an Area of Stability, the failure of the 2010 legislative rezoning to honor the Blueprint and 2005 Jefferson Park Neighborhood Plan recommendations for single unit/duplex development, has resulted in a dramatic densification of the Core Residential Subarea, whereby formerly single family parcels are being converted into townhomes (via the apartment form) perpendicular to the street, allowed in the current multi-unit G-MU-3 zone district. This departure from adopted plan recommendations has resulted in the factors which create justifying circumstances appropriate for the proposed rezoning.

5. Consistency with Neighborhood Context Description, Zone District Purpose and Intent Statements

This requested rezoning from G-MU-3, UO-3 to G-MS-3 is consistent with the Neighborhood Plan recommendation for 25<sup>th</sup> and Eliot Central Business District. The proposed G-MS-3 zone district will allow forms and uses and consistent with the central business district and allow growth to accommodate the changing conditions and plan deviations that have resulted in higher density development in the core residential subarea.

October 19, 2016

Community Planning and Development 201 W. Colfax Ave, Dept. 205 Denver, CO 80202



#### To Whom It May Concern:

Jefferson Park United Neighbors (JPUN) is the Registered Neighborhood Organization (RNO) for Jefferson Park. JPUN general membership meets monthly to discuss the issues and to provide information to the neighborhood. Our Land Use Committee (LUC) meets regularly to review zoning, construction, traffic and other issues of immediate concern to the residents of our area monthly as well. We have had multiple discussions (both with the previous owner and current owner) regarding a potential rezone for two properties, 2833 W. 25<sup>th</sup> and 2827 W. 25<sup>th</sup> Avenue from a G-MU-3 zoning to an MS-3 zoning. In addition to discussing the potential rezone at multiple LUC meetings it has also been discussed at our general membership meeting and an article was included in our monthly newsletter. The majority of the feedback we have received to date has been positive, with only some small concerns regarding zoned allowed commercial uses which are addressed below.

We first learned about a potential for a rezone at this property after a designation for non-historic status was filed by the previous owner. At that time Councilman Espinoza suggested that the owner reach out to the community to see if there was any interest in a change in zoning on the property from residential to commercial. We first met with the previous land owner at our July LUC meeting. At the meeting the owner said that he was indeed interested in a potential re-zone to allow for some commercial use for the lots in question. As such, an initial Memorandum of Understanding was created with the understanding that JPUN would support a re-zone, contingent upon a requirement of commercial space built in addition to residential. During the discussion of the MOU the Federal Boulevard Business Improvement District (BID) was brought in as a partner willing to sign the MOU. The MOU was not signed at the time as a result of the two lots changing ownership during the process. JPUN has since met with a representative of the new owner at two LUC meetings and he has been present at one general membership meeting. He has expressed the owner's interest/continued commitment to the rezone. The initial MOU has since been updated and JPUN's support is contingent upon the revised MOU being executed.

In the various LUC meetings at which the properties were discussed, the LUC felt that additional commercial space would be beneficial to the neighborhood and that it fit within the neighborhood plan. The neighborhood plan expresses a desire to create "a secondary focal point in the neighborhood commercial area at West 25th and Eliot." While originally envisioned along Elliot, JPUN feels that the goal of the plan was to allow some fluidity in the boundaries of the various sub-areas to expand/change as the neighborhood grows and changes. JPUN feels that expanding the commercial zone westward down 25th creates the commercial focal point that is the goal in the Plan. One concern of the potential re-zone was some of the allowed uses of a MS-3 zoning. The LUC felt that using the property for a drive-

thru use, marijuana/dispensary facility, or an after-hours health facility would not be desirable, but that all other allowed commercial uses would be. Furthermore, the LUC felt that placing a restriction on the re-zone requiring commercial use along 25<sup>th</sup> Avenue would be necessary to bring benefit to the neighborhood. As a result, the LUC unanimously voted in favor of recommending a re-zone from G-MU-3 to MS-3, with a requirement for commercial use along 25<sup>th</sup> Avenue and a limitation of allowed uses to not include drive-thru, marijuana/dispensary, or after hours health (i.e. urgent care facility) to the general membership. These conditions/concerns would be placed upon the property through the use of a restrictive covenant entered into between the land owner and the BID.

At JPUN's October 11th general membership meeting the proposed re-zone was discussed and was unanimously supported by membership, with the conditions outlined above.

We hope that by making our wishes known to you regarding this rezoning request that they will be taken into consideration as part of rezoning request.

Sincerely,

Justin Potter LUC Chair

le le la

Michael Guiietz JPUN President

## **Denver Comprehensive Plan 2000**

Below, please find extracts from the Denver Comprehensive Plan 2000 that further hilight the Consistency points of the rezoning of 2827-2833 W 25<sup>th</sup> Ave.

### Neighborhoods

Our homes are our refuge. For many residents, our home lives extend onto the front porch, down the street, and around the corner. Many residents feel a much stronger bond with their neighborhoods than with the City. That can mean tension between City agencies and neighborhood groups. An ongoing challenge is to strengthen trust and communication between the City and neighborhoods in planning, crime prevention and reinvigorating neighborhood schools. An especially acute challenge of Plan 2000 is the siting of community facilities through processes that are open, fair Economic opportunity is one of Plan 2000's guiding principles and responsive to neighborhood concerns. The commonplace neighborhood attitude "Not In My Back Yard" (NIMBY) suggests a need for broader understanding that the city, as a whole, is our home. -reference Plan pg 9

## Points of Consistency with Comprehensive Plan 2000

## **Our Long-Term Human Environment**

Vision of Success

#### Thriving neighborhood business centers

Denver's neighborhoods will be enlivened by successful retail, service and hospitality businesses that enable residents to enjoy a high quality of life close to home. Business development in poorer neighborhoods will, at minimum, provide for residents' essential needs.

#### <u>Existing businesses</u>

Existing businesses, both large and small, new and old, will continue to thrive and expand.

-reference Plan pg 129

### **Objective 5**

■ Neighborhood Economic Development

Support the creation and growth of neighborhood businesses that enhance the vitality and quality of life in their communities.

#### **Strategies 5-A**

Support small-scale economic development in neighborhoods using the following key strategies: .....

Incorporate neighborhood-based business development into the City's neighborhood planning process.

Support development of neighborhood business centers that serve adjacent residential areas in existing neighborhoods and new neighborhoods within development areas. -reference Plan pg 136

## **Our Long-Term Physical Environment**

■ Vision of Success

Denver Comprehensive Plan 2000's goal, objectives and strategies for environmental sustainability will enhance the quality of life for Denver residents in a variety of ways:

Living patterns ■ Residents will be able to live more self-sufficient lives within their neighborhoods due to increased use of telecommuting policies and technology, expanded home-based employment, and a greater variety of commercial and recreational activity within neighborhoods.

Transportation  $\blacksquare$  Citizens will drive less, choosing from a greater variety of low-impact modes of transportation that effectively connect people from place to place and from one mode of transportation to another.

-reference Plan pg 36

### ENVIRONMENTAL SUSTAINABILITY

2-F Conserve land

Designing mixed-use communities and reducing sprawl, so that residents can live, work and play within their own neighborhoods. -reference Plan pg 39

Strategies 4-A

Promote the development of sustainable communities and centers of activity where shopping, jobs, recreation and schools are accessible by multiple forms of transportation, providing opportunities for people to live where they work. -reference Plan pg 41

### LAND USE

Objective 3 ■ Residential Neighborhoods and Business Centers Preserve and enhance the individuality, diversity and livability of Denver's neighborhoods and expand the vitality of Denver's business centers. -reference Plan pg 59

#### MOBILITY

Vision of Success Biking and walking

■ Biking and walking will become much more common as practical and healthy modes of transportation.

-reference Plan pg 74

### Strategies

4-E Continue to promote mixed-use development, which enables people to live near work, retail and services. -reference Plan pg 75

## **Blueprint Denver 2002**

Below, please find extracts from the Blueprint Denver Plan and Guide Book that further hi-light the Consistency points of the rezoning of 2827-2833 W 25<sup>th</sup> Ave.

#### ■ Land Use Building Blocks

Below are definitions for the land-use types. The land-use types are organized around four general building blocks: districts, residential areas, centers and corridors. The building blocks in these four categories must be applied to reflect the complex character of many areas. The boundaries of the building blocks are not fixed — some areas are in a state of transition, as is the case with several older industrial areas around downtown that are emerging as mixed-use neighborhoods.

Ref BPD pg 38

#### Neighborhood Centers

This small center serves the many everyday shopping, service or entertainment needs of one or more neighborhoods. A mix of land uses includes those for convenience shopping, personal services and restaurants. A neighborhood center also may contain offices that serve nearby residents. Occasionally, neighborhood centers contain boutique shopping or popular restaurants that act as a regional draw. Examples include both supermarket-based shopping centers, such as 44th and Lowell or Monaco and Hampden, or historical streetcar districts, such as 9th and Corona, Old South Gaylord or 39th and Tennyson. Good pedestrian and bus transportation links should connect neighborhood centers. As a result, these neighborhood centers are natural locations for bus transit hubs. Ref BPD pg 43

**Jefferson Park-Highland** – mixed-use neighborhood The Jefferson Park–Highland area overlooks downtown from the west. This sub-area retains much of the mix of residential, commercial, industrial and institutional uses that characterize historically self-contained neighborhoods. The type of mixed-use development envisioned intends to revive the best of these characteristics and respect the scale of historic buildings. Urban apartments mixed with pockets of retail with housing above will be one type of redevelopment along collectors and arterials. Bordering these mixed-use streets will be townhouses and higher density residential buildings. In addition to these general redevelopment directions, this sub-area proposal identifies a location for a neighborhood center to serve residents' needs. The portion of the Highland neighborhood included in this Area of Change is distinguished by its many historic buildings and districts, as well as its new residential development. Some of the major employment, sports facilities and nodes of historic buildings in Jefferson Park create different challenges. Ref BPD Pg 137

## **Blueprint Denver Guide Book 2002**

Key Concepts..... Mixed-use development will bring employment, shops, services, and entertainment close to residential areas and encourage access by walking, biking and transit Ref BP Guidebook Pg 7

**Mixed-use** is not a new concept; downtowns and older neighborhoods are excellent examples of functional mixed-use districts. Only in recent decades did development begin to segregate its uses, as the car became the primary mode of transportation. Today, communities are looking for ways to reduce reliance on the car and increase opportunities for walking. An apartment or office building with retail shops on the ground floor is a traditional mixed-use building that is popping up again in new communities. Ref BP Guidebook Pg 8

#### Neighborhood Center

These centers are small areas which serve everyday shopping, service or entertainment needs of one or several neighborhoods. A neighborhood center may also contain offices that employ nearby residents. Occasionally, boutique shopping or popular restaurants act as a regional draw. Good pedestrian and bus transportation links are central characteristics of neighborhood centers. Ref BP Guidebook Pg 11

#### Areas of Stability and Area of Change

Areas of Stability and Areas of Change have a symbiotic relationship and are not mutually exclusive. Each area in the city occupies a place on a continuum from change to stability, and its location on the continuum may change over time. Ref BP Guidebook Pg 20

#### **Key Concepts**

When growth occurs in stable residential areas it should be focused in centers, in activity nodes and near transit routes Ref BP Guidebook Pg 21

## Jefferson Park Neighborhood Plan 2005

Below, please find extracts from the Jefferson Park Neighborhood Plan 2005 that further hi-light the Consistency points of the rezoning of 2827-2833 W 25<sup>th</sup> Ave.

### ▶ PURPOSE OF THE PLAN

The Plan is neither an official zone map, nor does it create or deny any rights. Zone changes must be initiated under a separate procedure established under the Revised Municipal Code.

Ref JPNP pg 7

#### **Commerce and Industry**

• Both large and small businesses that meet economic and community criteria should be sought, retained and supported.

• Economic development programs should emphasize retention and expansion of existing businesses as well as attractive new businesses.

• The revitalization of older neighborhood commercial centers that provide shopping within walking distance to residences should be encouraged to assist the stabilization of older neighborhoods.

• Commercial development should be compatible in operation and design with the residential fabric and character of the neighborhood. Ref JPNP pg 9-10

#### Jefferson Park has both Areas of Change and Areas of Stability.

The Areas of Change include:

.....The neighborhood commercial area at West 25th Avenue and Eliot Street is identified as a neighborhood center anchoring the western edge Area of Change from just south of West 24th Avenue to West 26th Avenue, between Federal Boulevard and Eliot Street. Ref JPNP pg 11

• Developers and designers are expected to meet with neighborhood associations and with immediate neighbors to discuss their projects and to solicit input.

• Neighborhood groups are expected to give timely feedback based on adopted plans and to support development proposals that meet neighborhood goals. Neighborhood input on new development is expected to be consistent with plan goals and policies. Ref JPNP pg 17

#### Goals

......• Create focal points within the neighborhood. The primary focal point is Jefferson Park, and a secondary focal point is the neighborhood commercial area at West 25th and Eliot.

• Create a retail core for the neighborhood at West 25th and Eliot.

• Enhance residents' ability to work, shop and recreate within the neighborhood. Ref JPNP pg 25

#### Recommendations

...... Develop the potential of West 25th Avenue as the principal neighborhood corridor anchored at one end by the West 25th and Eliot neighborhood commercial area and at the other by redevelopment at Diamond Hill. (never acted upon) Ref JPNP pg 26

PLAN — SUBAREAS

**•**INTRODUCTION

The plan identifies nine sub-areas with relatively distinct characteristics. It acknowledges that boundaries between the sub-areas are not absolute and that characteristics overlap sub-area boundaries. The sub-area plans present issues and goals that are supplemental to those presented in the Framework Plan. Ref JPNP pg 38

February 13, 2017

Land Use Transportation and Infrastructure Committee Denver City & County Building 1437 Bannock St, Denver, CO 80202



To Whom It May Concern:

Jefferson Park United Neighbors (JPUN) is the Registered Neighborhood Organization (RNO) for Jefferson Park. We would like to reiterate our support for the re-zoning request for two properties, 2833 W. 25<sup>th</sup> and 2827 W. 25<sup>th</sup> Avenue from a G-MU-3 zoning to an MS-3 zoning.

In the various LUC meetings and general membership meetings at which the properties were discussed, it was felt that additional commercial space would be beneficial to the neighborhood and that it fit within the neighborhood plan. The neighborhood plan expresses a desire to create "a secondary focal point in the neighborhood commercial area at West 25th and Eliot." While originally envisioned along Elliot, JPUN feels that the goal of the plan was to allow some fluidity in the boundaries of the various sub-areas to expand/change as the neighborhood grows and changes. JPUN feels that expanding the commercial zone westward down 25th creates the commercial focal point that is the goal in the Plan. One concern of the potential re-zone was some of the allowed uses of a MS-3 zoning. The LUC felt that using the property for a drive-thru use, marijuana/dispensary facility, or an after-hours health facility would not be desirable, but that all other allowed commercial uses would be. Furthermore, the LUC felt that placing a restriction on the re-zone requiring commercial use along 25th Avenue would be necessary to bring benefit to the neighborhood. As a result, the LUC and General Membership unanimously voted in favor of recommending a re-zone from G-MU-3 to MS-3, with a requirement for commercial use along 25<sup>th</sup> Avenue and a limitation of allowed uses to not include drive-thru, marijuana/dispensary, or after hours health (i.e. urgent care facility) to the general membership. These conditions/concerns would be placed upon the property through the use of a restrictive covenant entered into between the land owner and the BID.

We hope that by making our wishes known to you regarding this rezoning request that they will be taken into consideration as part of rezoning request.

Justin Potter LUC Chair January 29, 2017

Sara White, AICP, Associate City Planner Community Planning and Development, Planning Services 201 W. Colfax Ave., Dept. 205 Denver, CO 80202

Rafael Espinoza Council District 1 (720) 337-7701 <u>DistrictOne@denvergov.org</u>

RE: Application #20161-00130

Dear Ms. White and Councilman Espinoza:

Please accept this letter as an objection to the proposed zoning changes in reference to the above referenced application. We are the owners of the adjacent property to the east  $(2825/2821 \text{ West } 25^{\text{th}} \text{ Avenue})$ .

We have reviewed the staff report, and while clear and well written, we strongly disagree with several of the assumptions made under the report. In its simplest form, this is a change of use from residential to commercial. While the staff report indicates that this change supports increased density in character with the surrounding neighborhood, that right already exists under the existing zoning classification, albeit purely residential.

We have been in direct communication with Mr. Pham (applicant) as to his intended plan for the property, and as you can see, there is not one at this time:

**From:** Steve Pham [mailto:spham@jamansolutions.com] **Sent:** Monday, November 28, 2016 9:45 PM **To:** Johnson, Nathan **Subject:** RE: 2821-2825 W 25th Ave. as it relates to 2827-2833 W 25th Ave.

Nathan,

Thanks for following up. At this time I am still assessing my options for 2827 and 2833 W 25<sup>th</sup> Ave. When I have a better understanding of what I'd like to do then I'll reconnect with you. I have a year-long lease with the tenants so I'm not in a big rush for anything immediate.

Regards Steve Our objection is based on the fact that we disagree with the staff report that this is a natural and logical extension of the commercial node from the intersection of 25<sup>th</sup> and Elliott. Just because a property is adjacent to a commercial zoning, does not make it a natural extension. We feel that this is <u>an intrusion into the residential</u> <u>nature of the remaining part of 25<sup>th</sup> Avenue</u> and that the existing land use maps and plans, did not intend for extension of commercial in these small incremental steps and at the disruption and harm to the surrounding residential. This concept is further supported by the very first sentence on page 13 of your report, indicating "... the plan maps the subject sites as part of the <u>Core</u> Residential Subarea." (emphasis added to the word core)

As we are a stand-alone residence, so are the other residences directly across the street from the property in question. This is consistent with the future land use map on page 11 of your report referencing the 2002 Blueprint Denver Future Land Use map. If commercial uses were anticipated, the existing zoning would already be supportive and the 2002 Blueprint would indicate so. Therefore, given that there is no development plan and that this rezoning clearly has a negative effect on the immediate vicinity residential, this becomes a simple case of economics. Commercial land is more valuable than residential land. However, in this case, the situation is not Pareto Optimal; here, the applicant is made better off at the expense of the surrounding property owners, most notably, us.

The surrounding neighborhood is fortunate that Denver is seeing such great economic recovery. It was just a few years ago, that the commercial space just up the street was significantly vacant and in disrepair. It has filled in nicely and created a wonderful amenity for the surrounding community. However, that being said, we fail to find an additional need for more commercial space and therefore find very weak support for the Justifying Circumstance section of your report. More coffee houses, restaurant's, etc. are all wonderful things, but not at the expense of existing property owners.

While we appreciate that the JPUN and staff agree that marijuana facilities and after hour urgent care are inappropriate uses, that does not restrict restaurant/bar use, increased traffic, noise, etc., all associated with commercial uses. And given the minimal required setbacks in the area, these uses will be essentially directly next to our purely residential property. Frankly, it's easy for any neighborhood group to support zoning changes that enhance overall property values, provided those active members are not directly adjacent to the new commercial development. It should also be mentioned, in the JPUN's preparation of their response, no representative ever contacted us to seek our input regarding this matter.

It is not my intent to pick apart each section of your report, as it clearly does its job of identifying no major objections to this application. However, it fails to identify any major reason or justification for the need for additional commercial space nor does it identify any proactive supportive reason why this section of 25<sup>th</sup> Avenue

should have a commercial finger poking into its residential character. Thank you for your attention to this matter.

Respectfully,

## Austin W. Lehr

Austin W. Lehr (Manager, Colorado Lehr Investment Properties) 2716 Whitney Hill Road Charlotte, NC 28226 <u>austinwlehr@gmail.com</u>

Nathan R. Johnson 1111 Crestridge Drive Greenwood Village, CO 80111 njohnson@ngkf.com

From:	Leslie Twarogowski
To:	White, Sara E CPD Planning Services
Cc:	Rezoning - CPD
Subject:	Federal Blvd BID support on West 25th Avenue
Date:	Wednesday, February 15, 2017 2:45:07 PM

Hello Sara,

This letter is to reiterate our support for the West 25th Avenue rezoning project; we believe strongly that our area needs more commercial space, and we look forward to that commercial space becoming part of our Business Improvement District. We DO NOT support rezoning for another all-residential development, nor do we support the rezoning if the plan is to build commercial space that will not be a part of the BID. Thank you, Leslie Twarogowski Executive Director, Federal Boulevard BID 303-880-3508

leslieht@outlook.com

From:	Zack Scheidker
To:	White, Sara E CPD Planning Services
Subject:	2833 W 25th Ave
Date:	Tuesday, February 07, 2017 3:19:00 PM

#### Sara,

I live in Jefferson Park, and I am wondering about the house at 2833 W 25th Ave. Was it a historic home, and was it recently taken off the historic register? I thought it used to have a historic building sign on the front. I am in favor of re-zoning those parcels, but would like to see the original structures stay and converted to mixed use. I am disappointed to see so many historic houses bulldozed in favor of ultra-modern townhomes in this neighborhood.

Thank you, Zack Scheidker