

#### **Department of Public Works**

Engineering Regulatory & Analytics 201 W. Colfax Avenue, Dept. 507 Denver, CO 80202 720-865-3001 www.denvergov.org/survey

### REQUEST FOR ORDINANCE TO RELINQUISH EASEMENT

**TO:** Caroline Martin, City Attorney's Office

**FROM:** Ted Christianson

Director, Public Works Right of Way Services

**PROJECT NO:** 2017-RELINQ-0000009

**DATE:** June 26, 2017

**SUBJECT:** Request for an Ordinance to relinquish a portion of easements established in the Sanitary

Sewer Easement recorded with the Clerk and Recorder's Office under Reception No. 93-

016849. Located at Coors Field; approximately Wewatta Street and 22<sup>nd</sup> Street.

It is requested that the above subject item be placed on the next available Mayor Council Agenda.

This office has investigated the request of Kurt Snitker, dated April 11, 2017 on behalf of the Regional Transportation District (RTD) for the relinquishment of said easements.

This matter has been checked by this office and has been coordinated with Asset Management; Comcast; the City Councilperson; CPD: Planning Services; Historic Preservation/Landmark; Denver Water; Denver Fire Department; City Forestry; Parks and Recreation; Engineering, Regulatory, and Analytics Transportation and Wastewater; Public Works: Construction Engineering; Public Works – Policy and Planning; Metro Wastewater Reclamation District; Survey; CenturyLink; and Xcel Energy, all of whom have returned our questionnaires indicating their agreement.

As a result of the investigations, it has been determined that there is no objection to relinquishing the subject easement.

Therefore, you are requested to initiate Council action to relinquish the easements in the following described area(s):

### INSERT PARCEL DESCRIPTION 2017-RELINQ-0000009-001 HERE

A map of the area and a copy of the document creating the easement are attached.

TC:cs

cc:

City Councilperson & Aides
City Council Staff – Shelley Smith
Department of Law – Brent Eisen
Department of Law – Shaun Sullivan
Public Works, Manager's Office – Alba Castro
Public Works, Legislative Services – Angela Casias
Public Works, Survey – Paul Rogalla

### ORDINANCE/RESOLUTION REQUEST

Please email requests to Angela Casias

at angela.casias@DenverGov.org by 12:00 pm on Monday.

### \*All fields must be completed.\*

Incomplete request forms will be returned to sender which may cause a delay in processing.

				Date of Request:	June 26, 2017		
Please mark one:	⊠ Bill Request	or	☐ Resolution	-			
1. Has your agend	cy submitted this request in	the last 1	12 months?				
☐ Yes	⊠ No						
If yes, plea	se explain:						
	dicates the type of request: <b>gr</b>			of company or contractor and cocution, contract amendment, m			
	nd Recorder's Office under R			shed in the Sanitary Sewer Ease ated at Coors Field; approximat			
	. Requesting Agency: PW Right of Way Services Agency Division: Engineering, Regulatory & Analytics						
<ul><li>Name: Ch</li><li>Phone: 72</li></ul>		`proposed	l ordinance/resoluti	on.)			
<u>will be available</u> ■ <b>Name:</b> Ar ■ <b>Phone:</b> 72	<u>e for first and second reading</u> ngela Casias			on who will present the item at N	Mayor-Council and who		
6. General descri	ption/background of propos	ed ordina	ance including con	tract scope of work if applical	ole:		
	nd Recorder's Office under R			shed in the Sanitary Sewer Ease cated at Coors Field; approximat			
	<b>he following fields:</b> (Incompl eld – please do not leave blan		may result in a dela	y in processing. If a field is not	t applicable, please		
<ul><li>b. Contra</li><li>c. Locati</li><li>d. Affecto</li><li>e. Benefi</li></ul>	ed Council District: Dist	#9, Brook	×s	ct total): N/A			
7. Is there any conexplain.  None.	ntroversy surrounding this	ordinanc	<b>e?</b> (Groups or indiv	iduals who may have concerns o	about it?) Please		
	Taha	complete	ed by Mayor's Legist	lative Team:			
SIRE Tracking Num		compiete	a vy mayor s Legisi	Date Entered:			

Right-of-Way Engineering Services Engineering, Regulatory & Analytics Office



201 W Colfax Ave, Dept. 507 Denver, CO 80202 720-865-3003 www.denvergov.org

# EASEMENT RELINQUISHMENT EXECUTIVE SUMMARY

Project Title: 2017-RELINQ-0000009 RTD-Coors Field Wewatta St and 22nd St

**Property Owner name:** Denver Metropolitan Major League Baseball Stadium District

**Description of Proposed Project:** Request for an Ordinance to relinquish a portion of easements established in the Sanitary Sewer Easement recorded with the Clerk and Recorder's Office under Reception No. 93-016849. Located at Coors Field; approximately Wewatta Street and 22nd Street.

**Explanation of why the public right-of-way must be utilized to accomplish the proposed project:** The easement is no longer needed.

**Background:** During construction of the RTD Fastracks Eagle project, RTD relocated a sanitary line which required additional easement area be acquired from Denver Metropolitan Major League Baseball Stadium District. The sanitary line was reloacated which in turn, the easement is not longer needed.

### **Location Map:**





# EXHIBIT "A" COORS FIELD SANITARY SEWER EASEMENT RELINQUISHMENT Date: June 13, 2017 DESCRIPTION

Coors Field Sanitary Sewer Easement Relinquishment of the RTD East Corridor Commuter Rail Project, containing 2,073 square feet, (0.048 Acres), being a portion of the Sanitary Easement described at Reception Number 93-0016849, dated February 9, 1993, lying in the Denver Metropolitan Major League Baseball Stadium District, Reception Numbers: 920000527 dated January 2, 1992 and L000661 dated January 24, 1992, recorded in the City and County of Denver Clerk and Recorder's Office, located in the Southwest Quarter of Section 27, Township 3 South, Range 68 West of the Sixth Principal Meridian, City and County of Denver, State of Colorado, being more particularly described as follows:

COMMENCING at the West ¼ Corner of said Section 27, (being a found 3 ¼" alloy cap stamped "FARNSWORTH T3S R68W ¼ S28 S27 2003 LS 24949"); WHENCE the Southwest Corner of Section 27, (being a found 3 ¼" aluminum cap in range box stamped "NE COR SEC 33 T3S R68W 28 27 33 34 1994 LS 25879"), bears S00°03'23"W (Basis of Bearing-Assumed), a distance of 2642.14 feet; THENCE S24°41'07"E a distance of 1634.97 feet to a point lying on the Southeasterly right-of-way line of the Union Pacific Railroad Company and to the Northwesterly corner of the Sanitary Easement recorded at Reception Number 93-0016849 dated February 9, 1993, in the City and County of Denver Clerk and Recorder's Office, being the POINT OF BEGINNING;

THENCE along the arc of a curve to the right, coincident with said Southeasterly right-of-way line, having a central angle of 01°35'19", a radius of 1269.88 feet, a chord bearing of N51°06'52"E a distance of 35.21 feet, and an arc distance of 35.21 feet to the Northeasterly Corner of said easement;

THENCE S45°06'26"E coincident with the Northeasterly line of said easement, non-tangent with the last described curve, a distance of 60.46 feet;

THENCE S55°18'50"W a distance of 35.59 feet to the Southwesterly line of said easement:

THENCE N45°06'26"W coincident with the Southwesterly line of said easement, a distance of 57.84 feet, to the POINT OF BEGINNING.

Containing 2573 square feet, (0.048 Acres), more or less

Prepared by:

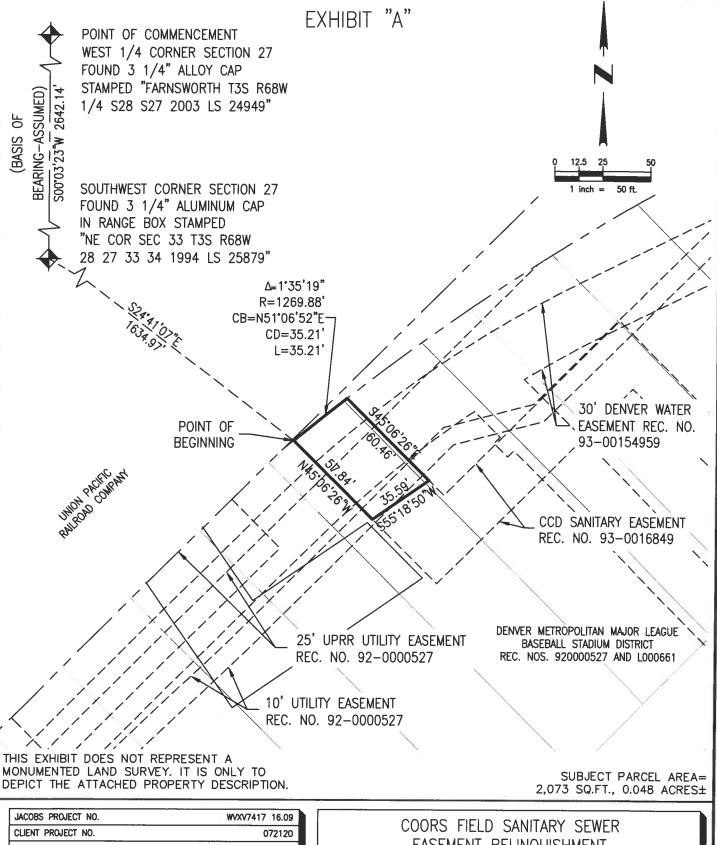
Kenneth W. Carlson PLS 24943

For and an behalf of Jacobs Engineering Group Inc.

707 17<sup>th</sup> Street #2300

Denver, CO 80202 L

303.820.5240



CLIENT PROJECT NO. 072120


REVISION DESCRIPTION

DRAWN WML DATE 06-13-2017 SCALE 1" = 50'

JACOBS STORTHE PROJECT INDICATED. ANY REUSE OR MODIFICATION WITHOUT THE WRITTEN CONSENT OF JACOBS SHALL BE AT THE SOLE RISK OF THE USER.

COORS FIELD SANITARY SEWER
EASEMENT RELINQUISHMENT
SW QUARTER SECTION 27, T3S, R68W, 6TH P.M.
CITY AND COUNTY OF DENVER, COLORADO
RTD EAST CORRIDOR COMMUTER RAIL PROJECT

REVISION: DRAWING NO. SHEET NO. 1-0F-1



R-93-0016849 02/09/1993 11:01 AM 1/ 4 ARIE P. TAYLOR - DENVER COUNTY 0.00

### DEED OF EASEMENT

KNOW ALL MEN BY THESE PRESENTS:

That the DENVER METROPOLITAN MAJOR LEAGUE BASEBALL STADIUM DISTRICT
1660 17th Street, Suite 100
Denver, CO 80202

of the City and County of Denver, State of Colorado, a corporation duly organized and existing under the laws of the State of Colorado, hereinafter sometimes referred to as "Grantor", for and in consideration of One Dollar (\$1.00), receipt of which is acknowledged, and the prospective benefits to be derived by reason of the locating, establishing and constructing drainage facilities for water and sewage under the supervision of the City and County of Denver, and other good and valuable considerations in hand paid, do hereby grant, convey and release to the CITY AND COUNTY OF DENVER, a municipal corporation of the State of Colorado, its successors and assigns, sometimes referred to as the "City" or "Grantee", an exclusive and perpetual easement and right-of-way for drainage facilities for water and sewage across the lands owned by Grantor, and situated in the City and County of Denver, State of Colorado.

Grantor hereby grants to Grantee the perpetual right to enter, reenter and use the hereinafter described easement to locate,
construct, inspect, operate, maintain, repair, remove, replace,
relocate and reconstruct drainage facilities for water and sewage,
including underground and surface facilities and appurtenances
thereto, into, within, over, upon, across, through and under the
parcel of land for which the easement and right-of-way is hereby
granted, and said parcel of land is more particularly described as
follows, to wit:

A parcel of land described in Exhibit A attached hereto, which by reference is expressly incorporated herein.

The Grantor hereby warrants that Grantor has full right and lawful authority to make the grant herein contained and that Grantor has fee simple title to the land over which said easement is granted, and more particularly described as follows, to wit:

Land owned by Grantor as described by deed(s) recorded in the records of the City and County of Denver

on January 2, 1992 at Reception No. R-92-0000527

Coor's Field Sanitary Sewer Project No. SP-16-92 WMD No. 1157.03-SE

If ingress to and egress from the parcel of land for which an easement is hereby granted from and to a public road or highway is not available, the Grantor grants to Grantee the right of ingress to and egress from said parcel over and across the land owned by Grantor by means of roads and lanes thereon, if such exist, otherwise by such route or routes as shall occasion the least practicable damage and inconvenience to Grantor; provided that such right of ingress and egress shall not extend to any portion of said land which is isolated from the strip by any public road or highway now crossing or hereafter crossing said land; and provided further, that if any portion of said land is or shall be subdivided and dedicated roads or highways on such portion shall extend to the strip, the right of ingress and egress on that portion shall be confined to such dedicated roads and highways.

Grantor further grants to Grantee the right from time to time to trim and to cut down and clear away any and all trees and brush now or hereafter on the strip and to trim and to cut down and clear away any trees on either side of the strip which now or hereafter in the opinion of Grantee may be a hazard to the said facilities, or appurtenances thereto, or may interfere with the exercise of Grantee's rights hereunder; provided, however, that all trees which Grantee is hereby authorized to cut and remove, if valuable for timber or wood, shall continue to be the property of Grantor, but all tops, lops, brush and refuse wood shall be burned or removed by Grantee.

Grantor releases the City and County of Denver from any and all claims for damages arising in any way or incident to the construction and/or maintenance by Grantor, or his agents, of the said facilities across the described land.

RESERVING, however, to the undersigned and their successors in interest and assigns the right to use and enjoy the above-described premises, PROVIDING such use and enjoyment shall not interfere with the installation, construction, maintenance, repair, inspection, and operation of said facilities installed or permitted to be installed by the City and County of Denver, and PROVIDING FURTHER that the Grantor shall not erect or place any building, tree or other obstruction on the above-described easement and right-of-way and the City shall not be liable for their removal if they are so placed.

	ETROPOLITAN MASOR LEAGUE BASEBALL STADIUM DI
By Ju	President Executive DiRector.
(Seal)	
STATE OF COLORADO )	
CITY OF Denvel	
COUNTY OF Denver )	
The foregoing instrument was ac	cknowledged before me this 11th
day of December A.D., 1992,	
as secretary and by John S. Lehigh as	President of Denvel metoplitan m
Longue Baselou II Stadium District a Colora	
My Commission Expires 8-19-94	
KER OO,	mette A. Booken

## LEGAL DESCRIPTION

A tract of land being a portion of Lot 3 and the Reserved Land, Block 4. and a portion of Lots 1 and 2, Block 5. and a portion of Fulton Street (Reserved) and the Railroad Lands, Gaston's Addition to the City of Denver, as recorded on October 11, 1873, at Book 1. Page 49, of the Office of the Clerk and Recorder of the City and County of Denver, and situated in the Southwest Quarter of the Southwest Quarter of Section 27, Township 3 South, Range 68 West of the 6th Principal Meridian, City and County of Denver, State of Colorado, more particularly described as follows:

Commencing at the westerly corner of Lot 2, Block 5 of said Gaston's Addition; thence, N 44° 35' 11" E, along the northwesterly line of said Lot 2, a distance of 9.47 feet to a point on a non-tangent curve to the right as shown on the map of the perimeter boundary of Coor's Field, as prepared by C.R. Moore Land Surveying, and dated October 15, 1992; thence, along the arc of said non-tangent curve to the right, a distance of 6.18 feet, said curve having a radius of 1270.00 feet, a central angle of 00° 16' 43", a chord length of 6.18 feet and a chord bearing of N 49° 47° 47° E, to the True Point of Beginning; thence, along the arc of said non-tangent curve to the right 135.20 feet, said curve having a radius of 1270.00 feet, a central angle of 01° 35' 18", a chord length of 35.20 feet and a chord bearing of N 50° 43' 48" E; thence, S 45° 25' 01" E, along a line parallel with and 1.65 feet southwesterly of the northeasterly line of said Lot 2, a distance of 71.41 feet; thence, N 44° 35' 11" E, a distance of 128.57 feet; thence, S 45' 25' 01" E, a distance of 413.77 feet; thence, S 36' 36' 09" E, a distance of 36.27 feet (a point on the northwesterly line of parcel TKS-11C-3-REV. 1 as recorded on September 17, 1992 at Reception No. R-92-0110100 of the Office of the Clerk and Recorder of the City and County of Denver; thence, S 44° 34' 43" W, along said northwesterly line, a distance of 20.24 feet; thence, N 36' 36' 09" W, a distance of 37.83 feet; thence, N 45° 25' 01" W, a distance of 382.23 feet; thence, S 44° 35' 11" W, a distance of 143.57 feet; thence, N 45' 25' 01" W, a distance of 105.18 feet to the True Point of Beginning.

Said tract of land contains 15,877 square feet (0.3645 acres), more or less, and is subject to all easements and Rights-of-Way, existing, or of record.

BASIS OF BEARING: The basis of bearing is the line from the Range Point at W. 29th Avenue and Delgany Street to the Range Point at W. 29th Avenue and Fox Street being N 89' 43' 43" E. Both Range Points are #8 rebars in boxes.

PLS 24330 JAMES V. SIROVATKA

ACTION

Section Registration of the Section

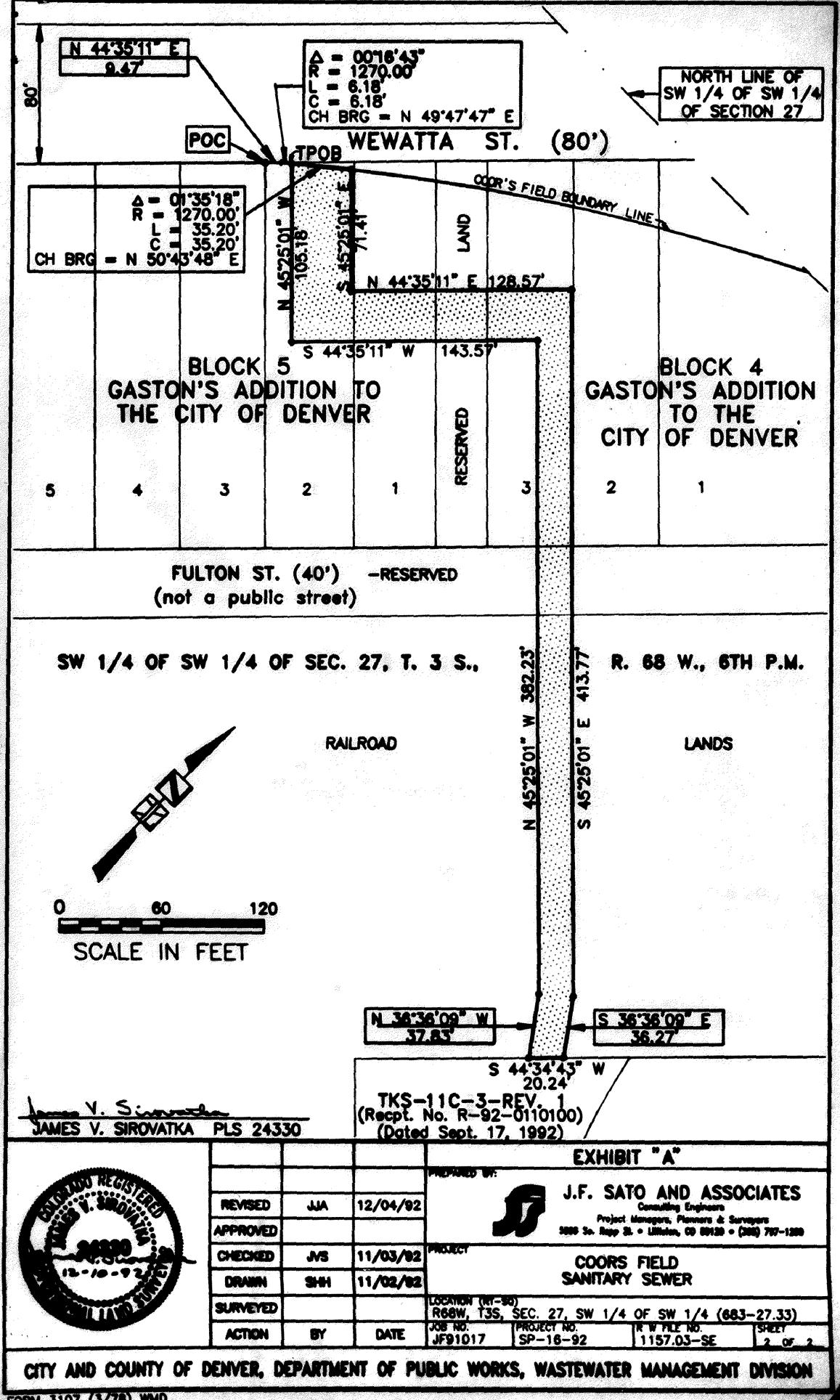
REVISED APPROVED	JVS	12/07/92	J.F. SATO AND ASSOCIATES  Consulting Engineers  Project Managers, Planners & Surveyors  Sees So. Repp St. • (Minden, CO 80120 • (303) 797-1280
CHECKED	NS	11/03/92	COORS FIELD
DRAMM	SHH	11/02/02	SANITARY SEWER
SURVEYED			R68W, T3S, SEC. 27, SW 1/4 OF SW 1/4 (683-27.33)

EXHIBIT "A"

1/4 (683-27.33) N W FILE NO. JOB NO. PROJECT NO. JF91017 SP-16-92 1157.03-SE

CITY AND COUNTY OF DENVER, DEPARTMENT OF PUBLIC WORKS, WASTEWATER MANAGEMENT DIVISION

DATE



FORM 3107 (3/78) WMD

Asset Management
City and County of Denver
1445 Cleveland Pt., Room 205
Denver, Converto Books