

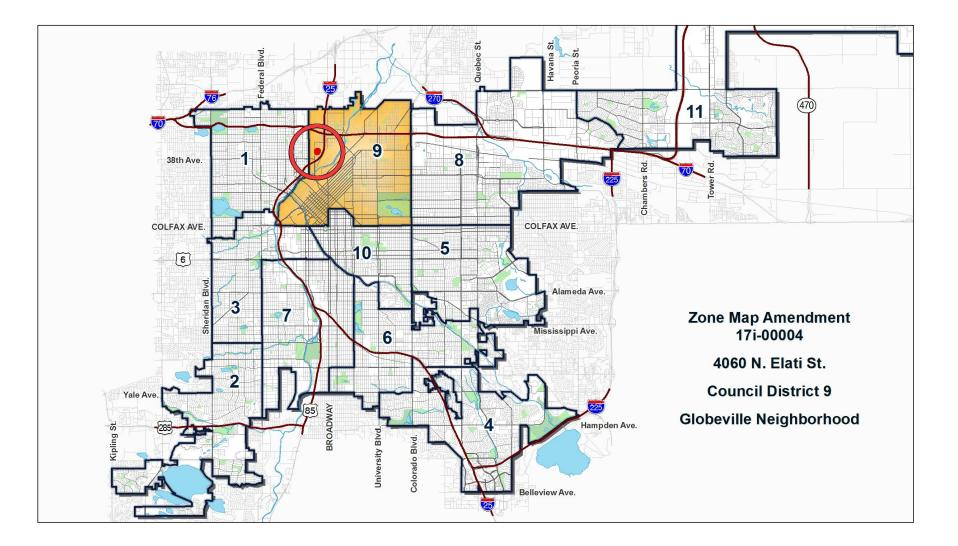
4060 North Elati Street

I-A, UO-2 to C-RX-12



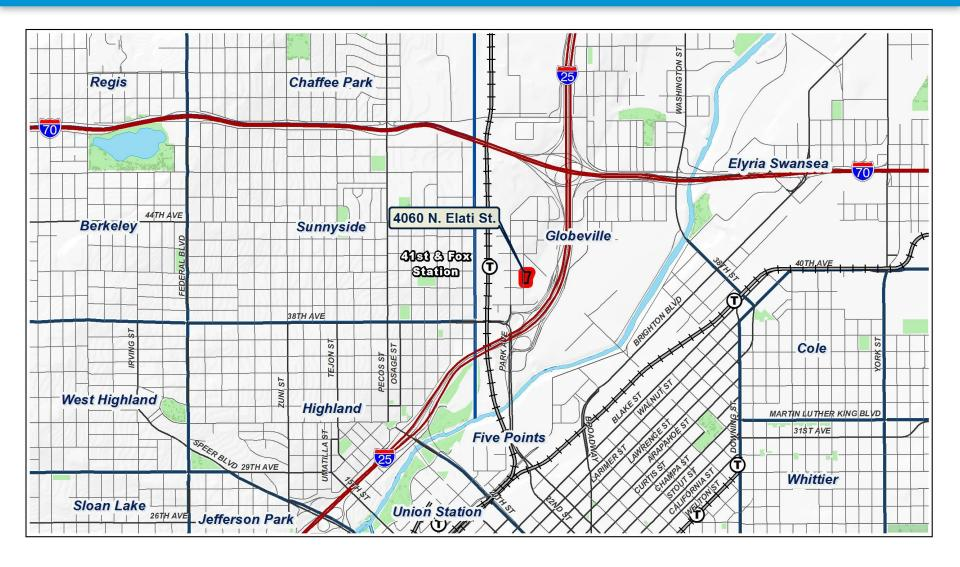


Council District 3



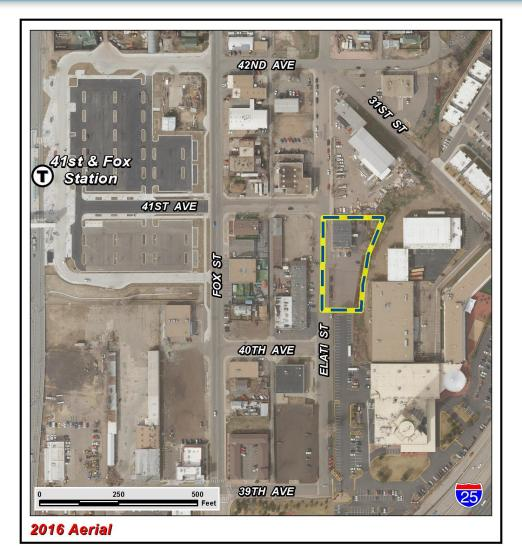


Globeville Neighborhood





Location and Request



4060 North Elati Street

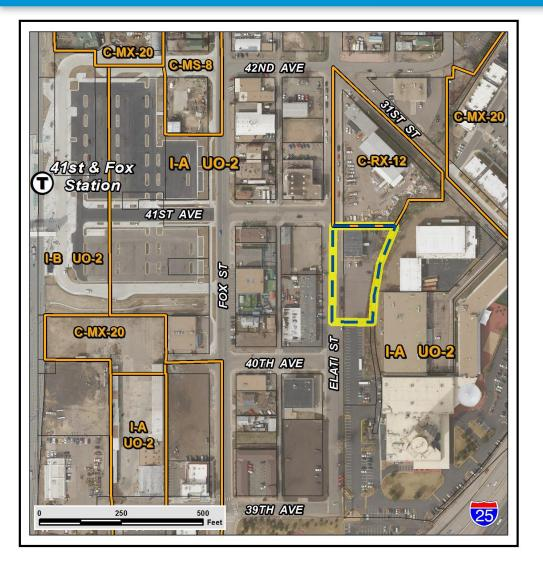
- 30,852 Sq Ft (approx.
 0.71 acres)
- At intersection of Elati and 41st Avenue
- Office building and parking lot on site

Property Owner request:

• Rezoning from I-A UO-2 to C-RX-12



Existing Context Zoning



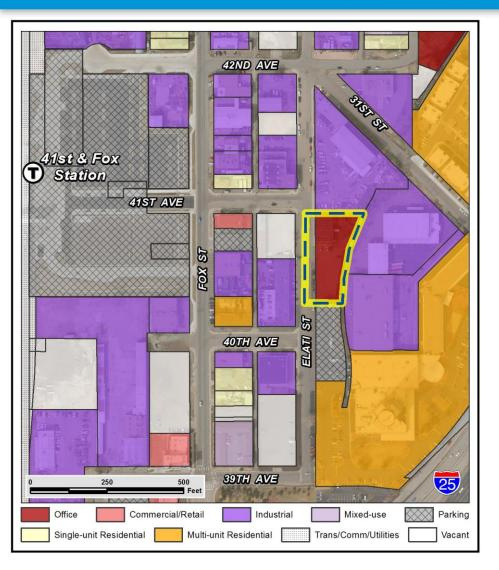
Subject Site: I-A UO-2

Surrounding Sites

- I-A UO-2
- C-RX-12
- C-MX-20



Existing Context Land Use



- Subject Site: office
- North: industrial
- South: vacant lot, multi-unit residential, industrial
- West: mix of industrial, commercial and residential





Aerial, looking northeast (Google Maps)

FOR CITY SERVICES VISIT CALL 311



Existing Context – Form/Scale

Subject site, looking northeast (Google Maps)



Subject site, looking southeast (Google Maps)







Existing Context – Form/Scale

Two-story industrial structure to north on site recently rezoned C-RX-12 (Google Maps)

FOR CITY SERVICES VISIT | CALL DenverGov.org | 311





Vacant Lot across street from subject site, looking southwest (Google Maps)



Existing Context – Form/Scale

Industrial building across street from subject site, looking west (Google Maps)

Vacant lot south of subject site, with Regency Housing tower in background (Google Maps)

FOR CITY SERVICES VISIT CALL DENVERGOV.ORG 311







Existing Zoning: I-A UO-2

- I-A: Light Industrial District
 - Does not allow new residential uses
 - Requires deep Primary Street setbacks
- UO-2: Billboard Use overlay, subject to spacing and other limitations in Denver Zoning Code





Request: C-RX-12 Urban <u>C</u>enter Neighborhood Context – <u>R</u>esidential Mi<u>x</u>ed Use – <u>12</u> stories max. ht.







- Promotes pedestrian-scaled development with residential and shopfront building forms
- Shallow front setbacks, high build-to requirements
- Intended to enhance the "ease and enjoyment" of walking for transit connections, shopping and other needs in a mixed-use area





- Informational Notice: March 15, 2017
- Planning Board notification signs and written notice (15 days): June 5 through June 21, 2017
- Planning Board: June 21, 2017
- Recommendation of Approval (9/0 vote)
- LUTI Committee: July 11, 2017
- Council Hearing: (tentative) August 21, 2017





- Registered Neighborhood Organizations Notified of this Application
 - 1. Denver Neighborhood Association, Inc.
 - 2. Globeville Civic Association #2
 - 3. Elyria Swansea/Globeville Business Association
 - 4. United Community Action Network Inc.
 - 5. Inter-Neighborhood Cooperation (INC)
 - 6. Globeville Civic Partners
 - 7. North Neighborhoods Democratic Council
 - 8. North Highlands Neighbors Association
 - 9. Denver Urban Resident Association
 - 10. Globeville K.A.R.E.S.

FOR CITY SERVICES VISIT | CALL DenverGov.org | 311



Review Criteria

Denver Zoning Code Review Criteria

- 1. Consistency with Adopted Plans
- 2. Uniformity of District Regulations
- 3. Further Public Health, Safety and Welfare
- 4. Justifying Circumstances
- 5. Consistency with Neighborhood Context, Zone District Purpose and Intent





Review Criteria

Denver Zoning Code Review Criteria

- 1. Consistency with Adopted Plans
 - Comprehensive Plan 2000
 - Blueprint Denver: A Land Use and Transportation Plan
 - 41st & Fox Station Area Plan
 - Globeville Neighborhood Plan
- 2. Uniformity of District Regulations
- 3. Further Public Health, Safety and Welfare
- 4. Justifying Circumstances
- 5. Consistency with Neighborhood Context, Zone District Purpose and Intent

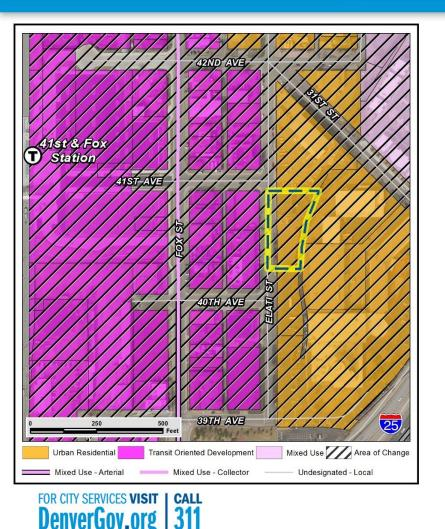




Comprehensive Plan 2000

- Environmental Sustainability Strategy 2-F Conserve land by: promoting infill development at sites where services and infrastructure are already in place. Designing mixed-use communities and reducing sprawl, so that residents can live, work and play within their own neighborhoods. Creating more density at transit nodes. (pg 39)
- Land Use Strategy 3-B Encourage quality infill development that is consistent with the character of the surrounding neighborhood; that offers opportunities for increased density and more amenities; and that broadens the variety of compatible uses. (pg 60)
- Land Use Strategy 4-A Encourage mixed-use, transit-oriented development that makes effective use of existing transportation infrastructure, supports transit stations, increases transit patronage, reduces impact on the environment, and encourages vibrant urban centers and neighborhoods. (pg 60)
- Denver's Legacies Strategy 3-A Identify areas in which increased density and new uses are desirable and can be accommodated. (pg 99)
 FOR CITY SERVICES VISIT DenverGov.org 311

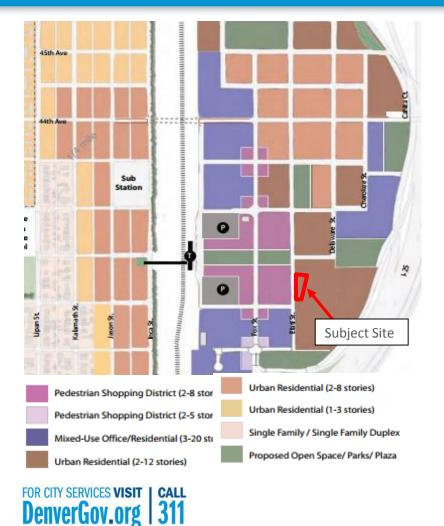




Blueprint Denver (2002)

- Land Use Concept:
 - Urban Residential
 - Higher density, primarily residential but may include complementary commercial uses
 - Ground-floor active uses, pedestrian-scaled facades and transparency
 - Area of Change
 - Channel growth where it is beneficial





41st and Fox Station Area Plan (2009)

- Land Use Concept:
 Urban Residential
- Recommended Building Height
 - 2-12 stories
- Support shopping, commercial and office uses near station



DenverGov.org | 311

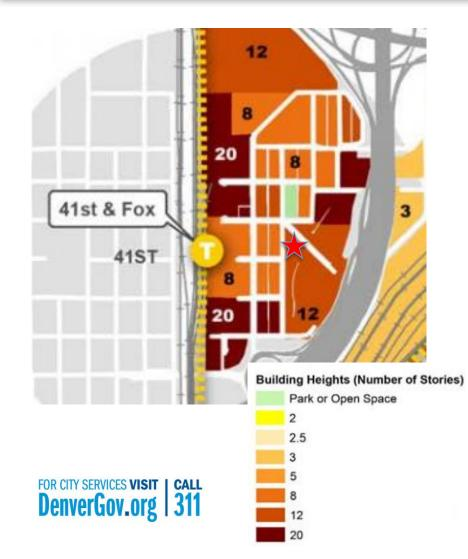
Review Criteria: Consistency with Adopted Plans



Globeville Neighborhood Plan (2014) Reinforces the recommendations from the 41st and Fox Station Area Plan

- Land Use Concept:
 - Urban Residential
- Area of Change





Globeville Neighborhood Plan (2014)

- Maximum recommended building height
 - 12 stories

Rezoning request to C-RX-12 is consistent with Globeville Neighborhood Plan



Review Criteria

Denver Zoning Code Review Criteria

- 1. Consistency with Adopted Plans
- 2. Uniformity of District Regulations
 - Request is consistent.
- 3. Further Public Health, Safety and Welfare
 - Implements adopted plans and policies for walkable development to support transit-oriented redevelopment
- 4. Justifying Circumstances
 - The land or its surrounding environs has changed or is changing to such a degree that it is in the public interest to encourage a redevelopment of the area or to recognize the changed character of the area
 - 41st and Fox commuter rail station to open in 2017
 - Ped and bicycle improvements recommended in 41st and Fox Plan have been implemented (bridge to Sunnyside, Inca Street multi-use path connection, etc.)
 - Redevelopment and proposals in area suggest transition from light industrial to denser, transitoriented context
 - I-A UO-2 zoning does not reflect City's adopted vision reinforced in Globeville Neighborhood Plan





Review Criteria

- 5. Consistency with Neighborhood Context, Zone District Purpose and Intent
 - Urban Center Neighborhood Context:
 - Multi-unit residential and mixed-use commercial; moderate to high building heights
 - Consistent building orientation, shallow setbacks, parking in the rear
 - High levels of multimodal access
 - C-RX zone districts promote safe, active, and pedestrianscaled, diverse areas through building forms that activate the street edge. Uses are primarily residential with neighborhood-scaled commercial uses





CPD Recommendation

- <u>CPD recommends approval, based on finding</u> <u>all review criteria have been met</u>
- 1. Consistency with Adopted Plans
- 2. Uniformity of District Regulations
- 3. Further Public Health, Safety and Welfare
- 4. Justifying Circumstances
- 5. Consistency with Neighborhood Context, Zone District Purpose and Intent

FOR CITY SERVICES VISIT | CALL DenverGov.org | 311