

2600 S Sheridan Blvd

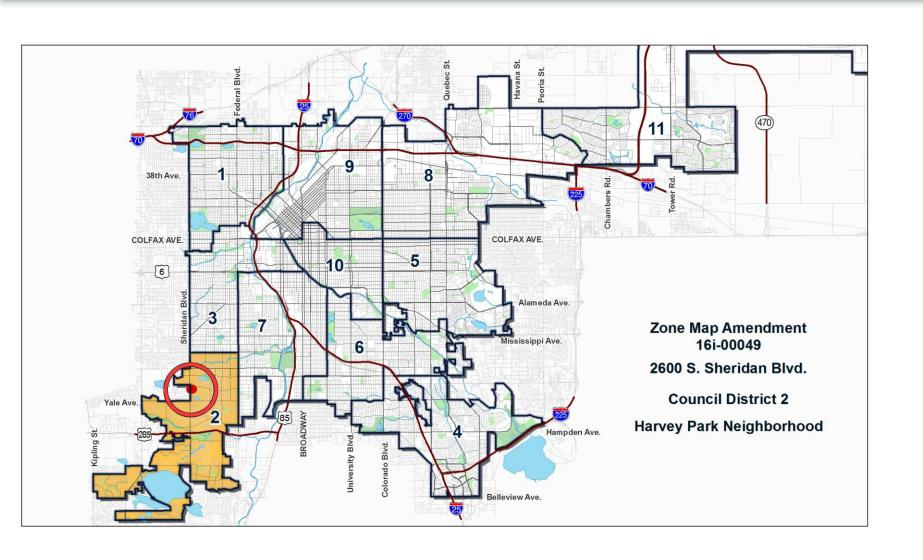
PUD #579 to S-SU-D

LUTI June 21, 2017



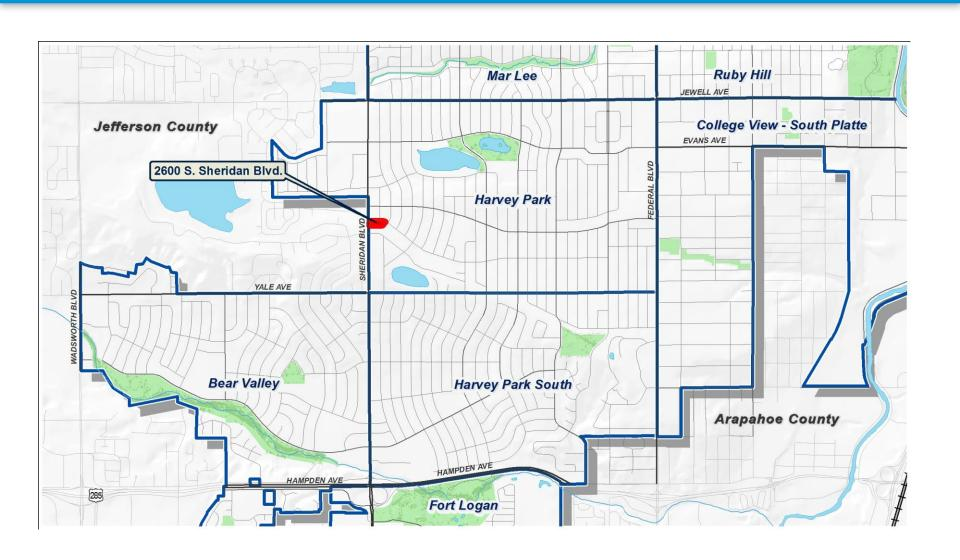


2600 S Sheridan PUD #579 to S-SU-D



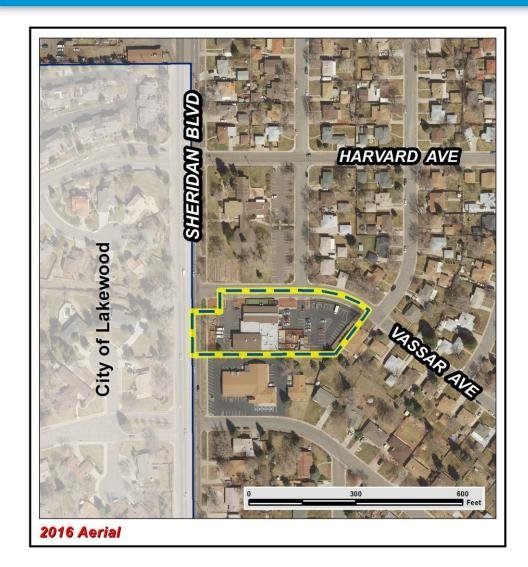


Council District 2





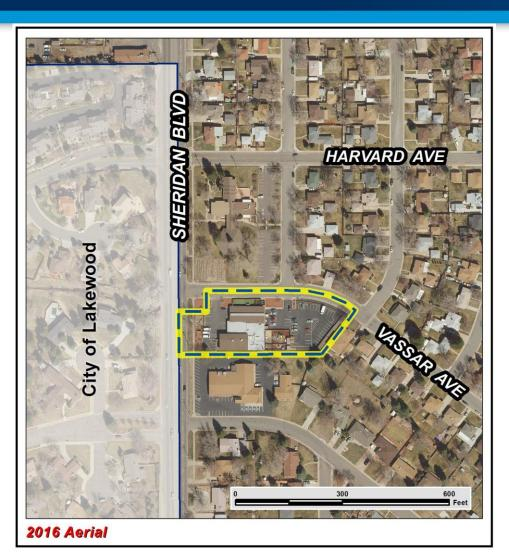
Location



- W Vassar Ave & S Sheridan Blvd
- Council District 2
- Harvey Park Neighborhood



Request



Property:


- 55,200 sq. ft.(approx. 1.26 acres)
- Day Care Center
- Requesting rezoning to allow for zone lot amendment
- Rezone from PUD579 to S-SU-D

Reminder: Approval of a rezoning is not approval of a proposed specific development project



S-SU-D

<u>Suburban N</u>eighborhood Context – <u>Single Unit</u> – <u>D</u> (6,000 sf zone lot)





Existing Context

- Zoning
- Land Use
- Building Form/Scale



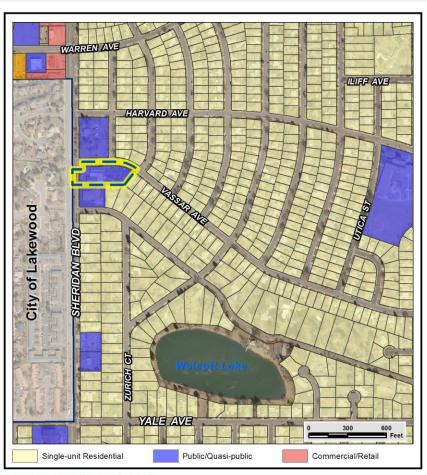
Existing Context - Zoning



- PUD 579 (2005)
 - Allows: R-1 uses and child care as a stand alone use
 - Limits GFA, Parking, setbacks, etc.
 prohibiting the ability for a zone lot amendment



Existing Context – Land Use

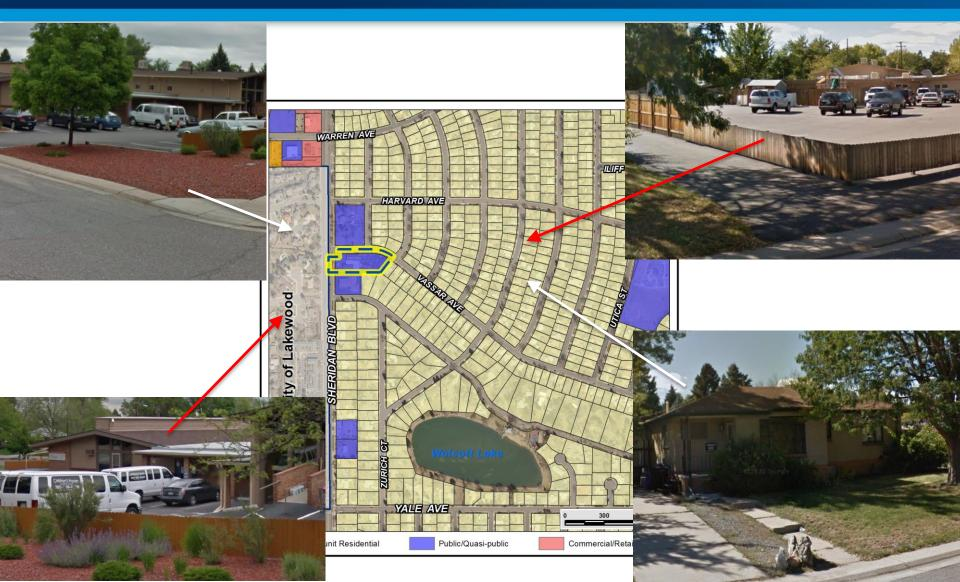


- Site: Public/Quasi-Public
- North: Public/Quasi-Public
- South: Public/Quasi-Public
- East: Single Unit Residential
- West: Single Unit Residential





Existing Context – Building Form/Scale







- Planning Board (June 21, 2017)
- Land Use, Transportation and Infrastructure Committee City Council (July 18, 2017)
- Public Outreach
 - RNOs: Harvey Park Improvement Association;
 Denver Neighborhood Association, Inc.; Inter-Neighborhood Cooperation (INC);
 - No comments
- Notification signs posted on property



- 1. Consistency with Adopted Plans
- 2. Uniformity of District Regulations
- 3. Further Public Health, Safety and Welfare
- 4. Justifying Circumstances
- 5. Consistency with Neighborhood Context, Zone District Purpose and Intent



- 1. Consistency with Adopted Plans
 - Comprehensive Plan 2000
 - Blueprint Denver: A Land Use and Transportation Plan
- 2. Uniformity of District Regulations
- 3. Further Public Health, Safety and Welfare
- 4. Justifying Circumstances
- 5. Consistency with Neighborhood Context, Zone District Purpose and Intent



Review Criteria: Consistency with Adopted Plans

Comprehensive Plan 2000

- Environmental Sustainability Strategy 2-F Conserve land by: promoting infill development with Denver at sites where services and infrastructure are already in place. Designing mixed-use communities and reducing sprawl, so that residents can live, work and play within their own neighborhoods. Creating more density at transit nodes. (p 39)
- Land Use Strategy 3-B Encourage quality infill development that is consistent
 with the character of the surrounding neighborhood; that offers opportunities
 for increased density and more amenities; and that broadens the variety of
 compatible uses. (p 60)
- Economic Activity Strategy 1-F Support a collaborative effort by business, educational intuitions and regulatory agencies to enhance the supply, quality of childcare. (p 130)
- Neighborhoods Strategy 1-F Invest in neighborhoods to help meet citywide goals and objectives for a range of housing types and prices, community facilities, human services and mobility. Continue to foster integrity and livability of neighborhoods. (p 150)



Review Criteria: Consistency with Adopted Plans



Blueprint Denver (2002)

- Land Use Concept:
 - Single Family Residential
 - Same land uses as a town center or neighborhood center, but orients those uses in a linear rather than circular pattern
 - Scaled to be compatible with surrounding residential neighborhoods
 - Continuous street frontage of buildings, wide sidewalks, onstreet parking, and shared parking among businesses
 - Area of Stability



Review Criteria: Consistency with Adopted Plans



Blueprint Denver (2002)

- Future Street Classification:
 - Residential Arterial: S
 Sheridan Blvd
 - High degree of mobility and generally serve longer vehicle trips
 - Movement of people and goods, rather than access is the primary function
 - Undesignated Local: W
 Vassar Ave
 - Local streets are influenced less by traffic volumes and are tailored more to providing local access
 - Low travel speeds because of their "neighborhood" nature

Reminder: Evaluating whether the proposed zone district is consistent with the Future Street Classification, but not to assess the traffic impacts of a specific development proposal.



- 1. Consistency with Adopted Plans
 - CPD finds the rezoning is consistent?? with Comprehensive Plan 2000, Blueprint Denver: A Land Use and Transportation Plan, Others here:
- 2. Uniformity of District Regulations
- 3. Further Public Health, Safety and Welfare
- 4. Justifying Circumstances
- 5. Consistency with Neighborhood Context, Zone District Purpose and Intent



- 1. Consistency with Adopted Plans
- 2. Uniformity of District Regulations
- 3. Further Public Health, Safety and Welfare
- 4. Justifying Circumstances
 - Denver Zoning Code (DZC)
 - Neighborhood and citywide demand for child care
 - Change in the land abutting 5880 W Vassar
- 5. Consistency with Neighborhood Context, Zone District Purpose and Intent



CPD Recommendation

CPD recommends APPROVAL, based on finding all review criteria have been met

- 1. Consistency with Adopted Plans
- 2. Uniformity of District Regulations
- 3. Further Public Health, Safety and Welfare
- 4. Justifying Circumstances
- 5. Consistency with Neighborhood Context, Zone District Purpose and Intent