#### **Community Planning and Development**

Planning Services



201 W. Colfax Ave., Dept. 205 Denver, CO 80202 p: 720.865.2915 f: 720.865.3052 www.denvergov.org/CPD

TO:	Land Use Transportation and Infrastructure Committee
FROM:	Analiese Hock, Senior City Planner
DATE:	July 18, 2017
RE:	Official Zoning Map Amendment Application #2016I-00049

# **Staff Report and Recommendation**

Based on the criteria for review in the Denver Zoning Code, Staff recommends approval for Application #2016I-00049.

### **Request for Rezoning**

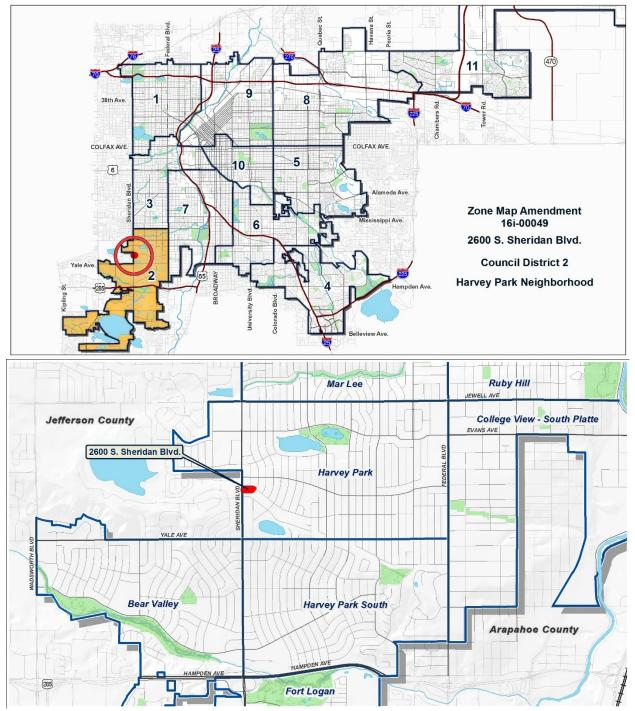
Address:	2600 South Sheridan Boulevard
Neighborhood:	Harvey Park
Council District:	Council District 2
RNOs:	Harvey Park Improvement Association
	Denver Neighborhood Association, Inc.
	Inter-Neighborhood Cooperation (INC)
Area of Property:	1.272 Acres
Current Zoning:	PUD 579
Proposed Zoning:	S-SU-D
Property Owner(s):	TMK Properties, LLC
<b>Owner Representative:</b>	Gretchen Williams

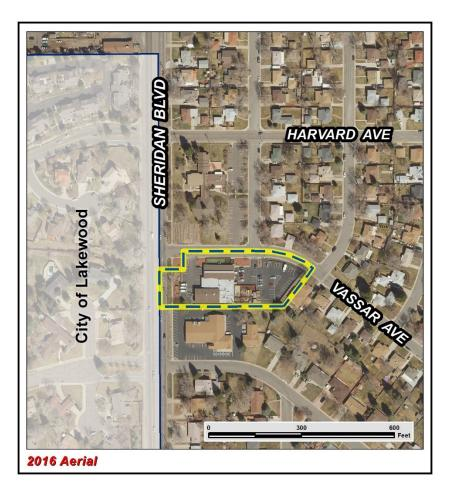
# **Summary of Rezoning Request**

- The subject property is located in the Harvey Park statistical neighborhood, at the intersection of South Sheridan Boulevard and West Vassar Avenue.
- The site is currently a non-residential structure being operated as a child care center.
- The subject property is in PUD 579. Uses are limited to R-1 uses, child care center, and a church.
- The property owners are requesting a rezoning from Former Chapter 59 (FC59) PUD 579 to allow for a zone lot amendment. The outcome of the zone lot amendment would allow for the sale of a 15' portion of the site to a neighbor who has been using the land as a drive way.
- The requested S-SU-D zone district is in the Suburban context, is a <u>Single U</u>nit district allowing suburban houses with a minimum zone lot area of 6,000 square feet. Additionally, this zone district allows for other uses such as Community Centers, Day Care Centers, Elementary or Secondary Schools, and Public and Religions Assemblies, subject to the use limitations in Article 11 of the Denver Zoning Code. Further details of the zone district can be found in Article 3 of the Denver Zoning Code (DZC).



# **Existing Context**





The following table summarizes the existi	ng context proximate to the subject site:

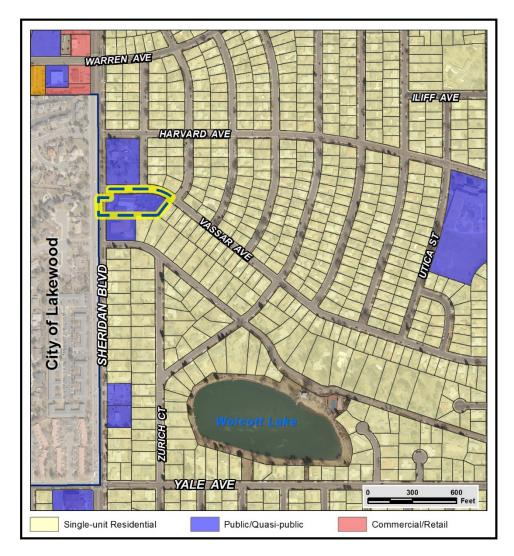
	Existing Zoning	Existing Land Use	Existing Building Form/Scale	Existing Block, Lot, Street Pattern	
Site	PUD 487	Public/Quasi-Public (Child Care)	2 story non-residential building with surface parking	Typically an irregular pattern of block shapes surrounded by	
North	S-SU-D	Public/Quasi Public (Religious Assembly)	1 story religious assembly building with surface parking and landscaping	curvilinear streets within a modified or non- existent grid, and no	
South	S-SU-I	Public/Quasi Public (Religious Assembly)	1 story religious assembly building with surface parking and landscaping	alleys. Block shapes and sizes vary. The typical block pattern includes	
East	S-SU-D	Single Unit Residential	1 story single family residential	attached sidewalks, street and surface parking.	
West	City of Lakewood	Single Unit Residential	1 story single family residential		

# 1. Existing Zoning



The current zoning on the site is a Former Chapter 59 PUD 579. The purpose of the Planned Unit Development (PUD) was to allow for the child care use without the operation of a church use. The PUD limits the uses to church and/or child care center and R-1 uses. The PUD places additional limitations on the church and child care uses to 14,526 s.f. and vehicular parking spaces to 65 (a requirement far in excess of the current DZC minimum of 1 per 1,000 s.f. resulting in 15 spaces). The PUD establishes a maximum building height of two stories and 40 ft. along with specified building setbacks. Additional details of the PUD standards are attached to this staff report.

As is the case with many Former Chapter 59 PUDs, the regulations and district plan of the PUD are written too specifically to accommodate a change to the site or zone lot. The applicant's desire for a zone lot split to sell off a 15' foot strip to the eastern neighbor cannot be accomplished under the existing PUD because the resultant zone lot would not comply with the minimum setback.



# 2. Existing Land Use Map

# 3. Existing Building Form and Scale



Subject property; view from West Vassar Ave (source: Google maps)



View of residential property to the east of the subject property, looking southwest from West Vassar Ave (source: Google maps)



View of buildings to the south of the subject site, looking east from Sheridan Boulevard (source: Google maps)



View of building to the north of the subject site, looking west from South Zurich Court and West Vassar Ave (Source: Google maps)

# **Summary of City Agency Referral Comments**

As part of the DZC review process, the rezoning application is referred to potentially affected city agencies and departments for comment. A summary of agency referral responses follows:

### Development Services – Project Coordination: Approved

A Zone Lot Amendment shall be processed in order to modify the Zone Lot Boundaries between 2600 S Sheridan Boulevard, and 5080 W Vassar Avenue. This Zone Lot Amendment shall show the existing driveway to be located on 5080 W Vassar Avenue's Zone Lot, thereby amending the boundaries of 2600 S Sheridan Avenue's Zone Lot.

### Development Services – Wastewater: Approved

No objection to the rezoning.

However, all CCD Wastewater requirements will be applied to any future developments.

### Environmental Health: Approved

DEH is not aware of environmental concerns here that would impact the request and does not object to the rezoning.

General Notes: Most of Colorado is high risk for radon, a naturally occurring radioactive gas. Due to concern for potential radon gas intrusion into buildings, DEH suggests installation of a radon mitigation system in structures planned for human occupation or frequent use. It may be more cost effective to install a radon system during new construction rather than after construction is complete.

If renovating or demolishing existing structures, there may be a concern of disturbing regulated materials that contain asbestos or lead-based paint. Materials containing asbestos or lead-based paint should be managed in accordance with applicable federal, state and local regulations.

The Denver Air Pollution Control Ordinance (Chapter 4- Denver Revised Municipal Code) specifies that contractors shall take reasonable measures to prevent particulate matter from becoming airborne and to prevent the visible discharge of fugitive particulate emissions beyond the property on which the emissions originate. The measures taken must be effective in the control of fugitive particulate emissions at all times on the site, including periods of inactivity such as evenings, weekends, and holidays.

Denver's Noise Ordinance (Chapter 36–Noise Control, Denver Revised Municipal Code) identifies allowable levels of noise. Properties undergoing Re-Zoning may change the acoustic environment, but must maintain compliance with the Noise Ordinance. Compliance with the Noise Ordinance is based on the status of the receptor property (for example, adjacent Residential receptors), and not the status of the noise-generating property. Violations of the Noise Ordinance commonly result from, but are not limited to, the operation or improper placement of HV/AC units, generators, and loading docks. Construction noise is exempted from the Noise Ordinance during the following hours, 7am–9pm (Mon–Fri) and 8am–5pm (Sat & Sun). Variances for nighttime work are allowed, but the variance approval process requires 2 to 3 months. For variance requests or questions related to the Noise Ordinance, please contact Paul Riedesel, Denver Environmental Health (720-865-5410).

> Scope & Limitations: DEH performed a limited search for information known to DEH regarding environmental conditions at the subject site. This review was not intended to conform to ASTM standard practice for Phase I site assessments, nor was it designed to identify all potential environmental conditions. In addition, the review was not intended to assess environmental conditions for any potential right-of-way or easement conveyance process. The City and County of Denver provides no representations or warranties regarding the accuracy, reliability, or completeness of the information provided.

### Public Works – City Surveyor: Approved

Real Estate: Approved

### **Public Review Process**

	Date
CPD informational notice of receipt of the rezoning application to all affected members of City Council and registered neighborhood organizations:	2/14/2017
Property legally posted for a period of 15 days and CPD written notice of the Planning Board public hearing sent to all affected members of City Council and registered neighborhood organizations:	6/5/2017
Planning Board voted unanimously at the public hearing to recommend approval to City Council	6/21/2017
CPD written notice of the Land Use, Transportation and Infrastructure Committee meeting sent to all affected members of City Council and registered neighborhood organizations, at least ten working days before the meeting:	6/30/17

### • Registered Neighborhood Organizations (RNOs)

- Harvey Park Improvement Association
- Denver Neighborhood Association, Inc.
- Inter-Neighborhood Cooperation (INC)

### • Other Public Comment

As of the date of this staff report, no comments have been received on the application.

### **Criteria for Review / Staff Evaluation**

The criteria for review of this rezoning application are found in DZC, Sections 12.4.10.7 and 12.4.10.8, as follows:

### DZC Section 12.4.10.7

1. Consistency with Adopted Plans

- 2. Uniformity of District Regulations and Restrictions
- 3. Public Health, Safety and General Welfare

### DZC Section 12.4.10.8

- 1. Justifying Circumstances
- 2. Consistency with Neighborhood Context Description, Zone District Purpose and Intent Statements

# 1. Consistency with Adopted Plans

The following adopted plans apply to this property:

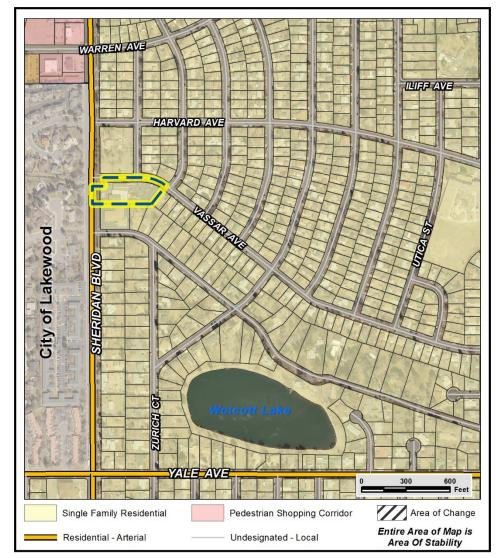
- Denver Comprehensive Plan 2000
- Blueprint Denver (2002)

### Denver Comprehensive Plan 2000

The proposal is consistent with many Denver Comprehensive Plan strategies, including:

- Environmental Sustainability Strategy 2-F Conserve land by: promoting infill development with Denver at sites where services and infrastructure are already in place. Designing mixed-use communities and reducing sprawl, so that residents can live, work and play within their own neighborhoods. Creating more density at transit nodes. (p 39)
- Land Use Strategy 3-B Encourage quality infill development that is consistent with the character of the surrounding neighborhood; that offers opportunities for increased density and more amenities; and that broadens the variety of compatible uses. (p 60)
- Economic Activity Strategy 1-F Support a collaborative effort by business, educational intuitions and regulatory agencies to enhance the supply, quality of childcare. (p 130)
- Neighborhoods Strategy 1-F Invest in neighborhoods to help meet citywide goals and objectives for a range of housing types and prices, community facilities, human services and mobility. Continue to foster integrity and livability of neighborhoods. (p 150)

The proposed map amendments will enable for the continued use of a child-care facility while maintaining a residential single-unit zoning that is consistent with the neighborhood. The rezoning is consistent with these plan recommendations.



**Blueprint Denver** 

According to the **Blueprint Denver** Plan Map, updated by subsequent adopted plans, this site has a concept land use of Single **Family Residential** and is located in an Area of Stability. **Single Family** Residential areas "represent the majority of Denver's residential areas... densities are fewer than 10 units per acre, often less than six units per acre neighborhood-wide, and the employment base is significantly smaller than the housing base. Singlefamily homes are the predominant residential type" (p. 42). The S-SU-D zone district allows for single family homes

and is consistent with the Blueprint land use designation. Additionally, the single unit districts allow for additional community serving uses such as child care centers and religious institutions with limitations details in Article 11 of the Denver Zoning Code.

# Area of Stability

The subject site is designated as an Area of Stability. A Blueprint Denver strategy is to "preserve stable neighborhoods" (p 23) with the desire "to maintain the character of an area while accommodating new development and redevelopment in appropriate locations" (p 24). The rezoning application is consistent with the Blueprint Denver Area of Stability recommendations. The rezoning application for single-unit zoning consistent with the surrounding neighborhood will further stabilize the neighborhood while continuing to offer community services at the neighborhood scale.

### **Street Classifications**

Blueprint Denver classifies South Sheridan Boulevard as a Residential Arterial. Arterials are "major roadways designed to provide a high degree of mobility and serve longer vehicle trips to, from, and within major activity centers in Denver and the region" with a focus on the "movement of people and goods, rather than access" (p 51) Additionally, arterials "serve higher-density and higher-intensity land uses adjacent to the streets" (p 194). More specifically, residential arterials "serve longer distance trips than residential local or collector streets" (p 62). The designation of South Sheridan Boulevard supports the transportation demands of the child care use throughout the neighborhood and region.

Blueprint Denver classifies West Vassar Avenue as an Undesignated Local. Local Streets are "influenced less by traffic volumes and are tailored more to providing local access. Mobility on local streets is typically incidental and involves relatively short trips at lower speeds to and from other streets. Because of their 'neighborhood' nature, travel speeds are usually lower than collectors and arterials" (p 51). The S-SU-D zone district is an appropriate zone district for this Undesignated Local street classification by allowing residential and community serving uses that are consistent with the existing context and character.

# PUD Zoning

Blueprint Denver makes several recommendations to modernize Denver's zoning code and address the problems that arise from old zoning. "Concerns with PUDs are that their widespread proliferation has increased the complexity of regulating land use, and the conditions they place on development sometimes perform poorly and inflexibly once the PUD has been adopted. This issue can be addressed if the city acts on the authority to repeal obsolete PUD zoning and change it to a more appropriate district" (p. 82). The proposed rezoning of a Former Chapter 59 PUD to the Denver Zoning Code would implement this guidance from Blueprint Denver resulting in more flexible and less complex zoning.

The rezoning to S-SU-D at the subject site is consistent with *Blueprint Denver*'s guidance.

# 2. Uniformity of District Regulations and Restrictions

The proposed rezoning to S-SU-D will result in the uniform application of zone district building form, use and design regulations.

# 3. Public Health, Safety and General Welfare

The proposed official map amendment furthers the public health, safety, and general welfare of the City primarily through implementation of the city's adopted land use plans including Comprehensive Plan 2000 and Blueprint Denver. Additionally, the allowance for more community serving uses will promote the public health, safety, and general welfare of the City.

# 4. Justifying Circumstance

The application identifies several changed or changing conditions as the Justifying Circumstance under DZC Section 12.4.10.8.A.4, "The land or its surrounding environs has changed or is changing to such a degree that it is in the public interest to encourage a redevelopment of the area or to recognize the changed character of the area." Since the approval of the current PUD in 2005, the adoption of the Denver Zoning Code in 2010 introduced the S-SU-D zone district as an appropriate zone district for

Single Family Residential concept land use areas. At the time of PUD 579, the S-SU-D zone district was not available nor was some of the built-in flexibility for child-care uses that the Denver Zoning Code now offers. The eastern 15-ft. portion of the PUD has changed in use and become a driveway for the property located at 5080 West Vassar Avenue and therefore has been a change to "the land," which the rezoning would better recognize.

In general, Denver and the region has seen an increase in demand for child-care services as a result of the increase in the population and specifically children. According to *The Status of Denver's Children: A Community Resource 2017,* there has been an increase of children under the age of 18 by four percent across the city with Harvey Park and surrounding neighborhoods seeing even greater increases of 26-34% (p. 22). The report also states that the "U.S. Census Bureau estimates 65 percent of Denver children age five and younger had all available parents in the labor force in 2015. This means that approximately 34,000 young children in Denver needed care during the day while their parents work. There are approximately 23,500 licensed child care slots in day care centers, day care homes, and preschools in Denver" (p. 78). Therefore, there is not only a current shortage of child care centers, but a growing demand for the growth and expansion of these centers to meet the existing needs of Denver's families. Accordingly, Sec. 12.4.10.8.A.4 is an appropriate justifying circumstance for the proposed rezoning.

# 5. Consistency with Neighborhood Context Description, Zone District Purpose and Intent Statements

The requested S-SU-D zone district is within the Suburban Neighborhood Context. The neighborhood context generally consists of single-unit and multi-unit residential, commercial strips and centers, and office parks. Commercial buildings are often separated from residential. The context consists of an irregular pattern of block shapes. Building height is typically low, except for some mid- and high-rise structures, particularly along arterial streets. The subject site and the surrounding neighborhood are consistent with the layout, use mix, and characteristics of this suburban neighborhood context.

The general purpose of the residential districts is to promote and protect residential neighborhoods within the character of the Suburban Neighborhood Context. These standards recognize common residential characteristics within the Suburban Neighborhood Context but accommodate variation by providing a range of Residential Zone Districts. The regulations provide certainty to property owners, developers, and neighborhoods about the limits of what is allowed in a residentially-zoned area. These regulations are also intended to reinforce desired development patterns in existing neighborhoods while accommodating reinvestment.

The specific intent of the zone district is to allow for suburban houses with a minimum zone lot area of 6,000 square feet. The existing building would be subject to the standards of the suburban house building form standards and would therefore be consistent with the zone district purpose and intent statements.

# Attachments

- 1. Application
- 2. Existing PUD 579



**REZONING GUIDE** 

**Rezoning Application Page 1 of 3** 

# **Zone Map Amendment (Rezoning) - Application**

PROPERTY OWNER INFORMATION*		PROPERTY OWNER(S) REPRESENTATIVE**		
CHECK IF POINT OF CONTACT FOR APPLICATION			INT OF CONTACT FOR APPLICATION	
Property Owner Name	TKM Properties, LLC	Representative Na	me Gretchen Williams	
Address	2490 S. Harlan St.	Address	484 Gilpin Street	
City, State, Zip	Lakewood, CO 80227	City, State, Zip	Denver, CO 80218	
Telephone	303-985-2274	Telephone	303-394-4123	
Email tmaxt@earthlink.net		Email	gretchen.williams1@mygait.com	
*If More Than One Property Owner: All standard zone map amendment applications shall be initiated by all the owners of at least 51% of the total area of the zone lots subject to the rezoning application, or their representatives autho- rized in writing to do so. See page 3.			**Property owner shall provide a written letter authorizing the repre- sentative to act on his/her behalf.	
Please attach Proof of Ownership acceptable to the Manager for each property owner signing the application, such as (a) Assessor's Record, (b) Warranty deed or deed of trust, or (c) Title policy or commitment dated no earlier than 60 days prior to application date.				

### SUBJECT PROPERTY INFORMATION

Location (address and/or boundary description):	2600 S. Sheridan Blvd., Denver, CO 80227		
Assessor's Parcel Numbers:	05304-06-018-000		
Area in Acres or Square Feet:	55,200 SF		
Current Zone District(s):	PUD 579		
PROPOSAL			
Proposed Zone District:	S-SU-D		
Does the proposal comply with the minimum area requirements specified in DZC Sec. 12.4.10.3:	Yes	No	

	Return completed form to rezoning@denvergov.org
For Office Use Only:	
Date Fee	720-865-2974-, rezoningiødenvergov.org





**Rezoning Application Page 2 of 3** 

REVIEW CRITERIA				
	Consistency with Adopted Plans: The proposed official map amendment is consistent with the City's adopted plans, or the proposed rezoning is necessary to provide land for a community need that was not anticipated at the time of adoption of the City's Plan.			
General Review Crite- ria: The proposal must comply with all of the	Please provide an attachment describing relevant adopted plans and how proposed map amendment is consistent with those plan recommendations; or, describe how the map amendment is necessary to provide for an unanticipated community need.			
general review criteria DZC Sec. 12.4.10.7	✓ Uniformity of District Regulations and Restrictions: The proposed official map amendment results in regulations and restrictions that are uniform for each kind of building throughout each district having the same classification and bearing the same symbol or designation on the official map, but the regulations in one district may differ from those in other districts.			
	Public Health, Safety and General Welfare: The proposed official map amendment furthers the public health, safety, and general welfare of the City.			
Additional Review Cri- teria for Non-Legislative Rezonings: The proposal must comply with both of the additional review criteria DZC Sec. 12.4.10.8	Justifying Circumstances - One of the following circumstances exists:         ✓         The existing zoning of the land was the result of an error.         The existing zoning of the land was based on a mistake of fact.         The existing zoning of the land failed to take into account the constraints on development created by the natural characteristics of the land, including, but not limited to, steep slopes, floodplain, unstable soils, and inadequate drainage.         The land or its surroundings has changed or is changing to such a degree that it is in the public interest to encourage a redevelopment of the area to recognize the changed character of the area.         It is in the public interest to encourage a departure from the existing zoning through application of supplemental zoning regulations that are consistent with the intent and purpose of, and meet the specific criteria stated in, Article 9, Division 9.4 (Overlay Zone Districts), of this Code.         Please provide an attachment describing the justifying circumstance.         ✓       The proposed official map amendment is consistent with the description of the applicable neighborhood context, and with the stated purpose and intent of the proposed Zone District.         Please provide an attachment describing how the above criterion is met.			
REQUIRED ATTACHI	MENTS			
Please ensure the following	g required attachments are submitted with this application:			
<ul> <li>Legal Description (required to be attached in Microsoft Word document format)</li> <li>Proof of Ownership Document(s)</li> <li>Review Criteria</li> </ul>				
ADDITIONAL ATTACHMENTS				
Please identify any additional attachments provided with this application:				
Written Authorization	to Represent Property Owner(s)			
Please list any additional a	ttachments:			
Last updated. November 4, 2016	Return completed form to rezoning@denvergov.org			

201 W. Colfax Ave., Dept. 205



COMMUNITY PLANNING & DEVELOPMENT

**REZONING GUIDE** 

**Rezoning Application Page 3 of 3** 

### PROPERTY OWNER OR PROPERTY OWNER(S) REPRESENTATIVE CERTIFICATION/PETITION

We, the undersigned represent that we are the owners of the property described opposite our names, or have the authorization to sign on behalf of the owner as evidenced by a Power of Attorney or other authorization attached, and that we do hereby request initiation of this application. I hereby certify that, to the best of my knowledge and belief, all information supplied with this application is true and accurate. I understand that without such owner consent, the requested official map amendment action cannot lawfully be accomplished.

Property Owner Name(s) (please type or print legibly)	Property Address City, State, Zip Phone Email	Property Owner In- terest % of the Area of the Zone Lots to Be Rezoned	Please sign below as an indication of your consent to the above certification statement (must sign in the exact same manner as title to the property is held)	Date	Indicate the type of owner- ship documen- tation provided: (A) Assessor's record, (B) war- ranty deed or deed of trust, (C) title policy or commitment, or (D) other as approved	Property owner repre- sentative written authori- zation? (YES/NO)
<b>EXAMPLE</b> John Alan Smith and Josie Q. Smith	123 Sesame Street Denver, CO 80202 (303) 555-5555 sample@sample.gov	100%	John Alan Smith Jesie (?. Smith	01/01/12	(A)	NO
TKM Properties, LLC	2600 S. Sheridan Blvd. Denver, CO 80227	100%	Thomas D. Maxwell Kathleen A. Marwell/gfu	2/3/17 )		Yes
			U		5	
		,				

Last updated, November 4, 2016

Return completed form to rezoning@denvergov.org

201 W. Colfax Ave., Dept. 205

Denver, CO 80202

720-865-2974 - rezoning@denvergov.d

# LEGAL DESCRIPTION

2600 S. SHERIDAN BLVD.

Lots 1 and 2, Block 1, RESUBDIVISION OF LAKERIDGE, according to the recorded plat thereof, EXCEPT that part described as follows:

Beginning at a point 1959.7 feet North and 46 feet East of the Southwest corner of Section 30, Township 4 South, Range 68 West (which point is 30 feet North and 15 feet East of the Northwest corner of Lakeridge as originally platted); thence North parallel to the West line of said Section a distance of 25 feet; thence East at right angles 25 feet; thence South 25 feet; thence West 25 feet to the Point of Beginning, City and County of Denver, State of Colorado.

ACTION: R SCREEN: PUBL USERID: CIEL	01/27/17 10:12:05 AM					
PUBLIC INFORMATION						
2490 HARLAN ST S LAKEWOOD CO 80227-4020 SITUS ADDRESS	EXC PT TO PUBLIC SERVICE CO   					
2600 SHERIDAN BLVD S DENVER STAT/COMP: A COMPLETE						
ASSESSMENT INFORMATION+						
ASSESSED   EXEMPT	364,010 141,060 222,950   0   364,010					
RECEPTION: 20081 59512 RECP DATE: 20081121 TAX DIST: DENVER PROP CLASS: RES SQ FT: YEAR BUILT: 1966	INSTRUMENT: QC PIN: 161655706 ZONING: SSU SREX: N COMM SQ FT: 14,526 MODEL: 19 COMM BSMT: 2,801					

# TKM PROPERTIES, LLC 2490 So. Harlan St. Lakewood, CO 80227

2/4/17

Rezoning

Denver Community Planning & Development

201 W. Colfax Ave.

Denver, CO 80202

RE: TKM Properties, Inc.

Property Location: 2600 So. Sheridan Blvd.

Denver, CO 8227

TKM Properties, Inc. is requesting a zoning change on the property noted above. The process has begun and all documentation has been submitted to date. Gretchen Williams has been invaluable to us in this process. We are currently out of the city for a period of time, and have asked Gretchen if she would continue this process on our behalf.

We wish to advise that Gretchen Williams has agreed to pursue this on our behalf and we request that she be allowed to handle the process going forward and keeping us apprised. This letter authorizes her to proceed on our behalf.

Thank you.


Hond Minunk

Thomas D. Maxwell and Kathie A. Maxwell

TKM Properties, Inc.



# Colorado Secretary of State Wayne W. Williams



#### For this Record...

Filing history and documents Get a certificate of good standing File a form Subscribe to email notification Unsubscribe from email notification

Business Home Business Information Business Search

FAQs, Glossary and Information

# Summary

Details				
Name	TKM Properties, LLC			
Status	Good Standing Formation date 08/18/2008			
ID number	20081439064         Form         Limited Liability Company			
Periodic report month	August Jurisdiction Colorado			
Principal office street address	2490 South Harlan St., Lakewood, CO 80227, United States			
Principal office mailing address	n/a			

Registered Agent	
Name	Tom Maxwell
Street address	2490 South Harlan St., Lakewood, CO 80227, United States
Mailing address	n/a

Filing history and documents Get a certificate of good standing Get certified copies of documents File a form Set up secure business filing Subscribe to email notification Unsubscribe from email notification

#### Terms & conditions | Browser compatibility



City & County Of Denver QCD	
QU	IT CLAIM DEED
THIS DEED, made this 10th day of March 2	006 between:
Children's Haven Child Care Center, a Colora	ada papprofit corporation
of the City and *County of <u>Denver</u>	and State of Colorado, grantor(s), and
Kathleen A. Maxwell and Thomas A. Maxwe	11
whose legal address is 2490 South Harlan Str	reet, Lakewood, CO 80227
of the City and *County of Denver	and State of Colorado, grantee(s),
good and valuable services the receipt and sufficiency of which is hereby CLAIMED, and by these presents does remiss heirs, successors and assigns forever, all the ri	id in consideration of the sum of <b>Ten Dollars and other</b> DOLLARS, acknowledged, <b>has</b> remised, released, sold and QUIT e, release, sell and QUIT CLAIM unto the grantee(s), <b>it's</b> ight, title, interest, claim and demand which the grantor(s) improvements, if any, situate, lying and being in the Colorado, described as follows:
4 South, Range 68 West (which point is 30 fee Lakeridge as originally platted); Thence North feet; thence East at right angels 25 feet; thence Beginning, City and County of Denver, State of Colorado. Also known by street and number as: 5100 West V Assessor's schedule or parcel number: 05304-06-0	t that part described as follows: i feet East of the Southwest corner of Section 30, Township et North and 15 feet East of the Northwest corner of h parallel to the West line of said Section a distance of 25 e South 25 feet; thence West 25 feet to the Point of Vassar Avenue aka 2600 S Sheridan Blvd., Denver, CO SUP 10, 10, 10, 10, 10, 10, 10, 10, 10, 10,
privileges thereunto belonging, or in anywise and claim whatsoever of the grantor(s), either of the grantee(s) <b>their</b> heirs and assigns	there unto appertaining, and all the estate, right, title interest of the opposite of the oppo
Children's Haven Child Care Center,	
a Colorado nonprofit corporation	of Color documed correct
(Marine Dry D	Contraction of the set
By: Thomas D. Maxwell, President	By:
Sy. Inomas D. Maxwell, Treslaem	by.
Ву:	By:
-	
STATE OF COLORADO	)ss.
COUNTY OF JEFFERSON	
The foregoing instrument was acknow D. Maxwell as President for Children's Haver	vledged before me this 10th day of March 2006, by Thomas In Child Care Center, a Colorado nonprofit corporation.
	Witness my hand and official seal. My commission expires: 12/06/2007
And PUBLIC SE	Tappleer m. Couget-
The Deriver to Still Eity and".	Notary Public: Kathleen MEngstrom Person Creating Newly Created Legal Description (§ 38-35-106.5,C.R.S.)

Document certified by denver.coupty.clerk@propertyinfo.com.

Certified and Digitally Signed

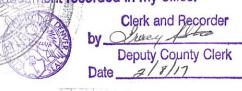


•

#### **OUIT CLAIM DEED**

CERTIFICATION Clerk and Recorder for the AND COUNTY OF DENVER State brado does hereby certify this ment to be a full, true and ct copy of the original lent recorded in my office.

THIS DEED is dated 11/19/08, and is made between Thomas D. Maxwell and Kathleen A. Maxwell (whether one, or more than one), the "Grantor," of the County of Jefferson, State of Colorado, and TKM Properties, LLC (whether one, or more than one), the "Grantee," whose legal address is 2400 So. Harlan St., Lakewood, CO 80227 of the County of Jefferson and State of Colorado.



WITNESS, that the Grantor, for and in consideration of the sum of Ten DOLLARS, (\$10.00), the receipt and sufficiency of which is hereby acknowledged, does hereby remise, release, sell and OUITCLAIM unto the Grantee, and the Grantee's heirs and assigns, forever, all the right, title, interest, claim and demand which the Grantor has in and to the real property, together with any improvements thereon, located in the County of Denver and State of Colorado, described as follows:

Resub of Lakeridge B1 L1 & 2 Exc Pt to Public Service CO

also known by street address as: 2600 So. Sheridan Blvd., Denver, CO 80227 and assessor's schedule or parcel number: 0530406018000

TO HAVE AND TO HOLD the same, together with all and singular the appurtenances and privileges thereunto belonging, or in anywise thereunto appertaining, and all the estate, right, title, interest and claim whatsoever of the Grantor, either in law or equity, to the only proper use, benefit and behoof of the Grantee, and the Grantee's heirs and assigns, forever.

IN WITNESS WHEREOF, the Grantor has executed this deed on the date set forth above.

D. MAXWELL 11/19/07 TUMAS

Kathie A. Maxwell 11-19-08

STATE OF COLORADO ) ss. County of Denvel

The foregoing instrument was acknowledged before me this 19 day of <u>November</u>, 2008, by <u>Thomas D</u> Maxwell Keithie A Maxwell

Witness my hand and official seal. My commission expires: 7/14/2010

Notary Public



My Commission Expires 7/14/2010

nty Of Denver

Document certified by denver.count

Certified and Digit

Validation may require Adobe 'Windows Integration 20161-00049

Clerk1and Retorder for the CITY AND COUNTY OF DENVER R5 State of Colorado, does hereby certify this document to be a full, true, and correct copy of the original document recorded in my office.

2008159512

Page: 1 of 1



2015142539 Page: 1 of 4 D \$0.00

ASP

WHEN RECORDED MAIL TO: Bank of the West 520 Main Ave Fargo, ND 58124

SEND TAX NOTICES TO: TKM PROPERTIES, LLC 2490 S HARLAN ST LAKEWOOD. CO 80227

FOR RECORDER'S USE ONLY

#### ASSIGNMENT OF RENTS

10/08/2015 01:34 PM

City & County of Denver

THIS ASSIGNMENT OF RENTS dated September 23, 2015, is made and executed between TKM/ PROPERTIES, LLC, a Colorado limited liability company, whose address is 2490 S HARLAN SV LAKEWOOD, CO 80227 (referred to below as "Grantor") and BANK OF THE WEST, whose address is 215 S. Wadsworth Bivd, Lakewood, CO 80226 (referred to below as "Lender").

ASSIGNMENT. For valuable consideration, Grantor hereby assigns, grants a continuing security interest in and conveys to Lender all of Grantor's right, title, and interest in and to the Rents from the following described Property located in DENVER County, State of Colorado:

LOTS 1 AND 2, BLOCK 1, RESUBDIVISION OF LAKERIDGE, ACCORDING TO THE RECORDED PLAT THEREOF, EXCEPT THAT PART DESCRIBED AS FOLLOWS:

BEGINNING AT A POINT 1959.7 FEET NORTH AND 46 FEET EAST OF THE SOUTHWEST CORNER OF SECTION 30, TOWNSHIP 4 SOUTH, RANGE 68 WEST (WHICH POINT IS 30 FEET NORTH AND 15 FEET EAST OF THE NORTHWEST CORNER OF LAKERIDGE AS ORIGINALLY PLATTED): THENCE NORTH PARALLEL TO THE WEST LINE OF SAID SECTION A DISTANCE OF 25 FEET; THENCE EAST AT RIGHT ANGLES 25 FEET; THENCE SOUTH 25 FEET; THENCE WEST 25 FEET TO THE POINT OF BEGINNING, CITY AND COUNTY OF DENVER STATE OF COLORADO

The Property or its address is commonly known as 2600 SOUTH SHERIDAN BOULEVARD, DENVER, CO 80227. The Property tax Identification number is 5304-06-018.

THIS ASSIGNMENT IS GIVEN TO SECURE (1) PAYMENT OF THE INDEBTEDNESS AND (2) PERFORMANCE OF ANY AND ALL OBLIGATIONS OF GRANTOR UNDER THE NOTE, THIS ASSIGNMENT, AND THE RELATED DOCUMENTS. THIS ASSIGNMENT IS GIVEN AND ACCEPTED ON THE FOLLOWING TERMS:

PAYMENT AND PERFORMANCE. Except as otherwise provided in this Assignment or any Related Documents, Grantor shall pay to Lender all amounts secured by this Assignment as they become due, and shall strictly perform all of Grantor's obligations under this Assignment. Unless and until Lender exercises its right to collect the Rents as provided below and so long as there is no default under this Assignment, Grantor may remain in possession and control of and operate and manage the Property and collect the Rents, provided that the granting of the right to collect the Rents shall not constitute Lender's consent to the use of cash collateral in a bankruptcy proceeding.

GRANTOR'S REPRESENTATIONS AND WARRANTIES. Grantor warrants that:

Ownership. Grantor is entitled to receive the Rents free and clear of all rights, loans, liens, encumbrances, and claims except as disclosed to and accepted by Lender in writing.

disclosed to and accepted by Lender in writing. Right to Assign. Granter has the full right, power and authority to enter into this Assignment and to assign and convertible Rents

to Lender. No Prior Assignment. Grantor has not previously assigned or conveyed the Rents to any other person by any instrument how to force.

No Further Transfer. Grantor will not sell, assign, encumber, or otherwise dispose of any of Grantor's rights in the Reals except as provided in this Assignment.

LENDER'S RIGHT TO RECEIVE AND COLLECT RENTS. Lender shall have the right at any time, and even though no default shall have occurred under this Assignment, to collect and receive the Rents. For this purpose, Lender is hereby given and granted the following rights, powers and authority:

Notice to Tenants. Lender may send notices to any and all tenants of the Property advising them of this Assignment and directing all Rents to be paid directly to Lender or Lender's agent.

Enter the Property. Lender may enter upon and take possession of the Property; demand, collect and receive from the tenants or from any other persons liable therefor, all of the Rents; institute and carry on all legal proceedings necessary for the protection of the Property, including such proceedings as may be necessary to recover possession of the Property; collect the Rents and remove any tenant or tenants or other persons from the Property.

Maintain the Property. Lender may enter upon the Property to maintain the Property and keep the same in repair, to pay the costs thereof and of all services of all employees, including their equipment, and of all continuing costs and expenses of maintaining the Property in proper repair and condition, and also to pay all taxes, assessments and water utilities, and the premiums on fire and other insurance effected by Lender on the Property.

Compliance with Laws. Lender may do any and all things to execute and comply with the laws of the State of Colorado and also all other laws, rules, orders, ordinances and requirements of all other governmental agencies affecting the Property.

Lease the Property. Lender may rent or lease the whole or any part of the Property for such term or terms and on such conditions as Lender may deem appropriate.

Employ Agents. Lender may engage such agent or agents as Lender may deem appropriate, either in Lender's name or in Grantor's name, to rent and manage the Property, including the collection and application of Rents.

Document certified by denver.county.clerk@propertyinfo.com.

Certified and Digitally Signed

The Clerk and Recorder for the CITY AND COUNTY OF DENVER, State of Colorado, does hereby certify this document to be a full, true, and correct copy of the original document recorded in my office.



Ge

0

Im

5

recorde

Icument

ö

0

Irrect

2

g

erk

0

5

Validation may require Adobe 'Windows In

February 10, 2017 Fees waived per DZC 12.3.3.4

# ASSIGNMENT OF RENTS

#### Loan No: 000000034

#### (Continued)

Page 2

Other Acts. Lender may do all such other things and acts with respect to the Property as Lender may deem appropriate and may act exclusively and solely in the place and stead of Grantor and to have all of the powers of Grantor for the purposes stated above.

No Requirement to Act. Lender shall not be required to do any of the foregoing acts or things, and the fact that Lender shall have performed one or more of the foregoing acts or things shall not require Lender to do any other specific act or thing.

APPLICATION OF RENTS. All costs and expenses incurred by Lender in connection with the Property shall be for Grantor's account and Lender may pay such costs and expenses from the Rents. Lender, in its sole discretion, shall determine the application of any and all Rents received by it; however, any such Rents received by Lender which are not applied to such costs and expenses shall be applied to the Indebtedness. All expenditures made by Lender under this Assignment and not reimbursed from the Rents shall become a part of the indebtedness secured by this Assignment, and shall be payable on demand, with interest at the Note rate from date of expenditure until paid.

FULL PERFORMANCE. If Grantor pays all of the indebtedness when due and otherwise performs all the obligations imposed upon Grantor under this Assignment, the Note, and the Related Documents, Lender shall execute and deliver to Grantor e suitable satisfaction of this Assignment and suitable statements of termination of any financing statement on file evidencing Lender's security interest in the Rents and the Property. Any termination ise required by law shall be paid by Grantor, if permitted by applicable law.

LENDER'S EXPENDITURES. If any action or proceeding is commenced that would materially affect Lender's interest in the Property or If Grantor fails to comply with any provision of this Assignment or any Related Documents, including but not limited to Grantor's failure to discharge or pay when due any amounts Grantor is required to discharge or pay under this Assignment or any Related Documents, Lender on Grantor's behalf may (but shall not be obligated to) take any action that Lender deems appropriate, including but not limited to discharging or paying all taxes, liens, security interests, encumbrances and other claims, at any time levied or placed but not limited to discharging or paying all taxes, liens, security interests, encumbrances and other claims, at any time levied or placed on the Rents or the Property and paying all caxes, liens, security interests, encumbrances and other claims, at any time levied or placed on the Rents or the Property and paying all caxes for insuring, maintaining and preserving the Property. All such expenditures incurred or paid by Lender for such purposes will then bear interest at the rate charged under the Note from the date incurred or paid by Lender to the date of repayment by Grantor. All such expenses will become a part of the Indebtadness and, at Lender's option, will (A) be payable on demand; (B) be added to the batance of the Note and be apportioned among and be payable with any installment payments to become due during either (1) the term of any applicable insurance policy; or (2) the remaining term of the Note; or (C) be treated as a balloon payment which will be due and payable at the Note's maturity. The Assignment also will secure payment of these amounts. Such right shall be in addition to all other rights and remedies to which Lender may be entitled upon Default.

DEFAULT. Each of the following, at Lender's option, shall constitute an Event of Default under this Assignment:

Payment Default. Grantor fails to make any payment when due under the Indebtedness

Other Defaults. Grantor fails to comply with or to perform any other term, obligation, covenant or condition contained in this Assignment or in any of the Related Documents or to comply with or to perform any term, obligation, covenant or condition contained in any other agreement between Lender and Grantor.

Default on Other Payments. Failure of Grantor within the time required by this Assignment to make any payment for taxes or insurance, or any other payment necessary to prevent filling of or to effect discharge of any tien.

Default in Faver of Third Parties. Any guaranter or Granter defaults under any loan, extension of credit, security agreement, purchase or sales agreement, or any other agreement, in favor of any other creditor or person that may materially affect any of any guarantor's or Grantor's property or ability to perform their respective obligations under this Assignment or any of the **Related Documents** 

Environmental Default. Failure of any party to comply with or perform when due any lerm, obligation, covenant or condition contained in any environmental agreement executed in connection with the Property.

False Statements. Any warranty, representation or statement made or furnished to Lender by Grantor or on Grantor's behalf under this Assignment or the Related Documents is false or misleading in any material respect, either now or at the time made or furnished or becomes false or misleading at any time thereafter.

Defective Collateralization. This Assignment or any of the Related Documents ceases to be in full force and effect finduding failure of any collateral document to create a valid and perfected security interest or lien) at any time and for any rea

Desth or insolvency. The dissolution of Grantor's (regardless of whether election to continue is made), any member withdraws from the limited liability company, or any other termination of Grantor's existence as a going business or the death of any member, the insolvency of Grantor, the appointment of a receiver for any part of Grantor's property, any assignment for the benefit of creditors, any type of creditor workout, or the commencement of any proceeding under any bankrupicy or insolvency. laws by or against Granto

Creditor or Forfetture Proceedings. Commencement of foreclosure or forfetture proceedings, whether by judicial proceeding, self-help, repossession or any other method, by any creditor of Grantor or by any governmental agency against the Rents or any property securing the Indebtedness. This includes a gamishment of any of Grantor's accounts, including deposit accounts, with Lender. However, this Event of Default shall not apply if there is a good faith dispute by Grantor as to the velidity or reasonableness of the claim which is the basis of the creditor or forfeiture proceeding and if Grantor gives Lender written notice of the creditor or fortellure proceeding and deposits with Lender monies or a survey bond for the creditor in an amount determined by Lender, in its sole discretion, as being an adequate reserve or bond for the or or forfeiture proceeding. ve or bond for the dispute

Property Damage or Loss. The Property is lost, stolen, substantially damaged, sold, or borrowed against

Events Affecting Guarantor. Any of the preceding events occurs with respect to any Guarantor of any of the indebtedness or any Guarantor dies or becomes incompetent, or revokes or disputes the validity of, or liability under, any Guaranty of the Indebtedness.

Adverse Change. A material adverse change occurs in Grantor's financial condition, or Lender believes the prospect of payment or performance of the Indebtedness is impaired.

zurity. Lender in good faith believes itself insecure

RIGHTS AND REMEDIES ON DEFAULT. Upon the occurrence of any Event of Default and at any time thereafter, Lender may exercise any one or more of the following rights and remedies, in addition to any other rights or remedies provided by law:

Accelerate indebtedness. Lender shall have the right at its option without notice to Grantor to declare the entire indebtedness immediately due and payable, including any prepayment penalty that Grantor would be required to pay.

Collect Rents. Lender shall have the right, without notice to Grantor, to take possession of the Property and collect the Rents, including amounts past due and unpaid, and apply the net proceeds, over and above Lender's costs, against the indebtedness. In furtherance of this right, Lender shall have all the rights provided for in the Lender's Right to Receive and Collect Rents Section, above. If the Rents are collected by Lender, than Grantor irrevocably designates Lender a Grantor's attorney-in-fact to endorse instruments received in payment thereof in the name of Grantor and to negotiate the same and collect the proceeds. Payments by tenants or other users to Lender in response to Lender's demand shall satisfy the obligations for which the payments are made, whether or not any proper grounds for the demand existed. Lender may exercise its rights under this subparagraph either in a payment by agent or thorough a tractiver. in person, by agent, or through a receiver

Appoint Receiver. Lender shall have the right to have a receiver appointed to take possession of all or any part of the Property, with the power to protect and preserve the Property, to operate the Property preceding foreclosure or sale, and to collect the



#### ASSIGNMENT OF RENTS (Continued)

#### Loan No: 000000034

Page 3

2

.

Rents from the Property and apply the proceeds, over and above the cost of the receivership, against the Indebtedness. The receiver may serve without bond if permitted by law. Lender's right to the appointment of a receiver shall exist whether or not the apparent value of the Property exceeds the Indebtedness by a substantial amount. Employment by Lender shall not disquality a person from serving as a receiver. Receiver may be appointed by a court of competent jurisdiction upon ex parte application and without notice, notice being expressly weived.

Other Remedies. Lender shall have all other rights and remedies provided in this Assignment or the Note or by law.

Election of Remedies. Election by Lender to pursue any remedy shall not exclude pursuit of any other remedy, and an election to make expenditures or to take action to perform an obligation of Granter under this Assignment, after Grantor's failure to perform, shall not affect Lender's right to declare a default and exercise its remedies.

Attomeys' Fees; Expenses. If Lender forecloses or institutes any suit or action to enforce any of the terms of this Assignment, Lender shall be entitled to recover such sum as the court may adjudge reasonable as attorneys' fees at trial and upon any appeal. Whether or not any court action is involved, and to the extent not prohibide by law, all reasonable expenses Lender incurs that in Lender's opinion are necessary at any time for the protection of its interest or the enforcement of its rights shall become a part of the indebtedness payable on demand and shall beer interest at the Nole rate from tha date of the expenditure until repaid. Expenses covered by this paragraph include, without limitation, however subject to any limits under applicable law, Lender's attorneys' fees whether or not there is a lawauli, including attorneys' fees and expenses for bankruptcy proceedings (including offorts to reacte any automatic stay or injunction), appeals, and any anticipated post-judgment collection services, the cost of searching records, obtaining tille reports (including foreclosure reports), aurveyors' reports, and appraisal fees, title insurance, and fees for the Trustee, to the extent permitted by applicable law. Grantor also will pay any court costs, in addition to all other sums provided by law.

#### MISCELLANEOUS PROVISIONS. The following miscellaneous provisions are a part of this Assignment:

Amendments. This Assignment, together with any Related Documents, constitutes the entire understanding and agreement of the parties as to the matters set forth in this Assignment. No alteration of or amendment to this Assignment shall be effective unless given in writing and signed by the party or parties sought to be charged or bound by the alteration or amendment.

Caption Headings. Caption headings in this Assignment are for convenience purposes only and are not to be used to Interpret or define the provisions of this Assignment.

Governing Law. This Assignment will be governed by federal law applicable to Lender and, to the extent not preempted by federal law, the laws of the State of Colorado without regard to its conflicts of law provisions. This Assignment has been accepted by Lender in the State of Colorado.

Choice of Venue. If there is a lawsuit, Grantor agrees upon Lender's request to submit to the jurisdiction of the courts of Jefferson County, State of Colorado.

Merger. There shall be no merger of the interest or estate created by this assignment with any other interest or estate in the Property at any time held by or for the benefit of Lender In any capacity, without the written consent of Lender.

Interpretation. (1) In all cases where there is more than one Borrower or Grantor, then all words used in this Assignment in the singular shall be deemed to have been used in the plural where the context and construction so require. (2) If more than one person signs this Assignment as "Grantor," the obligations of each Grantor are joint and several. This means that if Lender brings a lawsuit, Lender may sue any one or more of the Grantors. If Borrower and Grantor are not the same person, Lender need not sue Borrower first, and that Borrower need not be joined in any lawsuit. (3) The names given to paragraphs or sections in this Assignment are for convenience purposes only. They are not to be used to interpret or define the provisions of this Assignment.

No Waiver by Lander. Lender shall not be deemed to have waived any rights under this Assignment unless such waiver is given in writing and signed by Lender. No delay or omission on the part of Lender in exercising any right shall operate as a waiver of such right or any other right. A waiver by Lender of a provision of this Assignment shall not prejudice or constitute a waiver of Lender's right otherwise to demand strict compliance with that provision or any other provision of this Assignment. No prior waiver by Lender, nor any course of dealing between Lender and Grantor, shall constitute a waiver of any of Lender's rights or of any of Grantor's obligations as to any future transactions. Whenever the consent of Lender is required under this Assignment, the granting of such consent by Lender in any instance shall not constitute continuing consent to subsequent lastances where such consent is required and in all cases such consent may be granted or withheld in the sole discretion of Lender.

Notices. Any notice required to be given under this Assignment shall be given in writing, and shall be effective when actually delivered, when actually received by telefacsimile (unless otherwise required by law), when deposited with a nationally recognized overnight courier, or, if mailed, when deposited in the United States mail, as first class, certified or registered mail postage prepaid, directed to the addresses shown near the beginning of this Assignment. Any party may change its address for notices under this Assignment by giving formal written notice to the other parties, specifying that the purpose of the notice is to change the party's address. For notice purposes, Grantor agrees to keep Lender informed at all times of Grantor's current address. Unless otherwise provided or required by law, if there is more than one Grantor, any notice given by Lender to any Grantor is deemed to be notice given to all Grantors.

Powers of Attorney. The various agencies and powers of attorney conveyed on Lender under this Assignment are granted for purposes of security and may not be revoked by Grantor until such time as the same are renounced by Lender.

Severability. If a court of competent jurisdiction finds any provision of this Assignment to be illegal, invalid, or unenforceable as to any circumstance, that finding shall not make the offending provision illegal, invalid, or unenforceable as to any other circumstance. If feasible, the offending provision shall be considered modified so that it becomes legal, valid and enforceable. If the offending provision cannot be so modified, it shall be considered deleted from this Assignment. Unless otherwise required by law, the lifegality, invalidity, or unenforceability of any provision of this Assignment shall not affect the legality, validity or enforceability of any other provision of this Assignment.

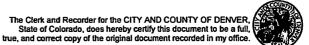
Successors and Assigns. Subject to any limitations stated in this Assignment on transfer of Grantor's interest, this Assignment shall be binding upon and inure to the benefit of the parties, their successors and assigns. If ownership of the Property becomes vested in a person other than Grantor, Lender, without notice to Grantor, may deal with Grantor's successors with reference to this Assignment and the Indebtedness by way of forbearance or extension without releasing Grantor from the obligations of this Assignment or liability under the Indebtedness.

Time is of the Essence. Time is of the essence in the performance of this Assignment.

Waive Jury. All parties to this Assignment hereby waive the right to any jury trial in any action, proceeding, or counterclaim brought by any party against any other party.

Waiver of Homestead Exemption. Grantor hereby releases and waives all rights and benefits of the homestead exemption laws of the State of Colorado as to all indebtedness secured by this Assignment.

Waiver of Right of Redemption. NOTWITHSTANDING ANY OF THE PROVISIONS TO THE CONTRARY CONTAINED IN THIS ASSIGNMENT, GRANTOR HEREBY WAIVES ANY AND ALL RIGHTS OF REDEMPTION FROM SALE UNDER ANY ORDER OR JUDGMENT OF FORECLOSURE ON GRANTOR'S BEHALF AND ON BEHALF OF EACH AND EVERY PERSON, EXCEPT JUDGMENT CREDITORS OF GRANTOR, ACQUIRING ANY INTEREST IN OR TITLE TO THE PROPERTY SUBSEQUENT TO THE DATE OF THIS ASSIGNMENT.



# **ASSIGNMENT OF RENTS**

#### Loan No: 000000034

### (Continued)

Page 4

DEFINITIONS. The following capitalized words and terms shall have the following meanings when used in this Assignment. Unless specifically stated to the contrary, all references to dollar amounts shall mean amounts in lawful money of the United States of America. Words and terms used in the singular shall include the plural, and the plural shall include the singular, as the context may require. Words and terms not otherwise defined in this Assignment shall have the meanings attributed to such terms in the Uniform Commercial Code:

Assignment. The word "Assignment" means this ASSIGNMENT OF RENTS, as this ASSIGNMENT OF RENTS may be amended or modified from time to time, together with all exhibits and schedules attached to this ASSIGNMENT OF RENTS from time to time.

Borrower. The word "Borrower" means TKM PROPERTIES. LLC.

Default. The word "Default" means the Default set forth in this Assignment in the section titled "Default".

Event of Default. The words "Event of Default" mean any of the events of default set forth in this Assignment in the default section of this Assignment.

Grantor. The word "Grantor" means TKM PROPERTIES, LLC.

Guarantor. The word "Guarantor" means any guarantor, surely, or accommodation party of any or all of the indebtedness

Guaranty. The word "Guaranty" means the guaranty from Guarantor to Lender, Including without limitation a guaranty of all or part of the Note.

Indebtedness. The word "Indebtedness" means all principal, interest, and other amounts, costs and expenses payable under the Note or Related Documents, together with all renewals of, extensions of, modifications of, consolidations of and substitutions for The Note or Related Documents engender with a retrores or, organized by Lender to discharge Grantor's obligations or expenses incurred by Lender to enforce Grantor's obligations under this Assignment, together with interest on such amounts as provided in this Assignment.

Lender. The word "Lender" means BANK OF THE WEST, its successors and assigns.

Note. The word "Note" means the promissory note dated September 23, 2015, in the original principal amount of \$300,000.00 from Grantor to Lender, together with all renewals of, extensions of, modifications of, refinancings of, consolidations of, and substitutions for the promissory note or agreement.

Property. The word "Property" means all of Grantor's right, title and interest in and to all the Property as described in the "Assignment" section of this Assignment.

Related Documents. The words "Related Documents" mean all promissory notes, credit agreements, loan agreements, environmental agreements, guaranties, security agreements, montgages, deeds of trust, security deeds, collateral montgages, and all other instruments, agreements and documents, whether now or hereafter existing, executed in connection with the Indebtedness.

Rents. The word "Rents" means all of Grantor's present and future rights, title and interest in, to and under any and all present and future leases, including, without limitation, all rents, revenue, income, issues, royalties, bonuses, accounts receivable, cash and that's leases, including, which inducts, and incluse, incluse, incluse, incluses, formate, concerning, become and incluse of security deposits, advance rentals, profiles and proceeds from the Property, and other payments and benefits derived or to be derived from such leases of every kind and nature, whether due now or later, including without limitation Grantor's right to enforce such leases and to receive and collect payment and proceeds thereunder.

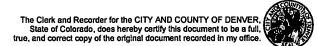
THE LINDERSIGNED ACKNOWLEDGES HAVING READ ALL THE PROVISIONS OF THIS ASSIGNMENT, AND NOT PERSONALLY BUT AS AN AUTHORIZED SIGNER, HAS CAUSED THIS ASSIGNMENT TO BE SIGNED AND EXECUTED ON BEHALF OF GRANTOR ON SEPTEMBER 23, 2015.

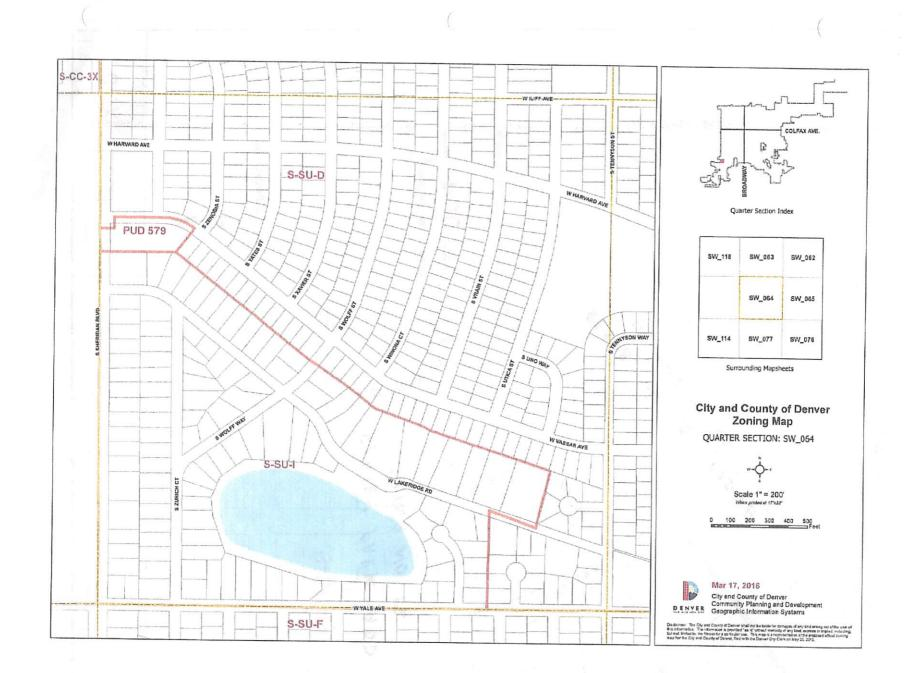
GRANTOR:

IXM PROPERTIES. LLC Ula OMAS D MAXWELL OPERTIES. LLC MAXWELL. M PROPERTIES, LLC

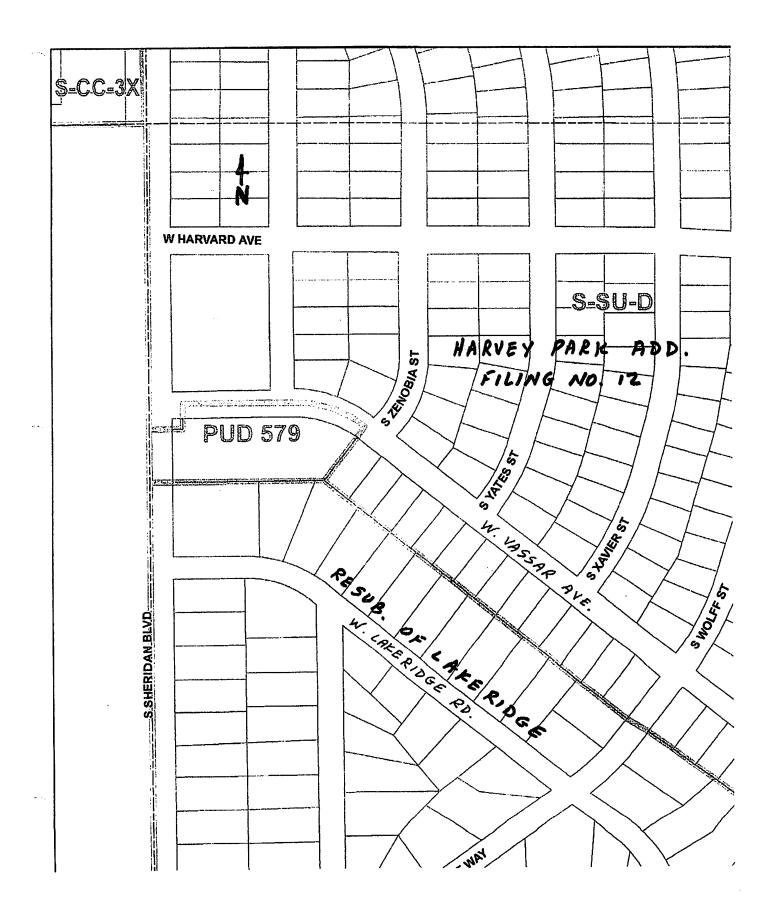
	ANY ACKN	IOWLEDGMENT
STATE OF <u>Glorculs</u> COUNTY OF <u>Jefferson</u> On this <u>25<sup>th</sup></u> day of <u>Sonfernises</u> personally appeared THOMAS D MAXWELL, Member of TKM PRI	) ) 88 )	BLAKE ALLEN BROWN Notary Public State of Colorado Notary ID 20134074522 My Commission Expires Nov 27, 2017
personally appeared THOMAS D MAXWELL, Rember of TKM PR PROPERTIES, LLC, and known to me to be members or design ASSIGNMENT OF RENTS and acknowledged the Assignment to company, by authority of statute, its articles of organization or its o and on oath stated that they are authorized to execute this Assignment liability company. By	tated agents of be the free at perating agreer nent and in fac Residing	of the limited liability company that executed the nd voluntary act and deed of the limited liability ment, for the uses and purposes therein mentioned.

LaserPro, Ver. 15.3.0.044 Copr. D+H USA Corporation 1997, 2015. All Rights Reserved. - CO PICFILPLIG14.FC TR-153905 PR-132





February 10, 2017 Fees waived per DZC 12.3.3.4



# ATTACHMENT ZONE MAP AMENDMENT NARRATIVE 2600 SOUTH SHERIDAN BOULEVARD May 1, 2017 (revised)

# 1. OVERVIEW (Revised)

This request is to rezone the property located at 2600 S. Sheridan Boulevard from Planned Unit Development (PUD) 579 to S-SU-D. PUD 579 was adopted under the Former Denver Zoning Code because the existing (and current) use, Children's Haven Day Care facility, was not allowed in the then-existing former R-1 zone district.

While the PUD could remain in place with the existing use, the eastern 22 feet of the lot has long been used as access for the adjacent residential property at 5080 W. Vassar Avenue, per friendly agreement between the two property owners. However, this arrangement is not allowed by the City and needs to be rectified. The property owners are discussing transfer of this strip to the owners of 5080 W. Vassar and execution of a Zone Lot Amendment. The property used for access cannot be transferred to the adjacent property owner while it is zoned PUD 579. It must be rezoned to S-SU-D to match the existing zoning of 5080 W. Vassar. This application is to rezone the entire Sheridan Blvd. property from PUD 579 to S-SU-D in order to resolve this issue.

The requested S-SU-D zoning for 2600 S. Sheridan allows the existing day care facility and also ensures that any redevelopment would have to be allowed under S-SU-D, in keeping with the larger neighborhood. Any proposed use not allowed under S-SU-D would require a full rezoning application and public review process.

This request is a straight-forward request made in order to resolve an issue, will not change any current uses, and will not have any negative impact on the neighborhood. This change will enhance the neighborhood by bringing properties into compliance with City policies. It also furthers the City's goal of adopting zoning classifications created in its new zoning code to replace current Planned Unit Developments.

# 2. MINIMUM AREA REQUIREMENTS

The subject property contains 55,200 square feet. However, since the subject property is proposed to be zoned S-SU-D, the same classification as the adjacent property, the minimum area requirement does not apply in this case, under the allowed exemption under Denver Zoning Code section 12.4.10.3.B.2, which states:

The subject property is adjacent to the same zone district designation sought for the subject property (for example, the subject property seeks a rezoning to G-MU-5 and is adjacent to property already zoned G-MU-5). For the purpose of this provision,

adjacency shall not be destroyed by the existence of a dedicated public right-of-way.

# 3. CONSISTENCY WITH ADOPTED PLANS

The City has not adopted a neighborhood plan for this area. However, the proposed rezoning is consistent with adopted plans covering this area: *Comprehensive Plan 2000* and *Blueprint Denver*, the City's Land Use and Transportation Plan. These plans recognize the Harvey Park neighborhood as an Area of Stability with the predominant use of single-family residential. The requested rezoning is consistent with these plans.

# Blueprint Denver, Chapter 1, Introduction, Page 5

Blueprint Denver will outline the specific steps that must be taken to achieve the Plan 2000 vision. There are several key concepts that are central to Blueprint Denver's successful implementation. The plan will direct growth to Areas of Change and manage and limit change in Areas of Stability. **Areas of Stability** include the vast

majority of Denver and are primarily the fairly stable residential neighborhoods where minimal change is expected during the next 20 years. The goal is to

maintain the character of these areas yet accommodate some new development and redevelopment to prevent stagnation. Meanwhile, the vast majority of new development

will be funneled to areas that will benefit from and thrive on an infusion of population, economic activity and investment. These are Areas of Change.

The subject property is within an Area of Stability. The requested rezoning is consistent with the adopted plans in that the requested S-SU-D zoning is the same zoning classification as that of the larger Harvey Park residential neighborhood. This rezoning will in no way change the residential nature of the neighborhood.

In fact, the proposed rezoning will facilitate sale of the land used for access for the adjacent residential property which will enhance the character of the neighborhood by creating legal access to a residential property and ensuring that any redevelopment of the land currently zoned PUD 579 and being rezoned to S-SU-D will be appropriate to the neighborhood.

# 4. UNIFORMITY OF DISTRICT REGULATIONS AND RESTRICTIONS

The proposed zoning will create consistency of regulations by conforming the zoning of the subject property with the S-SU-D zoning of the rest of the Harvey Park neighborhood. It will provide the proper zoning of the land used for access to the adjacent residential parcel, which is currently zoned S-SU-D. It will also facilitate the potential sale of that access strip to the adjacent owners who have been using it as residential access by mutual agreement with the owners of the subject property.

# 5. PUBLIC HEALTH, SAFETY AND GENERAL WELFARE (Revised)

The proposed rezoning furthers the general health, safety and welfare of the neighborhood. The rezoning will conform the zoning classification of the residential property at 5080 W. Vassar Ave. and the land used for its access, both of which will be zoned S-SU-D after the proposed rezoning is approved. Then transfer of the land to the owners of the adjacent residential property and the necessary Zone Lot Amendment will resolve a longstanding situation that should be rectified.

The requested rezoning will replace the existing PUD and bring the subject property into conformance with the broader Harvey Park Neighborhood, most of which is zoned S-SU-D. Since there are no planned modifications to any of the existing structures, the rezoning poses no health, safety, crime or environmental hazards.

# 6. JUSTIFYING CIRCUMSTANCES (Revised)

The proposed rezoning is the result of <u>changed and changing circumstances</u>. The adoption of the new Denver Zoning Code offers newly created zone districts that recognize changing needs and expectations. The S-SU (Suburban-Single Unit) district, while still predominately residential, offers a slightly broader array of uses in recognition of the need for these types of services in proximity to residential uses. One of the non-residential uses considered supportive of and compatible with neighborhoods is child care facilities.

Much of the Harvey Park Neighborhood was rezoned S-SU in the Citywide rezoning after adoption of the new code. However, the subject property, being zoned PUD, was not included in that broad rezoning. The plan was to handle rezoning of PUD-zoned properties individually over time due to complexities involved in many PUD districts. The subject PUD at 2600 S. Sheridan is not complex, and now it should be rezoned to the S-SU-D to conform to the broader Harvey Park Neighborhood. The rezoning is also necessary to accommodate the required Zone Lot Amendment between the subject property and its adjacent S-SU-D zoned neighboring lot.

While compatible with and supportive of the neighborhood, the existing day care facility also provides a buffer between the single-family residential area and the increasing traffic along S. Sheridan, another changing condition consequent of the changing (i.e. growing) population in Denver and Jefferson County. And this population growth is another changing condition supporting the need for the child care Children's Haven provides.

# 7. CONSISTENCY WITH NEIGHBORHOOD CONTEXT (Rrevised)

The Denver Zoning Code is organized by Neighborhood Context, each of which establishes standards for compatible development. Neighborhood contexts are distiguished from one another by their physical and functional characteristics, including such items as street and alley and block patterns; building placement and height; diversity, distribution and intensity of land uses; and diversity of mobility options.

The Suburban Context is generally characterized by curving streets, predominately single family residential, and small shopping centers and other non-residential uses along the busier streets. This description depicts the Harvey Park Neighborhood and the subject parcel excellently. And the proposed rezoning will change nothing contextual in the neighborhood. No physical changes will occur as a result of the proposed zoning classification change. The 22-foot-wide access for 5080 W. Vassar is even already outside of the fence encompassing much of the subject property at 2600 S. Sheridan.

The existing child care facility will remain as it has been for years as part of the neighborhood context. The property will continue to act as a buffer for the residential neighborhood from the busy Sheridan Blvd. corridor. With the proposed S-SU-D zoning in place, any future changes on the property must be consistent with the neighborhood context.

# 8. SUMMARY (Revised)

This application seeks to rezone PUD 579, which was adopted to facilitate the existing child care facility not allowed in the then-existing former R-1 zoning classification. The proposed S-SU-D zoning will conform the zoning of this property to that of most of the neighborhood. The change to S-SU-D will also allow for the necessary Zone Lot Amendment between this property and 5080 W. Vassar due to an existing access issue.

The requested S-SU-D zoning is consistent with adopted plans. It is also consistent with the broader Harvey Park Neighborhood, which is largely zoned S-SU-D. The proposed rezoning will not result in any physical changes, and it will remedy the outstanding issue of access to the residential property on Vassar Ave. It also furthers the City's goal of adopting new zoning classifications to replace the older PUD zoning.

The applicant respectfully requests that the Denver Department of Community Planning & Development recommend approval of the proposed rezoning to the City Council.

The applicant further respectfully requests that City Council approve the rezoning request based on the necessity of conforming the zoning classification with the larger Harvey Park residential neighborhood, which is zoned S-SU-D.

∲ 1 -					
Application For Zone Map Amendment City and County of Denver Zoning Administration			<ol> <li>Application Number</li> <li>4775</li> </ol>		
	x Avenue, Dept. 205 3000 Fax: 720-865-		2. Date Submitted 3. Fee 7/27/05 \$1500.00		3. Fee \$1500.00
4. Applicant (attach completed ownership information sheet) Children's Haven Child Care Center, c/o Kathie A. Maxwell, Thomas D. Maxwell	5. Address 2600 S. Sheridan Blvd. Denver, CO 80219			Number -2274	7. Interest Owners
8. Contact Person Kathie A. Maxwell	9. Contact Person's Address 2490 S. Harlan St. Lakewood, CO 80227		10. Contact's Phone Number 303-985-2274		
<ol> <li>Location of proposed change 2600 S. Sheridan Blvd., Denve</li> </ol>	er, CO 80219				
<ul> <li>12. Legal Description of property: (If Legal Description is lengthy, Please attach additional Sheet. If your text does not fit in the lot, block and addition form fields use the form field under the asterisk)         Lots: Block: Addition:</li> <li>* (see attached exhibit)</li> </ul>					
13. Area of subject property.14. Present Zone. R-115. Proposed Zone PUD					
55.400       sq. ft.       1.272       acres         16. Describe the nature and effect of the proposed amendment.         To operate a non-profit child care center that will serve the lower income families, teen parents as well as the surrounding community. Children's Haven Child Care Center will accept CCCAP enrollment. (anticipated enrollment between 60%-70% of total enrollment.) Current zoning requires a church presence. It is the desire of Children's Haven to provide such services without the requirement of a church presence.					
<ul> <li>17. Explain in detail the legal basis for the proposal: either (a) the error in the map as approved by City Council, or (b) the changed or changing conditions that make the map amendment necessary.</li> <li>Changing Conditions:</li> <li>There is a trend for churches to also serve as child care centers to provide a needed service to the community.</li> <li>Certain child care centers find it to be a hardship to face closure if the child care center is not operated as an accessory use to a church.</li> </ul>					
<ol> <li>State the land use and development proposed for the property to be rezoned. Include the time schedule (if any) for development.</li> </ol>					
As of this date, R1 permits daycare operating within a church and even though it will be operating within a church, families need assurances that their service will be available regardless of church existence. The land and building use is already developed as a church/child care center. Children's Haven Child Care Center wants to be able to operate					
without a church presence. It is the applicant's intention to have the building continuously function as a church.         19. List all the attached exhibits         Site Survey (Exhibit A)         Existing Conditions Map (Exhibit B)         District Plan Map (Exhibit C)					

ţ

`

P.U.D at 2600 S. Sheridan Blvd. Denver, CO 80219

# 1. SCHEDULE

a.	Date of pre-application conference City representative(s) present	<u>9/23/04.</u> Doug Hendrixson & Doug Jones.
b.	Submittal date of preliminary application	1/20/05.
c.	Submittal date of completed application	(see attached).
d.	Application is scheduled for a: Planning Board Hearing on Planning Office Hearing on Planning Staff Review.	(see attached). (see attached).

# 2. DESCRIPTION OF PLANNED UNIT DEVELOPMENT (PUD)

The use of terms "Article" or "Section" refer to portions of the Revised Municipal Code of the City and County of Denver. It is required that the current terms and uses already defined in Section 59-2 of the Zoning Ordinance be used in describing this proposal. Terms like "retail" or "light industrial" require further definition. Gross floor area shall include interior balconies and mezzanines, but shall not include parking garages, any story of a building where at least seventy-five percent (75%) of that floor is occupied by mechanical equipment or any story where the ceiling is less than four (4) feet above grade. Attach additional sheets if necessary.

# a. MAXIMUM GROSS FLOOR AREA FOR EACH PROPOSED USE

	Use	Maximum Square Feet
A.	Church and/or Child Care Center	14,526
B.	Permitted uses in accordance with Sec. 59-117-119 pertaining to the R-1 Zone District. Permitted development in accordance with Sec. 59-120-126 pertaining to the R-1 Zone District	
	Total Square Feet	14,526

# MAXIMUM FLOOR AREA RATIO (F.A.R) 26:1.

The floor area ratio is the ratio between the gross floor area of a building to the area of the zone lot on which the building is constructed. <u>NOTE</u>: Land area dedicated for public streets is not included in the area of the zone lot.

# MAXIMUM NUMBER OF DWELLING UNITS: 0.

# MAXIMUM NUMBER OF DWELLING UNITS PER ACRE 0.00 D.U./AC.

# b. LAND COVERAGE BY BUILDINGS AND IMPERVIOUS SURFACES

	SQUARE FT	% OF SITE AREA
Maximum area of building coverage (including garage(s) and all other accessory structures):	14,526	26.2
Maximum area of drives and parking:	23,457	42.3
Maximum area of other impervious surfaces:	8,642	15.6
MAXIMUM TOTAL OF BUILDING AND IMPERVIOUS SURFACES	46,625	84.2

# c. LANDSCAPED AND/OR PERMEABLE AREAS

	SQUARE FEET	% OF SITE AREA.
Minimum area of live or organic landscaped lot coverage:	5,892	10.6
Approximate area of non-live material coverage (graveled or other areas with permeable surfaces):	2,573	, 4.7
MINIMUM TOTAL OF LANDSCAPED AND/OR PERMEABLE AREAS:	8,765	, 15:8

# d. PROJECT AREA TOTALS (totals of "b" and "c" above)

	SQUARE FEET
Building and impervious surfaces:	46,625
Landscaped and/or permeable areas:	8,765
TOTAL SITE AREA: (This area must equal the site area listed on page 1)	55,400

### e. SETBACKS

The minimum setbacks for buildings are shown on the District Plan. A building envelope may be used to graphically depict the minimum setbacks required.

North:	<u>20'-0''</u>		Front:	feet
South:	<u>8'-4''</u>	OR	Rear:	feet
East:	<u>166'-4"</u>		Side:	feet
West:	<u>67'-0"</u>			

The minimum spacing between buildings shall be 50 feet

Permitted encroachments into the minimum setbacks for buildings shall conform to Section  $59 - \underline{119}(2)$  (d) of the R1 zone district.

Official Parkway Setback requirements for this P.U.D. are: <u>N/A</u> feet for buildings and <u>N/A</u> feet for signs.

# f. MAXIMUM HEIGHTS OF STRUCTURES

The maximum height of structures shall be  $\underline{2}$  stories which shall not exceed a total of  $\underline{40}$  feet <u>NOTE</u>: The height of a building shall be determined by the vertical distance from the highest point of a pitched roof or the top of parapet around a flat roof to the average elevation of the corners of the proposed building at the finished grade.

Rooftop features (such as solar collectors, antennas, chimneys, flues, vents and air conditioning equipment) may exceed the maximum height of structures by 5 feet.

Bulk plane restrictions shall not be required. If required, bulk plane restrictions shall conform to Section 59 - N/A of the N/A zone district. NOTE: Solar collectors and mechanical equipment are not exempted from bulk plane regulations!!

# g. OFF-STREET PARKING

This project shall contain off-street parking spaces at the ratios shown in the following chart. If completed to the maximum floor area, the project shall contain a minimum of  $\underline{65}$  off-street parking spaces. Parking for residential uses should be expressed in number of spaces per dwelling unit. <u>NOTE</u>: Any floor area utilized by a permitted use listed under 2.a. in a story where the ceiling is less than four (4) feet above grade shall be calculated into the off-street parking requirement.

Church and/or Child Care Center Use A	<u>14,526</u> square feet Parking Ratio 1:223.5 (see exhibit (A)
<u>Uses in accordance with Sec. 59-117-119</u> Pertaining to the R-1 Zone District Use B	As per provisions of Article VI (off-street parking requirements)
Use C	square feet Parking Ratio
Use D	square feet Parking Ratio
NUMBER OF OFF-STREET PARKING SPAC DWELLING UNIT:	ES PER <u>N/A</u>

MINIMUM NUMBER OF OFF-STREET PARKING SPACES FOR PERSONS WITH DISABILITIES: <u>4</u>.

Does this P.U.D. comply with the use and maintenance requirements of Section 59-585(2)-(9)? Yes X No

Do the parking spaces and/or aisles in this P.U.D. comply with the requirements of Section 59-586, Chart No. 1?  $\Box$  Yes  $\Box$  No. If <u>no</u> complete the following section:

PARKING SPACE

Universal space dimensions	<u>8'-6" X 17'-6"</u>
Compact space dimensions	<u>N/A</u>
Large space dimensions	<u>N/A</u>
Ratio of compact spaces to large spaces	<u>N/A</u>

# DRIVING AISLES

Aisle widths	24' Entry widths, 23' Drive isle widths
Angle of stalls	<u>90 degrées</u>

Will this project contain parking for bicycles? No  $\underline{X}$  If yes, bicycle parking requirements shall be N/A. Will this (these) bicycle parking area(s) comply with the rules and regulations for dimensional and equipment standards of Section 59-582(e)? No  $\underline{X}$ . If not, bicycle parking fixtures and locations shall be approved by the City Bicycle Planner (720-865-2453).

#### h. OFF-STREET LOADING

This project contains <u>0</u> off-street loading space(s). Will this (these) space(s) conform with dimensions required in Section 59-599? <u>N/A</u>. If not, off-street loading space dimension requirements shall be: <u>N/A</u>.

#### i. SURFACE DRAINAGE

The rules and regulations of the Wastewater Management Division will require certain design and construction considerations to control surface water runoff. Does the site contain a flood hazard area as identified by the Federal Emergency Management Agency? No  $\underline{X}$  Does the site contain wetland areas? No  $\underline{X}$ . For assistance in answering these questions, contact the Wastewater Management Division at 303-446-3400.

# j. INTERIOR STREETS, DRIVES, PARKING AREAS AND PEDESTRIAN WALKWAYS

Interior streets, drives, parking areas and pedestrian walkways within the P.U.D. district, if any, are shown on the District Plan.

#### k. EASEMENTS

Existing and/or proposed utility and/or access easements are shown on the District Plan or are located as follows: (See District Plan).

## I. LANDSCAPING AND BUFFERING

Areas to be landscaped must be shown on the District Plan. However, a more detailed landscaping plan may be required by the Planning Office as a part of this application. All foliage shall be maintained in a healthy, growing and safe condition. <u>NOTE</u>: A detailed landscaped plan is required as a part of the site plan review phase after the rezoning is approved.

NUMBER OF EXISTING TREES:	<u>5</u>
MINIMUM NUMBER OF TREES TO BE PLANTED:	<u>5</u>
On private property:	<u>3</u>
On public right of way or in tree lawns:	<u>2</u>

If street trees are proposed or required in the public right-of-way, such trees shall be installed in accordance with the requirements of the City Forester (303-964-2480). If street tree plantings are required within the right-of-way of a state highway, contact the Colorado Department of Transportation for approval (303-757-9930).

## MINIMUM SIZE OF TREES AT TIME OF PLANTING:

Evergreens/Coniferous (height):.	<u>N/A</u>
Deciduous (caliper):	<u>2-1/2"</u>
Ornamental (caliper):	<u>N/A</u>
MINIMUM % OF EVERGREEN OR CONIFEROUS TREES:	<u>0%</u>
MINIMUM NUMBER OF SHRUBS TO BE PLANTED ON PRIVATE PROPERTY:	<u>30</u>
MINIMUM SIZE OF CONTAINER AND HEIGHT AND/OR	CONT

SPREAD REQUIREMENTS FOR PLANTED SHRUBS: 5 GALLON CONT.

Does the proposed P.U.D. comply with parking lot parking lot landscaping requirements of Section 59-585(11) NO- SEE WRITTEN STATEMENT.

All foliage shall be maintained in a healthy, growing and safe condition.

#### FENCES AND/OR WALLS\*

The height of fences and/or walls which may be built in the P.U.D. district, except for the front setback space, shall be a minimum of  $\underline{6}$  feet and a maximum of  $\underline{6}$  feet

The height of fences and/or walls which may be built within the P.U.D. district front setback space shall be a minimum of 2 feet and a maximum of 4 feet

Size and types of materials permitted for such fences and/or walls are shown on the District Plan. Fences and/or walls shall be either solid and view obscuring or open and view permitting as required by the District Plan. <u>NOTE</u>: Any fence heights exceeding the preceding requirements shall be subject to Section 59-38(11), Overheight Fences and Walls.

Will earthen berms or mounds be installed? No  $\underline{X}$ . Such earthen berms or mounds shall be landscaped and shown on the District Plan. The height of earthen berms of mounds shall be a minimum of  $\underline{N/A}$  feet and a maximum of  $\underline{N/A}$  feet.

\*Existing structural wallslocated in the public rights of way may continue. Proposed fences and/or walls in the public rights of way are shown on the District Plan.

## m. BOAT, CAMPER, TRAILER AND RECREATIONAL VEHICLE STORAGE

Boat, camper, trailer and recreation vehicle storage is not permitted on the property. All such storage facilities shall be shown on the District Plan. If boat, camper, trailer and recreation vehicle storage areas are permitted, screening fences are required. Such fences shall be solid and view obstructing Fences shall be a minimum of N/A feet and a maximum of N/A feet in height.

MAXIMUM LENGTH OF BOAT, CAMPER, TRAILER AND/OR RECREATION VEHICLE PERMITTED: <u>N/A</u>.

#### n. DEDICATIONS AND IMPROVEMENTS

The owner understands that City ordinances and agency rules and regulations may require the dedication of additional street right-of-way and the construction of certain public improvements. VACATIONS AND/OR DEDICATIONS MUST BE APPROVED PRIOR TO OR AT THE PUBLIC HEARING ON THIS PROPOSAL. If this proposal involves the vacation of certain public rights-ofway for incorporation into the project area, contact the Public Works Department at 720-865-3124.

## **0. EXTERNAL EFFECTS**

Vibration, heat, glare, radiation and fumes shall be regulated by Section 59-92 of the <u>R-1</u> zone district.

Reflective glass shall not be used.

Every use, unless expressly exempted, shall be operated within a completely enclosed structure.  $\underline{X}$  Yes (Except outdoor play and gardening)

#### p. NATURAL TERRAIN

The existing grade of the site will NOT be altered.

#### q. UTILITIES

Describe where the utilities (public and private) serving the property are located

1

\_\_\_\_\_\*

For information contact the following:

Denver Water Board	303-628-6100
Qwest	303-451-2706
Excel Energy	303-571-7502
Wastewater Management	303-446-3590

#### r. SIGNS

The project is regulated by the following:

Section 59-537, Signs permitted in all districts Section 59-538, Sign area measurement Section 59- <u>547</u>, Sign regulations for the <u>R-1</u> zone district.

If no specific regulations are referenced above, please indicate the following:

MAXIMUM NUMBER OF SIGNS:	<u>N/A</u> .
MAXIMUM SIGN AREA:	<u>N/A</u> .
TOTAL MAXIMUM SIGN AREA:	<u>N/A</u> .
NUMBER OF GROUND SIGNS ALLOWED:	<u>N/A</u> .
NUMBER OF JOINT ID SIGNS ALLOWED:	<u>N/A</u> .
MAXIMUM SIGN AREA PER JOINT ID SIGN:	<u>N/A</u> .
TOTAL MAXIMUM JOINT ID SIGN AREA:	<u>N/A</u> .
TEMPORARY SIGNS ALLOWED:	<u>N/A</u> .
NUMBER OF CANOPIES AND AWNINGS:	<u>N/A</u> .
CANOPIES AND AWNINGS WILL BE BACKLIT?	<u>N/A.</u>

<u>NOTE</u>: All ground, monument, and joint ID sign locations and setbacks must be shown on the District Plan.

## s. OUTDOOR STORAGE OF PRODUCTS, MATERIALS OR SOLID WASTE

Outdoor storage of products and/or materials IS permitted. If permitted, what products and/or materials are allowed? <u>Gardening products & solid waste</u> (dumpster).

Fences for outdoor storage areas shall be provided. Said fences are solid and shall be a minimum of  $\underline{6}$  feet and a maximum of  $\underline{6}$  feet in height.

Outdoor storage of solid waste IS permitted. If permitted, fences for such outdoor storage areas shall be provided. Said fences shall be solid and shall be a minimum of  $\underline{6}$  feet and a maximum of  $\underline{6}$  feet in height.

NOTE: All outdoor storage areas must be shown on the District Plan.

## t. TRANSPORTATION

The current traffic volumes on streets in or adjacent to the project must be shown on the Existing Conditions Map. These volumes are available for major streets from the Transportation Engineering Division (720-865-3150), the Community Planning & Development Agency Office (720-865-2915) or may be estimated by the applicant based on a professional traffic study. Streets for which no estimate is available should be so noted on the Existing Conditions Map.

The projected traffic volumes (current traffic volumes on streets in or adjacent to the project + site generated traffic) must be shown on the District Plan. Site generated traffic should be estimated based on the proposed project type, size, and other relevant factors. Ratios for estimating traffic are available in the Institute of Transportation Engineers reference books at the library.

For projects with total daily site generated traffic of more than 200 vehicle trips, or for projects in areas with special problems, a more detailed analysis may be required, and the applicant should contact the Transportation Engineering Division for further guidance.

#### PUBLIC TRANSPORTATION

The nearest bus stop is located (where?):	100 ft north of S. Sheridan Blvd. and
W. Vasser Ave. intersection.	

## u. SCHOOLS

Future school sites will not be dedicated as a part of this project.

## v. HOME OCCUPATIONS

Home occupations are permitted. If so permitted, home occupations shall conform to Section 59-89 of the R-1 zone district.

#### w. USES BY TEMPORARY PERMIT

Uses by temporary permit are regulated by Section 59-<u>86 (b)</u> of the <u>R-1</u> zone district.

#### x. ACCESSORY USES

Accessory uses are regulated by Section 59- $\frac{87}{b}$  of the <u>R-1</u> zone district.

#### y. INTERIM USES

Prior to the development of this project, the property will be used on an interim basis for the following uses within the existing buildings: <u>Church and/or Child</u> <u>Care Center, or any R-1 use-by-right as regulated by Division 2 of Chapter 59 of the RMC for the R-1 Zone District.</u>

#### z. PHASING

Will the project be developed in phases?  $\underline{X}$  Yes If yes, specify the phasing and the improvements to be constructed in each phase.

**Phase 1:** Fencing, parking lot resurfacing, curbs, and wheel stops

These improvements shall be finished within <u>18 months</u> of acceptance of the District Plan

Phase 2: Landscaping and Irrigation

These improvements shall be finished within <u>36 months</u> of acceptance of the District Plan

<u>NOTE</u>: A separate site plan review is required for all P.U.D.'s prior to obtaining zoning or building permits for construction. Contact the Zoning Administration (720-865-3000) for more details. This process may be started after the Planning Board hearing has been completed.

## 3. WRITTEN STATEMENT

On an attached page a written statement is given generally describing:

# 4. EXISTING CONDITIONS MAP

The Existing Conditions Map is attached following the written statement described above.

# 5. DISTRICT PLAN

The District Plan is attached following the Existing Conditions Map.

This application includes the following listed and attached drawings or renderings:

$\underline{X}$ architectural concepts	(see attached)
$\underline{X}$ building elevations	(see attached)
$\underline{X}$ facade treatments	(see attached)
$\underline{X}$ exterior building materials	(see attached)
$\overline{X}$ and/or other important features (list):	(see attached).

# 6. ACKNOWLEDGMENT

The applicant for this P.U.D. is the owner or owners of all the property contained within the proposed P.U.D. District or is the agent for the owner of owners of all the property contained within the proposed P.U.D. District. <u>NOTE</u>: Agents must supply proof of agency from the owner or owners of the property at the time of application.

The applicant understands that vested property rights shall be created ninety (90) days after the approval of this District Plan by the Denver City Council. These vested property rights shall remain vested for a period of three (3) years in accordance with Section 59-29.

Thomas D. Maxwell Kathie A. Maxwell Print or type Applicant's Name(s) 20 Lea. Applicant's Signature(s) PUD SUMMARY SHEET

Application # Address/Location Total Land Area <u>4775</u> <u>2600 S. Sheridan Błvd., Denver, CO 80219</u> <u>55,400</u>

Permitted Uses		
Use A	Church and/or Child Care Center	
Use B	Permitted uses in accordance with Sec. 59-117-119 pertaining to the R-1 Zone District. Permitted development in accordance with Sec. 59-120-126 pertaining to the R-1 Zone District	

# P.U.D at 2600 S. Sheridan Blvd. Denver, CO 80219

,

Permitted Uses

	Proposed Uses		
	Use A	Use B	Total
Maximum Gross Floor Area (sq. ft.)	14,526		14,526
Floor Area Ratio (nonresidential uses)	14,526		14,526
Maximum Number of Dwelling Units	N/A		N/A
Density (dwelling units per acre)	N/A		N/A
Land Coverage			
Buildings:	14,526		14,526
Drives and Parking:	23,457		23,457
Other	8,642		8,642
Parking			
Number of Spaces	65		65
Ratios (spaces:gross floor area):	1:223.5		1:223.5
Landscaping			
Area of Live Landscaping (sq. ft.):	5,892		5,892
Area of Non-Live Landscaping (sq.ft.):	2,573		2,573

Building Setbacks				
North	20'-0"	Feet	Front	feet
South	8'-4"	Feet	Rear	feet
East	166'-4"	Feet	Side	feet
West	67'-0"	Feet		

		Park	way Setbacks		
Buildings	80	Feet	Signs	25	feet
Required	Separation	Between Buildi	ngs:	50	feet
Maximum	Building H	[eight			
Stories	2		Feet	40	

# NOTE: FOR COMPLETE PUD REQUIREMENTS, REFER TO APPLICATION #

,<del>"</del>

.....

1

Ţ

7

## PROPERTY DESCRIPTION

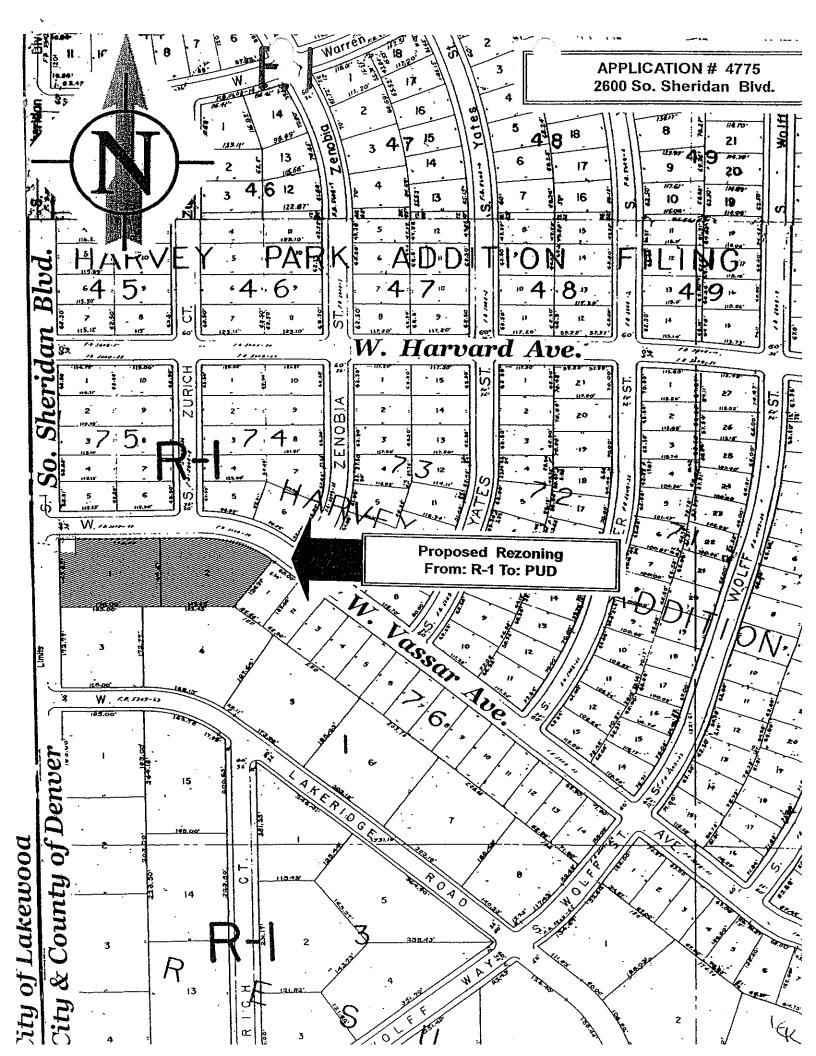
Lots 1 and 2, Block 1, RESUBDIVISION OF LAKERIDGE, according to the recorded plat thereof,

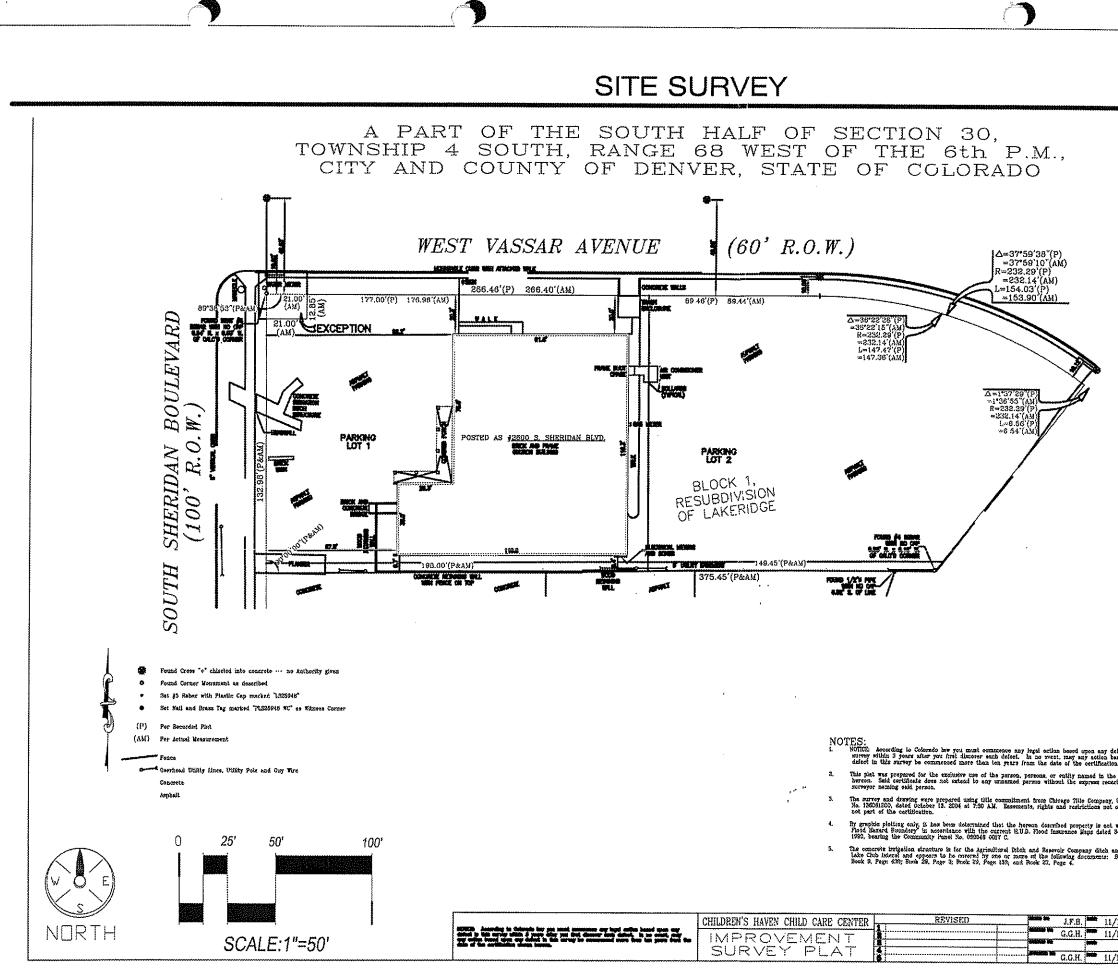
EXCEPT that portion of the following described parcel that lies within said Lot 1,

BEGINNING at a point 1959.7 feet North and 46 feet East of the Southwest comer of Section 30, Township 4 South, Range 68 West (which point is 30 feet North and 15 feet East of the Northwest comer of LAKERIDGE as originally platted); thence North parallel to the West line of said section, a distance of 25 feet; thence East, at right angles, 25 feet; thence South, 25 feet; thence West, 25 feet to the POINT OF BEGINNING, City and Coupty of DENVER, State of COLORADO.

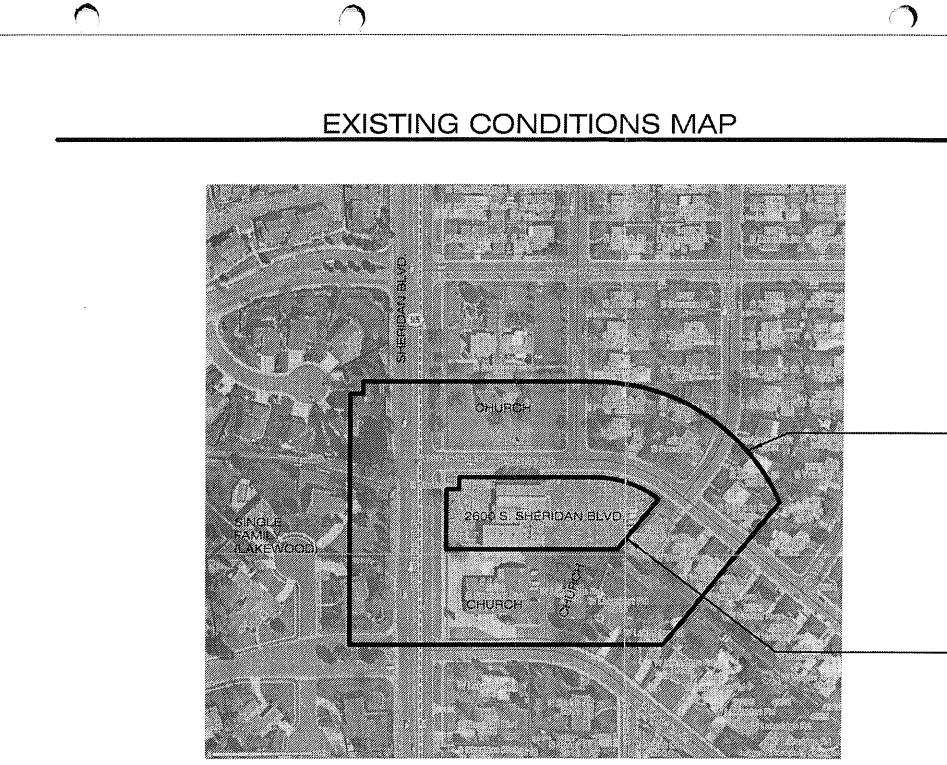
Prepared by Geor Haller 25946 For and ou behalf Surveyors, LLC.

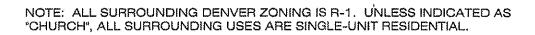
: :	$\mathbf{O}$				
OWNERSHIP INFORMATION SHEET City and County of Denver Community Planning & Development - Zoning Administration 201 W. Colfax Avenue, Dept. 205 Phone: 720-865-3000 Fax: 720-865-3057The Zoning Ordinance requires that applicants for rezoning provide current and complete ownership information to fulfill consent and notification requirements. If the property has multiple owners, a separate sheet must be completed for each individual owner or entity. Documentation of ownership interest, including but not limited to: copies of deeds, powers of attorney, and or corporate and partnership registrations with the Secretary of State may be required to verify ownership.					
Application Numbe	er 4775 Property A	Address 2600 S. Sheridan Blvd. Denver, CO			
Owner's Name C	hildren's Haven Child Care Cente	er c/o Kathie A. Maxwell, Thomas D. Maxwell			
Owner's Address	2600 S. Sheridan Blvd., Denve	er, CO 80219			
<b>Note:</b> If the application is for rezoning to B-2, B-3, R-X or PUD and the applicant is not the property owner, this form must be accompanied by a power of attorney statement from the property owner.					
Indicate as accura individual or entity	tely as possible the form of inter listed as "owner" above.	est in the property, and the amount held by the			
X Fee title owner (	(has a deed of ownership)	X all			
Contract holde	r	all%			
Holder of a sec	curity interest	☐ all ☐ a portion%			
List the names and addresses of all holders of deeds of trusts for the property, if any, and indicate which holders of deeds of trust are represented by the applicant in the space below. Children's Haven Child Care Center ( a non-profit corp) 2600 So. Sheridan Blvd. Denver, CO 80219 C/o Thomas D. & Kathie A. Maxwell 2490 So. Harlan St. Lakewood, CO 80227					
Thomas D. Maxwell (principal of Children's Haven Child Care Center Kathie A. Maxwell (principal of Children's Haven Child Care Center					
structures affected	by this application.	ove in fact own all or a portion of the land and/or			
A this	Mighel	7/27/05			
Signature of applic	ant	Date			

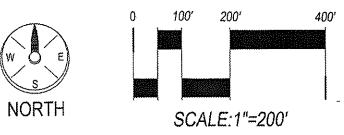




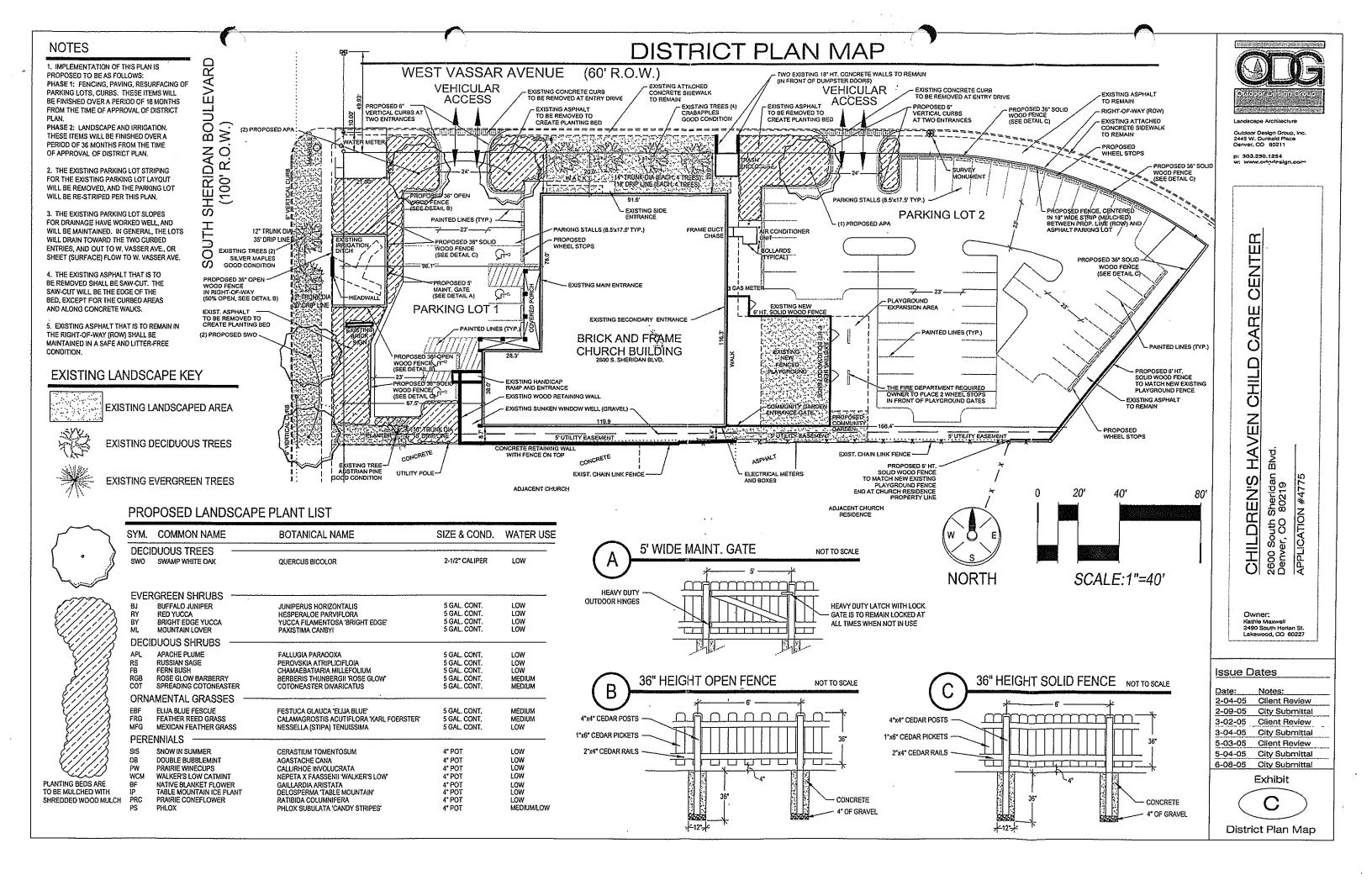
	Landscape Architecture Cutdoor Daeign Group, Inc. 2443 V/ Dunkeld Flace Derwir, CQ 80211 p: 303.250,1254 W: www.odgdesign.com
rei in blas fred voor soy form heren. certification direction by the Samantaneti freed are rithin a Special Spheric 26. d Briann directs on a 8. Page 428: Job No. VAS - 5080 IT/04 Metropolitan Surveyor S. LLC.	UNTER CENTRA







,	Landscape Architectura Outdoor Design Group, Inc. 2445 W. Durneld Place Derver, CO 30211 p: 303.250.1254 w: www.odgdsalgn.com
- APPROXIMATE 200' RADIUS FROM THE SITE	CHILDREN'S HAVEN CHILD CARE CENTER CHILDREN'S HAVEN CHILD CARE CENTER 2600 South Sheridan Blvd. Denver, CO 80219 APPLICATION #4775
	Issue Dates         Date:       Notes:         2-04-05       Client Review         2-09-05       City Submittal         3-02-05       Client Review         3-04-05       City Submittal         5-03-05       Client Review         5-04-05       City Submittal         5-03-05       Client Review         5-04-05       City Submittal         6-08-05       City Submittal         Exhibit       Exhibit
	Existing Conditions Map



	1		
1	· · ·	BY AUTHORITY	
2	ORDINANCE NO. 750		COUNCIL BILL NO. $643(05)$
3	SERIES OF 2005		COMMITTEE OF REFERENCE:
4	EFF. DATE! OCT. 21, 2005	<u>A BILL</u>	COMMITTEE OF REFERENCE: BLUEPRINT DENVER
5	For an ordinance changing t	the zoning classific	ation for approximately 2600
6	South Sheridan Boulevard to a	a Planned Unit Deve	lopment District (PUD).
7			
8	BE IT ENACTED BY THE COUNCIL C	DE THE CITY AND CU	JUNIY OF DENVER:
9	Section 1. That the zoning of	classification for the	land area in the City and County of

changed from R-1 to Planned Unit Development District (PUD):

10

29

Lots 1 and 2, Block 1, RESUBDIVISION OF LAKERIDGE, according to the recorded plat thereof,

EXCEPT that portion of the following described parcel that lies within said Lot 1,

Denver described as follows or included within the following boundaries shall be and hereby is

BEGINNING at a point 1959.7 feet North and 46 feet East of the Southwest corner of Section 30, Township 4 South, Range 68 West (which point is 30 feet North and 15 feet East of the Northwest corner of LAKERIDGE as originally platted); thence North parallel to the West line of said section, a distance of 25 feet; thence East, at right angles, 25 feet; thence South, 25 feet; thence West, 25 feet to the POINT OF BEGINNING, City and County of DENVER, State of COLORADO.

in addition thereto those portions of all abutting public rights-of-way, but only to the centerline thereof, which are immediately adjacent to the aforesaid specifically described area.

Section 2. The complete application with such supporting material as designated by the Zoning Committee of the City Council filed in the Office of the Clerk and Recorder, Ex-Officio Clerk of the City and County of Denver, on the 30th day of August, 2005, Filing No. 05-704, be and hereby is adopted and approved as the District Plan for the development of the land area hereinabove described.

Section 3. Said District Plan together with a Site Plan, as provided in Section 59-517,
 Section 59-518 and Section 59-519 of the Denver Revised Municipal Code, shall regulate the use
 and development of the land area hereinabove described.

Section 4. None of the land area hereinabove described shall be used or occupied and no structure or structures shall be designed, erected, altered, used or occupied thereon except in conformity with all provisions of said District Plan and a Site Plan, as provided in Section 59-517,

<i>c</i> 2 x		r A				
<b>.</b> ]	Section 59-518 and Section 59-519 of the Denver	Revised Mercipal Code, and ex	cept upon			
2	performance of all conditions therein set forth.					
3	Section 5. This Ordinance shall be recorded by the Department of Zoning Administration					
4	among the records of the Clerk and Recorder of the C	ity and County of Denver.				
5	COMMITTEE APPROVAL DATE: August 24, 2005.					
6	MAYOR-COUNCIL DATE: August 30, 2005.					
7	PASSED BY THE COUNCIL		2005			
8						
9	APPROVED:	- MAYOR	2005			
10 11 12	ATTEST:	- CLERK AND RECORDER, EX-OFFICIO CLERK OF THE CITY AND COUNTY OF DENVE				
13 14	NOTICE PUBLISHED IN THE DAILY JOURNAL	2005;	2005			
15	PREPARED BY: KAREN A. AVILES, ASSISTANT	CITY ATTORNEY;	8/30/05			
16 17 18 19 20 21	Pursuant to section 13-12, D.R.M.C., this proposed of the City Attorney. We find no irregularity as to form, ordinance. The proposed ordinance is not submitted § 3.2.6 of the Charter.	and have no legal objection to the	e/proposea			
22	Cole Finegan, City Attorney					
23 24 25	BY: D. D. City Attorn DATE: <u>9-1-05</u>	еу				

د مديدي د

4

.