

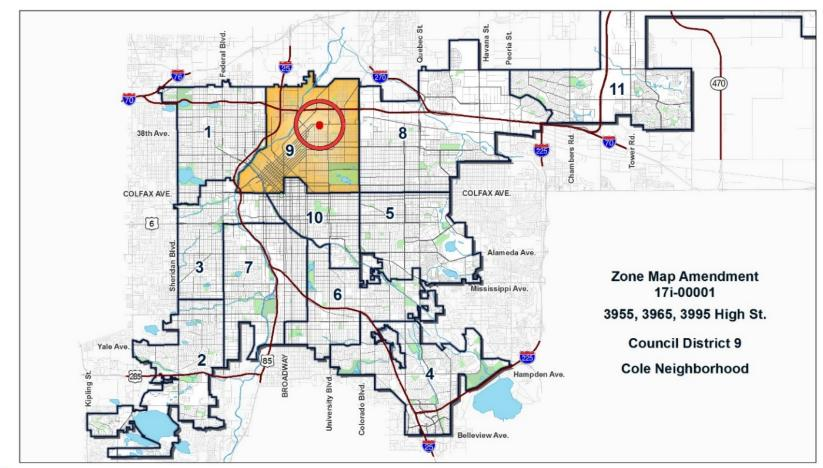
3955, 3965 and 3995 North High Street

I-B UO-2 to I-MX-3 UO-2



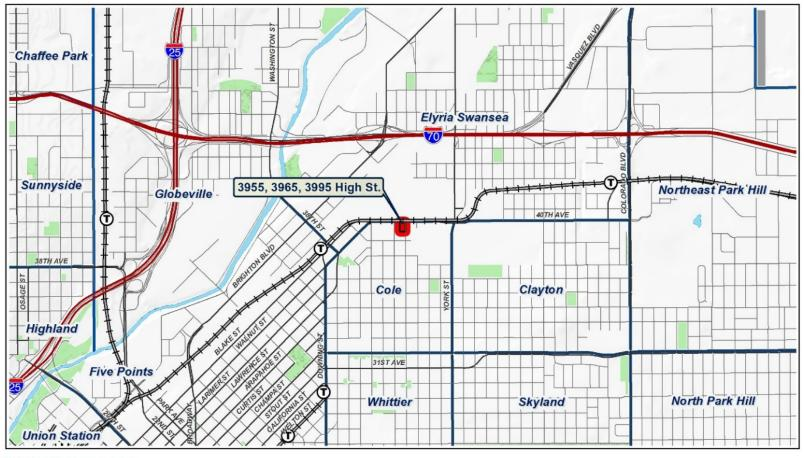


Council District 3





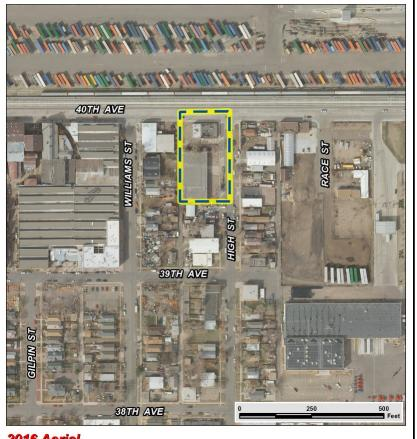
Cole Neighborhood



FOR CITY SERVICES VISIT CALL DENVERGOV.OR



Location and Request



2016 Aerial

FOR CITY SERVICES VISIT CALL DENVERGOV.ORG 311

3955, 3965 and 3995 North High Street

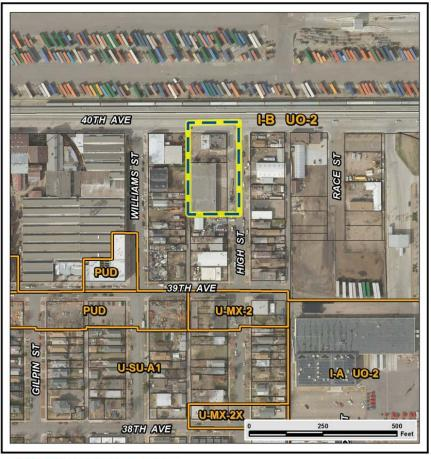
- .79 acres (34,375 square feet)
- At intersection of 40th and High Street
- Industrial buildings on site

Property Owner request:

• Rezoning from I-B UO-2 to I-MX-4 UO-2



Existing Context Zoning



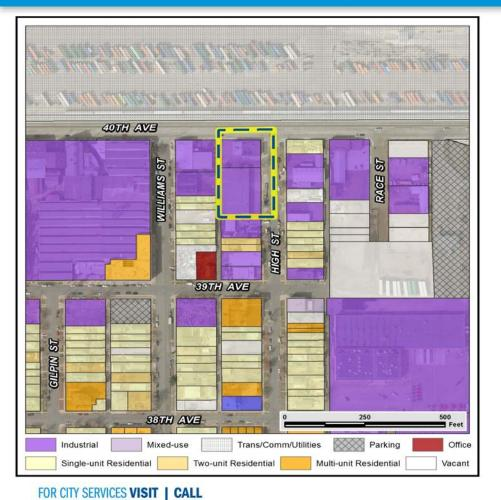
Subject Site: I-B UO-2 Surrounding Sites

- I-B UO-2
- U-MX-2
- PUD
- I-A UO-2



DenverGov.org

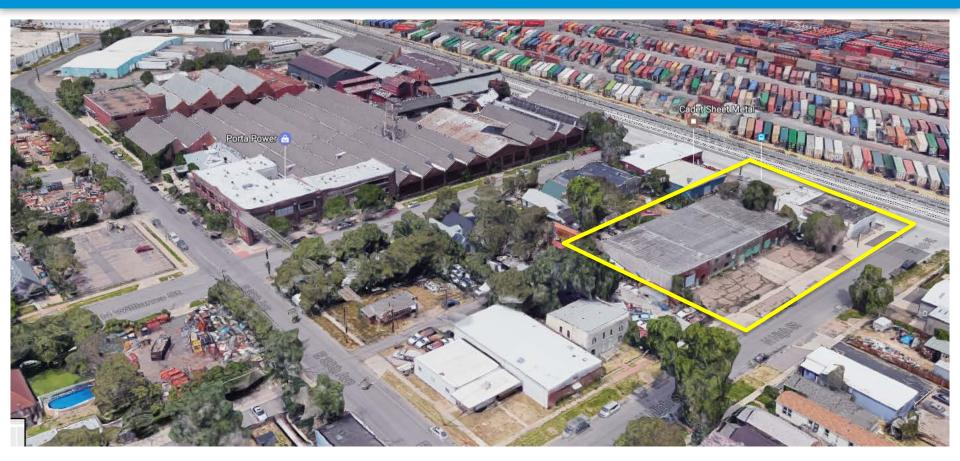
Existing Context Land Use



- Subject Site: industrial
- North: rail yard, multimodal freight facility
- South, east, west: mix of industrial, commercial, materials storage and residential uses







Aerial, looking northwest (Google Maps)






Existing Context – Form/Scale

Subject site, looking southwest from High Street and 40th Ave. (Google Maps)

Subject site, looking northwest from High Street (Google Maps)









Existing Context – Form/Scale

Properties across High Street from subject site, looking southeast (Google Maps)



Properties across High Street from the subject site, looking northeast (Google Maps)





Existing Context – Form/Scale

Rear of subject site viewed from intersection of alley and E 40th Avenue, looking east (Google Maps)

Property to rear of subject site, viewed from intersection of alley and E 40th Ave, looking west (Google Maps)







Existing Zoning: I-B UO-2

- I-B UO-2
 - "General Industrial District."
 - Allows surface and structured parking
 - Requires deep setbacks, especially to Primary Street

SITING	I-MX-3	I-MX-5	I-MX-8	I-A	I-B
ZONE LOT					
Floor Area Ratio (FAR) (max)	na	na	na	2.0	2.0
REQUIRED BUILD-TO					
Primary Street (min % within min/max)	50% (0/10')	50% (0/10')	50% (0/10')	na	na
SETBACKS					
Primary Street (min)	0'	0'	0'	20'	20'
				10'	10'
Side Street (min)	0'	0'	0′	Can reduce to 5' on lot less than 100ft in width on	Can reduce to 5' on lot less than 100ft in width on
				the long side of the block	the long side of the block
Side Interior (min)	0'	0'	0'	0'	0'
Side Interior, adjacent to Protected District (min)	10′	10′	10′	10′	10′
Rear (min)	0'	0'	0'	0'	0′
Rear Setback adjacent to Protected District al- ley, no alley (min)	5'/10'	5'/10'	5'/10'	10′	10′
	ZONE LOT Floor Area Ratio (FAR) (max) REQUIRED BUILD-TO Primary Street (min % within min/max) SETBACKS Primary Street (min) Side Street (min) Side Interior (min) Side Interior, adjacent to Protected District (min) Rear (min) Rear Setback adjacent to Protected District al-	ZONE LOT Floor Area Ratio (FAR) (max) REQUIRED BUILD-TO Primary Street (min % within min/max) SETBACKS Primary Street (min) O' Side Street (min) Side Interior (min) O' Side Interior, adjacent to Protected District (min) Rear (min) O' Rear (min) O'	ZONE LOT Floor Area Ratio (FAR) (max) na na REQUIRED BUILD-TO Primary Street (min % within min/max) 50% (0/10') 50% (0/10') SETBACKS Primary Street (min) 0' 0' Side Street (min) 0' 0' 0' Side Street (min) 0' 0' 0' Side Interior (min) 0' 0' 0' Side Interior, adjacent to Protected District (min) 10' 10' Rear (min) 0' 0' 0'	ZONE LOTFloor Area Ratio (FAR) (max)nananaREQUIRED BUILD-TO 50% (0/10') 50% (0/10') 50% (0/10')Primary Street (min % within min/max) 50% (0/10') 50% (0/10') 50% (0/10')SETBACKSPrimary Street (min)0'0'0'Side Street (min)0'0'0'0'Side Interior (min)0'0'0'0'Side Interior, adjacent to Protected District (min)10'10'10'Rear (min)0'0'0'0'0'Side Interior, adjacent to Protected District al-5'/10'5'/10'5'/10'	ZONE LOTFloor Area Ratio (FAR) (max)nanananana2.0REQUIRED BUILD-TOPrimary Street (min % within min/max) $50\%_{(0/10')}$ $50\%_{(0/10')}$ $50\%_{(0/10')}$ $50\%_{(0/10')}$ na SETBACKSPrimary Street (min)0'0'0'0'20'Side Street (min)0'0'0'20'Side Street (min)0'0'0'0'10'Side Interior (min)0'0'0'0'0'Side Interior, adjacent to Protected District (min)10'10'10'10'Rear (min)0'0'0'0'0'0'Rear Setback adjacent to Protected District al-5'/10'5'/10'5'/10'10'





Existing Context: Setbacks








DenverGov.org 31

Request: I-MX-3 Industrial Neighborhood Context– Mi<u>x</u>ed Use – <u>3</u> stories max. ht.





- Promotes pedestrian-scaled development with buildings at the street and an active street level (especially in General building form)
- Shallow front setbacks, high build-to requirements
- Accommodate a variety of industrial, commercial, civic and residential uses
- Intended as a transition between mixed13
 use areas and I-A or I-B industrial areas





- Informational Notice: April 9, 2017
- Planning Board notification signs and written notice (15 days): June 5 through June 21, 2017
- Planning Board: June 21, 2017
 - Recommendation of Approval (7 for, 1 opposed, 1 abstained)
- LUTI Committee: July 11, 2017 • Recommendation of Approval
- Council Hearing: August 21, 2017





Process

- Registered Neighborhood Organizations Notified of this Application
 - Denver Neighborhood Association, Inc.
 - Inter-Neighborhood Cooperation (INC)
 - Five Points Business District
 - United Community Action Network Inc.
 - North Neighborhoods Democratic Council
 - Cole Neighborhood Association
 - Elyria Swansea Neighborhood Association
 - Cross Community Coalition
 - Elyria Swansea/Globeville Business Association
 - Comunidades Unidades Globeville Elyria & Swansea
 - The Points Historical Redevelopment Corp
- E-mail from Cole Neighborhood in support



Review Criteria

Denver Zoning Code Review Criteria

- 1. Consistency with Adopted Plans
- 2. Uniformity of District Regulations
- 3. Further Public Health, Safety and Welfare
- 4. Justifying Circumstances
- 5. Consistency with Neighborhood Context, Zone District Purpose and Intent





Review Criteria

Denver Zoning Code Review Criteria

- 1. Consistency with Adopted Plans
 - Comprehensive Plan 2000
 - Blueprint Denver: A Land Use and Transportation Plan
 - River North Plan
 - 38th & Blake Station Area Plan and subsequent Height Amendments
 - Elyria and Swansea Neighborhoods Plan (abutting)
- 2. Uniformity of District Regulations
- 3. Further Public Health, Safety and Welfare
- 4. Justifying Circumstances
- 5. Consistency with Neighborhood Context, Zone District Purpose and Intent





Comprehensive Plan 2000

- Land Use Strategy 3-B: Encourage quality infill development that is consistent with the character of the surrounding neighborhood; that offers opportunities for increased density and more amenities; and that broadens the variety of compatible uses. (p 60)
- Mobility Strategy 4-E: Continue to promote mixed-use development, which enables people to live near work, retail and services. (p 78)
- Legacies Strategy 3-A: Identify areas in which increased density and new uses are desirable and can be accommodated. (p 99)
- Vision of Success Congruency of land use and zoning: Ongoing clarification of the Zoning Ordinance in a process linked to a citywide land-use plan will eventually result in a built environment with greater overall urban design integrity, stronger connections among urban centers, and a richer and more diverse mix of uses within geographically proximate areas. (p 54)
- Vision of Success Compact Development: Development and redevelopment of urban centers present opportunities to concentrate population and land uses within a limited geographic space [and] will improve neighborhood cohesion, reduce urban sprawl and connect residents more directly to services and amenities within their immediate living environment. (p 55)

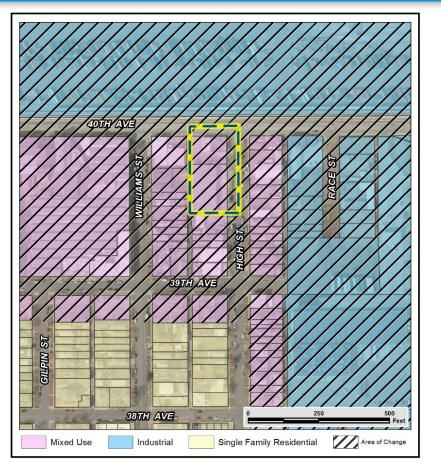
FOR CITY SERVICES VISIT CALL DenverGov.org 311



FOR CITY SERVICES VISIT | CALL

DenverGov.org

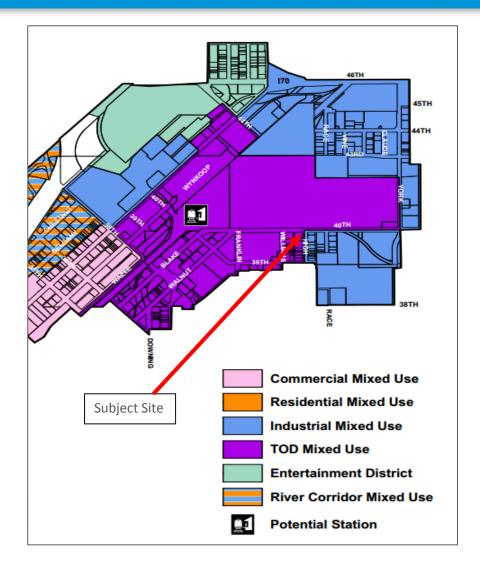
Review Criteria: Consistency with Adopted Plans



Blueprint Denver (2002)

- Land Use Concept:
 - Mixed Use
 - Higher density development with residential and nonresidential uses in walking distance of one another
 - Ground-floor active uses, pedestrian-scaled facades and transparency
 - Area of Change
 - Channel growth where it is beneficial

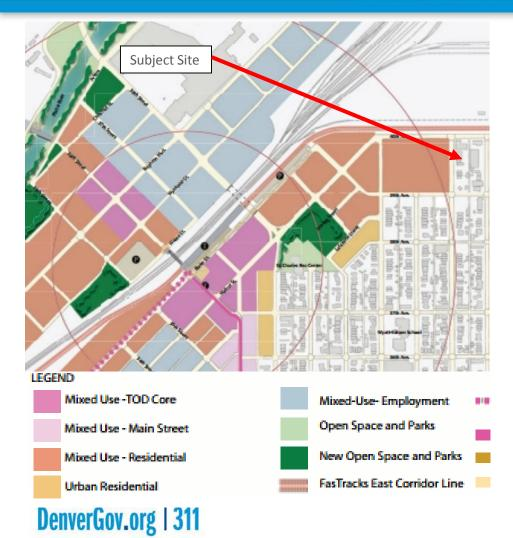




River North Plan (2003)

- Land Use Concept:
 - Transit-Oriented Mixed
 Use (near RTD A-Line
 station, slightly relocated
 since adoption)
 - "build upon the unique land uses that exist and identify redevelopment sites and opportunities that foster the creation of a compatible mix of uses."

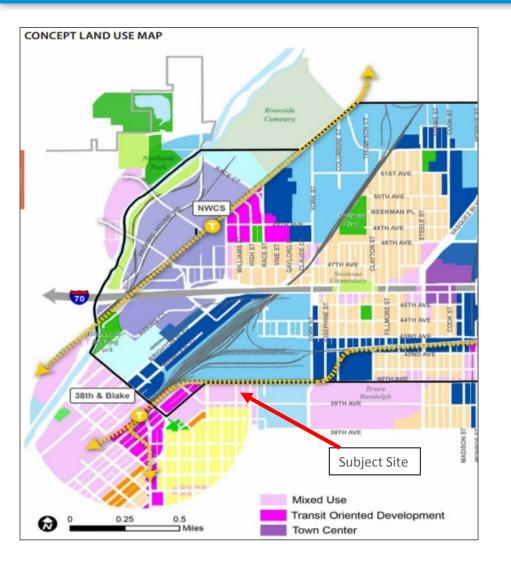




38th & Blake Station Area Plan (2009) and Height Amendments (2016)

- Updated recommendations from River North Plan
- Carried forward Mixed-Use recommendation
- Proposed rezoning supports Height Amendment recommendations for 3story base heights at this location.





Elyria and Swansea Neighborhood Plan (2015)

- Recommended "mixed use" for this area with focus on employment.
- Notes that "pedestrian access is important within mixed-use areas"



Review Criteria

Denver Zoning Code Review Criteria

- 1. Consistency with Adopted Plans
- 2. Uniformity of District Regulations
 - Request is consistent.
- 3. Further Public Health, Safety and Welfare
 - Implements adopted plans and policies for walkable development to support transit-oriented redevelopment
- 4. Justifying Circumstances
 - The land or its surrounding environs has changed or is changing to such a degree that it is in the public interest to encourage a redevelopment of the area or to recognize the changed character of the area
 - River North area has seen considerable mixed-use infill and adaptive reuse
 - Activity and interest intensified with 2016 opening of A-Line station at 38th & Blake





Review Criteria

- 5. Consistency with Neighborhood Context, Zone District Purpose and Intent
 - Industrial Neighborhood Context:
 - Includes areas subject to transition from industrial to mixeduse.
 - I-MX Industrial Mixed Use districts further refine context to include finer-grained areas where light industrial and residential uses are in close proximity





CPD Recommendation

- <u>CPD recommends approval, based on finding</u> <u>all review criteria have been met</u>
- 1. Consistency with Adopted Plans
- 2. Uniformity of District Regulations
- 3. Further Public Health, Safety and Welfare
- 4. Justifying Circumstances
- Consistency with Neighborhood Context, Zone District Purpose and Intent

FOR CITY SERVICES VISIT CALL DENVERGOV.ORG 311