

# 385, 395, 405, & 415 S Cherokee St

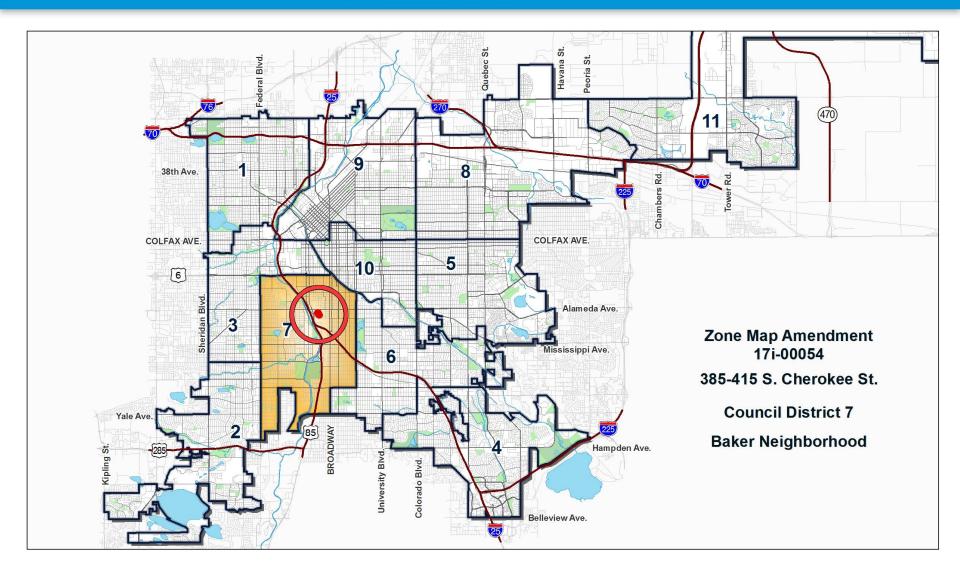
#### From I-B, UO-2 to C-MX-16

Denver City Council September 18, 2017



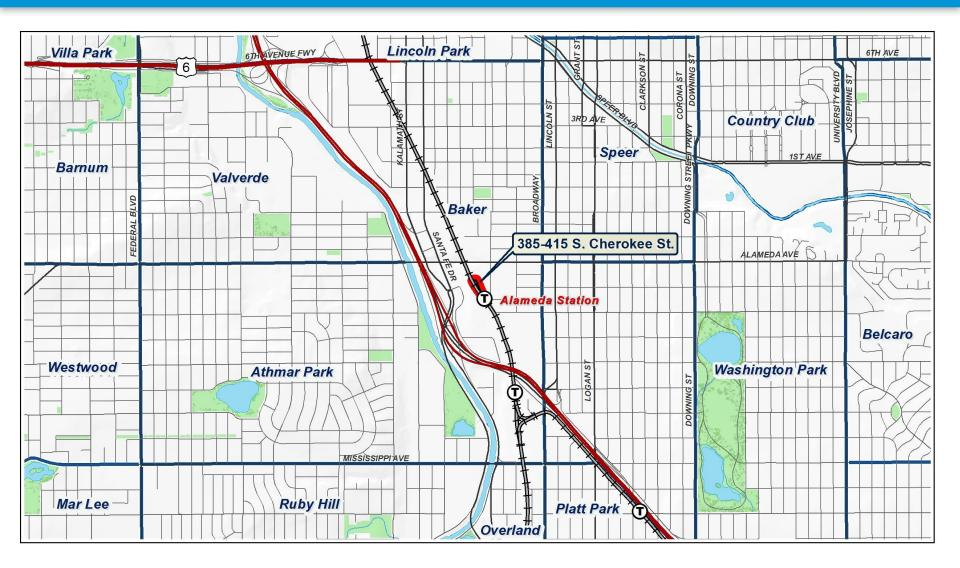


#### **Council District 7**





#### **Baker Neighborhood**





#### Location



- West side of Denizen development
- Alameda Station
- Near Alameda
   and Broadway



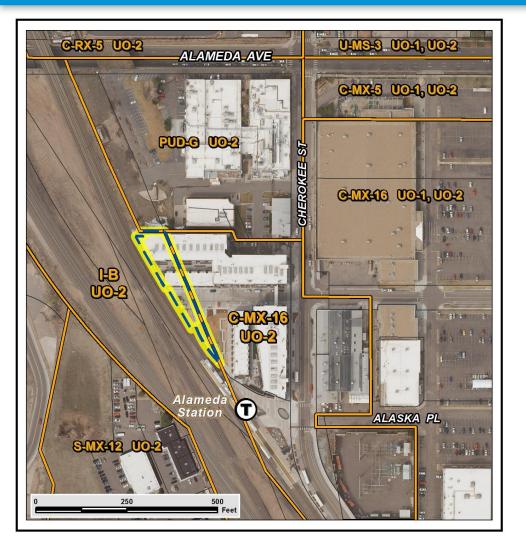
# Request:c-mx-16Urban <u>C</u>enter Neighborhood Context – <u>Mixed Use – 16</u><br/>stories max. ht.



- Property:
  - 0.43 acres
  - Mixed-use/apartments
- Requesting rezoning to match the rest of the site
- I-B UO-2 to C-MX-16
- Remove the UO-2 overlay



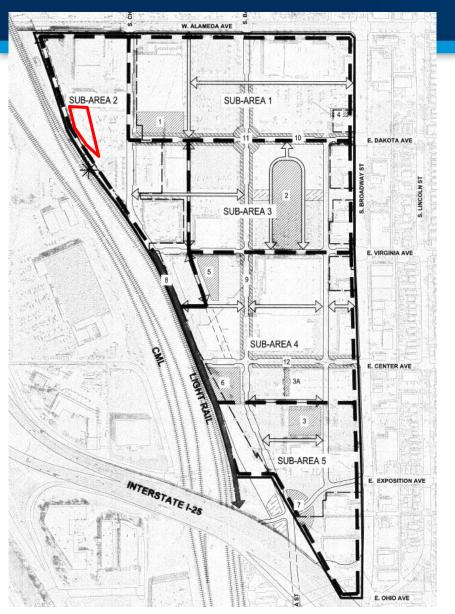
# Existing Context – Zoning



- I-B: General Industrial District
- UO-2: Billboard Overlay
- Washington Park View Plane: ~160' maximum height



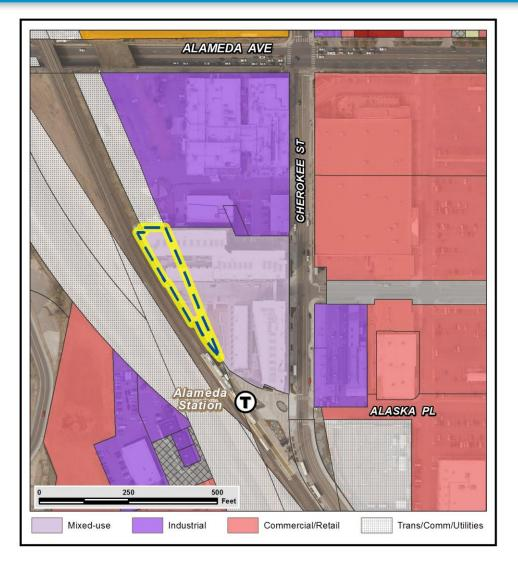
# Existing Context – GDP/UDSG



- Denver Design District
   GDP & UDSG
- Sub-Area 2: Highintensity office space, residential uses, and street-level retail concentrated around station



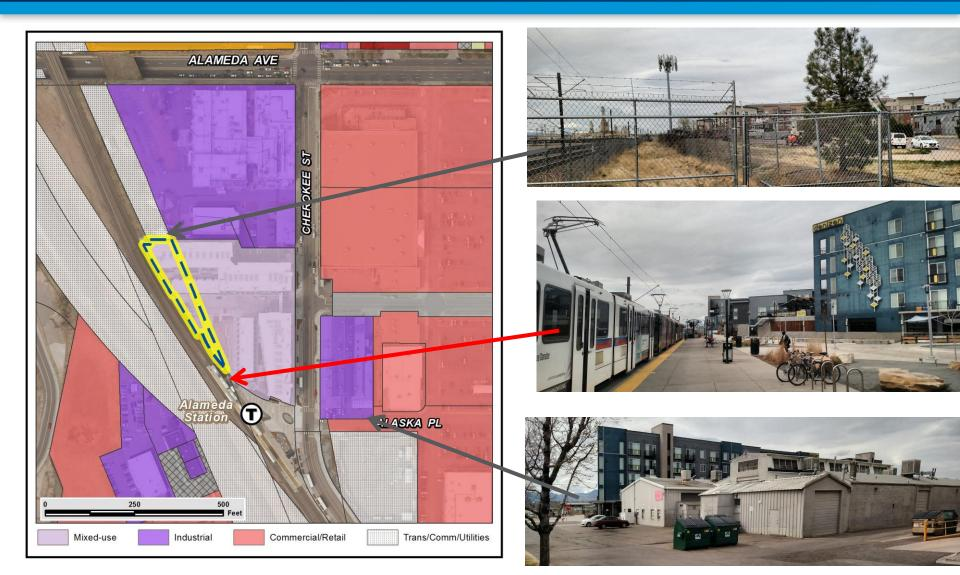
# Existing Context – Land Use



- Mixed-use residential/retail
- Industrial, railroad/ light rail ROW, shopping center



# Existing Context – Building Form/Scale







- Planning Board (July 19, 2017) 9-0 vote for recommendation of approval

   No public comment received
- Land Use, Transportation and Infrastructure Committee (August 8, 2017)
- City Council (September 18, 2017)
- Public comment
  - No comment letters received



#### **Review Criteria**

Denver Zoning Code Review Criteria

- 1. Consistency with Adopted Plans
- 2. Uniformity of District Regulations
- 3. Further Public Health, Safety and Welfare
- 4. Justifying Circumstances
- 5. Consistency with Neighborhood Context, Zone District Purpose and Intent





#### **Review Criteria**

Denver Zoning Code Review Criteria

- 1. Consistency with Adopted Plans
  - Comprehensive Plan 2000
  - Blueprint Denver: A Land Use and Transportation Plan
  - Baker Neighborhood Plan
  - Alameda Station Area Plan
- 2. Uniformity of District Regulations
- 3. Further Public Health, Safety and Welfare
- 4. Justifying Circumstances
- 5. Consistency with Neighborhood Context, Zone District Purpose and Intent



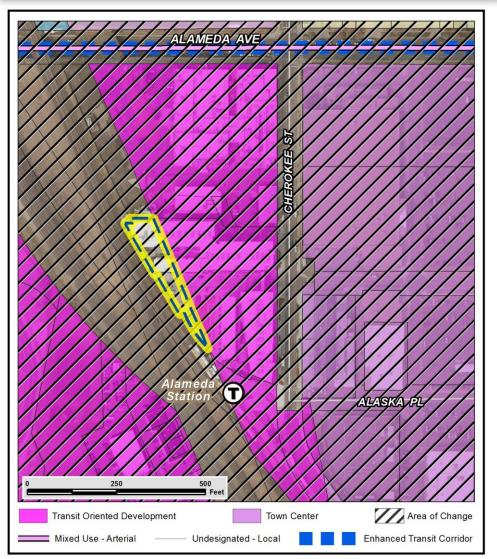


**Comprehensive Plan 2000** 

- Environmental Sustainability Strategy 2-F
- Land Use Strategy 3-B
- Land Use Strategy 4-A
- Mobility Strategy 3-B
- Mobility Strategy 4-E



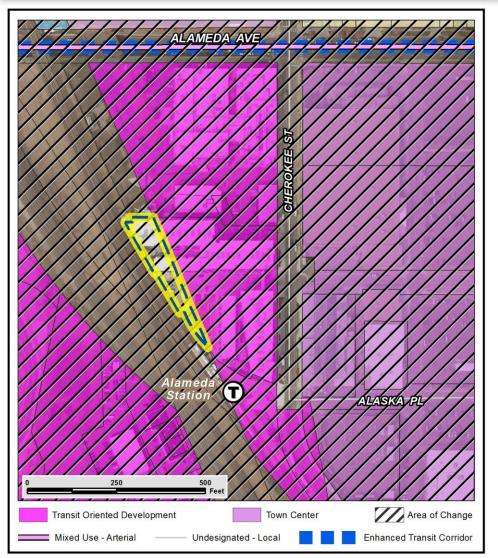




#### **Blueprint Denver (2002)**

- Land Use Concept:
  - Right-of-way
    - Not defined in plan
    - Boundaries between land use types not specific
  - Transit Oriented
     Development
    - Compact, mid- to highdensity development
    - Balanced mix of uses
  - Area of Change

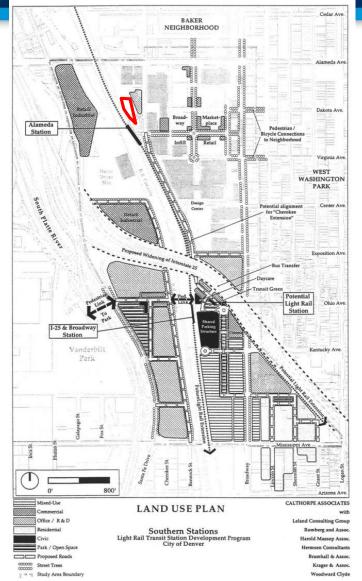




#### **Blueprint Denver (2002)**

- Future Street Classification:
  - Cherokee:
     Undesignated Local
    - Primarily serves local traffic
  - Alameda: Mixed-use
     Arterial
    - Variety of travel options

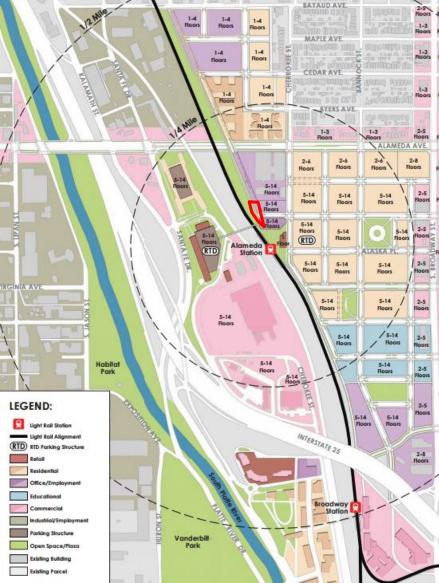




Baker Neighborhood Plan (2003)

- Transit Oriented Development Subarea
  - Encourage mixed uses
  - Create a walkable neighborhood
  - Create a gateway that links the station to the retail center
  - Buildings should be 4-12 stories tall
  - Land use plan is preliminary concept





Alameda Station Area Plan (2009)

- Map is illustration of predominant land use
- Directly at the platform is a location for office uses
- Offer a gathering space for transit riders at the platform
- 5-14 story buildings



#### **Review Criteria**

#### Denver Zoning Code Review Criteria

- 1. Consistency with Adopted Plans
- 2. Uniformity of District Regulations
  - Request is consistent
- 3. Further Public Health, Safety and Welfare
  - Implements adopted plans
- 4. Justifying Circumstances
  - Changed or Changing Condition: Property has been redeveloped as mixed-use
- 5. Consistency with Neighborhood Context, Zone District Purpose and Intent
  - C-MX zone districts promote development of new mixeduse neighborhoods



**CPD Recommendation** 

- <u>CPD recommends approval, based on finding</u> <u>all review criteria have been met</u>
- 1. Consistency with Adopted Plans
- 2. Uniformity of District Regulations
- 3. Further Public Health, Safety and Welfare
- 4. Justifying Circumstances
- Consistency with Neighborhood Context, Zone District Purpose and Intent