#### **Community Planning and Development**

Planning Services



201 W. Colfax Ave., Dept. 205 Denver, CO 80202 p: 720.865.2915 f: 720.865.3052 www.denvergov.org/CPD

**TO:** Land Use, Transportation, and Infrastructure Committee of the Denver City Council

FROM: Scott Robinson, Senior City Planner

**DATE:** September 28, 2017

**RE:** Official Zoning Map Amendment Application #2016I-00117

### **Staff Report and Recommendation**

Based on the criteria for review in the Denver Zoning Code, staff recommends approval for Application #2016I-00117.

### **Request for Rezoning**

Address: 1400, 1404, & 1408 W. 37<sup>th</sup> Avenue

Neighborhood/Council District: Highland / Council District 1

RNOs: United Northside Neighborhood; Inter-Neighborhood

Cooperation; Denver Neighborhood Association, Inc.; Highland

United Neighbors, Inc.

Area of Property: 6,090 square feet
Current Zoning: U-TU-B2 DO-4
Proposed Zoning: U-MX-2x

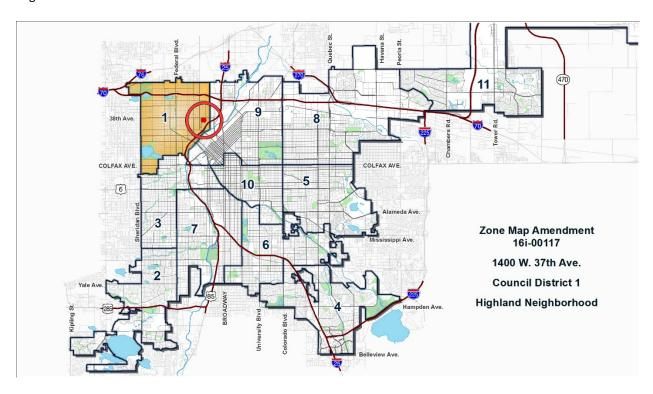
Property Owner(s): NAPS Construction Associates, LLC

Owner Representative: Paul J Stann

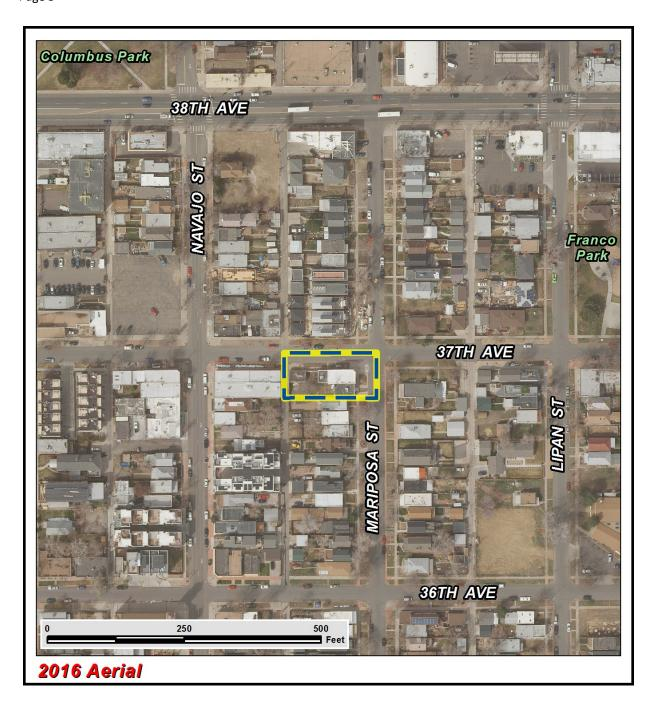
### **Summary of Rezoning Request**

- The property is located in the Highland neighborhood, at the corner of 37<sup>th</sup> Ave. and Mariposa St., one block from the Navajo St. commercial corridor.
- There is currently the partially collapsed remains of a two-story commercial building that previously housed a restaurant on the site.
- The applicant is requesting the rezoning to allow the property to be redeveloped.
- The <u>U-MX-2x</u> (<u>U</u>rban Neighborhood, <u>Mixed Use</u>, <u>2</u> story) zone district is intended to provide safe, active, and pedestrian-scaled diverse areas in established residential neighborhoods. The "x" indicates that allowed uses are more limited than in the U-MX-2 zone district. Further details of the zone districts can be found in Article 5 of the Denver Zoning Code (DZC).









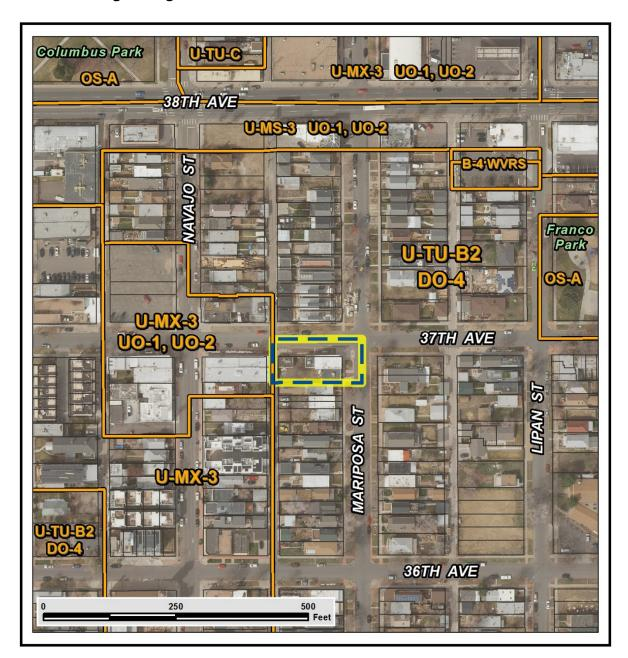
### **Existing Context**

The subject property is in a residential neighborhood primarily composed of single-family and duplex units. It is one block south of the  $38^{th}$  Avenue commercial corridor and immediately east of the Navajo Street commercial corridor. Franco Park is one block to the east and Columbus Park is across  $38^{th}$  Ave. to the north. There is bus service on both  $38^{th}$  Ave. and Navajo St., and the property is about ½ mile from the  $41^{st}$  and Fox transit station.

The following table summarizes the existing context proximate to the subject site:

	Existing Zoning	Existing Land Use	Existing Building Form/Scale	Existing Block, Lot, Street Pattern
Site	U-TU-B2, DO-4	Vacant, formerly restaurant	Partially collapsed 2-story commercial structure	Generally regular grid of streets interrupted
North	U-TU-B2, DO-4	Single-family and duplex residential	1-2 story residential structures with minimal side setbacks	to the south and east by I-25. Block sizes and shapes
South	U-TU-B2, DO-4	Single-family and duplex residential	1-2 story residential structures with minimal side setbacks	are consistent and rectangular. Vehicle parking to the
East	U-TU-B2, DO-4	Single-family and duplex residential	1-2 story residential structures with minimal side setbacks	side or rear of buildings (alley access).
West	U-MX-3, UO-1, UO-2	Mixed-use corridor including retail, residential, and cultural uses	Older 1-2 story commercial and residential buildings, newer 3-story townhome buildings	

### 1. Existing Zoning



The current U-TU-B2 zone district allows up to two residential units on most lots in the Urban House, Duplex, and Tandem House building forms. The Row House building form is allowed on corner lots adjacent to a collector or arterial, which the subject property is not. The zoning allows a maximum height of 2.5 stories and 30 feet. Setback requirements vary based on the setbacks of surrounding properties and the width of the lot. Allowed uses are mostly limited to civic uses and single unit and two unit dwellings with one parking space required per unit. However, existing commercial structures are allowed to have non-residential uses that would be allowed in the U-MS-

2x zone district if approved through the Zoning Permit with Informational Notice (ZPIN) process and any additional review process that would be required for the use in the U-MS-2x zone district. See DZC Section 11.4.5. For additional details of the zone district, see DZC Section 5.2.2. The DO-4 design overlay allows for reduced side setbacks for certain lots. See DZC Section 9.4.5.8.

### 2. View Planes

The subject property falls under the Park at 51<sup>st</sup> Ave. and Zuni St. view plane, which protects views of downtown. The maximum building height allowed on the subject property under the view plane is about 135 feet – significantly higher than the current and proposed zoning would allow.

### 3. Existing Land Use Map



## 4. Existing Building Form and Scale





**Site** – at 37<sup>th</sup> Ave. and Mariposa St.

North – from Mariposa St.







**South** – *from Mariposa St.* 



**West** – at 37<sup>th</sup> Ave. and Navajo St.

Source: Google Maps

### **Summary of City Agency Referral Comments**

As part of the DZC review process, the rezoning application is referred to potentially affected city agencies and departments for comment. A summary of agency referral responses follows:

**Development Services:** Approved – There is no objection to the rezone, however applicant should be under notice that Public Works will not approve any development of this property without assurance that there is sufficient sanitary and storm sewer capacity. A sanitary study and drainage study may be necessary. These studies may result in a requirement for the developer to install major infrastructure improvements or a limit to development if current infrastructure is insufficient.

The applicant is also advised that this property is within a study area with high 100 year precipitation event street ponding up to 2.2' deep. Finished floor for any new structure on this parcel will need to be set above 2 x 100 year or 12" above 100 year ponding depth. 2 x 100 year elevations are about 3' deep.

**Public Works – City Surveyor:** Approved – No Comments.

### **Public Review Process**

Date

CPD informational notice of receipt of the rezoning application to all affected members of City Council and registered neighborhood organizations:	12/8/16
Property legally posted for a period of 15 days and CPD written notice of the Planning Board public hearing sent to all affected members of City Council and registered neighborhood organizations:	9/1/17
Planning Board voted 9-0 at the public hearing to recommend approval to City Council	9/20/17
CPD written notice of the Land Use, Transportation and Infrastructure Committee meeting sent to all affected members of City Council and registered neighborhood organizations, at least ten working days before the meeting:	9/18/17
Land Use, Transportation and Infrastructure Committee of the City Council review:	10/3/17
Property legally posted for a period of 21 days and CPD written notice of the City Council public hearing sent to all affected members of City Council and registered neighborhood organizations (tentative):	10/20/17
City Council Public Hearing (tentative):	11/13/17

- Summary of Other Public Outreach and Input
  - Registered Neighborhood Organizations (RNOs)
    - Highland United Neighbors, Inc. has submitted a letter in support of the application.
  - **Other Public Comment** 
    - 23 letters of support were delivered by the applicant at the Planning Board hearing.

### **Criteria for Review / Staff Evaluation**

The criteria for review of this rezoning application are found in DZC, Sections 12.4.10.7 and 12.4.10.8, as follows:

#### **DZC Section 12.4.10.7**

- 1. Consistency with Adopted Plans
- 2. Uniformity of District Regulations and Restrictions
- 3. Public Health, Safety and General Welfare

#### **DZC Section 12.4.10.8**

- 1. Justifying Circumstances
- Consistency with Neighborhood Context Description, Zone District Purpose and Intent Statements

### 1. Consistency with Adopted Plans

The following adopted plans apply to this property:

- Denver Comprehensive Plan 2000
- Blueprint Denver (2002)
- Highland Neighborhood Plan (1986)
- 41<sup>st</sup> and Fox Station Area Plan (2009)

#### **Denver Comprehensive Plan 2000**

The proposal is consistent with many Denver Comprehensive Plan strategies, including:

- Environmental Sustainability Strategy 2-F Conserve land by promoting infill development with Denver at sites where services and infrastructure are already in place; designing mixed use communities and reducing sprawl so that residents can live, work and play within their own neighborhoods. (p. 39)
- Land Use Strategy 3-B Encourage quality infill development that is consistent with the character of the surrounding neighborhood; that offers opportunities for increased density and more amenities; and that broadens the variety of compatible uses. (p. 60)
- Land Use Strategy 3-D Identify and enhance existing focal points in neighborhoods, and encourage the development of such focal points where none exist. (p. 60)
- Mobility Strategy 4-E Continue to promote mixed-use development, which enables people to live near work, retail and services. (p. 78)
- Economic Activity Strategy 5-A Support development of neighborhood business centers that serve adjacent residential areas in existing neighborhoods and new neighborhoods within development areas. (p. 136)

The proposed map amendment would enable mixed-use infill development at a location that has historically had a mix of uses. The proposed zoning would allow development that could strengthen the adjacent commercial corridor while transitioning to the surrounding residential area. The rezoning is consistent with these plan recommendations.

#### **Blueprint Denver**

According to the 2002 Plan Map adopted in Blueprint Denver, this site has a concept land use of Neighborhood Center and is in an Area of Change.

### **Future Land Use**



A Neighborhood Center is intended to "serve the many everyday shopping, service, or entertainment needs of one or more neighborhoods. A mix of land uses includes those for convenience shopping, personal services, and restaurants. A neighborhood center may also contain offices that serve nearby residents" (p. 43). The plan also says the area should have "smaller scale retail and everyday services and some office and residential" (p. 65). The proposed U-MX-2x zone district would allow neighborhood-scale commercial, office, or residential development, consistent with the Neighborhood Center designation.

However, in reviewing the Blueprint Denver Future Land Use Map, it appears there may have been an error in the designation of this and surrounding parcels. The Neighborhood Center designation

may have been intended to be a half block to the west, on either side of Navajo St. aligning with the commercial corridor. Blueprint Denver involved mapping the entire city, and did not include a parcel-level mapping analysis. While the property is officially designated Neighborhood Center and that is the plan guidance the city must consider, it can also be instructive to look at what the intended designation may have been.

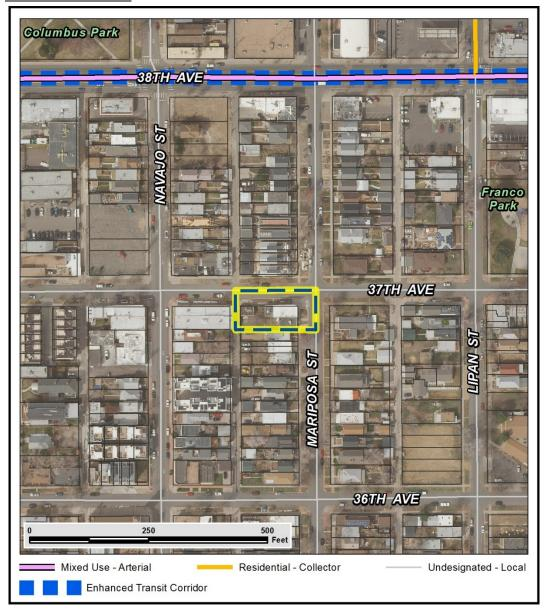
The properties surrounding the Neighborhood Center are designated Single Family Duplex, so that may have been the intended designation for the subject property. Blueprint Denver defines Single Family Duplex areas as "moderately dense areas that are primarily residential but with some complementary, small-scale commercial uses. However, the employment base is minor compared to the housing base" (p. 42). The plan also says the area should be "primarily residential with periodic small-scale commercial uses" (p. 65). The proposed U-MX-2x zone district would allow neighborhood-scale commercial uses or moderate density residential on the property, consistent with the context description. The proposed map amendment is compatible with both the official Neighborhood Center designation and possibly-intended Single Family Duplex designation.

### Area of Change / Area of Stability

As noted, the site is in an Area of Change. In general, "The goal for Areas of Change is to channel growth where it will be beneficial and can best improve access to jobs, housing and services with fewer and shorter auto trips" (p. 127). Blueprint Denver provides additional specific guidance for the West 38th Avenue Area of Change: "West 38th Avenue between Sheridan and Inca Street demonstrates redevelopment potential as a pedestrian shopping corridor interspersed with residential" (p. 138). The rezoning application is consistent with the Blueprint Denver Area of Change recommendations. Access to jobs, housing, and services can improve in the mixed use zone districts, and this site has access to multiple bus transit lines.

If, as described above, the subject property was intended to be in the Single Family Duplex area instead of the Neighborhood Center area, it is also likely it would have been designated an Area of Stability instead of an Area of Change. Again, as above, Area of Change is the official plan guidance, but looking at the Area of Stability recommendations can also be informative. According to the plan, "the goal for Areas of Stability is to identify and maintain the character of an area while accommodating some new development and redevelopment" (p. 120). The proposed U-MX-2x zone district would allow a mix of uses at a neighborhood scale, similar to what has historically been on the property. The proposed map amendment is consistent with the Blueprint Denver recommendations for both Areas of Stability and Areas of Change.

### **Street Classifications**



Both 37<sup>th</sup> Avenue and Mariposa Street are classified as Undesignated Local streets. Blueprint Denver states "the design features of local streets are influenced less by traffic volumes and are tailored more to providing local access. Mobility on local streets is typically incidental and involves relatively short trips at lower speeds to and from other streets" (p. 51). The proposed U-MX-2x zone district is intended for embedded commercial areas served by local streets, consistent with the street classifications of Blueprint Denver.

### **Highland Neighborhood Plan**

The Highland Neighborhood Plan was adopted in 1986. The plan includes general recommendations for the entire Highland neighborhood and more specific recommendations by subarea. General recommendations include to "promote infill development in vacant land or abandoned structures" (p. 6b), "increase neighborhood employment opportunities" (p. 6b), "encourage a mixture of residential types and costs as a part of new development" (p. 11), "promote development efforts in Highland" (p. 12), and "encourage a variety of residential mixed use projects" (p. 16). The plan also recommends that infill development "should be compatible in character and materials and provide appropriate buffering to the surrounding properties; proposed uses should be low traffic generators; proposed uses should not create parking, noise, or pollution problems; and examples of acceptable uses are senior citizen housing, mom and pop shops, and low density multi-family housing" (p. 14).

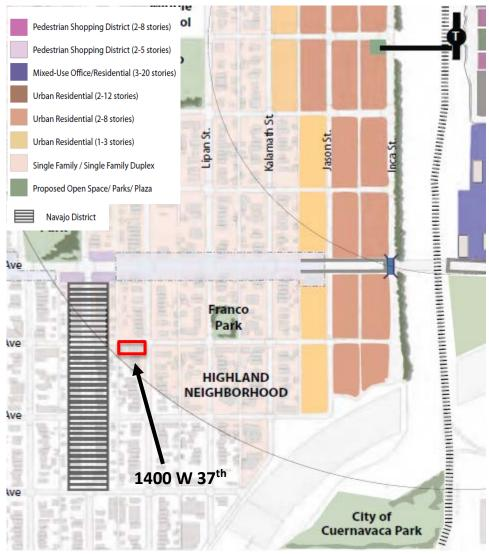
The plan includes recommendations for the area around 37<sup>th</sup> Ave. and Navajo St. to "reinforce and strengthen the W. 37<sup>th</sup> and Navajo retail area" and "encourage new compatible uses" (p. 23). The subject property also falls within Subarea 13 of the plan. Recommendations for Subarea 13 include to "improve and stabilize the residential areas," "encourage reuse of vacant or abandoned commercial structures," and "discourage further industrial and commercial encroachment" (p. 47).

The proposed U-MX-2x zone district would allow the redevelopment of a collapsed building with a mix of neighborhood scale commercial and residential uses. The U-MX-2x zone district is intended for commercial properties embedded in residential areas and includes protections to promote compatibility with surrounding development. Extending mixed-use zoning to the subject property would strengthen the adjacent 37<sup>th</sup> Ave. and Navajo St. commercial corridor. Allowing more intense development on the subject property may not contribute to stabilizing the residential neighborhood, but the proposed map amendment would not create further commercial encroachment as the property has historically had commercial uses. Overall, the proposed U-MX-2x zoning would encourage compatible development in the area, consistent with the recommendations of the Highland Neighborhood Plan.

### 41st and Fox Station Area Plan

The 41<sup>st</sup> and Fox Station Ara Plan was adopted in 2009. The subject property is at the very edge of the ½ mile-radius plan area around the station. The plan designates the property Single Family / Single Family Duplex. The plan states "these areas are expected to see reinvestment in the mix of housing types which includes small-lot, single-family houses with duplexes and townhomes in certain areas near major corridors" and "houses in these areas are less than three stories in height" (p. 16).

The proposed U-MX-2x zone district would allow residential development of two stories and up to 35 feet, but would also allow commercial and mixed-use development at the same scale. Given the subject property's historical commercial uses and location at the edge of the plan area and adjacent to the Navajo St. commercial corridor, the allowance of additional uses on the site is appropriate. The proposed map amendment is consistent with this and the other applicable adopted plans.



41st and Fox Station Area Plan

### 2. Uniformity of District Regulations and Restrictions

The proposed rezoning to U-MX-2x would result in the uniform application of zone district building form, use and design regulations.

### 3. Public Health, Safety and General Welfare

The proposed official map amendment furthers the public health, safety, and general welfare of the City primarily through implementation of the city's adopted land use plan with a zone district that better promotes pedestrian activity and a mix of uses. It will also facilitate the redevelopment of a site with a partially-collapsed building by allowing more uses.

### 4. Justifying Circumstance

The application identifies several changed or changing conditions as the Justifying Circumstance under DZC Section 12.4.10.8.A.4, "The land or its surrounding environs has changed or is changing to such a degree that it is in the public interest to encourage a redevelopment of the area or to recognize the changed character of the area." The Highland neighborhood has seen significant redevelopment in recent years and, as mentioned above, the subject property is about ½ mile from the new 41<sup>st</sup> and Fox transit station. In the more immediate area, there have been several new higher-density residential developments within the U-MX-3 zoning along Navajo St. to the west.

There have also been several recent redevelopments within the U-TU-B2 zone district of the subject property, including immediately to the north across 37<sup>th</sup> Ave., but all have been single-family or duplex developments consistent with the existing character of the area. Also, as described above, the previously existing commercial structure on the property has collapsed and the property has lost the ability to maintain a commercial use in an existing commercial building in the residential zone district. So, while the character of the surrounding residential area has not significantly changed, the broader area – including the Navajo St. commercial corridor – is changing, and the property itself has changed, such that it is in the public interest to facilitate a redevelopment through rezoning the property.

# 5. Consistency with Neighborhood Context Description, Zone District Purpose and Intent Statements

The requested U-MX-2x zone district is within the Urban Neighborhood Context. The neighborhood context generally consists of single-unit and two-unit residential uses with embedded small-scale multi-unit residential and commercial areas (DZC, Division 5.1). The current zone district, U-TU-B2, is also within the Urban Neighborhood Context. The neighborhood surrounding the subject property matches the description of the Urban Neighborhood Context and the proposed U-MX-2x zoning would allow development consistent with that description.

According to the zone district intent stated in the Denver Zoning Code, the U-MX-2x district "applies to small sites served primarily by local streets embedded within an existing or proposed neighborhood. These are typically one or two parcels and are limited to low scale building forms and low intensity uses" (DZC Section 5.2.3.2.B). The subject property is one parcel embedded in an existing neighborhood at the intersection of two local streets. The proposed U-MX-2x zoning would allow low-scale buildings and uses consistent with the purpose and intent of the zone district.

### **Attachments**

- 1. Application
- 2. HUNI letter
- 3. Public comment letters



# **REZONING GUIDE**

**Rezoning Application Page 1 of 3** 

# **Zone Map Amendment (Rezoning) - Application**

PROPERTY OWNER	RINFORMATION* CONTACT FOR APPLICATION
Property Owner Name	NAPS Const. Associates,LL
Address	1444 Wazee St. #100
City, State, Zip	Denver, CO 80202
Telephone	303.575.9130
Email	s2stann@aol.com

\*If More Than One Property Owner: All standard zone map amendment applications shall be initiated by all the owners of at least 51% of the total area of the zone lots

	R(S) REPRESENTATIVE**  OF CONTACT FOR APPLICATION
Representative Name	Paul J Stann
Address	1444 Wazee St. Suite #100
City, State, Zip	Denver, CO 80202
Telephone	303.888.0196
Email	s2stann@aol.com

<sup>\*\*</sup>Property owner shall provide a written letter authorizing the representative to act on his/her behalf.

subject to the rezoning application, or their representatives authorized in writing to do so. See page 3. Please attach Proof of Ownership acceptable to the Manager for each property owner signing the application, such as (a) Assessor's Record, (b) Warranty deed or deed of trust, or (c) Title policy or commitment dated no earlier than 60 days prior to application date.

If the owner is a corporate entity, proof of authorization for an individual to sign on behalf of the organization is required. This can include board resolutions authorizing the signer, bylaws, a Statement of Authority, or other legal documents as approved by the City Attorney's Office.

SUBJECT PROPERTY INFORMATION	
Location (address and/or boundary description):	1400,1404 and 1408 W 37th Ave
Assessor's Parcel Numbers:	2281-11-034 Alt. PIN 162871695
Area in Acres or Square Feet:	6,090 Sq. Ft.
Current Zone District(s):	U-TU-B2 DO-4 L-ZPIN
PROPOSAL	
Proposed Zone District:	U-MX-2X

Return completed form to rezoning@denvergov.org

Last updated: February 22, 2017

201 W. Colfax Ave., Dept. 205 Denver, CO 80202 720-865-2974 • rezoning@denvergov.org



# **REZONING GUIDE**

Rezoning Application Page 2 of 3

REVIEW CRITERIA	
	Consistency with Adopted Plans: The proposed official map amendment is consistent with the City's adopted plans, or the proposed rezoning is necessary to provide land for a community need that was not anticipated at the time of adoption of the City's Plan.
General Review Criteria: The proposal must comply with all of the	Please provide an attachment describing relevant adopted plans and how proposed map amendment is consistent with those plan recommendations; or, describe how the map amendment is necessary to provide for an unanticipated community need.
general review criteria DZC Sec. 12.4.10.7	✓ Uniformity of District Regulations and Restrictions: The proposed official map amendment results in regulations and restrictions that are uniform for each kind of building throughout each district having the same classification and bearing the same symbol or designation on the official map, but the regulations in one district may differ from those in other districts.
	Public Health, Safety and General Welfare: The proposed official map amendment furthers the public health, safety, and general welfare of the City.
Additional Review Criteria for Non-Legislative Rezonings: The proposal must comply with both of the additional review criteria  DZC Sec. 12.4.10.8	Justifying Circumstances - One of the following circumstances exists:  The existing zoning of the land was the result of an error. The existing zoning of the land was based on a mistake of fact. The existing zoning of the land failed to take into account the constraints on development created by the natural characteristics of the land, including, but not limited to, steep slopes, floodplain, unstable soils, and inadequate drainage.  ✓ The land or its surroundings has changed or is changing to such a degree that it is in the public interest to encourage a redevelopment of the area to recognize the changed character of the area.  It is in the public interest to encourage a departure from the existing zoning through application of supplemental zoning regulations that are consistent with the intent and purpose of, and meet the specific criteria stated in, Article 9, Division 9.4 (Overlay Zone Districts), of this Code.  Please provide an attachment describing the justifying circumstance.  ✓ The proposed official map amendment is consistent with the description of the applicable neighborhood context, and with the stated purpose and intent of the proposed Zone District.
	Please provide an attachment describing how the above criterion is met.
REQUIRED ATTACH	MENTS
1	ng required attachments are submitted with this application:
✓ Legal Description (re ✓ Proof of Ownership ✓ Review Criteria	equired to be attached in Microsoft Word document format) Document(s)
ADDITIONAL ATTA	CHMENTS
Please identify any additi	ional attachments provided with this application:
Written Authorization	on to Represent Property Owner(s) ation to Sign on Behalf of a Corporate Entity
Please list any additional	
	S. t completed form to rezoning@denvergov.or

Last updated: February 22, 2017

Return completed form to rezoning@denvergov.org

720-865-2974 • rezoning@denvergov.org



# **REZONING GUIDE**

Rezoning Application Page 3 of 3

# PROPERTY OWNER OR PROPERTY OWNER(S) REPRESENTATIVE CERTIFICATION/PETITION

We, the undersigned represent that we are the owners of the property described opposite our names, or have the authorization to sign on behalf of the owner as evidenced by a Power of Attorney or other authorization attached, and that we do hereby request initiation of this application. I hereby certify that, to the best of my knowledge and belief, all information supplied with this application is true and accurate. I understand that without such owner consent, the requested official map amendment action cannot lawfully be accomplished.

Property Address City, State, Zip Phone Email	Property Owner In- terest % of the Area of the Zone Lots to Be Rezoned	Please sign below as an indication of your consent to the above certification state- ment	Date	Indicate the type of owner- ship documen- tation provided: (A) Assessor's record, (B) war- ranty deed or deed of trust, (C) title policy or commitment, or (D) other as approved	Has the owner au- thorized a represen- tative in writing? (YES/NO)
123 Sesame Street Denver, CO 80202 (303) 555-5555 sample@sample.gov	100%	John Olan Smith Jasie O. Smith	01/01/12	(A)	YES
1400,1404,1408 W 37TH AVE. DENVER, CO 80211 s2stann@aol.com 303.888.0196	100%	PAUL J. STANN	11/22/16	(A)	YES
	City, State, Zip Phone Email  123 Sesame Street Denver, CO 80202 (303) 555-5555 sample@sample.gov  1400,1404,1408 W 37TH AVE. DENVER, CO 80211 s2stann@aol.com	Property Address City, State, Zip Phone Email  123 Sesame Street Denver, CO 80202 (303) 555-5555 sample@sample.gov  1400,1404,1408 W 37TH AVE. DENVER, CO 80211 s2stann@aol.com	Property Address City, State, Zip Phone Email  Owner Interest % of the Area of the Zone Lots to Be Rezoned  123 Sesame Street Denver, CO 80202 (303) 555-5555 sample@sample.gov  Owner Interest % of the Area of the Zone Lots to Be Rezoned  Please sign below as an indication of your consent to the above certification statement  I 123 Sesame Street Denver, CO 80202  Owner Interest % of the Area of the Zone Lots to Be Rezoned  I 100%  John Alan Smith Jusie O. Smith	Property Address City, State, Zip Phone Email  Owner Interest % of the Area of the Zone Lots to Be Rezoned  Please sign below as an indication of your consent to the above certification statement  Date  Please sign below as an indication of your consent to the above certification statement  Date  Owner Interest % of the Area of the Zone Lots to Be Rezoned  Please sign below as an indication of your consent to the above certification statement  Date  Owner Interest % of the Area of the Zone Lots to Be Rezoned  Date  Owner Interest % of the Area of the Zone Lots to Be Rezoned  Date  Owner Interest % of the Area of the Zone Lots to Be Rezoned  Date  Owner Interest % of the Area of the Zone Lots to Be Rezoned  Date	Property Address City, State, Zip Phone Email  Property Owner Interest % of the Area of the Zone Lots to Be Rezoned  Peroperty Owner Interest % of the Area of the Zone Lots to Be Rezoned  Please sign below as an indication of your consent to the above certification statement  Date  Date  Date  Date  Date  Date  Date  Date  Date  Type of owner-ship documentation provided: (A) Assessor's record, (B) warranty deed or deed of trust, (C) title policy or commitment, or (D) other as approved  123 Sesame Street Denver, CO 80202 (303) 555-5555 sample@sample.gov  100%  John Alon Smith Jesie Q. Smith  U/22/16  (A)  (A)  (A)  (A)  (A)  (A)  (A)  (A

Last updated: February 22, 2017

Return completed form to rezoning@denvergov.org

201 W. Colfax Ave., Dept. 205

Denver, CO 80202

720-865-2974 • rezoning@denvergov.org

### **Legal Description**

LOTS 29 & 30, BLOCK 68, VIADUCT ADDITION, SITUATE IN THE NE ½ OF SECTION 28, T.3.S., R.68.W. OF THE SIXTH P.M., CITY & COUNTY OF DENVER, STATE OF COLORADO, CONTAINING AN AREA OF 6,095 SQ. T., +/-.

Find Denver Property	
Real Estate  Business Personal Property  Note: Enter parcel/schedule numbers without dashes  0228111034000	Search Q
1 result is available, use up and down arrow keys to navigate.	
Advanced Search	

### Results

Address	Schedule/Parcel#	Owner	Co-Owner	Year	Assessed Value	Actual Value	Property Type
							COMMEDIAL MISC IMPROVEMENTS
1400 W 37TH AVE	0228111034000	NAPS CONSTRUCTION ASSOCIATES		2016	\$104,570	\$632,800	COMMERCIAL - MISC IMPROVEMENTS

# PNM PARTNERS HOLDING COMPANY, LLC 1444 Wazee Street, Suite 100

Denver, Colorado Phone: 303.888.0196

S2stann@aol.com

February 1, 2017

SUBJECT: PROPERTY OWNER REPRESENTATIVE WRITTEN AUTHORIZATION

To Whom It May Concern:

PNM Partners Holding Company, LLC, the managing member of NAPS Construction Associates, LLC, the Owner of 1400 W 37<sup>th</sup> Avenue hereby gives Paul J Stann written authorization to act on their behalf in regards to the Zone Map Amendment (Rezoning) process for:

1400 W 37th Avenue

Denver, Colorado 80211

Paul J Stann/PNM Partners Holding Company, LLC

Managing Member – Property Owner

2016I-00117 Revised April 17, 2017

### **OPERATING AGREEMENT**

OF

NAPS Construction Associates, LLC a Colorado Limited Liability Company

INTERESTS IN THE COMPANY HAVE NOT BEEN REGISTERED OR QUALIFIED UNDER ANY FEDERAL OR STATE SECURITIES LAWS. THE INTERESTS ARE SUBJECT TO RESTRICTIONS ON TRANSFER AND MAY NOT BE TRANSFERRED EXCEPT AS PERMITTED BY THIS OPERATING AGREEMENT AND FEDERAL AND STATE SECURITIES LAWS PURSUANT TO REGISTRATION OR EXEMPTION THEREFROM. INTEREST HOLDERS SHOULD BE AWARE THAT THEY MAY BE REQUIRED TO BEAR THE FINANCIAL RISKS OF THIS INVESTMENT FOR AN INDEFINITE PERIOD OF TIME.

20161-00117

accordance with the Code, the Regulations and applicable law; provided, however, that such modifications and adjustments shall not materially alter the economic agreement between or among the Interest Holders.

- and on behalf of the Company returns for all Federal, state, or local income, property, sales, use, withholding, and other taxes, (b) pay the amount of assessments, dues, fees, and taxes due from the Company with respect to the conduct of its business activities, (c) appeal from any adverse determinations made by a Government Agency with respect to such taxes, and (d) make all elections for Federal and state income tax purposes, including, but not limited to, in the case of any transfer of all or any part of Interests or upon the admission of Interest Holders, elections under Code Sections 734, 743, and 754 to adjust the basis of the assets of the Company.
- (C) <u>No Interest Holder Authority to Bind</u>. Unless authorized to do so by this Agreement or by the Manager, no Interest Holder, employee, or agent of the Company shall have any power or authority to bind the Company in any way, to pledge its credit or to render it liable for any purpose.
- (D) <u>Manner of Acting</u>. In the event that more than two Managers are acting, the concurrence and joinder of at least a majority of Persons acting as Managers shall be required. At any time at which only two Managers are acting, the unanimous consent of both Managers shall be required.
- (1) Notwithstanding the foregoing, the Managers may adopt resolutions to govern their activities and the manner in which the Managers perform their duties to the Company, and nothing contained herein shall prohibit the Managers (if more than one) from unanimously agreeing, in writing, to allocate decision-making authority between themselves and agreeing that one of them, acting alone, may make certain decisions and execute certain documents on behalf of the Company as specified in such writing.
- (2) Subject to the consent requirements and other limitations and restrictions set forth in this Agreement, any document or instrument may be executed and delivered on behalf of the Company by any Manager, and no other signature shall be required for any such instrument to bind the Company; provided, however, all checks, drafts, notes and other negotiable instruments, mortgages or deeds of trust, security agreements, and financing statements will require the signatures of any two Managers.

## 7.2 Number, Tenure, Election and Qualifications of Managers.

- (A) <u>Number</u>. The Company shall have three Managers. The initial Manager shall be PNM Partners Holding Company, LLC. The other managers are Nick Stann and Miriam Mascarenaz.
- (B) <u>Tenure</u>. The initial Manager shall hold office until such Manager's death, resignation, or removal. Thereafter, a Manager elected by the Members shall hold office until such Manager's dissolution, death, resignation, or removal.

### CERTIFICATE

The undersigned members hereby agree, acknowledge and certify that the foregoing Agreement constitutes the Operating Agreement of NAPS Construction Associates, LLC adopted by the Members effective as of the Effective Date.

Members:

PNM Partners Holding Company, LLC

Paul J Stann/Managing Member

Nick C Stann

Miriam Mascarenaz

LIJ MWOVE

Catherine Marottoli

Nick DeBlasio

### ACCEPTANCE

The undersigned hereby acknowledges and certifies that he has read and understands the foregoing Operating Agreement of NAPS Construction Associates, LLC and agrees without exception to be bound by its terms.

Manager:

PNM Partners Holding Company, LLC

Paul J Stann/Managing Member

## EXHIBIT A

### Schedule of Interest Holders

MEMBER	INITIAL CAPITAL CONTRIBUTION	PERCENTAGE INTEREST
PNM Partners Holding Company, LLC 1444 Wazee Street, #100 Denver, CO 80202  Nick Stann 15611 Richmond Street Southgate, Michigan 48195	\$51.00 \$46.00	51%
Miriam Mascarenaz 1070 Zinnia Street Golden, CO 80401	\$2.00	2%
Nick DeBlasio 15601 Richmond Street 15441 Southgate, Michigan  * Mich DE Blasw	\$0.50	.50%
Catherine Marottoli 1401 Wewatta Street, 608 Denver, CO 80202	\$0.50	.50%
TOTAL	\$100.00	100%

2016I-00117 Revised April 17, 2017



For this Record...
Filing history and
documents
Trade names
Get a certificate of good
standing
File a form
Subscribe to email
notification
Unsubscribe from email
notification

Business Home Business Information Business Search

FAQs, Glossary and Information

### **Summary**

Details			
Name	NAPS Construction A	Associates, LLC	
Status	Good Standing	Formation date	06/28/2011
ID number	20111367243	Form	Limited Liability Company
Periodic report month	June	Jurisdiction	Colorado
Principal office street address		#100, Denver, CO 8020	02, United States
Principal office mailing address	n/a		

Registered Agent	
Name	PNM Partners Holding Company, LLC
Street address	1444 Wazee Street, Suite #100, Denver, CO 80202, United States
Mailing address	n/a

Filing history and documents

Trade names

Get a certificate of good standing

Get certified copies of documents

File a form

Set up secure business filing

Subscribe to email notification

Unsubscribe from email notification

Back

Terms & conditions | Browser compatibility

# OFFICE OF THE SECRETARY OF STATE OF THE STATE OF COLORADO

# CERTIFICATE OF FACT OF GOOD STANDING

I, Wayne W. Williams, as the Secretary of State of the State of Colorado, hereby certify that, according to the records of this office,

NAPS Construction Associates, LLC

### is a

### Limited Liability Company

formed or registered on 06/28/2011 under the law of Colorado, has complied with all applicable requirements of this office, and is in good standing with this office. This entity has been assigned entity identification number 20111367243.

This certificate reflects facts established or disclosed by documents delivered to this office on paper through 02/14/2017 that have been posted, and by documents delivered to this office electronically through 02/15/2017 @ 11:41:54.

I have affixed hereto the Great Seal of the State of Colorado and duly generated, executed, and issued this official certificate at Denver, Colorado on 02/15/2017 @ 11:41:54 in accordance with applicable law. This certificate is assigned Confirmation Number 10078824 .



Secretary of State of the State of Colorado

Notice: A certificate issued electronically from the Colorado Secretary of State's Web site is fully and immediately valid and effective. However, as an option, the issuance and validity of a certificate obtained electronically may be established by visiting the Validate a Certificate page of the Secretary of State's Web site, http://www.sos.state.co.us/biz/CertificateSearchCriteria.do entering the certificate's confirmation number displayed on the certificate, and following the instructions displayed. Confirming the issuance of a certificate is merely optional and is not necessary to the valid and effective issuance of a certificate. For more information, visit our Web site, http://www.sos.state.co.us/click "Businesses, trademarks, trade names" and select "Frequently Asked Questions."

2016I-00117 Revised April 17, 2017



TO:

Scott Robinson, Senior City Planner

720-865-2833

Scott.robinson@denvergov.org

FROM:

Buddy Poppitt Hangar 41, LLC 825 Santa Fe Drive Denver, CO 80238

DATE:

April 3, 2017

RE:

Official Map Amendment Comments - Application # 2016|-00117

Address: 1400, 1404, 1408 W 37th Ave.

Overview: The existing building at 1400, 1404, and 1408 has collapsed and must be demolished. The property type's last use was mixed use / commercial / restaurant. The current zoning for the property is U-TU-B2 (4,500 sq ft minimum zone lot size, 2 = Row House building form allowed on certain corner lots). This zoning allows for 2.5 stories and with a max height of 30'.



## I Consistency with adopted plans:

- 1.1 The proposed map amendment will support the vision of Blueprint Denver:
  - Blueprint Denver designates the site as being within an 'Area of Change'. This designation implies a widespread agreement that development or redevelopment would prove beneficial. The existing zoning, U-TU-B2, only allows for 'Urban House', 'Detached Acc. Dwelling Unit', 'Duplex', 'Tandem House' and 'Row House' building forms, the last being subject to limitations. Therefore, the current zoning does not offer opportunity for increasing the density of the site and thus does not incentivize development. Conversely the proposed zoning, U-MX-2x, will permit measured densification by allowing the 'General' building form and accordingly will incentivize development. That said, the proposed zoning will not breach any present height restrictions. Summarily, U-MX-2x zoning is far more likely to fulfill Blueprint Denver's stated aim to "increase economic activity in the area" and "provide the stimulus to redevelop" without dramatically altering the form of the neighborhood. It ought also to be acknowledged that incentivizing development on this site is particularly pressing due to the existence of a blighted structure which persistently detracts from the neighborhood's appeal and safety.
  - Blueprint Denver goes on to state that within an 'Area of Change' a "high priority will be providing housing opportunities for existing residents." Due to the same respective building form allowances detailed above, the proposed zoning is far more likely to result in an affordable, diversified neighborhood housing stock. Whereas the current zoning only allows for new and thus more expensive versions of the same types of housing already plentiful in the neighborhood, the potential for introducing different types of housing associated with the 'General' building form would better align with Blueprint Denver's intention to "be careful to encourage the retention of low-income residents" and foster "aggressive housing programs...to ensure that these become wonderful neighborhoods for all, not just for the fortunate few."
  - Blueprint Denver additionally regards the site as being within a 'Neighborhood Center'. By definition, such centers comprise a mix of land uses including those for "convenience shopping, personal services and restaurants" along with "offices that serve nearby residents." The current zoning permits none of these uses, only housing. The proposed zoning will enable any of these uses as well as housing.
  - 1.2 The proposed map amendment will support the vision of the Denver Comprehensive Plan 2000:
    - The adjustability of the 'General' building form under U-MX-2x will best enable "housing opportunities in a range of types and prices [to] address the needs of people of diverse incomes, household sizes, ages and lifestyles."
    - The build-to requirements of U-MX-2x zoning will mitigate curb cuts, safeguarding the sidewalk as an uninterrupted pedestrian path in the



neighborhood center, where the Denver Comprehensive Plan 2000 asserts "pedestrian access is particularly important."

- Unlike U-TU-2B, U-MX-2x zoning will license certain commercial uses, reflecting the Denver Comprehensive 2000 Plan's conclusion that "families find advantage in neighborhoods with retail and services close to home."
- 1.3 The proposed map amendment will support the vision of the 41st and Fox Station Area Plan:
  - In the same manner described prior with respect to Blueprint Denver, the proposed map amendment will contribute to the 41<sup>st</sup> and Fox Station Area Plan's stated goal of adding more housing to the neighborhood and diversifying the available types of housing by opening the possibility of developing sensibly dense residential structures via the 'General' building form rather than proliferate exclusively the sparse and overabundant types of residences demanded under current zoning.
  - Likewise, the admittance of the 'General' building form will further the 41<sup>st</sup> and Fox Station Area Plan's adherence to 'Transit Oriented Development Principals' of "creating a dense mix of uses within walking distance of transit stations" by facilitating reasonable increases in density.
  - Nonetheless, the proposed zoning maintains extant height limitations thereby protecting the neighborhood's moderate massing and preserving its "distinct identity" in the spirit of place-making.
  - Contrary to the present zoning, the proposed zoning requires a build-to ratio of 70%, effectively reducing curb cuts and securing the "continuity of sidewalk" per the 41<sup>st</sup> and Fox Station Area Plan's expressed preference for cohesive pedestrian networks.
- 1.4 The proposed map amendment will support the vision of the Highland Neighborhood Plan:
  - The height restrictions of U-MX-2x zoning are nearly identical to those of U-TU-2B zoning and respect the suggestion made by the Highland Neighborhood Plan for the structures in the region to remain approximately two stories.
  - The 'General' building form granted under U-MX-2x zoning will incentive developers to construct new housing, alleviating the problem of disproportionately deteriorating housing in the Highlands, called out by the Highland Neighborhood Plan as being "most severe on the eastern edge near I-25", in other words precisely where the site in question is located.
  - U-MX-2x zoning accepts some commercial uses as well, making feasible the satisfaction of the Highland Neighborhood Plan's recommendation to "landscape and improve commercial facades along both sides of the street between Quivas and Lipan Street."



## II Uniformity of District Regulations and Restrictions:

- 2.1 The proposed map amendment will result in the uniform application of zone district building form, use and design regulations:
  - The existing building use is Mixed Use / Commercial / Restaurant. Instead of perpetuating a discrepancy between zoning and the built reality, the uniformity of district regulations and restrictions will be improved by amending the site's zoning to U-MX-2x.
  - Immediately across 38th Ave to the north, small lots of U-MX-2x zoning are sporadically distributed within the surrounding U-TU-C zoning to provide residents with accessible goods and services and ease the "transition between commercial development and adjacent residential neighborhoods." For the sake of uniformity within the district, similar small lots of U-MX-2x should also be used to ease the transition between the commercial development along 38th Ave and the adjacent residential neighborhoods to the south.
  - The zoning of the blocks immediately northwest steps in a diagonal pattern from U-MS-3 to U-MX-3. Rather than jump from U-MX-3 directly to U-TU-B2, uniformity of regulation will be enhanced by continuing the gradient with an intermediary lot of the proposed U-MX-2x zoning.

## III Public Health, Safety and General Welfare:

- 3.1 The proposed map amendment will further the public health, safety, and general welfare of the City primarily through implementation of the City's adopted land use plans:
  - In contrast to the building forms allowed by current zoning, none of which have build-to requirements, the proposed map amendment will advance the public health, safety and general welfare of the city by requiring a build-to ratio of 70% thereby preventing curb cuts. As a result, the zone region's sidewalks will remain uninterrupted, minimizing any risk of vehicle and pedestrian collisions while promoting the fitness and mental health attained by walking.
  - By cultivating modestly increased density via the 'General' building form, the
    proposed map amendment will raise the number of eyes on the street, giving the
    community the necessary means to police itself efficiently.
  - As the proposed map amendment will not alter present height limitations, it will continue to protect resident's access to natural sunlight and freely circulating air.



## IV Justifying Circumstances:

Of the Justifying Circumstances identified in section 12.4.10.8.A of the Denver Zoning Code, the most applicable is clause 4, which reads: "The land or its surrounding environs has changed or is changing to such a degree that it is in the public interest to encourage a redevelopment of the area or to recognize the changed character of the area."

- 4.1 The proposed map amendment will recognize the changed character of the area:
  - Blueprint Denver identifies the site and contiguous blocks as an 'Area of Change'.
  - 38<sup>th</sup> Avenue, only one block to the north of the site under consideration, has become a hub of rapidly proceeding redevelopment. For instance, two new retail structures were completed in 2016 on the single block between Kalamath and Lipan.
  - Only a few blocks south at the intersection of 32<sup>nd</sup> and Pecos the Avanti development opened in 2015 has proven a major attractor for young and relatively affluent patrons.
  - Both the Edge Gallery and Next Gallery, long established in the Navajo Arts
    District merely one block westward, have been forced to depart their premises
    in recent months due to steadily increasing rents.
- 4.2 The proposed map amendment will act in the public interest to encourage a redevelopment of the area:
  - Such pressures from all directions lend newfound urgency to the need for a
    diversified and densified housing stock in the area, ideally to be made available
    before rising rents force the "existing residents" explicitly prioritized by Blueprint
    Denver to vacate the neighborhood entirely. The 'General' building form under
    U-MX-2x zoning will empower the development of diverse and densified
    housing types.
  - The flexibility of the 'General' building form under U-MX-2x zoning will equip the community with the ability to adapt to the changed and changing circumstances more dynamically than the current, restrictive zoning.



## V Consistency with the Neighborhood Context:

The requested zone district is within the 'Urban Neighborhood Context' (section 5.1.1 of the Denver Zoning Code) which is "primarily characterized by single-unit and two-unit residential uses. Multi-unit residential uses are located along local streets, residential and mixed use arterials, and main streets. Commercial uses are primarily located along mixed use arterial or main streets but may be located at or between intersections of local streets."

- 5.1 The proposed map amendment will be consistent with the circulation patterns of the 'Urban Neighborhood Context':
  - The requested zoning, U-MX-2x, applies to small sites served primarily by local streets embedded within an existing or proposed neighborhood.
- 3.2 The proposed map amendment will be consistent with the definition of 'mobility' within the 'Urban Neighborhood Context':
  - U-Mx-2x zone districts create pedestrian-oriented streetscapes by leveraging setbacks which require buildings to be pulled up to the street with parking at the side or rear of the building and build-to ratios that preclude curb-cuts, leading to "a balance of pedestrian, bicycle and vehicle reliance with greater access to the multi-modal transportation system."
- 3.3 The proposed map amendment will be consistent with the massing of the 'Urban Neighborhood Context':
  - Sites zoned U-MX-2x are typically one or two parcels and are limited to low scale building forms and low intensity uses.
  - U-MX-2x height restrictions will be less than the adjoining property to the west across the alley, zoned U-MX-3, and equivalent to the properties across Mariposa to the east.

Thank you for considering this revised submittal. If you have any queries or concerns, please feel free to contact me at (303) 877-5621.

Respectfully,

Buddy Poppitt, Principal Hangar 41

## **Highland United Neighbors, Inc.**

P.O. Box 11235, Denver, Colorado 80211

### PLANNING AND COMMUNITY DEVELOPMENT COMMITTEE

Authorized by the Board of Directors to represent HUNI in all zoning and planning matters.

August 30, 2017

Scott Robinson
Senior City Planner
City and County of Denver
Community Planning and Development
201 West Colfax Avenue
Denver, CO 80202

Re: 1400, 1404, and 1408 West 37<sup>th</sup> Avenue

Proposed Rezoning from U-TU-B2 to U-MX-2x

Dear Mr. Robinson:

The Planning and Community Development (PCD) Committee of Highland United Neighbors, Inc. (HUNI), has met with the Applicant on several occasions, most recently on August 8, 2017, to review their request for rezoning from U-TU-B2 to U-MX-2x. After negotiating a compromise on a number of issues, this committee voted 5-0 via an email vote between August 22<sup>nd</sup> and August 29<sup>th</sup>, 2017, to recommend approval to the Planning Board, subject to a number of conditions outlined below.

The PCD Committee is authorized by the HUNI Board of Directors to represent HUNI in all zoning, land use, and planning matters, including Landmark issues. Membership in HUNI is open to all residents and businesses in the Highland Neighborhood, which is bounded by West 38<sup>th</sup> Avenue, Federal Boulevard, Speer Boulevard, and Interstate 25. There are approximately 7000 households within the HUNI boundaries and roughly 300 paying members of HUNI. 3-6 mailings go out per year to these households and email newsletters are sent out twice a month to those who have opted in. These emails and many of the mailings contain information regarding notices of meetings with detailed agendas. There were approximately 20 people in attendance at each of our meetings.

This property has had an unusual and unique history during the process of requesting rezoning. The property had a commercial structure on it for many years, with the primary use being a bar. The 1956 zoning classified it as R2, and the commercial building apparently operated with a Business Structure Use Exception. The new zoning code in 2010 changed the R2 zoning to U-TU-B2, which did not allow commercial uses. New owners in 2015 proposed to change the zoning to U-MX-2x to recognize a new use as a restaurant, bar, and bakery. During renovations, the building collapsed. The rezoning application was open at that time, and the owners sold the property to Paul Stann. Mr. Stann proposed to continue with the rezoning, but desired to change the actual use to new for-sale residential units. The initial design shared with our committee showed an apparently 3-story building with roof decks above. This design utilized a mezzanine level which this committee did not believe met the requirements of a mezzanine as defined in the Denver Zoning Code.

Through negotiations, this committee has agreed to support this rezoning based on the following conditions:

- 1. Limit height to two "real" stories and 25 feet. Rooftop decks and minimal roof access structures would be allowed.
- 2. Eliminate the use of a mezzanine.
- 3. Limit number of units to five (5)
- 4. Design the building in an "L" shape with greater frontage along Mariposa to effectively block all views into the "auto court". At least one unit must front on Mariposa and include a usable front porch facing Mariposa.
- 5. Provide proper street trees that, when mature, will provide a good street canopy.
- 6. Fenestration should respond to the traditional vertical proportions of those found in historic homes and commercial buildings in Highland; no horizontal "slot" windows.
- 7. Materials should relate to the traditional materials found in Highland; no trendy cedar siding that will deteriorate quickly in our climate or corrugated steel panels.

The following items must be memorialized in a recorded deed restriction:

- 1. Height limit in stories and feet.
- 2. No mezzanine level.
- 3. Limit on number of units.
- 4. Limit to residential use only.
- 5. Maximizing street frontage along Mariposa, including at least one front porch integrated with the unit entry.

The applicant's plans submitted to HUNI on August 8, 2017, follow most of the conditions listed above. The committee did request that the entry and porch for the Mariposa-facing unit be reworked to integrate both into a single element, and that more brick be shown on the Mariposa frontage. Subject to those being accomplished, we support this rezoning.

We do need to point out that this is a unique situation due to the unanticipated loss of the historic building.

Should you have any questions on our position, please do not hesitate to contact us. Thank you for this opportunity to offer our opinion.

Sincerely,

HIGHLAND UNITED NEIGHBORS, INC.

Tunoty Closes

Timothy C. Boers, AIA

Chair, Planning and Community Development Committee

Cc: HUNI Board President

**Applicant** 

Committee Members

Councilman Rafael Espinoza

Councilwoman Debbie Ortega Councilwoman Robin Kniech

Steve Charbonneau

(23)

NEIGUBO	RHOOD RESIDENT ADDRESS: 3507 OSaige St Donner, CO Roll
RE:	OFFICIAL MAP AMENDMENT APPLICATION #20161-0017 1400, 1404; 1408/W/37 <sup>TH</sup> Avenue Profin: U-TU-82, DO-4 To: U-MX-2x
ATTN:	Mr. Scott-Robinson/Case Manager Scott-robinson@denvergov.org
The above councilpers	reference application has been referred to the interested City agencies and the district on for consideration and approval.
emi, This m Community nake a pres	g:Board Hearing fonthis application has been scheduled for Wednesday, June 7, 2017 at 3:00 eeting will be field in the City and County Building at 1437 Bannock Street, Parr-Widener Room, Room #389. Applicants are required to appear at the hearing and may choose to sentation to the Planning Board.
ommunity nake a pres am a reside upport this bove or rea ell Phone N mail Addres	Room, Room #389. Applicants are required to appear at the hearing and may choose to
am a resident properties of the community of the communit	Room, Room #389. Applicants are required to appear at the hearing and may choose to centation to the Planning Board.  ent of the immediate neighborhood, have reviewed their ezoning application and fully re-zoning effort for the respective property. You may contact me at the addressed listed and me in one of the following manners.  lumber: 252-213-9496 ss; alice (Chromotic, 474)
Community make a president a resident a president population of the community of the commun	Room, Room #389. Applicants are required to appear at the hearing and may choose to centation to the Planning Board.  ent of the immediate neighborhood, have reviewed their ezoning application and fully re-zoning effort for the respective property. You may contact me at the addressed listed and me in one of the following manners.  lumber: 252-273-9996  ss: alcel of Chromotic, fine and the property of the content of the with you.
Community make a president a resident a president population of the community of the commun	Room, Room #389. Applicants are required to appear at the hearing and may choose to sentation to the Planning Board.  ent of the immediate neighborhood, have reviewed their ezoning application and fully re-zoning effort for the respective property. You may contact me at the addressed listed ich me in one of the following manners.  John School Chronicatic Services of the services
Community make a president a resident a president population of the community of the commun	Room, Room #389. Applicants are required to appear at the hearing and may choose to sentation to the Planning Board.  ent of the immediate neighborhood, have reviewed their ezoning application and fully re-zoning effort for the respective property. You may contact me at the addressed listed ich me in one of the following manners.  John School Chronicatic Services of the services

E1/17.	WEIGHBONHOOD RESIDENT ADDRESS: 3507 OSAVE SH	RE) OFFICIAL MAP AMENDMENT APPLICATION #20161-0017 1-001, 1-004, 1-4018-19-37 <sup>14</sup> Albenue From: U-111-182, DO-4 To: U-MX-2X	ATTN: Mr. Scott.Robinson/Case Manager Scott.robinson@denvergov.org	The above reference application has been referred to the interested City agencies and the district councilperson for consideration and approval.	The Planning Board Hearing for this application has been scheduled for Wednesday, June 7, 2017 at 3:00 PM. This meeting will be held in the Cify and County Building at 1437 Bannock Street, Part-Widerer Community, Room, Room #383. Applicants are required to appear at the heading and may choose to make a presentation to the Planning Board.	lam a resident of the immediate neighborhood, have reviewed the reconing application and fully support this re-zoning effort for the respective property. You may contact me at the addressed listed above or reach me in one of the following manners.  Reil Phone Number:  Endl Phone Number:  Email Address:  Sand O Chromoetiz Immedia for Chromoetiz Immedia for the formal phone any further questions or concerns, I would be happy to dispuss them with you.	NEIGHBORHOOD RESIDNET NAME: San out Toward I'mo III. (Printed Name)	
go king dig bilig or gain de	_							
man dan berden ja dan medilebendi kal gaji tamban pin ja falli biri biri tir ter darih menjalah manari kajiri terbir darih menjalah penjalah pinjal pajalah pelalah menuntuk tersepasah pinjal melanduk kaji								
per many of prift or drift and common equivalentation of the common price of the commo								
glimber, date, il you proposed a glorist, della filministica.  Supple The Street, il plants and the filministica.  Supple The Street, il plants and the filministica.  Supple The Street, il plants and the filministica.  Supple Street, il plants and the supple street, and the	-							216
pt to demake upth 4 (papelupus op imme to the district,  grading of the first papelupus op imme to the district,  grading by the first papelupus op imme to the district papelup								
Manageria de proposa de para especiales por especiales por especiales de la companya del companya de la companya de la companya del companya de la companya del la companya del la companya de la companya del la companya de la compan								
Jungs (and Veryaline Spatiane and Artificial St. 188)  India state of the Control					а сонаучастай финар <sup>ия</sup> «Р			
Same made in come of Physics an extens of other in column does not a first the other than the forest description does not a first the other than the forest description of the column of the column of								
		در د						
Proceedings of the Control of the Co								

5/22/17, 2:16 PN

NEIGHBORHOO	DENVER Colorado 80211	
RE:	OFFICIAL MAP AMENDMENT APPLICATION #20161-0017 1400, 1404, 1408 W 37™ Avenue From: U-TU-B2, DO-4 To: U-MX-2x	
ATTN:	Mr. Scott Robinson/Case Manager Scott.robinson@denvergov.org	
The above reference application has been referred to the Interested City agencies and the district councilperson for consideration and approval.		
PM. This meet Community Ro	oard Hearing for this application has been scheduled for Wednesday, June 7, 2017 at 3:00 ing will be held in the City and County Building at 1437 Bannock Street, Parr-Widener om, Room #389. Applicants are required to appear at the hearing and may choose to tation to the Planning Board.	
support this re above or reach Cell Phone Nur	of the immediate neighborhood, have reviewed the rezoning application and fully zoning effort for the respective property. You may contact me at the addressed listed me in one of the following manners.  The state of the following man	
NEIGHBORHO	OD RESIDNET NAME: Roberta CAMAcho (Printed Name)  Loberta Camacho (Signature)	

DATE: 5-17-17

NEIGHBORHOO	Denver Co 80011	
RE:	OFFICIAL MAP AMENDMENT APPLICATION #20161-0017 1400, 1404, 1408 W 37™ Avenue From: U-TU-B2, DO-4 To: U-MX-2x	
ATTN:	Mr. Scott Robinson/Case Manager Scott.robinson@denvergov.org	
	rence application has been referred to the Interested City agencies and the district or consideration and approval.	
PM. This meeti Community Roo	pard Hearing for this application has been scheduled for Wednesday, June 7, 2017 at 3:00 ng will be held in the City and County Building at 1437 Bannock Street, Parr-Widener om, Room #389. Applicants are required to appear at the hearing and may choose to ation to the Planning Board.	
I am a resident of the immediate neighborhood, have reviewed the rezoning application and fully support this re-zoning effort for the respective property. You may contact me at the addressed listed above or reach me in one of the following manners.  Cell Phone Number: 303-458-8500  Email Address: 0065000 COM  If you have any further questions or concerns, I would be happy to discuss them with you.		
NEIGHBORHOO	D RESIDNET NAME: John Quhtera (Printed Name)	

DATE: 5/21/2017

NEIGHBORHO	DO RESIDENT ADDRESS: 300   Man poss Sta
RE:	OFFICIAL MAP AMENDMENT APPLICATION #20161-0017 1400, 1404, 1408 W 37™ Avenue From: U-TU-B2, DO-4 To: U-MX-2x
ATTN:	Mr. Scott Robinson/Case Manager Scott.robinson@denvergov.org
The above reference councilperson f	rence application has been referred to the Interested City agencies and the district or consideration and approval.
Community Roc	pard Hearing for this application has been scheduled for Wednesday, June 7, 2017 at 3:00 and Wednesday, June 7, 2017 at 3:00 and will be held in the City and County Building at 1437 Bannock Street, Parr-Widener arm, Room #389. Applicants are required to appear at the hearing and may choose to ation to the Planning Board.
above or reach i Cell Phone Num Email Address:	of the immediate neighborhood, have reviewed the rezoning application and fully coning effort for the respective property. You may contact me at the addressed listed me in one of the following manners.  ber: 16,86,9426.  conducted by the following manners of the following manners.
NEIGHBORHOOI	Printed Name)

DATE;	5/17/2017
-------	-----------

NEIGHBORHO	OD RESIDENT ADDRESS: 2424 W. Caithness PL. # 300 Penver, CO 80211			
RE:	OFFICIAL MAP AMENDMENT APPLICATION #20161-0017 1400, 1404, 1408 W 37 <sup>TH</sup> Avenue From: U-TU-B2, DO-4 To: U-MX-2x			
ATTN:	Mr. Scott Robinson/Case Manager Scott.robinson@denvergov.org			
The above refe councilperson f	rence application has been referred to the Interested City agencies and the district for consideration and approval.			
PM. This meeti Community Roo	pard Hearing for this application has been scheduled for Wednesday, June 7, 2017 at 3:00 ing will be held in the City and County Building at 1437 Bannock Street, Parr-Widener om, Room #389. Applicants are required to appear at the hearing and may choose to ation to the Planning Board.			
support this re- above or reach : Cell Phone Num Email Address:	of the Immediate neighborhood, have reviewed the rezoning application and fully zoning effort for the respective property. You may contact me at the addressed listed me in one of the following manners.  aber:			
	D RESIDNET NAME: Matthew Mutter (Printed Name)			
	(Signature)			

DATE: 5/18/17	
---------------	--

NEIGHBORHO	DD RESIDENT ADDRESS:	1585 0.3	34 h Au	- 4	
	•		90211		
RE:	OFFICIAL MAP AMENDA 1400, 1404, 1408 W 37 <sup>Th</sup> From: U-TU-B2, DO-4	Avenue	N # <b>201</b> 61-00	017	
ATTN:	Mr. Scott Robinson/Case Manager Scott.robinson@denvergov.org				
The above refer councilperson f	rence application has bee or consideration and appr	n referred to the I roval.	nterested Cit	ty agencies a	nd the district
PM. This meeti Community Roc	pard Hearing for this appli ng will be held in the City om, Room #389. Applican ation to the Planning Boar	and County Buildi	ing at 1437 B	annock Stree	t. Parr-Widener
support this re-a above or reach i Cell Phone Num	of the immediate neighboroning effort for the response in one of the following ber:	ective property. Y g manners.	ou may conta	act me at the	addressed listed
NEIGHBORHOOI	O RESIDNET NAME:	(Signature	ame)		_

DATE:	5/17/17
-------	---------

NEIGHBUKHO	OD RESIDENT ADDRESS:Ryan Boykin
	2345 7 <sup>th</sup> St
	Denver, CO 80211
RE:	OFFICIAL MAP AMENDMENT APPLICATION #20161-0017
	1400, 1404, 1408 W 37 <sup>TH</sup> Avenue
	From: U-TU-B2, DO-4 To: U-MX-2x
ATTN:	Mr. Scott Robinson/Case Manager
	Scott.robinson@denvergov.org
The above refe	rence application has been referred to the Interested City agencies and the district
councilperson f	for consideration and approval.
The Blanning B.	and the star for this and the star is a second star in the star in
THE FIGHTING DO	oard Hearing for this application has been scheduled for Wednesday, June 7, 2017 at 3:00
Commission De	ing will be held in the City and County Building at 1437 Bannock Street, Parr-Widener
Community Roc	om, Room #389. Applicants are required to appear at the hearing and may choose to
make a present	ation to the Planning Board.
Lama a recident	manufacture and the second of
ram a resident	of the immediate neighborhood, have reviewed the rezoning application and fully
support ruis te-	zoning effort for the respective property. You may contact me at the addressed listed
	me in one of the following manners.
	nber:303-332-4080
	ryan@realatlas.com
if you have any	further questions or concerns, I would be happy to discuss them with you.
NEIGHBORHOO	D RESIDNET NAME:Ryan P. Boykin
	(Printed Name)
	(Signature)
	(Signature)

DATE: 22/My//Z

NEIGHBORHOO	DO RESIDENT ADDRESS: 36 19 Navajo St Denver CO 80211
RE:	OFFICIAL MAP AMENDMENT APPLICATION #20161-0017 1400, 1404, 1408 W 37 <sup>TH</sup> Avenue From: U-TU-B2, DO-4 To: U-MX-2x
ATTN:	Mr. Scott Robinson/Case Manager Scott.robinson@denvergov.org
The above refer councilperson f	rence application has been referred to the Interested City agencies and the district or consideration and approval.
Community Roc	pard Hearing for this application has been scheduled for Wednesday, June 7, 2017 at 3:00 ng will be held in the City and County Building at 1437 Bannock Street, Parr-Widener om, Room #389. Applicants are required to appear at the hearing and may choose to ation to the Planning Board.
support this re- above or reach Cell Phone Num Email Address:_	
NEIGHBORHOOI	O RESIDNET NAME: Laine Flanigan (Printed Name)

DATE: 5-21-17

NEIGHBORHOO	DD RESIDENT ADDRESS: 1517 W. & 36 H AV
RE:	OFFICIAL MAP AMENDMENT APPLICATION #20161-0017 1400, 1404, 1408 W 37 <sup>TH</sup> Avenue From: U-TU-B2, DO-4 To: U-MX-2x
ATTN:	Mr. Scott Robinson/Case Manager Scott.robinson@denvergov.org
The above refe councilperson f	rence application has been referred to the Interested City agencies and the district for consideration and approval.
PM. This meeti Community Roo	pard Hearing for this application has been scheduled for Wednesday, June 7, 2017 at 3:00 ing will be held in the City and County Building at 1437 Bannock Street, Parr-Widener om, Room #389. Applicants are required to appear at the hearing and may choose to ration to the Planning Board.
support this re- above or reach Cell Phone Num Email Address:	of the immediate neighborhood, have reviewed the rezoning application and fully zoning effort for the respective property. You may contact me at the addressed listed me in one of the following manners.  aber: 303-883-7147  a 1724 a mad core further questions or congerns, I would be happy to discuss them with you.
NEIGHBORHOO	D RESIDNET NAME: Gra Gibut (Printed Name)
	(Signature)

DATE: 5-21-2017

NEIGHBORHOO	D RESIDENT ADDRESS: 3621 NAVAJO
RE:	OFFICIAL MAP AMENDMENT APPLICATION #20161-0017 1400, 1404, 1408 W 37 <sup>TH</sup> Avenue From: U-TU-B2, DO-4 To: U-MX-2x
ATTN:	Mr. Scott Robinson/Case Manager Scott.robinson@denvergov.org
The above refer councilperson f	ence application has been referred to the Interested City agencies and the district or consideration and approval.
PM. This meeti Community Roo	ard Hearing for this application has been scheduled for Wednesday, June 7, 2017 at 3:0 ng will be held in the City and County Building at 1437 Bannock Street, Parr-Widener m, Room #389. Applicants are required to appear at the hearing and may choose to ation to the Planning Board.
support this re- above or reach Cell Phone Num Email Address:	of the immediate neighborhood, have reviewed the rezoning application and fully coning effort for the respective property. You may contact me at the addressed listed me in one of the following manners.  ber: 720-417-3375  byostie @ gmail: com  further questions or concerns, I would be happy to discuss them with you.
NEIGHBORHOO	RESIDNET NAME:  (Printed Name)
	(Signature)

DATE: 5/21/17

NEIGHBORHO	Denver (0 80211
RE:	OFFICIAL MAP AMENDMENT APPLICATION #20161-0017 1400, 1404, 1408 W 37 <sup>TH</sup> Avenue From: U-TU-B2, DO-4 To: U-MX-2x
ATTN:	Mr. Scott Robinson/Case Manager Scott.robinson@denvergov.org
	ference application has been referred to the Interested City agencies and the district for consideration and approval.
PM. This med Community R	Board Hearing for this application has been scheduled for Wednesday, June 7, 2017 at 3:00 eting will be held in the City and County Building at 1437 Bannock Street, Parr-Widener oom, Room #389. Applicants are required to appear at the hearing and may choose to ntation to the Planning Board.
support this r above or read Cell Phone No Email Address	e-zoning effort for the respective property. You may contact me at the addressed listed the me in one of the following manners.  Simber: 70 4957 fts  Simber: 000000000000000000000000000000000000
NEIGHBORHO	OOD RESIDNET NAME: (Printed Name)
	(Signature)
	(Signature)

DATE: 5/19/17

NEIGHBORHO	DD RESIDENT ADDRESS: 36/3 NAUFS
RE:	OFFICIAL MAP AMENDMENT APPLICATION #20161-0017 1400, 1404, 1408 W 37TH Avenue From: U-TU-B2, DO-4 To: U-MX-2x
ATTN:	Mr. Scott Robinson/Case Manager Scott.robinson@denvergov.org
The above reference councilperson f	rence application has been referred to the Interested City agencies and the district or consideration and approval.
Community Roc	pard Hearing for this application has been scheduled for Wednesday, June 7, 2017 at 3:00 ng will be held in the City and County Building at 1437 Bannock Street, Parr-Widener om, Room #389. Applicants are required to appear at the hearing and may choose to ation to the Planning Board.
support this re- above or reach	of the immediate neighborhood, have reviewed the rezoning application and fully zoning effort for the respective property. You may contact me at the addressed listed me in one of the following manners.
If you have any	further questions or concerns, I would be happy to discuss them with you.
NEIGHBORHOO	D RESIDNET NAME: AIZL LUEDES  (Printed Name)  (Signature)

DATE: 5/17/17

NEIGHBORHOOD RESIDENT ADDRESS:	_3(13 Nava10 St.
	Denver, CO 080211

RE:

**OFFICIAL MAP AMENDMENT APPLICATION #20161-0017** 

1400, 1404, 1408 W 37<sup>™</sup> Avenue From: U-TU-B2, DO-4 To: U-MX-2x

ATTN:

Mr. Scott Robinson/Case Manager Scott.robinson@denvergov.org

The above reference application has been referred to the Interested City agencies and the district councilperson for consideration and approval.

The Planning Board Hearing for this application has been scheduled for Wednesday, June 7, 2017 at 3:00 PM. This meeting will be held in the City and County Building at 1437 Bannock Street, Parr-Widener Community Room, Room #389. Applicants are required to appear at the hearing and may choose to make a presentation to the Planning Board.

I am a resident of the immediate neighborhood, have reviewed the rezoning application and fully support this re-zoning effort for the respective property. You may contact me at the addressed listed above or reach me in one of the following manners.

Cell Phone Number: 720-737-4569
Email Address: WOIMSted @amail. Com

If you have any further questions or concerns, I would be happy to discuss them with you.

**NEIGHBORHOOD RESIDNET NAME:** 

Signature

## NEIGHBORHOOD RESIDENT ADDRESS:

Clay Markwell 37106 lates St. Donver, CO 80212

RE:

**OFFICIAL MAP AMENDMENT APPLICATION #20161-0017** 

1400, 1404, 1408 W 37<sup>TH</sup> Avenue From: U-TU-B2, DO-4 To: U-MX-2x

ATTN:

Mr. Scott Robinson/Case Manager Scott.robinson@denvergov.org

The above reference application has been referred to the Interested City agencies and the district councilperson for consideration and approval.

The Planning Board Hearing for this application has been scheduled for Wednesday, June 7, 2017 at 3:00 PM. This meeting will be held in the City and Gounty Building at 1437 Bannock Street, Parr-Widener Gommunity Room, Room #389. Applicants are required to appear at the hearing and may choose to make a presentation to the Planning Board.

I am a resident of the immediate neighborhood, have reviewed the rezoning application and fully support this re-zoning effort for the respective property. You may contact me at the addressed listed above or reach me in one of the following manners.

Cell Phone Number: (lay, markwell egwail, con-Email Address: 312-203 13382

If you have any further questions or concerns, I would be happy to discuss them with you.

NEIGHBORHOOD RESIDNET NAME:

Printed Name

(Signature)

DATE: 19 May 2017

NEIGHBORHO	DD RESIDENT ADDRESS: Mr Carmel Church
	Benvey, 80211
RE:	OFFICIAL MAP AMENDMENT APPLICATION #20161-0017 1400, 1404, 1408 W 37 <sup>TH</sup> Avenue From: U-TU-B2, DO-4 To: U-MX-2x

ATTN:

Mr. Scott Robinson/Case Manager Scott.robinson@denvergov.org

The above reference application has been referred to the Interested City agencies and the district councilperson for consideration and approval.

The Planning Board Hearing for this application has been scheduled for Wednesday, June 7, 2017 at 3:00 PM. This meeting will be held in the City and County Building at 1437 Bannock Street, Parr-Widener Community Room, Room #389. Applicants are required to appear at the hearing and may choose to make a presentation to the Planning Board.

I am a resident of the immediate neighborhood, have reviewed the rezoning application and fully support this re-zoning effort for the respective property. You may contact me at the addressed listed above or reach me in one of the following manners.

Cell Phone Number: \_303-455-0447 Email Address: huch as mtrarmel7.000

If you have any further questions or concerns, I would be happy to discuss them with you.

NEIGHBORHOOD RESIDNET NAME: Hugh Consentation (Signature) Taston

DATE: 5.20.17

NEIGHBORHOO	Denver, CO E0211			
RE:	OFFICIAL MAP AMENDMENT APPLICATION #20161-0017 1400, 1404, 1408 W 37™ Avenue From: U-TU-B2, DO-4 To: U-MX-2x			
ATTN:	Mr. Scott Robinson/Case Manager Scott.robinson@denvergov.org			
The above reference councilperson f	rence application has been referred to the Interested City agencies and the district or consideration and approval.			
The Planning Board Hearing for this application has been scheduled for Wednesday, June 7, 2017 at 3:00 PM. This meeting will be held in the City and County Building at 1437 Bannock Street, Parr-Widener Community Room, Room #389. Applicants are required to appear at the hearing and may choose to make a presentation to the Planning Board.				
I am a resident of the immediate neighborhood, have reviewed the rezoning application and fully support this re-zoning effort for the respective property. You may contact me at the addressed listed above or reach me in one of the following manners.  Cell Phone Number: 170-341-1749  Email Address: elizant leavest leav				
NEIGHBORHOO	D RESIDNET NAME: Eliza teth World Spastach (Printed Name)			

(Signature)

DATE: 5-/9-17

NEIGHBORHOO	DENVER, CT 80211			
RE:	OFFICIAL MAP AMENDMENT APPLICATION #20161-0017 1400, 1404, 1408 W 37 <sup>TH</sup> Avenue From: U-TU-B2, DO-4 To: U-MX-2x			
ATTN:	Mr. Scott Robinson/Case Manager Scott.robinson@denvergov.org			
The above refer councilperson fo	rence application has been referred to the Interested City agencies and the district or consideration and approval.			
The Planning Board Hearing for this application has been scheduled for Wednesday, June 7, 2017 at 3:00 PM. This meeting will be held in the City and County Building at 1437 Bannock Street, Parr-Widener Community Room, Room #389. Applicants are required to appear at the hearing and may choose to make a presentation to the Planning Board.				
I am a resident of the immediate neighborhood, have reviewed the rezoning application and fully support this re-zoning effort for the respective property. You may contact me at the addressed listed above or reach me in one of the following manners.  Cell Phone Number: 303-917-4109  Email Address: ROBUAP & MSN. COM  If you have any further questions or concerns, I would be happy to discuss them with you.				
NEIGHBORHOO	D RESIDNET NAME: LICTORIA PERICIA S  (Printed Name)			
	(Signature)			

	100	1	13652	1 -		
ce :		E/:	21	11		
DAT	ΓF•			'''		>1
					100	

	DDRESS: 3649	WIND IN STANS	7.	
	DENVE	K, CO 9	321)	
	40			
E: OFFICIAL MAD	S 20 20 20 20 20 20 20 20 20 20 20 20 20		1	
ALLICIATE MIMP	AMENDMENT APPLICATION	ON #20161-0017	A <sub>p</sub>	
From: 11-T11-D	108 W 37™ Avenue 2, DO-4 To: U-MX-2x	1.7		
	2, 00-4 TO: U-MX-2X			
TTN: Mr. Scott Robi	nson/Case Manager		•*	
Scott.robinson	@denvergov.org		20 to 20	
			**	, ,
he above reference application	on has been referred to the	Interested City a	gencies and the	district
ouncilperson for consideration	n and approval.		9 38	district
he Planning Board Hearing for M. This meeting will be held i				
	III LITE CITY and COUNTY Ruild	ing at 1/127 Dans	a ala Canana a Sa	
prosentation to the Pla				3.5
am a resident of the immediat	te neighborhood, have revie	awad the manufacture		3 to 20
am a resident of the immediat	te neighborhood, have revien the respective property.	awad the manufacture		3 to 20
am a resident of the immediat apport this re-zoning effort for	te neighborhood, have revien the respective property. Ye following manners	awad the manufacture		3 to 20
am a resident of the immediate apport this re-zoning effort for ove or reach me in one of the ell Phone Number:	te neighborhood, have revien the respective property. Ye following manners	awad the manufacture		3 to 30
am a resident of the immediate apport this re-zoning effort for cove or reach me in one of the little Phone Number:	te neighborhood, have revier the respective property. Ye following manners.	ewed the rezonin ou may contact	g application ar me at the addre	3 to 20
am a resident of the immediate apport this re-zoning effort for cove or reach me in one of the little Phone Number:	te neighborhood, have revier the respective property. Ye following manners.	ewed the rezonin ou may contact	g application ar me at the addre	3 to 20
am a resident of the immediate apport this re-zoning effort for cove or reach me in one of the little Phone Number:	te neighborhood, have revier the respective property. Ye following manners.	ewed the rezonin ou may contact	g application ar me at the addre	3 to 20
am a resident of the immediate apport this re-zoning effort for cove or reach me in one of the cell Phone Number: 706.  mail Address: you have any further question	te neighborhood, have revier the respective property. Ye following manners.	ewed the rezoning our may contact to the rezoning of the rezon	g application ar me at the addre	3 to 30
am a resident of the immediate apport this re-zoning effort for cove or reach me in one of the cell Phone Number: 706.  mail Address: you have any further question	te neighborhood, have revier the respective property. Ye following manners.  445.1544  as or concerns, I would be have revier to the respective property. Ye following manners.	ewed the rezoning our may contact to the rezoning of the rezon	g application ar me at the addre	3 to 20
am a resident of the immediate apport this re-zoning effort for cove or reach me in one of the cell Phone Number: 706.  mail Address: you have any further question	te neighborhood, have revier the respective property. Ye following manners.	ewed the rezoning our may contact to the rezoning of the rezon	g application ar me at the addre	3 to 20
anake a presentation to the Plantan aresident of the immediate apport this re-zoning effort for ove or reach me in one of the last Phone Number:  The properties of the immediate apport this re-zoning effort for the last properties of the last propertie	te neighborhood, have revier the respective property. Ye following manners.  445.1544  as or concerns, I would be have revier to the respective property. Ye following manners.	ewed the rezoning our may contact to the rezoning of the rezon	g application ar me at the addre	3 to 30

DATE: 5/21/201

NEIGHBOR	HOOD RESIDENT ADDRESS: 37-18 Man posa Denier Co Boall
RE:	OFFICIAL MAP AMENDMENT APPLICATION #20161-0017 1400, 1404, 1408 W 37™ Avenue From: U-TU-B2, DO-4 To: U-MX-2x
ATTN:	Mr. Scott Robinson/Case Manager Scott.robinson@denvergov.org
The above councilper	reference application has been referred to the Interested City agencies and the district rooms for consideration and approval.
Communit	ing Board Hearing for this application has been scheduled for Wednesday, June 7, 2017 at 3:00 meeting will be held in the City and County Building at 1437 Bannock Street, Parr-Widener by Room, Room #389. Applicants are required to appear at the hearing and may choose to esentation to the Planning Board.
above or r Cell Phone Email Add	ident of the immediate neighborhood, have reviewed the rezoning application and fully his re-zoning effort for the respective property. You may contact me at the addressed listed reach me in one of the following manners.  Number: 777777777777777777777777777777777777
	RHOOD RESIDNET NAME: Crystal Bolluer (Printed Name)

OFFICIAL MAP AMENDMENT APPLICATION #20161-0017 1400, 1404, 1408 W 37™ Avenue From: U-TU-B2, DO-4 To: U-MX-2x  TN: Mr. Scott Robinson/Case Manager Scott.robinson@denvergov.org  e above reference application has been referred to the Interested City agencies and the district uncil person for consideration and approval.  d. This meeting will be held in the City and County Building at 1437 Bannock Street, Parr-Widen mmunity Room, Room #389. Applicants are required to appear at the hearing and may choose ake a presentation to the Planning Board.  Im a resident of the immediate neighborhood, have reviewed the rezoning application and fully import this re-zoning effort for the respective property. You may contact me at the addressed lissove or reach me in one of the following manners.  Elighnone Number:  Inail Address:  You have any further questions or concerns, I would be happy to discuss them with you.  EIGHBORHOOD RESIDNET NAME:  Oliver Levin-Magney  (Printed Name)								
1400, 1404, 1408 W 37 <sup>TM</sup> Avenue From: U-TU-B2, DO-4 To: U-MX-2x  TN: Mr. Scott Robinson/Case Manager Scott.robinson@denvergov.org  e above reference application has been referred to the Interested City agencies and the district uncilperson for consideration and approval.  de Planning Board Hearing for this application has been scheduled for Wednesday, June 7, 2017 a.  M. This meeting will be held in the City and County Building at 1437 Bannock Street, Parr-Widen ommunity Room, Room #389. Applicants are required to appear at the hearing and may choose ake a presentation to the Planning Board.  Im a resident of the immediate neighborhood, have reviewed the rezoning application and fully apport this re-zoning effort for the respective property. You may contact me at the addressed listove or reach me in one of the following manners.  Ell Phone Number:  inail Address:  you have any further questions or concerns, I would be happy to discuss them with you.  EIGHBORHOOD RESIDNET NAME:  Oliver Levin-Mogramy  (Printed Name)	GHBORI	HOOD RESIDENT ADDRESS:	3710	maripos	a s	<u>st.</u>		
1400, 1404, 1408 W 37 <sup>TM</sup> Avenue From: U-TU-B2, DO-4 To: U-MX-2x  TN: Mr. Scott Robinson/Case Manager Scott.robinson@denvergov.org  e above reference application has been referred to the Interested City agencies and the district uncilperson for consideration and approval.  de Planning Board Hearing for this application has been scheduled for Wednesday, June 7, 2017 a.  M. This meeting will be held in the City and County Building at 1437 Bannock Street, Parr-Widen ommunity Room, Room #389. Applicants are required to appear at the hearing and may choose ake a presentation to the Planning Board.  Im a resident of the immediate neighborhood, have reviewed the rezoning application and fully apport this re-zoning effort for the respective property. You may contact me at the addressed listove or reach me in one of the following manners.  Ell Phone Number:  inail Address:  you have any further questions or concerns, I would be happy to discuss them with you.  EIGHBORHOOD RESIDNET NAME:  Oliver Levin-Mogramy  (Printed Name)		-						
e above reference application has been referred to the Interested City agencies and the district uncilperson for consideration and approval.  De Planning Board Hearing for this application has been scheduled for Wednesday, June 7, 2017 of the Planning Board Hearing for this application has been scheduled for Wednesday, June 7, 2017 of the Planning Board Hearing and County Building at 1437 Bannock Street, Parr-Widen to the Planning Board Hearing and may choose aske a presentation to the Planning Board.  District Hearing and may choose aske a presentation to the Planning Board.  District Hearing and may choose aske a presentation to the Planning Board.  District Hearing and the district Hearing and may choose aske a presentation to the Planning Board.  District Hearing and the district Hearing and may choose aske a presentation to the Planning Board.  District Hearing Agency Hearing and Hearing		1400, 1404, 1408 W 37™	Avenue		51-0017		ň	
e above reference application has been referred to the Interested City agencies and the district uncilperson for consideration and approval.  De Planning Board Hearing for this application has been scheduled for Wednesday, June 7, 2017 at M. This meeting will be held in the City and County Building at 1437 Bannock Street, Parr-Widen munity Room, Room #389. Applicants are required to appear at the hearing and may choose ake a presentation to the Planning Board.  The providence of the immediate neighborhood, have reviewed the rezoning application and fully apport this re-zoning effort for the respective property. You may contact me at the addressed listory or reach me in one of the following manners.  The providence of the immediate neighborhood is a providence of the addressed listory or reach me in one of the following manners.  The providence of the immediate neighborhood is a providence of the addressed listory or reach me in one of the following manners.  The providence of the immediate neighborhood is a providence of the addressed listory or reach me in one of the following manners.  The providence of the immediate neighborhood is a providence of the addressed listory or reach me in one of the following manners.  The providence of the immediate neighborhood is a providence of the addressed listory or reach me in one of the following manners.  The providence of the immediate neighborhood is a providence of the immediate n	TN:	Mr. Scott Robinson/Case	Manager					
uncilperson for consideration and approval.  The Planning Board Hearing for this application has been scheduled for Wednesday, June 7, 2017 and M. This meeting will be held in the City and County Building at 1437 Bannock Street, Parr-Widen formunity Room, Room #389. Applicants are required to appear at the hearing and may choose aske a presentation to the Planning Board.  If a resident of the immediate neighborhood, have reviewed the rezoning application and fully apport this re-zoning effort for the respective property. You may contact me at the addressed listove or reach me in one of the following manners.  The Planning Board Hearing for this application has been scheduled for Wednesday, June 7, 2017 and June 19, 2017 an		Scott.robinson@denverge	ov.org				ļo	
ell Phone Number:  nail Address:  you have any further questions or concerns, I would be happy to discuss them with you.  EIGHBORHOOD RESIDNET NAME:  Oliver Levin-Rognicus  (Printed Name)	A. This normality ake a presima residupport the	neeting will be held in the City of Room, Room #389. Applicant esentation to the Planning Boardent of the immediate neighboars re-zoning effort for the respective series.	and County ts are requir d. rhood, have ective prope	Building at 14 red to appear reviewed the	37 Bann at the he	ock Street, Pearing and meaning and meaning and meaning application	arr-Widener ay choose to and fully	
eighborhood residnet name: Oliver Levin-Hobracus (Printed Name)		•					100	
EIGHBORHOOD RESIDNET NAME: Oliver Levia-Madricus (Printed Name)			erns I would	d he hanny to	discuss t	hem with vo	M	
Bling	you nave	any further questions or conc	ariis, i would	a be nappy to	uiscuss (	inem with yo	u.	
(Signature)	EIGHBOR	HOOD RESIDNET NAME: Of	ver Les (Prin	ted Naprie)	vens			
			Sign	nature)				

DATE: \_\_\_\_

NEIGHBORHOOD RESIDENT ADDRESS:	STEVE PONDINELLI MITTLE ITALY OF DENVOR BENVETZ, COLO
--------------------------------	---

RE:

OFFICIAL MAP AMENDMENT APPLICATION #20161-0017

1400, 1404, 1408 W 37™ Avenue From: U-TU-B2, DO-4 To: U-MX-2x

ATTN:

Mr. Scott Robinson/Case Manager Scott.robinson@denvergov.org

The above reference application has been referred to the Interested City agencies and the district councilperson for consideration and approval.

The Planning Board Hearing for this application has been scheduled for Wednesday, June 7, 2017 at 3:00 PM. This meeting will be held in the City and County Building at 1437 Bannock Street, Parr-Widener Community Room, Room #389. Applicants are required to appear at the hearing and may choose to make a presentation to the Planning Board.

I am a resident of the immediate neighborhood, have reviewed the rezoning application and fully support this re-zoning effort for the respective property. You may contact me at the addressed listed above or reach me in one of the following manners.

Cell Phone Number: 303, 807. 3321 Email Address: Syondinellia been, com

If you have any further questions or concerns, I would be happy to discuss them with you.

NEIGHBORHOOD RESIDNET NAME:

STEVE FORDINGM., PROSIDENT

Brinted Name)

kignature

DATE: 5/24/17

NEIGHBORHO	DO RESIDENT ADDRESS: CLEAK CREEK APADEMY 2048 NAVAJO ST DELVER, COLO. 80211
RE:	OFFICIAL MAP AMENDMENT APPLICATION #20161-0017 1400, 1404, 1408 W 37™ Avenue From: U-TU-B2, DO-4 To: U-MX-2x
ATTN:	Mr. Scott Robinson/Case Manager Scott.robinson@denvergov.org
The above reference application has been referred to the Interested City agencies and the district councilperson for consideration and approval.	
Community Roo	pard Hearing for this application has been scheduled for Wednesday, June 7, 2017 at 3:0 ng will be held in the City and County Building at 1437 Bannock Street, Parr-Widener om, Room #389. Applicants are required to appear at the hearing and may choose to ation to the Planning Board.
above or reach Cell Phone Num Email Address:	of the immediate neighborhood, have reviewed the rezoning application and fully zoning effort for the respective property. You may contact me at the addressed listed me in one of the following manners.  Sher: 202 - 120   IVO    INSTALL COM  further questions or concerns, I would be happy to discuss them with you.
NEIGHBORHOOI	PRESIDNET NAME: KATHY PRITCHETO (Printed Name)  (Signature)