



Engineering Regulatory & Analytics 201 W Colfax Ave, Dept. 507 Denver, CO 80202 p: 720.865.3003 e: Denver.PWERA@denvergov.org www.denvergov.org/PWERA

REQUEST FOR RESOLUTION FOR TIER III ENCROACHMENT PERMIT

TO: Caroline Martin, City Attorney's Office

FROM: Matt Bryner

Senior Engineer Manager

Public Works, Right of Way Services

ROW NO.: 2017-ENCROACHMENT-0000062

DATE: September 29, 2017

SUBJECT: Request for a Resolution granting a revocable permit, subject to certain terms and

conditions, to ODC Investments Inc., their successors and assigns, to encroach into

the right-of-way with a building wall at 1696 W Evans Avenue.

It is requested that the above subject item be placed on the next available Mayor Council Agenda.

This office has investigated the request from Ephraim Bulow of Bulow and Associates dated August 16, 2017, on behalf of ODC Investments, Inc. for the granting of the above-subject permit.

This matter has been checked by this office and has been coordinated with Asset Management; Colorado Department of Transportation (if required); Comcast Corporation; Commission For People With Disabilities; Councilperson Jolon Clark; CPD: Building & Construction Services, Planning Services, and Zoning & Development Review; Denver Water Board; Environmental Services (if required); Fire Department (if required); Metro Wastewater Reclamation District; Office of Emergency Management; Office of Telecommunications; Parks and Recreation; Public Works: City Engineer, DES Construction Engineering, DES Engineering, DES Survey, IPP Infrastructure Engineering, and Street Maintenance; Qwest Corporation; Regional Transportation District; and Xcel Energy, all of whom have returned our questionnaires indicating their agreement.

As a result of the investigations, it has been determined that there is no objection to the granting of the revocable permit.

Therefore, you are requested to initiate Council action for the granting of a revocable permit, subject to certain terms and conditions, to ODC Investments Inc., their successors and assigns, to encroach with a building wall at 1696 W Evans Avenue.

INSERT PARCEL DESCRIPTION ROW 2017-ENCROACHMENT-0000062-001 HERE

POR CITY SERVICES VISIT | CALL DenverGov.org | 311

STANDARD PROVISIONS

The revocable permit ("Permit") granted by this resolution is expressly granted upon and subject to each and all of the following terms and conditions:

- (a) Permittee shall obtain a street occupancy permit from Public Works Permit Operations at 2000 West 3rd Avenue, 303.446.3759, and prior to commencing construction.
- (b) Permittee shall be responsible for obtaining all other permits and shall pay all costs that are necessary for installation and construction of items permitted herein.
- (c) If the Permittee intends to install any underground facilities in or near a public road, street, alley, right-of-way or utility easement, the Permittee shall join the Statewide Notification Association of Owners and Operators of Underground Facilities by contacting the Utility Notification Center of Colorado, 12600 West Colfax Ave, Suite B-310, Lakewood, Colorado, 80215 at 303.232.1991. Further, Permittee shall contact the Utility Notification Center at 1-800-922-1987 to locate underground facilities prior to commencing any work under this permit.
- (d) Permittee is fully responsible for any and all damages incurred to facilities of the Water Department and/or drainage facilities for water and sewage of the City and County of Denver due to activities authorized by the permit. Should the relocation or replacement of any drainage facilities for water and sewage of the City and County of Denver become necessary as determined by the Manager of Public Works, in the Manager's sole and absolute discretion, Permittee shall pay all cost and expense of the portion of the sewer affected by the permitted structure. The extent of the affected portion to be replaced and relocated by Permittee shall be determined by the Manager of Public Works. Any and all replacement or repair of facilities of the Water Department and/or drainage facilities for water and sewage of the City and County of Denver attributed to the Permittee shall be made by the Water Department and/or the City and County of Denver at the sole expense of the Permittee. In the event Permittee's facilities are damaged or destroyed due to the Water Department's or the City and County of Denver's repair, replacement and/or operation of its facilities, repairs will be made by Permittee at its sole expense. Permittee agrees to defend, indemnify and save the City harmless and to repair or pay for the repair of any and all damages to said sanitary sewer, or those damages resulting from the failure of the sewer to properly function as a result of the permitted structure.
- (e) Permittee shall comply with all requirements of affected utility companies and pay for all costs of removal, relocation, replacement or rearrangement of utility company facilities. Existing telephone facilities shall not be utilized, obstructed or disturbed.
- (f) All construction in, under, on or over the Encroachment Area shall be accomplished in accordance with the Building Code of the City and County of Denver. Plans and Specifications governing the construction of the Encroachments shall be approved by the Manager of Public Works and the Director of the Building Inspection Division prior to construction. Upon completion, a reproducible

- copy of the exact location and dimensions of the Encroachments shall be filed with the Manager of Public Works.
- (g) The sidewalk and street/alley over the Encroachment Area shall be capable of withstanding an HS-20 loading in accordance with the latest AASHTO Specifications. The installations within the Encroachment Area shall be constructed so that the paved section of the street/alley can be widened without requiring additional structural modifications. The sidewalk shall be constructed so that it can be removed and replaced without affecting structures within the Encroachment Area.
- (h) Permittee shall pay all costs of construction and maintenance of the Encroachment. Upon revocation of the permit or upon abandonment, Permittee shall pay all costs of removing the Encroachment from the Encroachment Area, and return the Encroachment Area to its original condition under the supervision of the City Engineer.
- (i) Permittee shall remove and replace any and all street/alley paving, sidewalks, and curb and gutter, both inside the Encroachment Area and in the rights-of-way adjacent thereto, that become broken, damaged or unsightly during the course of construction. In the future, Permittee shall also remove, replace or repair any street/alley paving, sidewalks, and curb and gutter that become broken or damaged when, in the opinion of the City Engineer, the damage has been caused by the activity of the Permittee within the Encroachment Area. All repair work shall be accomplished without cost to the City and under the supervision of the City Engineer.
- (j) The City reserves the right to make an inspection of the Encroachments contained within the Encroachment Area. An annual fee, subject to change, of \$200.00 shall be assessed.
- (k) This revocable permit shall not operate or be construed to abridge, limit or restrict the City and County of Denver in exercising its right to make full use of the Encroachment Area and adjacent rights-of-way as public thoroughfares nor shall it operate to restrict the utility companies in exercising their rights to construct, remove, operate and maintain their facilities within the Encroachment Area and adjacent rights-of-way.
- (I) During the existence of the Encroachments and this permit, Permittee, its successors and assigns, at its expense, and without cost to the City and County of Denver, shall procure and maintain a single limit comprehensive general liability insurance policy with a limit of not less than \$500,000.00. All coverage's are to be arranged on an occurrence basis and include coverage for those hazards normally identified as X.C.U. during construction. The insurance coverage required herein constitutes a minimum requirement and such enumeration shall in no way be deemed to limit or lessen the liability of the Permittee, its successors or assigns, under the terms of this permit. All insurance coverage required herein shall be written in a form and by a company or companies approved by the Risk Manager of the City and County of Denver and authorized to do business in the State of Colorado. A certified copy of all such insurance policies shall be filed with the Manager of Public Works, and each such policy shall contain a statement therein or

endorsement thereon that it will not be canceled or materially changed without written notice, by registered mail, to the Manager of Public Works at least thirty (30) days prior to the effective date of the cancellation or material change. All such insurance policies shall be specifically endorsed to include all liability assumed by the Permittee hereunder and shall name the City and County of Denver as an additional insured.

- (m) Permittee shall comply with the provisions of Article IV (Prohibition of Discrimination in Employment, Housing and Commercial Space, Public Accommodations, Educational Institutions and Health and Welfare Services) of Chapter 28 (Human Rights) of the Revised Municipal Code of the City and County of Denver. The failure to comply with any such provision shall be a proper basis for revocation of this permit.
- (n) The right to revoke this permit is expressly reserved to the City and County of Denver.
- (o) Permittee shall agree to indemnify and always save the City and County of Denver harmless from all costs, claims or damages arising, either directly or indirectly, out of the rights and privileges granted by this permit.

SPECIAL CONDITIONS FOR THIS PERMIT

(p) none

A map of the area is attached hereto.

MB: cs

cc: Asset Management, Steve Wirth
City Council Office, Zach Rothmier
Councilperson Jolon Clark and Aides
Department of Law, Karen Aviles
Department of Law, Brent Eisen
Department of Law, Shaun Sullivan
Department of Law, Caroline Martin
Public Works, Alba Castro
Public Works, Angela Casias
Project File

Property Owner: Anthony Hamer ODC Investments, Inc. 2100 Constitution Blvd Suite 146 Sarasota, FL 34231 Agent: Ephraim Bulow Bulow & Associates 7400 E Crestline Cr #250 Greenwood Village, CO 80111

ORDINANCE/RESOLUTION REQUEST

Please email requests to Angela Casias

at angela.casias@DenverGov.org by 12:00 pm on Monday.

All fields must be completed.

Incomplete request forms will be returned to sender which may cause a delay in processing.

						Date of Request:	September 29, 2017		
Please mark one:		☐ Bill Request	or	Resolut	tion Request				
1.	Has your agency	submitted this request in	n the last 12	2 months?					
	☐ Yes	⊠ No							
	If yes, please	explain:							
2.		concise, one sentence <u>desc</u> eates the type of request: g uest, etc.)							
		Resolution granting a revel d assigns, to encroach into							
3.	Requesting Agency: PW Right of Way Services Agency Division: Engineering, Regulatory & Analytics								
4.	 Contact Person: (With actual knowledge of proposed ordinance/resolution.) Name: Chaunda Sinn Phone: 720-865-3036 Email: chaunda.sinn@denvergov.org 								
5.	Contact Person: (With actual knowledge of proposed ordinance/resolution who will present the item at Mayor-Council and who will be available for first and second reading, if necessary.) Name: Angela Casias Phone: 720-913-8529 Email: angela.casias@denvergov.org								
6.	General descripti	ion/background of propo	sed ordina	nce including	contract scope (of work if applicab	le:		
	Request for a	Resolution granting a reved assigns, to encroach into	ocable perm	nit, subject to ce	ertain terms and o	conditions, to ODC	Investments Inc., their		
		following fields: (Incomp – please do not leave bla		may result in a	delay in processi	ng. If a field is not	applicable, please		
		Control Number: N/A							
	b. Contractc. Location								
			t #7, Jolon (Clark					
	e. Benefits:								
	f. Contract	Amount (indicate amen	ded amour	nt and new con	ntract total): N	/A			
7.	Is there any contrexplain.	roversy surrounding this	ordinance	e? (Groups or in	ndividuals who m	ay have concerns a	bout it?) Please		
	None								
		To be	e completed	d by Mayor's Le	egislative Team:				
SIRE Tracking Number:					Date Entered:				

Right-of-Way Engineering Services Engineering, Regulatory & Analytics Office



TIER III ENCROACHMENT EXECUTIVE SUMMARY

201 W Colfax Ave, Dept. 507 Denver, CO 80202 720-865-3003 www.denvergov.org

What is an Encroachment: A privately owned improvement that is located in, or project

over or under the public Right-of-Way.

Project Title: 2017-ENCROACHMENT-0000062 Tier III 1696 W Evans Ave

Business name: OCD Investments Inc.

Description of Encroachment: an existing building wall

Explanation of why the Public Right of Way must be utilized for a private improvement: Building has

already been built

Duration of the Encroachment: permanent

Annual Fees: \$200.00

Additional Information: This building was built almost 40 years ago. Customer tried to vacate the area but was denied by PW Transportation and Mobility for future street widening/sidewalk improvements.

Location Map:

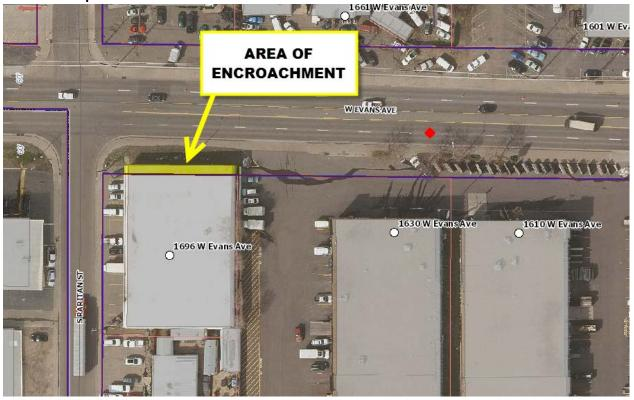




EXHIBIT A

SHEET 1 OF 2

LAND DESCRIPTION:

A STRIP OF LAND LOCATED IN THE NORTHWEST $\frac{1}{4}$ OF SECTION 28, TOWNSHIP 4 SOUTH, RANGE 68 WEST OF THE 6TH P.M., BEING MORE PARTICULARLY DESCRIBED AS FOLLOWS:

BEGINNING AT THE NORTHWEST CORNER OF VACATED BLOCK 91, SHERIDAN HEIGHTS, ALSO BEING THE POINT OF INTERSECTION OF THE SOUTH RIGHT-OF-WAY LINE OF WEST EVANS AVENUE AND THE EAST RIGHT-OF-WAY LINE OF SOUTH RARITAN STREET; THENCE S89°40'20"E ALONG SAID RIGHT OF WAY LINE OF WEST EVANS AVENUE, 21.78 FEET TO THE TRUE POINT OF BEGINNING; THENCE N00°30'54"W, 5.10 FEET; THENCE S89°57'31"E, 100.00 FEET; THENCE S00°30'54"E, 5.60 FEET TO A POINT ON THE SAID SOUTH RIGHT-OF-WAY LINE OF WEST EVANS AVENUE; THENCE N89°40'20"W ALONG SAID SOUTH RIGHT-OF-WAY LINE OF WEST EVANS AVENUE, 100.00 FEET TO THE TRUE POINT OF BEGINNING.

THE ABOVE DESCRIBED PARCEL CONTAINS 535 SQUARE FEET OR 0.0123 ACRES MORE OR LESS.

BASIS OF BEARINGS: AN ASSUMED BEARING OF S89°40'20"E BEING A 20' CITY AND COUNTY OF DENVER RANGE LINE IN WEST EVANS AVENUE BETWEEN TWO FOUND MONUMENTS 659.71 FEET APART; BOTH MONUMENTS BEING 1" DIAMETER STEEL BARS IN CITY AND COUNTY OF DENVER SURVEY RANGE POINT BOXES— ONE AT THE INTERSECTION OF SOUTH TEJON STREET AND WEST EVANS AVENUE AND THE OTHER AT THE INTERSECTION OF SOUTH RARITAN STREET AND WEST EVANS AVENUE.

DAMIEN CAIN PLS 38284
FOR AND ON BEHALF OF
39 NORTH ENGINEERING AND SURVEYING LLC
4495 HALE PARKWAY
SUITE 305
DENVER, CO 80220

PREPARED BY:
39 NORTH ENGINEERING AND SURVEYING LLC
4495 HALE PARKWAY
SUITE 305
DENVER, CO 80220
PH: 303-325-5071

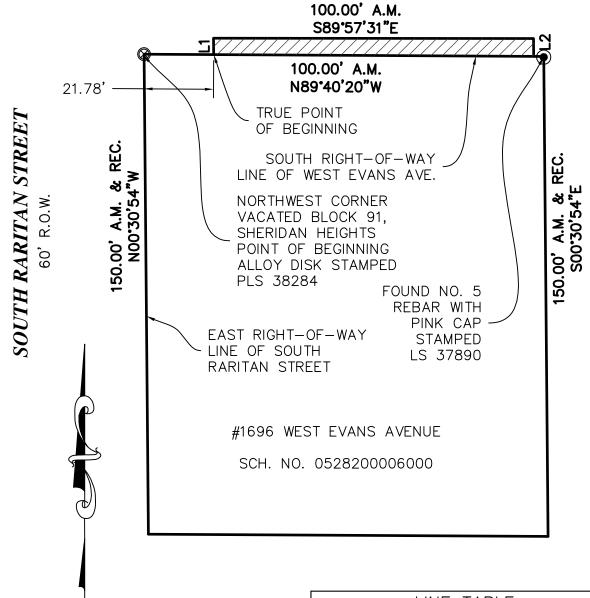
EMAIL: damien.cain@39north.net

EXHIBIT A


SHEET 2 OF 2

WEST EVANS AVENUE

120' R.O.W.



GRAPHIC SCALE



	LINE TABLE					
LINE	LENGTH	BEARING				
L1	5.10	N00°30'54"W				
L2	5.60'	S00°30'54"E				