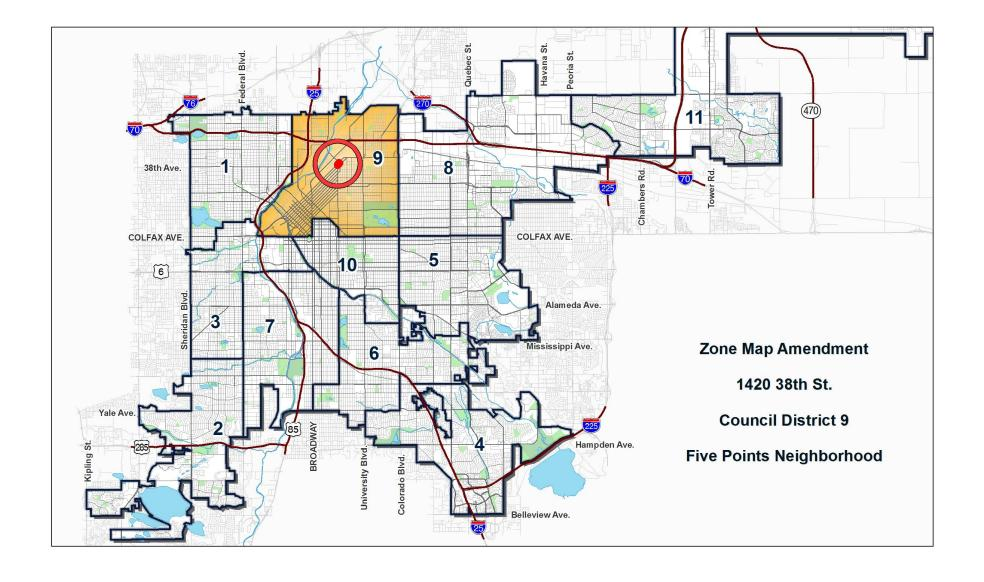
Official Map Amendment

#2017I-00120 rezoning 1420 38th Street from R-MU-30 with waivers to C-MX-8.

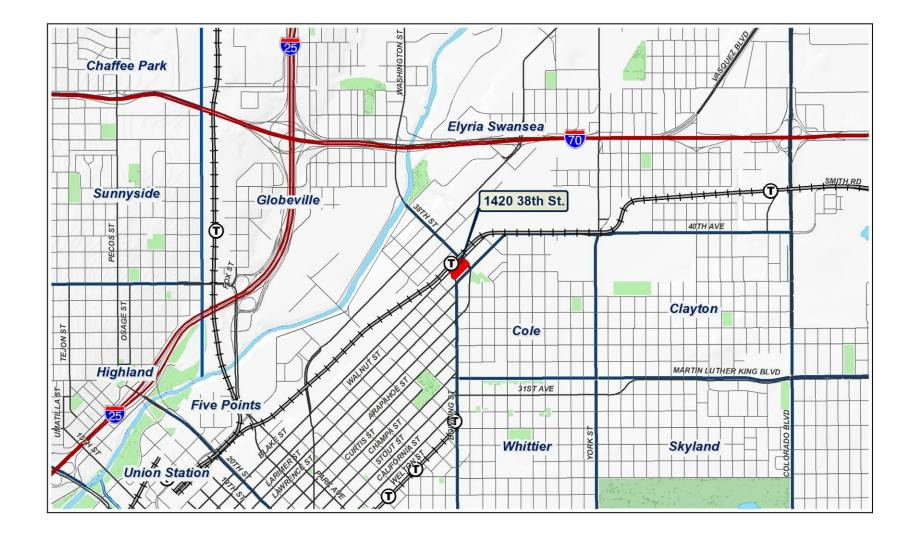


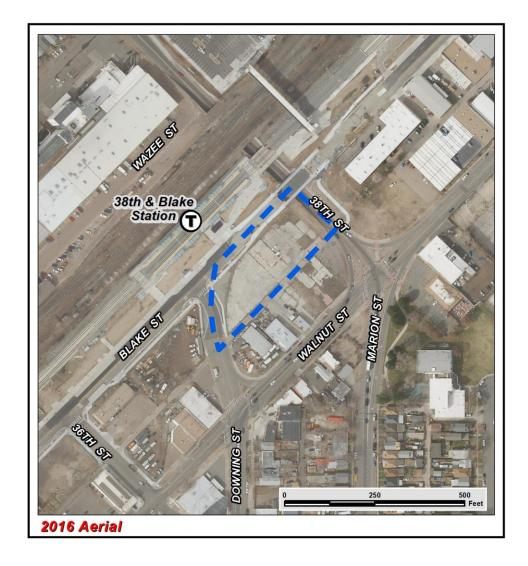
Council District 9





Five Points Neighborhood





Request: C-MX-8
Urban <u>C</u>enter Neighborhood Context –
<u>Mixed Use – Maximum 8 Stories</u>

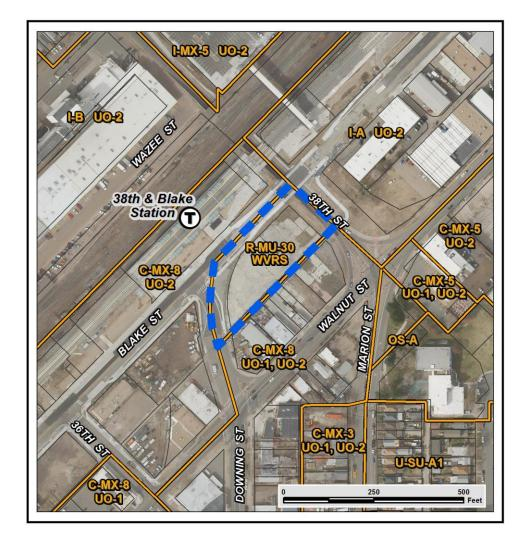
1420 North High Street

- . 84 Acres, 36,800 sq feet
- At intersection of Blake and Downing
- Vacant with old building foundations

Property Owner request:

 Rezoning from R-MU-30 with Waivers to C-MX-8





Existing Context:

Zoning

Subject Site: R-MU-30 with Waivers

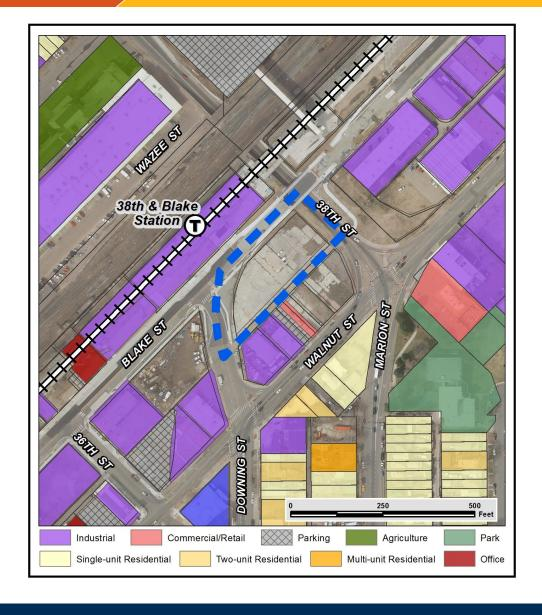
Surrounding Sites:

- I-A UO-2; I-B UO-2, C-MX-8 UO-1, UO-2, C-MX-8 UO-2
- Note: I-A, I-B to be rezoned to C-MX and I-MX as part of 38th and Blake Base Rezoning.



Existing Context: Land Use

- Subject Site: vacant
- North: Industrial, Rail (University of Colo. A-Line and freight)
- East + West: industrial, commercial (liquor store, microbrewery)
- South: Industrial transitions to residential





Purpose of Request



Denverite

- Existing Zoning: R-MU-30 with Waivers
- Former Ch. 59 Residential Mixed Use district: The R-MU-30 district is a primarily residential district allowing higher density multiple unit dwellings of a density appropriate to the center-city and other activity centers such as light rail transit stations.
- Current Tiny Home Village at 3733 Walnut permitted with a 6-month, non-renewable "Unlisted Temporary Use" permit per: DZC Sec. 11.11.1.1
- Expires mid-January
- New TUP would need to be at a different address
- Unlisted Temporary Uses not permitted in Former Ch. 59 zone districts




Existing Context: View Looking North





Existing Context: Subject Site



Google Maps



Existing Context: Building Form/Scale



HUB Denver 8-story office development to southwest



Request: C-MX-8

Urban Center Neighborhood Context, Mixed Use, maximum height of 8 stories.

ac C-CCN) DIVISION 7.2 DISTRICTS (C-SECTION 7.2.1 DISTRICTS EST To carry out the provisions of this Article, th DIVISION 7.1 NEIGHBORHOOD CONTEXT DESCRIPTION Center Neighborhood Context and are appli Urban Center Neighborhood Context C-MX-3 Mixed Use 3 Mixed Use 5 C-MX-5 Mixed Use 8 C-MX-12 Mixed Use 12 Mixed Use 16 C-MX-16 C-MX-20 Mixed Use 20 Residential Mixed Use 5 Residential Mixed Use 8 C-RX-5 Residential Mixed Use 12 C-RX-8 C-RX-12 Main Street 5 Main Street 8 C-MS-8 C-MS-12 Main Street 12 C-CCN-3 Cherry Creek North 3 C-CCN-4 Cherry Creek North 4 C-CCN-5 Cherry Creek North 5 C-CCN-7 Cherry Creek North C-CCN-8 Cherry Creek North C-CCN-12 Cherry Creek North SECTION 7.2.2 MIXE SECTION 7.1.1 GENERAL CHARACTER The Urban Center Neighborhood Context consists of multi-unit residential and mixed-use commercial strips 7.2.2.1 General Purpose and commercial centers. Multi-unit residential uses are typically in multi-story mixed use building forms. Commercial buildings are typically Shopfront and General forms. Multi-unit residential uses are primarily lo-A. The Mixed Use cated along residential collector, mixed-use arterial, and local streets. Commercial uses are primarily located diverse areas forms that cl SECTION 7.1.2 STREET, BLOCK AND ACCESS PATTERNS B. The Mixed The Urban Center Neighborhood Context consists of a regular pattern of block shapes surrounded by an transit, wall orthogonal street grid. Orthogonal streets provide a regular pattern of pedestrian and vehicular connections C. The Mixed through this context and there is a consistent presence of alleys. Block sizes and shapes are consistent and utes posit un ough uns context and there is a consistent presente or aneys, brock stock and analysis are consistent in include detached sidewalks, tree lawns, street and surface parking, and landscaping in the front setback tion betw SECTION 7.1.3 BUILDING PLACEMENT AND LOCATION All building typically have consistent orientation and shallow front setbacks with parking at the rear and/or diverse streets SECTION 7.1.4 BUILDING HEIGHT

The Urban Center Neighborhood Context is characterized by moderate to high building heights to promote a dense urban character. Lower scale structures are typically found in areas transitioning to a less dense urban

There are high levels of pedestrian and bicycle use with the greatest access to multi-modal transportation



- Promotes dense mixed-use centers with moderate to high building heights.
- Prioritizes bike/ped mobility
- Permits temporary unlisted use permits

SECTION 7.1.5 MOBILITY

Process

Step	Date
PB notice	11/20/2017
Committee notice	11/27/2017
PB (Unanimous Recommendation of Approval)	12/6/2017
Committee	12/12/2017
Mayor-Council	12/12/2017
Ordinance Filing	12/14/2017
CC 1st Reading	12/18/2017
CC Public Hearing	1/8/2018



Registered Neighborhood Organizations

Denver Neighborhood Association, Inc.

Inter-Neighborhood Cooperation (INC)

Five Points Business District

United Community Action Network Inc.

North Neighborhoods Democratic Council

Cole Neighborhood Association

The Points Historical Redevelopment Corp

Denver Arts and Culture Initiative

Opportunity Corridor Coalition of United Residents



Review Criteria

Denver Zoning Code Review Criteria

- 1. Consistency with Adopted Plans
- 2. Uniformity of District Regulations
- 3. Further Public Health, Safety and Welfare
- 4. Justifying Circumstances
- 5. Consistency with Neighborhood Context, Zone District Purpose and Intent



Review Criteria

Denver Zoning Code Review Criteria

1. Consistency with Adopted Plans

Comprehensive Plan 2000

Blueprint Denver: A Land Use and Transportation Plan (2002)

River North Plan (2003)

Northeast Downtown Neighborhoods Plan (2011)

Elyria Swansea Neighborhood Plan (2015)

38th & Blake Station Area Height Amendments (2016)

- 2. Uniformity of District Regulations
- 3. Further Public Health, Safety and Welfare
- 4. Justifying Circumstances
- 5. Consistency with Neighborhood Context, Zone District Purpose and Intent



Comprehensive Plan 2000

- Land Use Strategy 3-B: Encourage quality infill development that is consistent with the character of the surrounding neighborhood; that offers opportunities for increased density and more amenities; and that broadens the variety of compatible uses. (p 60)
- Mobility Strategy 4-E: Continue to promote mixed-use development, which enables people to live near work, retail and services. (p 78)
- Legacies Strategy 3-A: Identify areas in which increased density and new uses are desirable and can be accommodated. (p 99)
- Vision of Success Congruency of land use and zoning: Ongoing clarification of the Zoning Ordinance in a process linked to a citywide land-use plan will eventually result in a built environment with greater overall urban design integrity, stronger connections among urban centers, and a richer and more diverse mix of uses within geographically proximate areas. (p 54)
- Vision of Success Compact Development: Development and redevelopment of urban centers present opportunities to concentrate population and land uses within a limited geographic space [and] will improve neighborhood cohesion, reduce urban sprawl and connect residents more directly to services and amenities within their immediate living environment. (p 55)

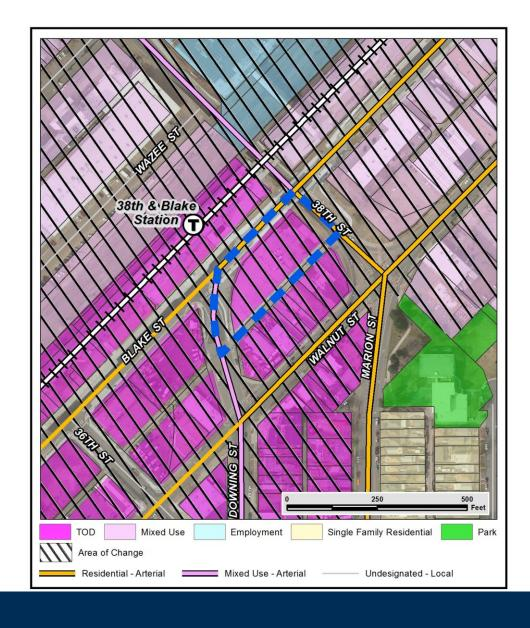


Blueprint Denver (2002) Land Use Concept:

- TOD
- Area of Change

Future Street Classification

- Residential Arterials (38th, Blake)
- Mixed Use Arterial (Downing)



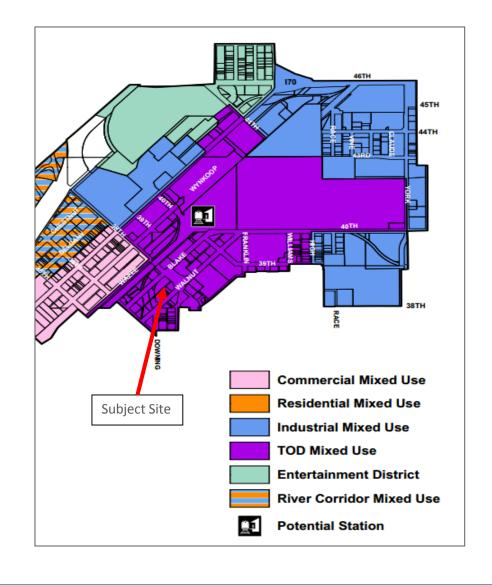


River North Plan

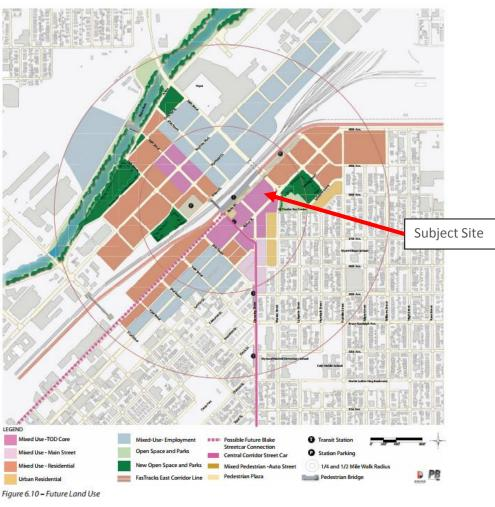
Land Use Concept:

Industrial Mixed Use

 Less-intense industrial, residential and commercial uses in proximity to higher-intensity Transit-Oriented Mixed Uses closer to the RTD station







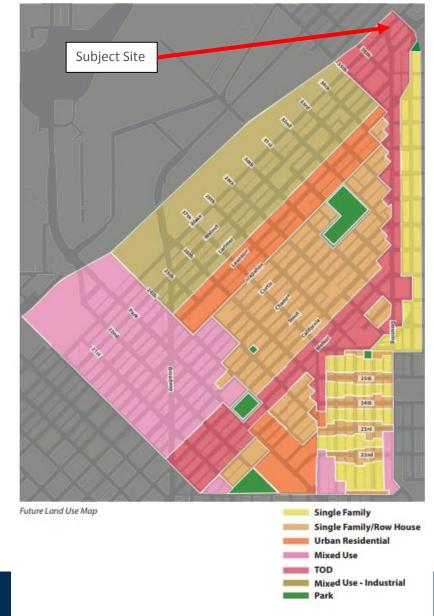
38th and Blake Station Area Plan

- Land Use Concept:
 - Mixed Use: TOD Core
 - Most intense residential and commercial uses, adjacent to station



Northeast Downtown Neighborhoods Plan

- Land Use Concept:
 - TOD
 - Allow taller general, shopfront and apartment building forms with higher densities.
 - Site building forms at the street with parking and access in the rear/off the alley.
 - Promote the use of design elements that link the building directly to the street environment, such as ground story activation, transparent window openings and doorways at the street.
 - Make use of design elements such as upper story setbacks, as necessary, at the street to maintain a comfortable pedestrian scale.
 - Allow a mix of uses within the area and within buildings

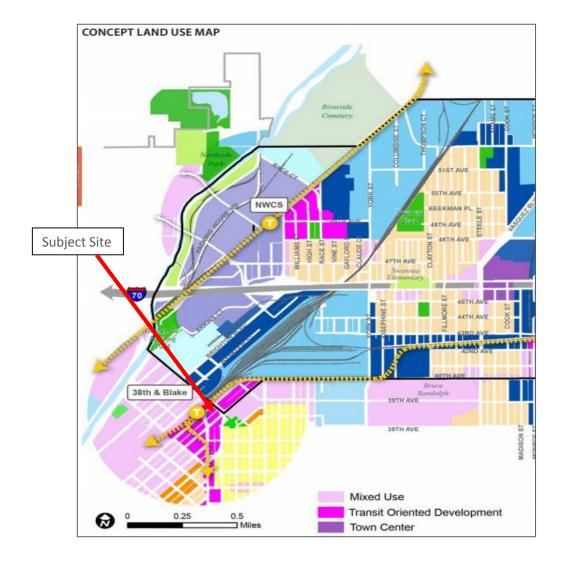




Elyria and Swansea Neighborhood Plan (2015)

Recommended "mixed use" for this area with focus on employment.

Notes that "pedestrian access is important within mixed-use areas"







38th and Blake Station Area Height Amendments

- •Maximum Base Height: 8 Stories
- •Maximum Incentive Height: 16 Stories

Overlays and Base Rezoning

- Consistent with recommended base rezoning
- Will allow use of overlays



Review Criteria

Denver Zoning Code Review Criteria

- 1. Consistency with Adopted Plans
- 2. Uniformity of District Regulations Request is consistent.
- Further Public Health, Safety and Welfare Implements adopted plans and policies for walkable development to support transitoriented redevelopment
- 4. Justifying Circumstances
 - The land or its surrounding environs has changed or is changing to such a degree that it is in the public interest to encourage a redevelopment of the area or to recognize the changed character of the area
 - River North area has seen considerable mixed-use infill and adaptive reuse
 - Activity and interest intensified with 2016 opening of A-Line station at 38th & Blake



Review Criteria

- 5. Consistency with Neighborhood Context, Zone District Purpose and Intent Industrial Neighborhood Context:
- Includes areas subject to transition from industrial to mixed-use.

 I-MX Industrial Mixed Use districts further refine context to include finer-grained areas where light industrial and residential uses are in close proximity



CPD Recommendation

<u>CPD recommends approval, based on finding all review criteria have been met</u>

- 1. Consistency with Adopted Plans
- 2. Uniformity of District Regulations
- 3. Further Public Health, Safety and Welfare
- 4. Justifying Circumstances
- 5. Consistency with Neighborhood Context, Zone District Purpose and Intent

