

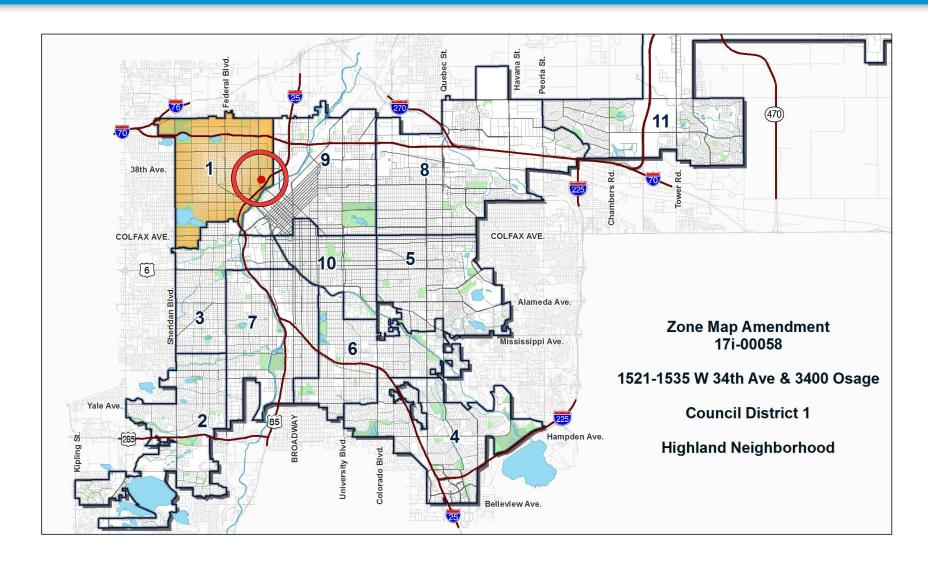
1521-1535 W. 34th Ave. & 3400 Osage St.

U-TU-B2, DO-4 to U-MX-2x

Denver City Council January 2, 2018



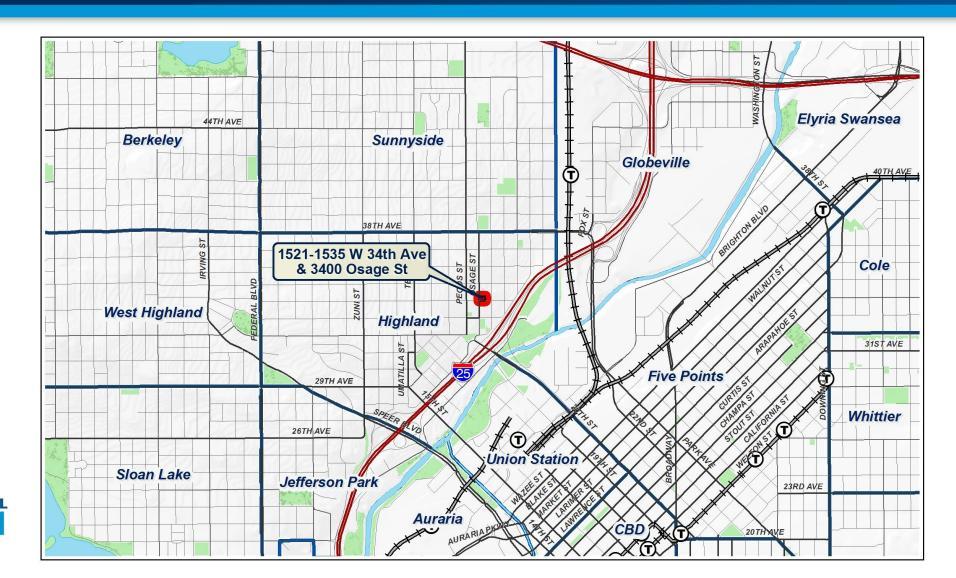
1521-1535 W. 34th Ave. & 3400 Osage St. U-TU-B2, DO-4 to U-MX-2x



DenverGov.org 311



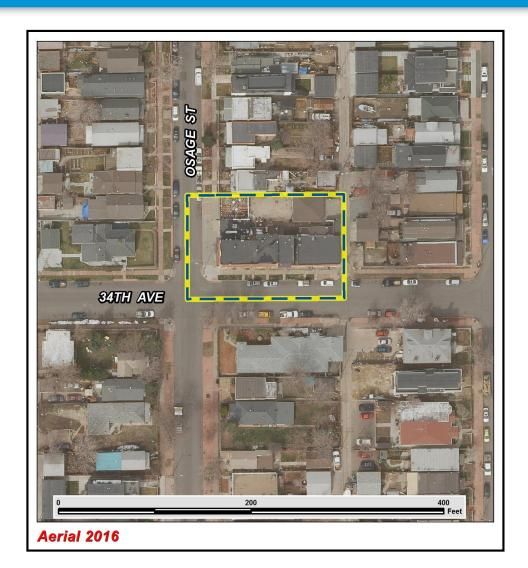
Highland Neighborhood



DenverGov.org 311







• NE Corner of 34th Ave. and Osage St.





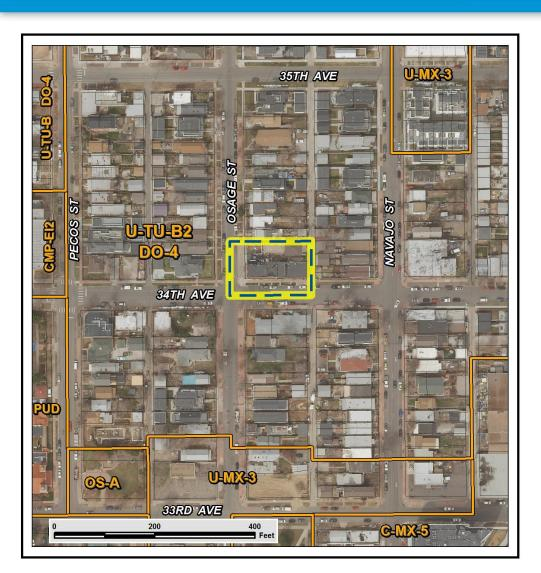


• Property:

- -9,298 sq ft
- Mixed use building
- Kobe An restaurant, residential units
- Applicant:
 - Requesting rezoning to align with existing uses
- Rezone from U-TU-B2, DO-4 to U-MX-2x



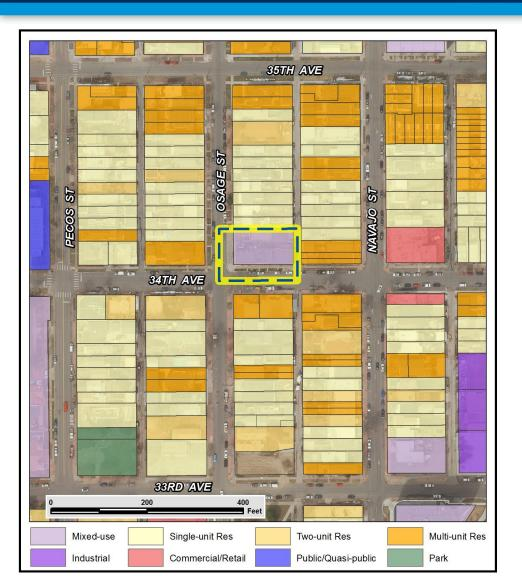
Existing Context – Zoning



- Site:
 - U-TU-B2, D0-4
- Surrounding Zoning:
 - North U-TU-B2, D0-4
 - South U-TU-B2, D0-4
 - East U-TU-B2, D0-4
 - West U-TU-B2, D0-4



Existing Context – Land Use



- Site Mixed-use
- North –Residential
- South Residential
- East Residential
- West Residential



Existing Context – Building Form/Scale







- Planning Board (November 1, 2017) 8-0
 vote for recommendation of approval
 - No public comment received
- Land Use, Transportation and Infrastructure
 Committee (November 21, 2017)
- City Council (January 2, 2018)
- Public comment
 - Letter of conditional support from HUNI





Denver Zoning Code Review Criteria

- 1. Consistency with Adopted Plans
- 2. Uniformity of District Regulations
- 3. Further Public Health, Safety and Welfare
- 4. Justifying Circumstances
- 5. Consistency with Neighborhood Context, Zone District Purpose and Intent



Review Criteria

Denver Zoning Code Review Criteria

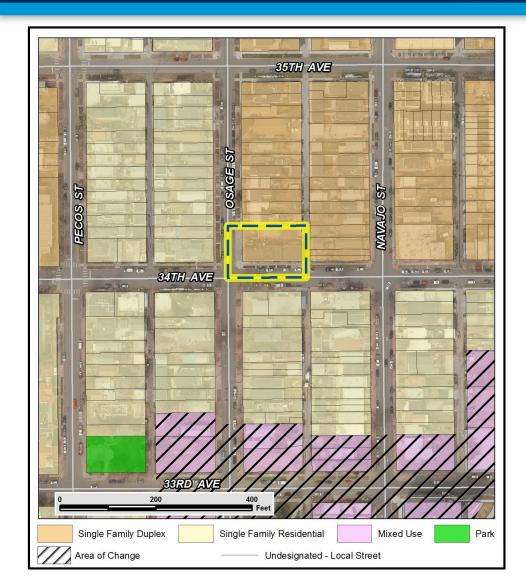
- 1. Consistency with Adopted Plans
 - Comprehensive Plan 2000
 - Blueprint Denver: A Land Use and Transportation Plan
 - Highland Neighborhood Plan
- 2. Uniformity of District Regulations
- 3. Further Public Health, Safety and Welfare
- 4. Justifying Circumstances
- 5. Consistency with Neighborhood Context, Zone District Purpose and Intent



Comprehensive Plan 2000

- Environmental Sustainability Strategy 2-F
- Land Use Strategy 3-B
- Land Use Strategy 3-D
- Mobility Strategy 4-E
- Economic Activity Strategy 5-A
- Neighborhoods Strategy 1-A





Blueprint Denver (2002)

- Land Use Concept:
 - Single Family Duplex
 - Moderately dense areas
 - Primarily residential but with some complementary, small-scale commercial uses
 - Area of Stability
- Future Street Classification:
 - W 34th & N Osage
 - Undesignated Local



Highland Neighborhood Plan (1986)

- Increase neighborhood employment opportunities
- Encourage a mixture of residential types and costs as a part of new development
- Improve and stabilize the condition of housing in Highland
- Encourage a variety of residential mixed use projects
- Infill developments should be compatible in character, provide appropriate buffering, be low traffic generators, including senior housing, mom and pop shops, low density multi-family housing



Highland Neighborhood Plan (1986)

- 34th Ave:
 - Encourage landscaping, upkeep, and police security
- Subarea 13:
 - Improve and stabilize residential areas
 - Encourage reuse of vacant or abandoned commercial structures
 - Discourage further industrial and commercial encroachment



Review Criteria

Denver Zoning Code Review Criteria

- 1. Consistency with Adopted Plans
- 2. Uniformity of District Regulations
 - Request is consistent
- 3. Further Public Health, Safety and Welfare
 - Implements adopted plans, facilitates reinvestment in existing business
- 4. Justifying Circumstances
 - Changed or Changing Condition: Redevelopment in surrounding area increases commercial demand
- 5. Consistency with Neighborhood Context, Zone District Purpose and Intent
 - U-MX-2x zone district promotes embedded mixed-use within neighborhoods



CPD Recommendation

- CPD recommends approval, based on finding all review criteria have been met
- 1. Consistency with Adopted Plans
- 2. Uniformity of District Regulations
- 3. Further Public Health, Safety and Welfare
- 4. Justifying Circumstances
- 5. Consistency with Neighborhood Context, Zone District Purpose and Intent