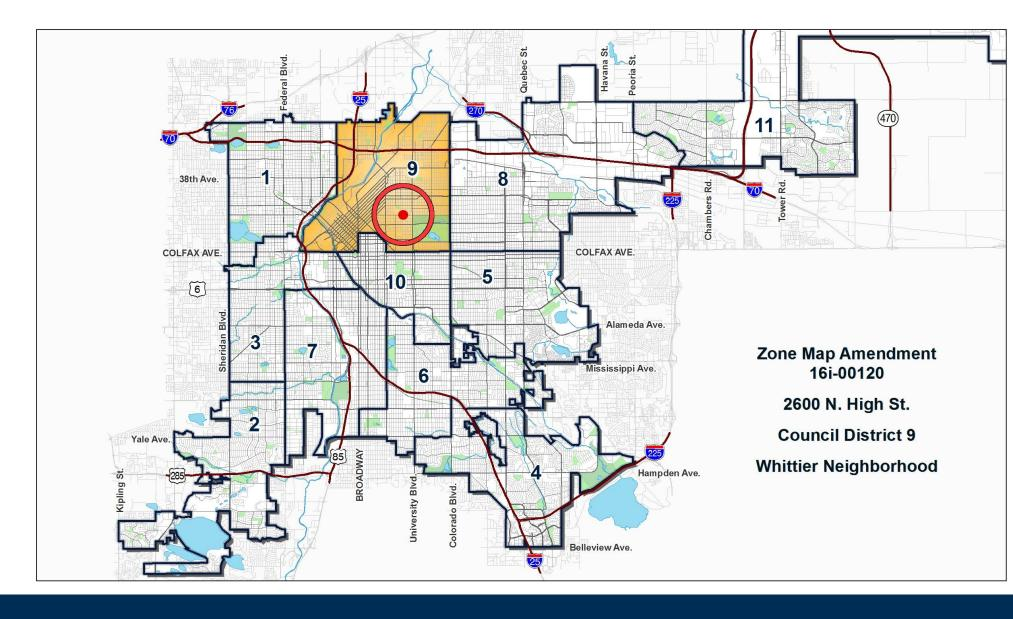
Official Map Amendment

#2016I-00120 rezoning 2600 High Street and 1919 E 26th Avenue from U-SU-B1 to U-MX-2x.

City Council February 12, 2018

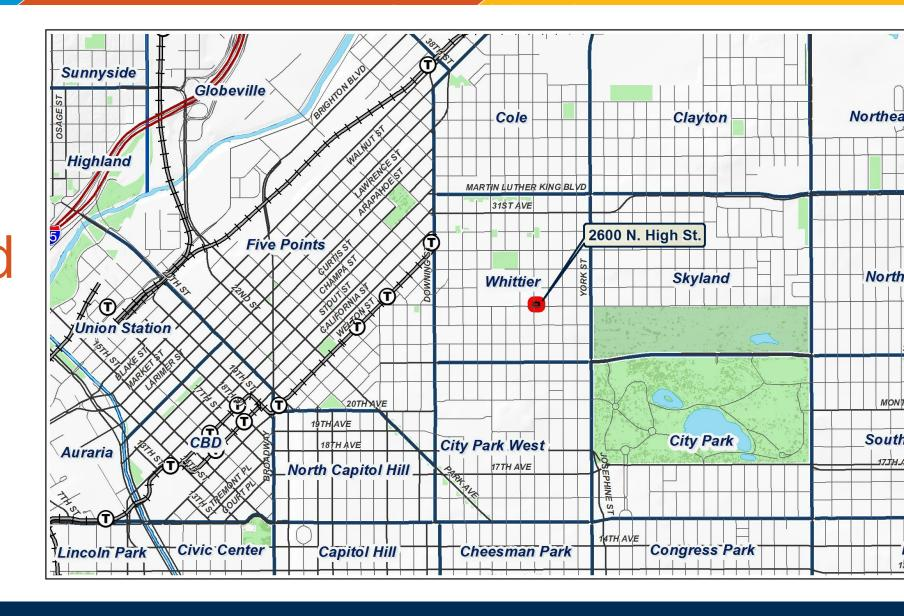


Council District 9

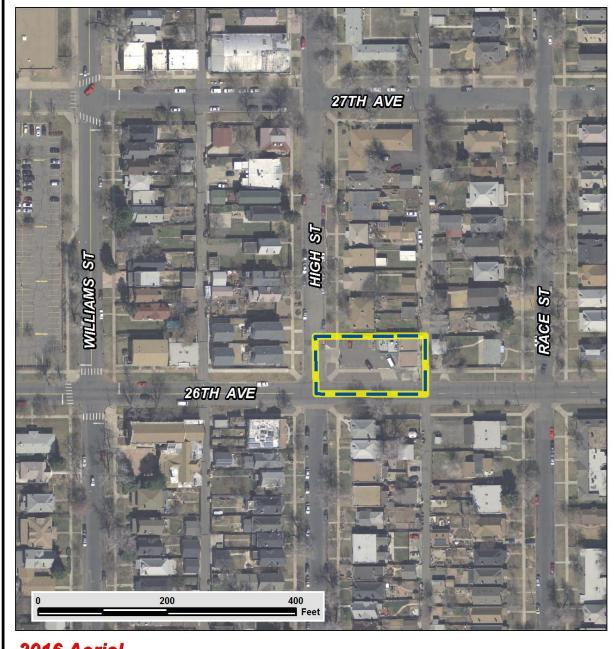




Whittier Neighborhood







Property Information

- 6,297 SF (.1 acres)
- Two commercial structures share parcel boundary

Proposal:

 Rezoning from U-SU-B1 to U-MX-2x to redevelop western parcel

Existing Context: Zoning

- Subject site: U-SU-B1
- Surrounding sites: U-SU-B1

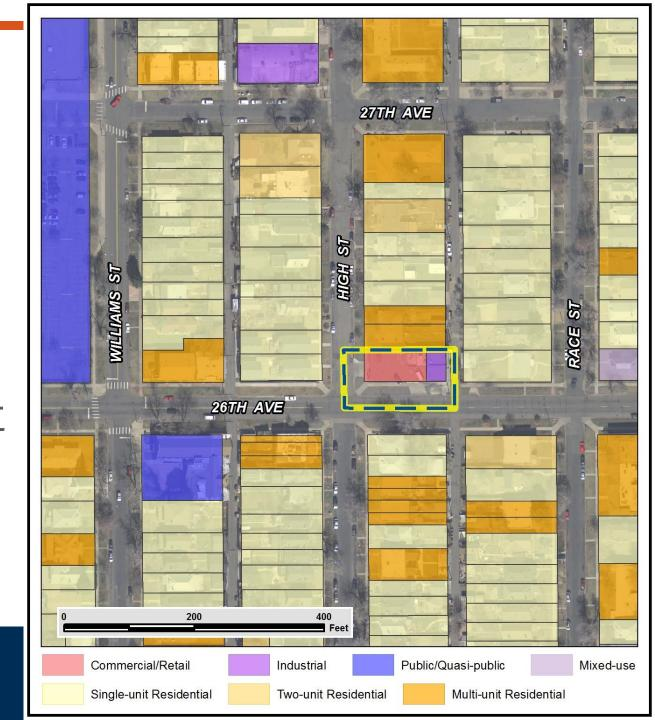





Existing Context: Land Use

- Subject Property:
 Commercial/Retail
- North: multi-unit residential
- West: single-unit residential
- South: single-unit, multi-unit residential
- East: single-unit residential





Existing Context - Form/Scale (Subject Property)





Existing Context - Form/Scale (Subject Property)





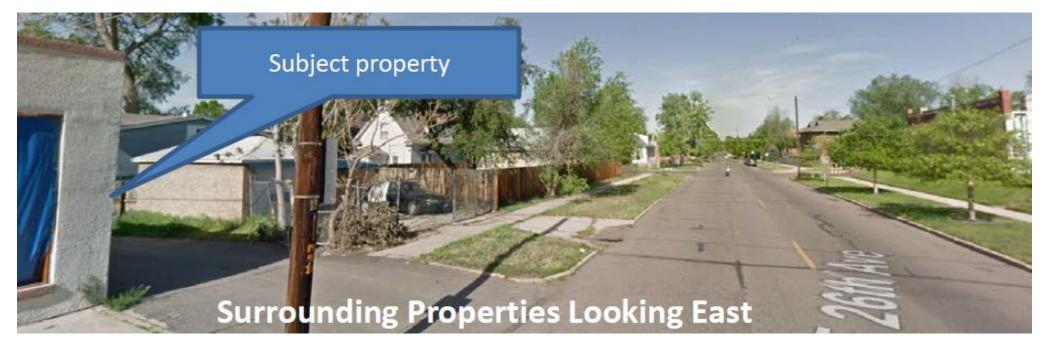


Existing Context - Form/Scale (Surrounding Properties)





Existing Context - Form/Scale (Surrounding Properties)





Proposal: U-MX-2x

Urban Neighborhood Context - Mixed Use -2 Stories Max



- Applies to small lots
- Embedded within neighborhoods
- Low scale building forms
- Lower intensity uses
 - Use list is limited to ensure compatibility with adjacent residential

Historic Context

Map of Nearby Commercial Sites with U-MX-2x Zoning



- 2600 High (ca 1953) originally a filling station, later a restaurant
- 1919 E 26th (ca 1901)
 warehouse
- 2010 DZC comprehensive rezoning:
 - From R-2 to U-SU-B1 in this vicinity
 - Most nearby embedded commercial rezoned to U-MX-2x in Whittier

Process

- Informational Notice: 10/23/17
- Planning Board: 12/6/17
 - Voted to Recommend Approval (6-1)
- LUTI Committee: 1/2/18
- City Council Public Hearing: 2/12/18



Public Outreach

- RNOs
 - The Points Historical Redevelopment Corp, Five Points Business District, City Park Friends and Neighbors, Whittier Neighborhood Association, Denver Neighborhood Association, Inter-Neighborhood Cooperation
- Whittier RNO Letter of Support
- One resident letter of opposition; property should be left with current residential zoning



Review Criteria

- 1. Consistency with Adopted Plans
- 2. Uniformity of District Regulations
- 3. Further Public Health, Safety and Welfare
- 4. Justifying Circumstances
- 5. Consistency with Neighborhood Context, Zone District Purpose and Intent



Review Criteria: Consistency with Adopted Plans

Comprehensive Plan 2000

- Environmental Sustainability Strategy 2-F
- Land Use Strategy 3-B
- Land Use Strategy 3-D
- Mobility Strategy 4-E
- Economic Activity Strategy 5-A



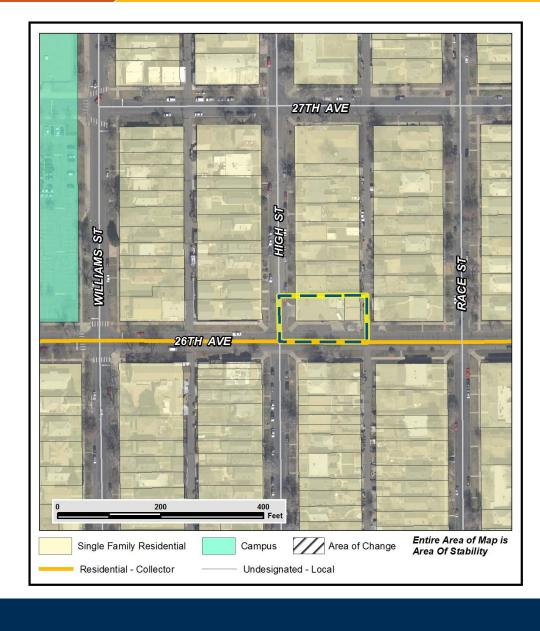
Review Criteria

- 1. Consistency with Adopted Plans
 - Comprehensive Plan 2000
 - Blueprint Denver (2002)
 - Whittier Neighborhood Plan (2000)
- 2. Uniformity of District Regulations
- 3. Further Public Health, Safety and Welfare
- 4. Justifying Circumstances
- 5. Consistency with Neighborhood Context, Zone District Purpose and Intent



Blueprint Denver (2002)

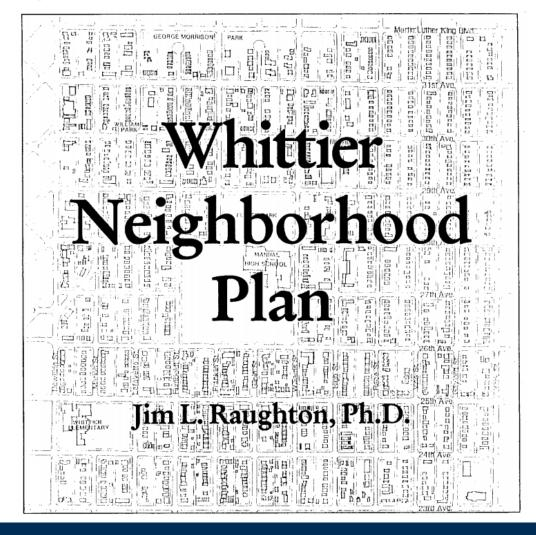
- Street Classifications
 - 26th Ave: Residential Collector
 - High: Undesignated- Local
- Area of Stability
 - Maintain character while accommodating some redevelopment at appropriate locations
- Single Family Residential
 - Employment base significantly smaller than the housing base
 - Single family homes as the predominant residential type





Whittier Neighborhood Plan (2000)

- Encourage effective use and redevelopment of underutilized commercial facilities
- Encourage retail services in existing non-conforming commercial buildings





Review Criteria

- 1. The proposed Consistency with Adopted Plans
- 2. Uniformity of District Regulations
 - Request is consistent
- 3. Further Public Health, Safety and Welfare
 - Implements adopted plans and allows more opportunity for investment than current zoning
- 4. Justifying Circumstances
 - Changed or Changing Conditions: Nearby redevelopment, closure of businesses from original filling station
- 5. Consistency with Neighborhood Context, Zone District Purpose and Intent
 - U-MX-2x zoning would allow low-scale buildings and uses consistent with the purpose and intent of the zone district for neighborhood scale uses



CPD Recommendation

CPD recommends approval, based on finding that all review criteria have been met

- 1. Consistency with Adopted Plans
- 2. Uniformity of District Regulations
- 3. Further Public Health, Safety and Welfare
- 4. Justifying Circumstances
- 5. Consistency with Neighborhood Context, Zone District Purpose and Intent

