City Council Land Use, Transportation, and Infrastructure Committee

March 13, 2018

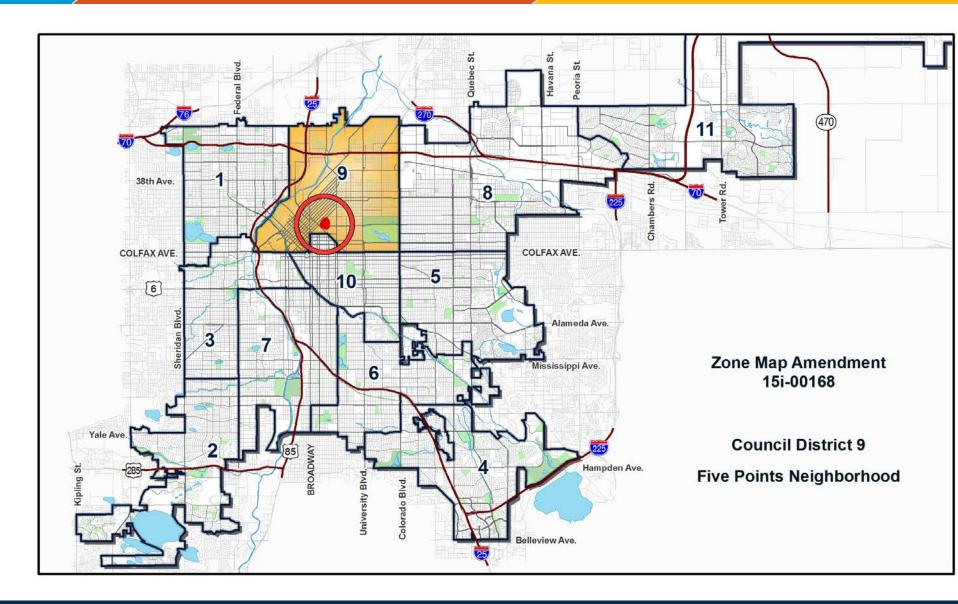


CONNECT WITH US 311 | POCKETGOV | DENVERGOV.ORG | DENVER 8 TV

Legislative Map Amendment #2015I-00168 for multiple properties located at and around 25th and Glenarm Pl. from G-MU-3, UO-3 and R-3, UO-3 to U-RH-2.5, UO-3

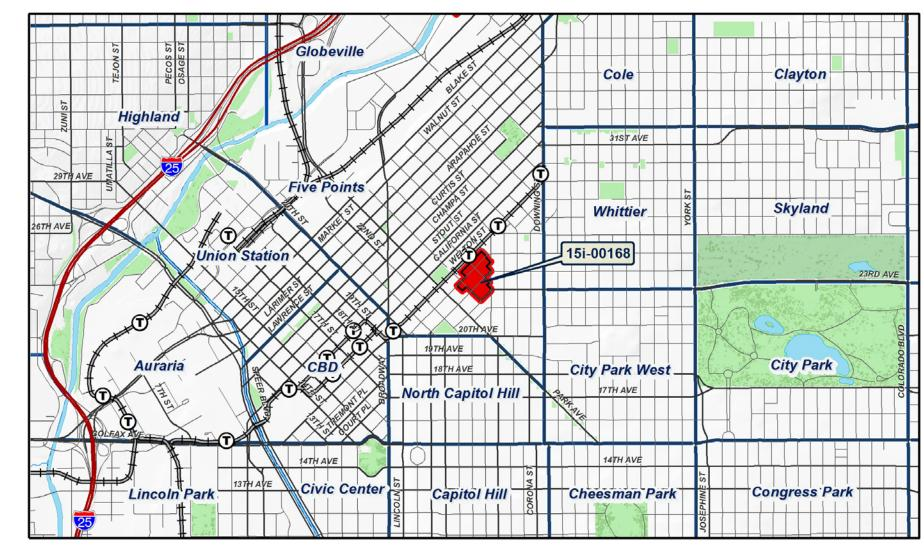


Council District 9

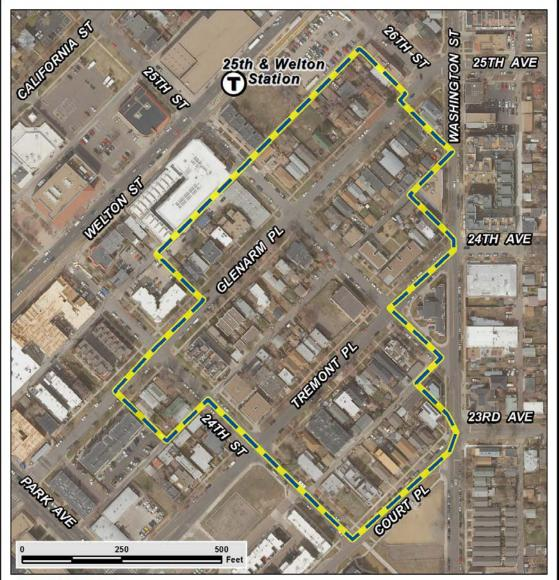




Whittier Neighborhood







2016 Aerial

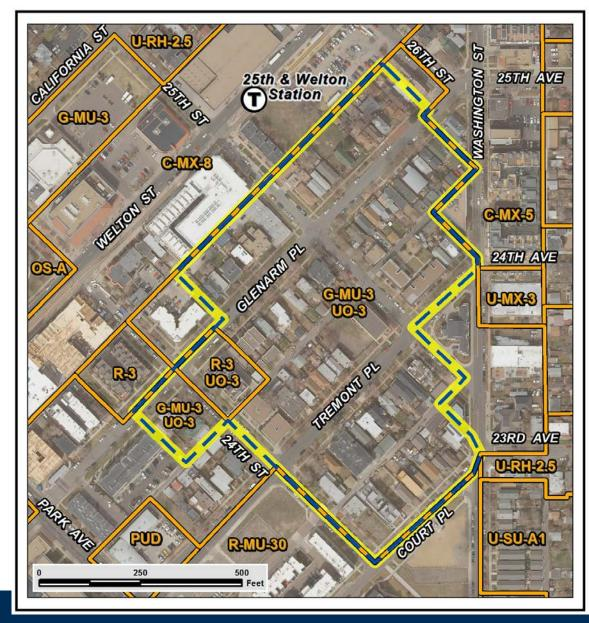


- Request Area: Approximately 12 acres
- Proposal: Legislative rezoning from G-MU-3/UO-3, R-3/UO-3 to U-RH-2.5/UO-3
- Purpose: Align building heights with adopted plan recommendations

Existing Context: Zoning

- Subject area:
 - G-MU-3, UO-3
 - R-3, UO-3

• Surrounding Properties: o C-MX-5, C-MX-8, R-MU-30





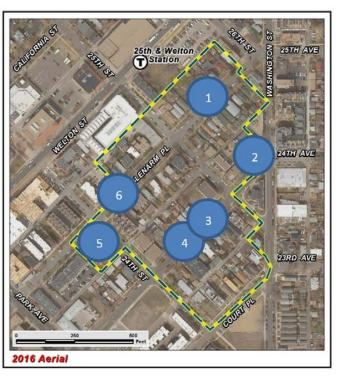
Existing Context: Land Use

- Subject Area:
 - Mix of all residential types
 - Some mixed use
- Surrounding Properties:
 - Office
 - Mixed Use
 - Multi-Unit Residential






Existing Context – Form/Scale (Subject Area)



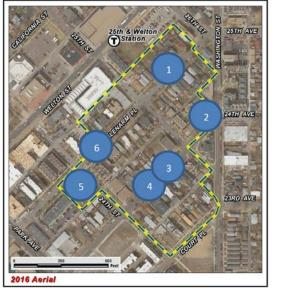








Existing Context – Form/Scale (Subject Area)

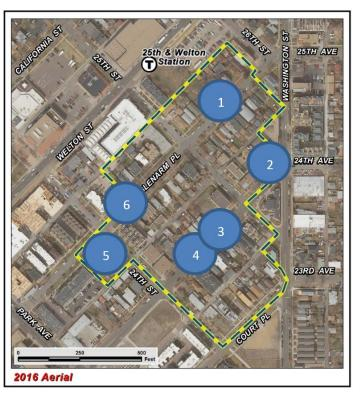








Existing Context – Form/Scale (Subject Area)

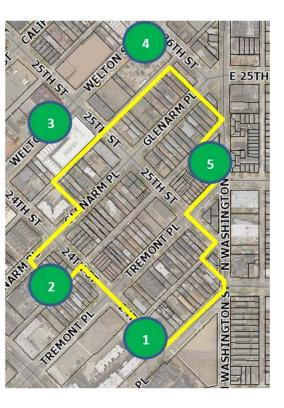









Existing Context – Form/Scale (Surrounding Area)









Existing Context – Form/Scale (Surrounding Area)



THE MILE HIGH CITY







Existing: G-MU-3

General Urban Neighborhood Context – Multi-unit–3 Stories Max

- Multi-unit Residential
- ARTICLE 6. GENERAL URBAN (G-) NEIGHBORHOOD CONTEXT



- Allows up to 3 stories in the Urban House, Duplex, Garden Court, Row House, and Apartment building forms
- <u>Allows up to 40'</u> building height in Row House building form



Proposal: U-RH-2.5

Urban Neighborhood Context – Multi-unit–2.5 Stories Max

- Multi-unit Residential
- ARTICLE 5. URBAN (U-) NEIGHBORHOOD CONTEXT

- <u>Allows up to 2.5 stories</u> in the Urban House, Duplex, Tandem House, Row House, and Garden Court building forms
- Also allows Detached Accessory Dwelling Units
- <u>Allows up to 35'</u> building height in Row House building form



Process

- Informational Notice: 1/11/18
- Planning Board Notice Posted: 02/05/18
- Planning Board Public Hearing: 02/21/18
 - Recommended approval 9-0
- LUTI Committee: 03/13/18
- City Council Public Hearing: 04/23/18



Public Outreach

- RNOs
 - Welton Corridor Property Owners, Curtis Park Neighbors, The Points Historical Redevelopment Corp, Five Points Business District, Uptown on the Hill, Center City Denver Residents Organization, Opportunity Corridor Coalition of United Residents, Rio Norte, Denver Arts and Culture Initiative, Old San Rafael Neighborhood Association, Capitol Hill United Neighborhoods, Inc., Enterprise Hill Homeowners Association, Inter-Neighborhood Cooperation (INC)
- Six comment letters received in support, one in opposition
- Letter of support for U-RH-2.5 from Curtis Park Neighbors, Inc.



Review Criteria

- 1. Consistency with Adopted Plans
- 2. Uniformity of District Regulations
- 3. Further Public Health, Safety and Welfare
- 4. Justifying Circumstances
- 5. Consistency with Neighborhood Context, Zone District Purpose and Intent



Review Criteria

- 1. Consistency with Adopted Plans
 - Comprehensive Plan 2000
 - Blueprint Denver (2002)
 - Northeast Downtown Neighborhoods Plan (2011)

2. Uniformity of District Regulations

3. Further Public Health, Safety and Welfare



Review Criteria: Consistency with Adopted Plans

Comprehensive Plan 2000

Policies related to encouraging infill development that is consistent with neighborhood character:

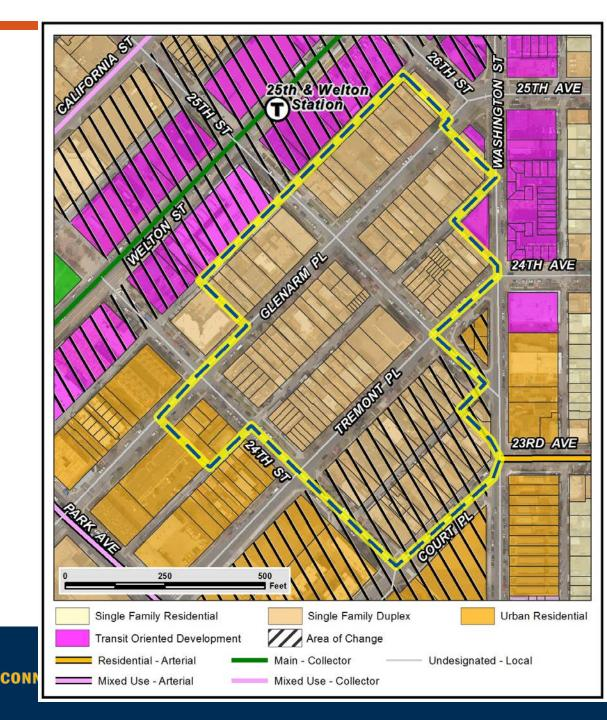
- Residential Neighborhoods Objective 3: (p. 59)
- Residential Neighborhoods Strategy 3B: (p. 59)
- City of Neighborhoods Objective 1: (p. 149)
- City of Neighborhoods Strategy 1A: (p. 149)



Blueprint Denver (2002)

- Area of Change
 - –Accommodate investment and redevelopment
- Area of Stability

 Promote maintenance of neighborhood character





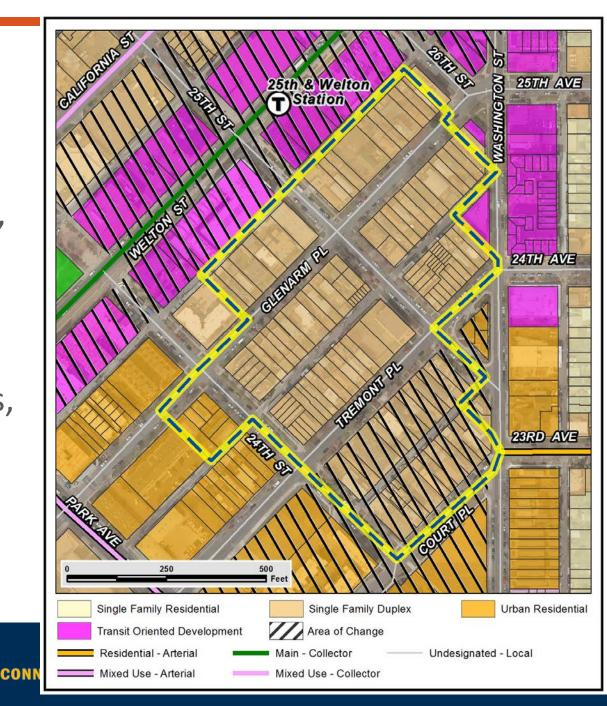
Blueprint Denver (2002)

- Single Family Duplex
 - Moderately dense mix of housing types, including single-family houses, duplexes, townhouses and small apartment buildings

o Urban Residential

 Higher intensity mix of housing types, including historic single-family houses, duplexes, townhouses small multi-family apartments and sometimes high-rise residential structures

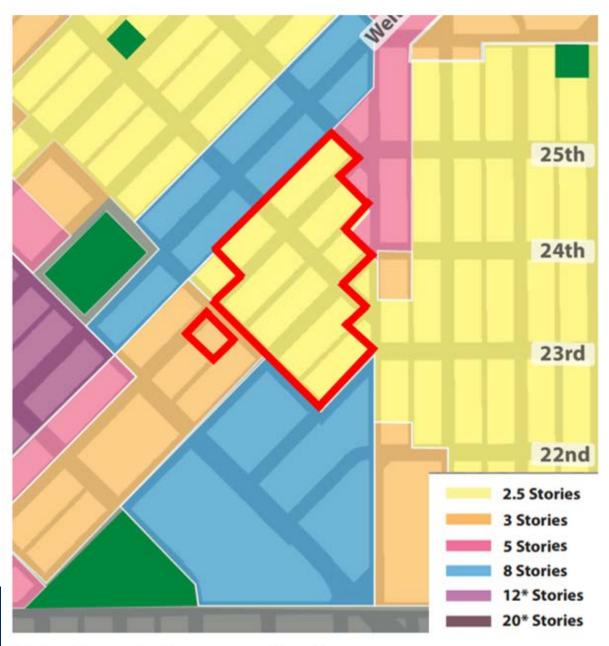




Concept Building Heights Map

Northeast Downtown Neighborhoods Plan (2011)

Concept building height of 2.5 stories





Note: boundaries approximate

Recommended Future Land Use Map

Northeast Downtown Neighborhoods Plan (2011)


- Single Family/Row House
- Urban Residential
- Land use descriptions align with Blueprint Denver (Single Family/Duplex, Urban Residential)





Northeast Downtown Neighborhoods Plan (2011)

- Enterprise Hill: reinforce existing development scale (p. 88)
- Protect neighborhood fabric and maintain character (p. 10)
- Make use of upper story setbacks to minimize massing where appropriate (p. 18)





Review Criteria

- 1. Consistency with Adopted Plans
- 2. Uniformity of District Regulations
 - Request is consistent with a standard zone district
- 3. Further Public Health, Safety and Welfare
 - Implements adopted plans, allows reinvestment while maintaining neighborhood character related to building height and massing



CPD Recommendation

- <u>CPD recommends approval, based on finding that all</u> <u>review criteria have been met</u>
- 1. Consistency with Adopted Plans
- 2. Uniformity of District Regulations
- 3. Further Public Health, Safety and Welfare

