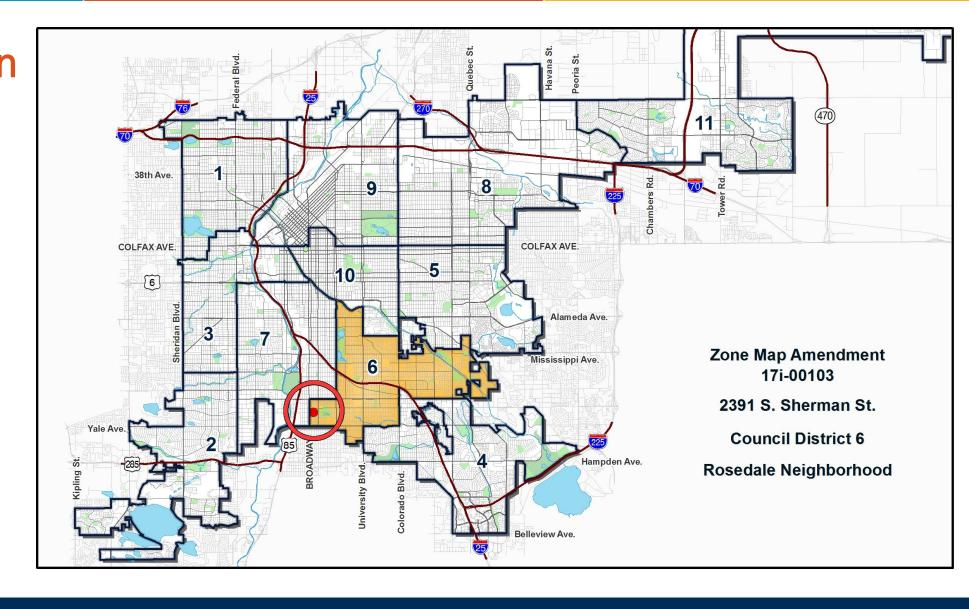
Official Map Amendment

#2017I-00103 rezoning 2391 S. Sherman St. from U-SU-B1 to U-TU-B.

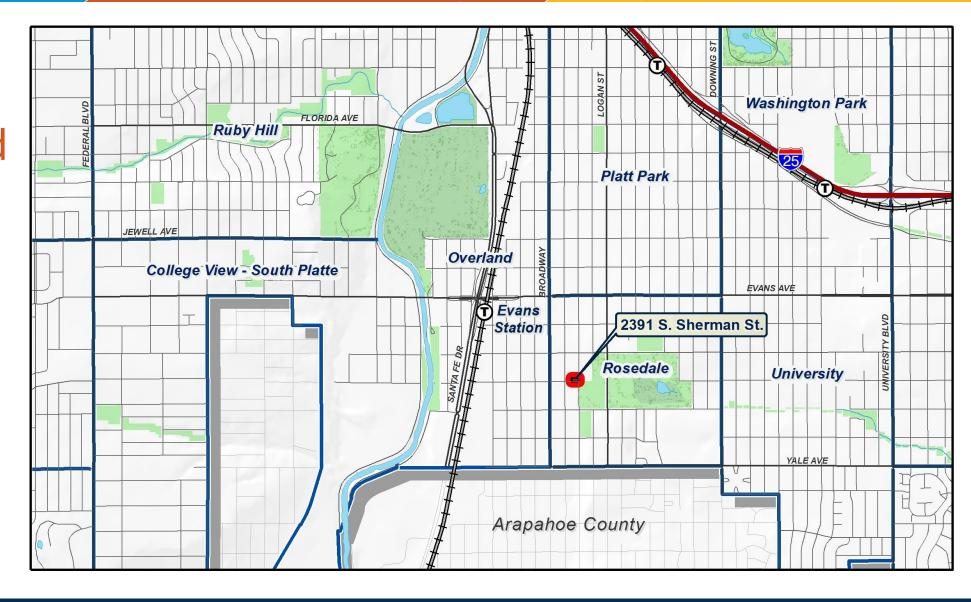


2391 S. Sherman St. U-SU-B1 to U-TU-B





Rosedale Neighborhood







Location

- Rosedale Park
- Just East of Broadway
- 6,250 square feet
- Single-unit house

Proposal:

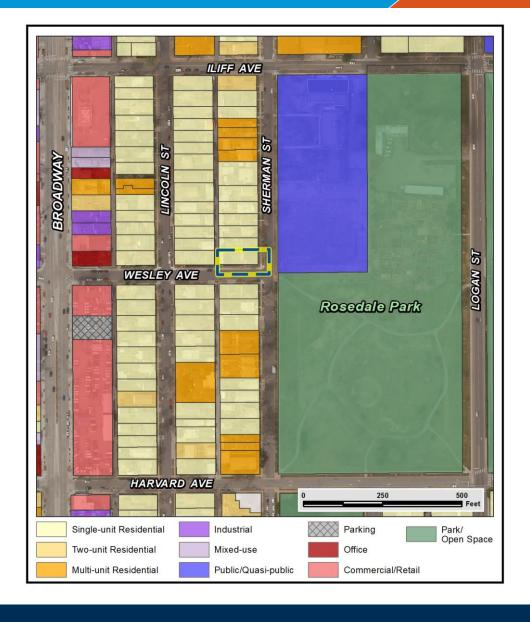
- Rezoning from U-SU-B1 to U-TU-B
- Requesting rezoning to build duplex



Existing Context: Zoning

- Subject site: U-SU-B1
- Surrounding Properties:
 - North- U-SU-B1
 - East U-SU-B1, OS-A
 - South -U-SU-B1
 - West U-SU-B1

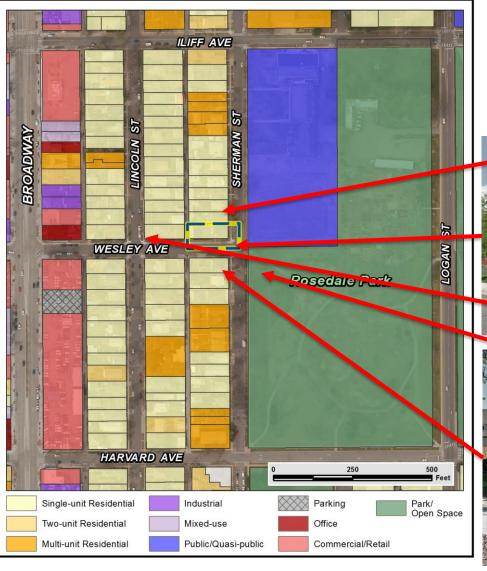




Existing Context: Land Use

- Subject Property: Single-unit house
- North: Single-unit house
- East: Vacant school, park
- South: Single-unit house
- West: Single-unit house





Existing Context: Building Form/Scale











Process

- Planning Board (March 21, 2018)
 - 9-0 vote for recommendation of approval
 - 1 member of the public spoke
- Land Use, Transportation and Infrastructure Committee (April 3, 2018)
- City Council (Tentative: May 14, 2018)
- Public comment
 - No other public comment



Review Criteria

- 1. Consistency with Adopted Plans
- 2. Uniformity of District Regulations
- 3. Further Public Health, Safety and Welfare
- 4. Justifying Circumstances
- 5. Consistency with Neighborhood Context, Zone District Purpose and Intent



Review Criteria

- 1. Consistency with Adopted Plans
 - Comprehensive Plan 2000
 - Blueprint Denver (2002)
 - Evans Station Area Plan (2009)
- 2. Uniformity of District Regulations
- 3. Further Public Health, Safety and Welfare
- 4. Justifying Circumstances
- 5. Consistency with Neighborhood Context, Zone District Purpose and Intent

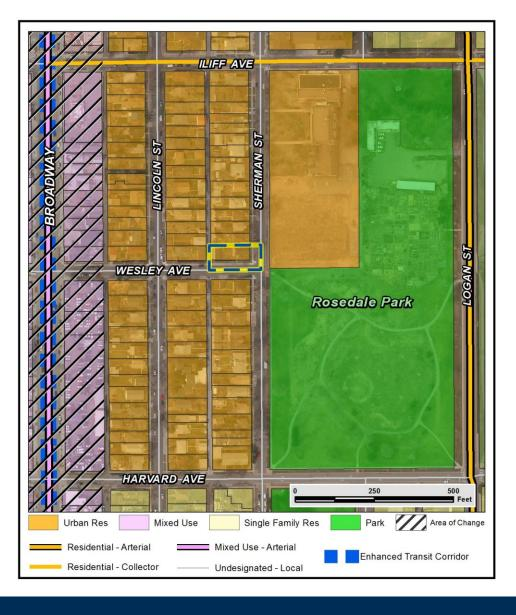


Review Criteria: Consistency with Adopted Plans

Comprehensive Plan 2000

- Environmental Sustainability Strategy 2-F
- Land Use Strategy 3-B
- Legacies Strategy 3-A
- Neighborhoods Strategy 1-E





Blueprint Denver (2002)

- Urban Residential
 - Single-family houses, townhouses, small multi-family apartments, high-rise residential structures
- Area of Stability
 - Maintain character while accommodating new development
- Undesignated Local
 - Providing local access

Mixed-Use - Main Street Mixed-Use Residential Urban Residential Single Family-Duplex Single Family

Evans Station Area Plan (2009)

- Urban Residential
 - Mix of low and medium-density housing types including single-family houses,
 ADUs, duplexes, and row houses
 - Increase the supply of housing including for sale and rental housing of varying types and at a variety of price points
 - New zoning districts should promote diverse housing choice integrated with employment and shopping opportunities

Review Criteria

- 1. Consistency with Adopted Plans
- 2. Uniformity of District Regulations
 - Request is consistent
- 3. Further Public Health, Safety and Welfare
 - Implements adopted plans, provide additional housing
- 4. Justifying Circumstances
 - Changed or Changing Conditions: Investment along Broadway and in Evans Station Area
- 5. Consistency with Neighborhood Context, Zone District Purpose and Intent
 - U-TU-B "promote and protect residential neighborhoods within the character of the Urban Neighborhood Context"



CPD Recommendation

CPD recommends approval, based on finding that all review criteria have been met

- 1. Consistency with Adopted Plans
- 2. Uniformity of District Regulations
- 3. Further Public Health, Safety and Welfare
- 4. Justifying Circumstances
- 5. Consistency with Neighborhood Context, Zone District Purpose and Intent

