

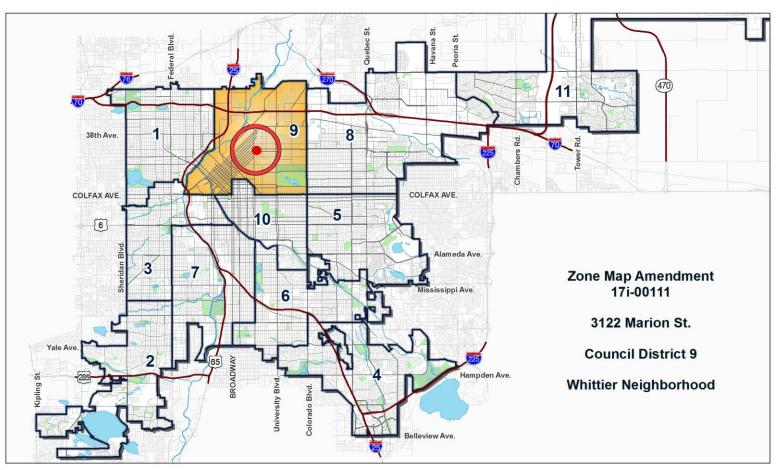
3122 Marion St

U-SU-B1 to U-SU-A1



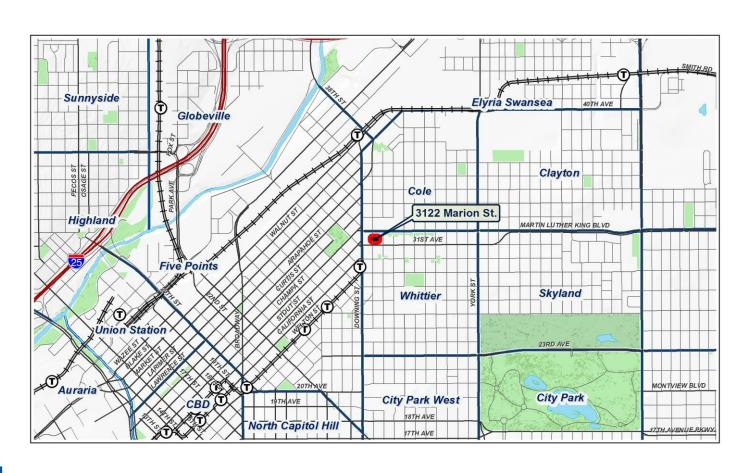


3122 Marion St U-SU-B1 to U-SU-A1



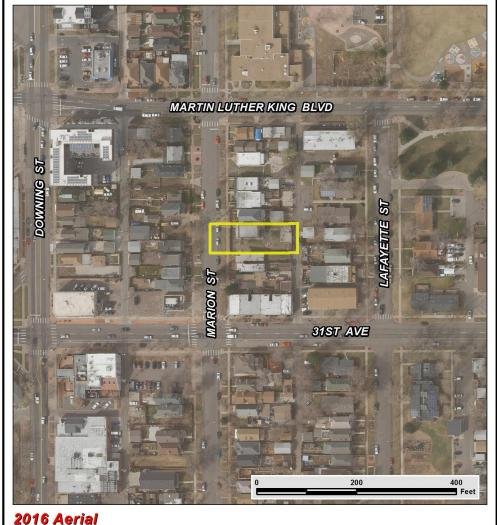


Whittier Neighborhood







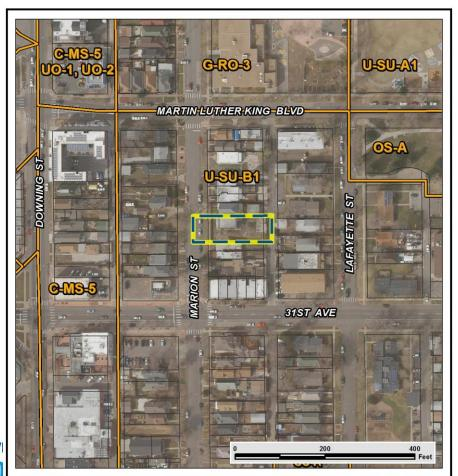


- One block east of Downing St
- One block south of Martin Luther King Blvd

FOR CITY SERVICES VISIT **DenverGov.org**







- Property:
 - Approx. 7,375 sf
 - Single unit structure
- Applicant:
 - Requesting rezoning to allow development of a second single unit house
- Rezone from U-SU-B1 to U-SU-A1



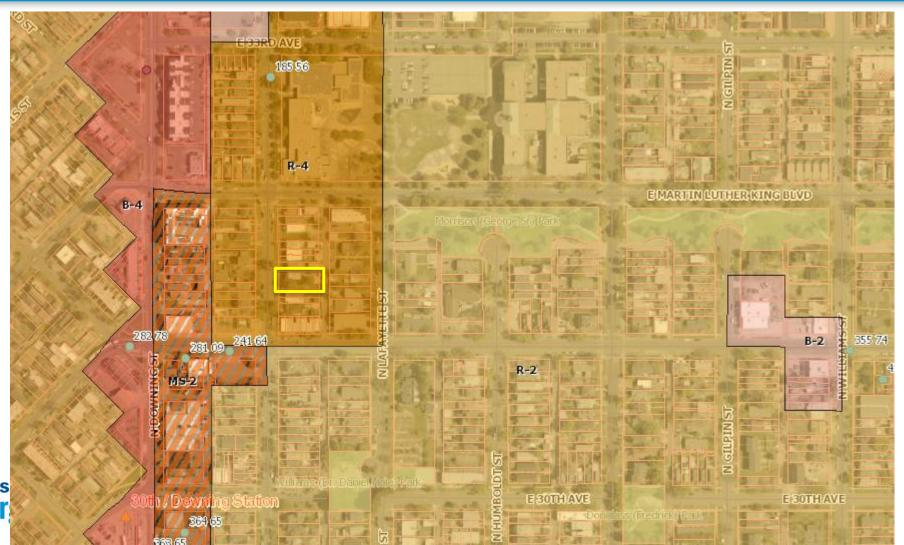
Existing Context – Zoning



 North, south, east and west: U-SU-B1

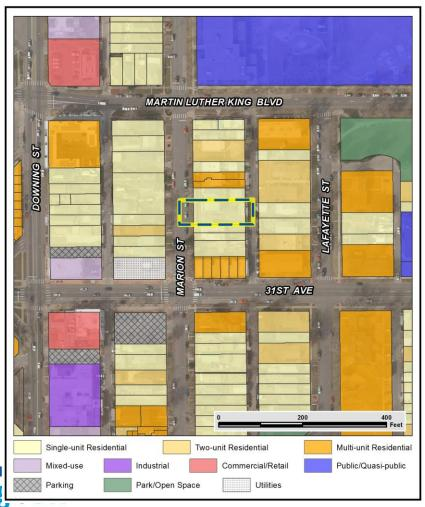


Existing Context – Former Ch 59 Zoning





Existing Context – Land Use



- Site is currently Single Family
- Surrounding blocks is a mix of single-unit, two-unit and multifamily
- To the west along
 Downing is a mix of retail and residential



Existing Context – Building Form/Scale







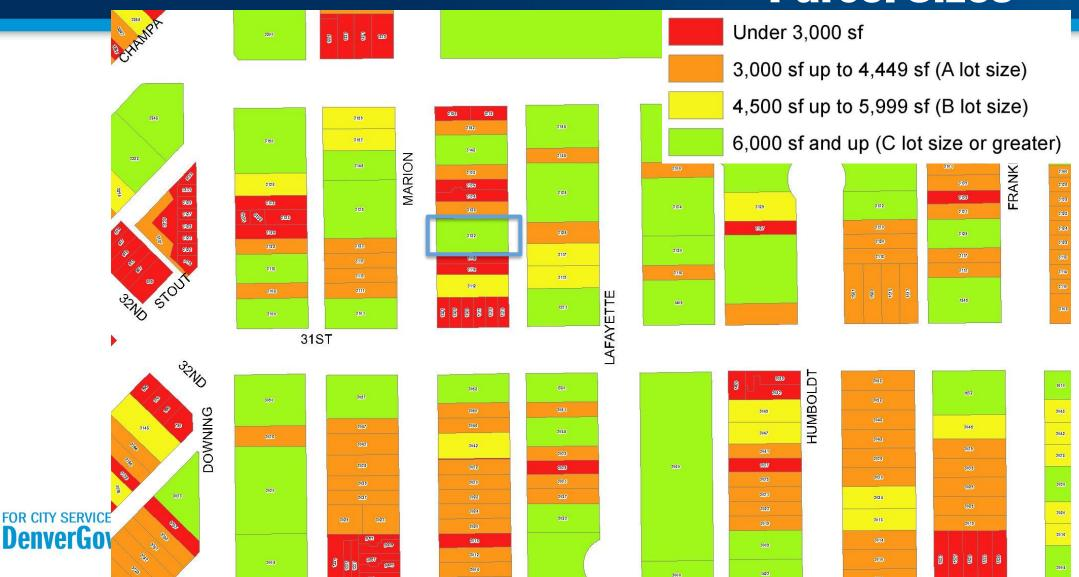


Existing Context – Building Form/Scale





Existing Context – Parcel Sizes







- Planning Board February 7th
 - Unanimous recommendation of approval
- Land Use, Transportation and Infrastructure
 Committee –3/6
- City Council -4/16
- Public Outreach
 - Notification signs posted on property 3/26
 - One letter of opposition received from a neighborhood resident





- 1. Consistency with Adopted Plans
- 2. Uniformity of District Regulations
- 3. Further Public Health, Safety and Welfare
- 4. Justifying Circumstances
- Consistency with Neighborhood Context,Zone District Purpose and Intent





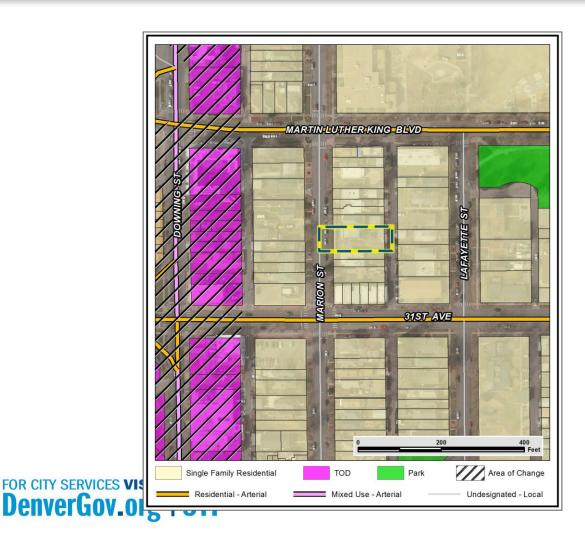
- 1. Consistency with Adopted Plans
 - Comprehensive Plan 2000
 - Blueprint Denver: A Land Use and Transportation Plan
 - Northeast Downtown Neighborhoods Plan (2011)
 - Whittier Neighborhood Plan (2000)
- 2. Uniformity of District Regulations
- 3. Further Public Health, Safety and Welfare
- 4. Justifying Circumstances
- 5. Consistency with Neighborhood Context, Zone District Purpose and Intent



Comprehensive Plan 2000

- Environmental Sustainability Strategy 2-F Conserve land by promoting infill development with Denver at sites where services and infrastructure are already in place; designing mixed use communities and reducing sprawl so that residents can live, work and play within their own neighborhoods.
- Land Use Strategy 3-B Encourage quality infill development that is consistent with the character of the surrounding neighborhood; that offers opportunities for increased density and more amenities; and that broadens the variety of compatible uses.
- Legacies 3-A Identify areas in which increased density and new uses are desirable and can be accommodated.





Blueprint Denver (2002)

- Land Use Concept:
 - Single FamilyResidential
 - Single family residential is the predominant residential type
 - Area of Stability



Northeast Downtown Neighborhoods Plan (2011)

- Concept Land Use: Single Family Residential
- Recommendations for Low Intensity Development in Residential Neighborhoods:
 - Maintain the current mix of low scale building forms such as urban house, duplex and rowhouse.
 - Allow new development to replicate existing development patterns, including small lots, shallow setbacks and high building coverage with parking and access in the rear/off the alley...



Whittier Neighborhood Plan (2000)

- The plan identifies that "maintenance of a strong, diverse, low-density residential neighborhood is the central goal raised by residents."
- Acknowledges that the neighborhood is almost fully developed and that as changes occur, additions to the neighborhood should complement the existing character.





- 1. Consistency with Adopted Plans
 - CPD finds the rezoning is consistent with Comprehensive Plan 2000, Blueprint Denver: A Land Use and Transportation Plan, and the Jefferson Park Neighborhood Plan
- 2. Uniformity of District Regulations
- 3. Further Public Health, Safety and Welfare
- 4. Justifying Circumstances
- 5. Consistency with Neighborhood Context, Zone District Purpose and Intent





- 1. Consistency with Adopted Plans
- 2. Uniformity of District Regulations
- 3. Further Public Health, Safety and Welfare
- 4. Justifying Circumstances
 - The land or its surrounding environs has changed or is changing to such a degree that it is in the public interest to encourage a redevelopment of the area or to recognize the changed character of the area.
- 5. Consistency with Neighborhood Context, Zone District Purpose and Intent





- 1. Consistency with Adopted Plans
- 2. Uniformity of District Regulations
- 3. Further Public Health, Safety and Welfare
- 4. Justifying Circumstances
- 5. Consistency with Neighborhood Context, Zone District Purpose and Intent

Review Criteria: Consistency with Neighborhood Context, DENVER THE MILE HIGH CITY Zone District Purpose and Intent





CPD Recommendation

CPD recommends approval, based on finding all review criteria have been met

- 1. Consistency with Adopted Plans
- 2. Uniformity of District Regulations
- 3. Further Public Health, Safety and Welfare
- 4. Justifying Circumstances
- 5. Consistency with Neighborhood Context, Zone District Purpose and Intent

