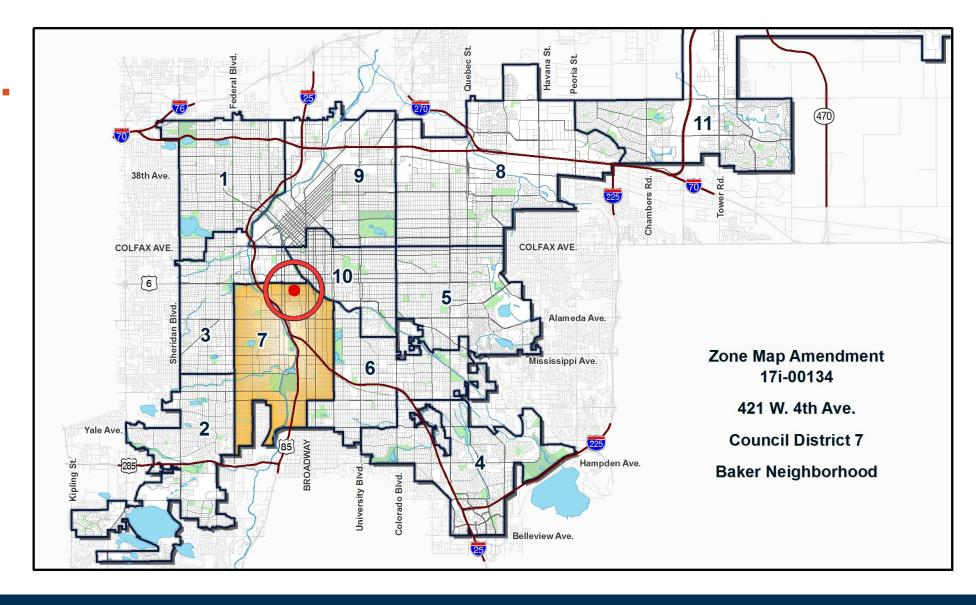
# Official Map Amendment

#2017I-00134 rezoning 421 W. 4<sup>th</sup> Avenue from U-RH-2.5 to U-MX-2.



# **421** W. 4<sup>th</sup> Ave. U-RH-2.5 to U-MX-2

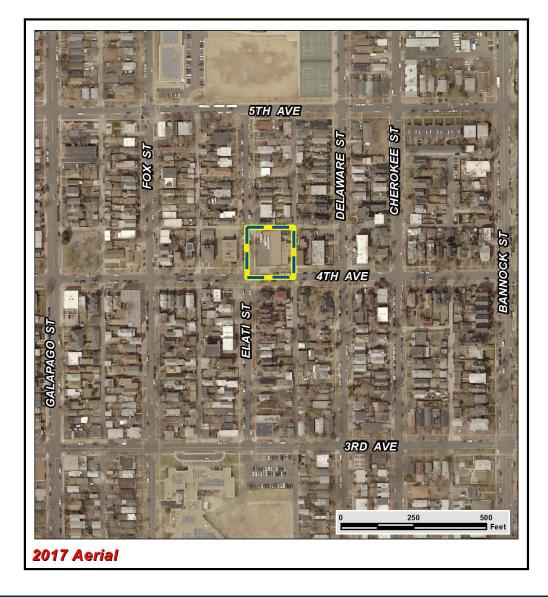




# Baker Neighborhood





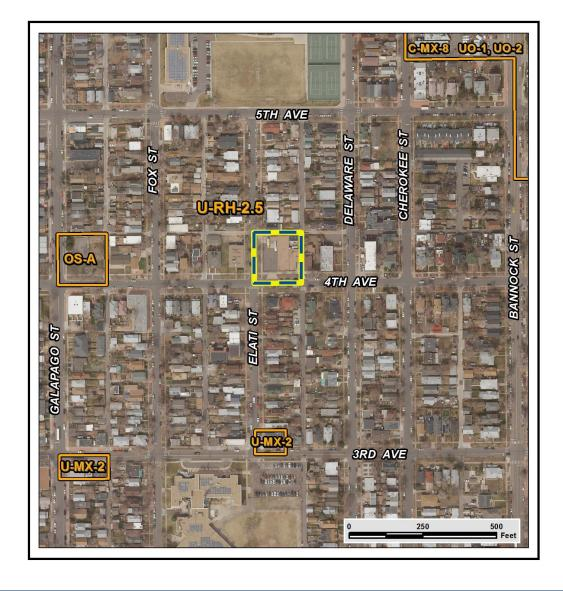


#### Location

- Baker neighborhood
- Corner of 4<sup>th</sup> Ave. & Elati St.
- 15,625 square feet
- Vacant former fortune cookie factory

#### **Proposal:**

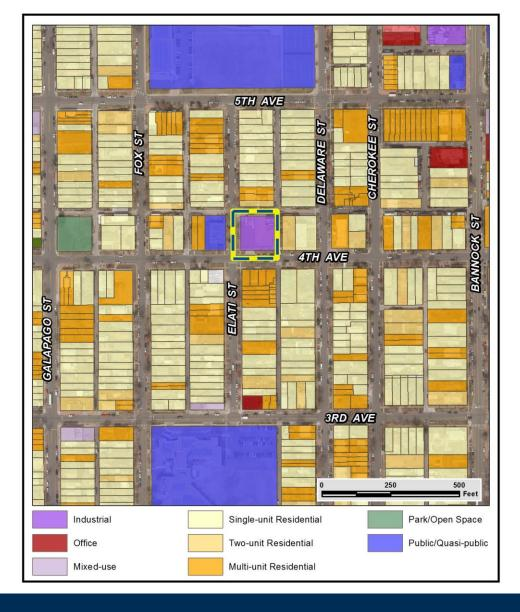
- Rezoning from U-RH-2.5 to U-MX-2
- Requesting rezoning to allow for art uses and addition



# **Existing Context: Zoning**

- Subject site: U-RH-2.5
- Surrounding Properties:
  - North- U-RH-2.5
  - East U-RH-2.5
  - South U-RH-2.5
  - West U-RH-2.5





### **Existing Context: Land Use**

- Subject Property: Vacant former manufacturing
- North: Residential
- East: Residential
- South: Residential
- West: Union hall





**Existing Context: Building** 

Form/Scale













#### **Process**

- Planning Board (April 18, 2018)
  - 9-0 vote for recommendation of approval
  - No public comment
- Land Use, Transportation and Infrastructure Committee (May 8, 2018)
- City Council (Tentative: June 18, 2018)
- Public comment
  - Letter of support from Baker Historic Neighborhood Association



#### **Review Criteria**

- 1. Consistency with Adopted Plans
- 2. Uniformity of District Regulations
- 3. Further Public Health, Safety and Welfare
- 4. Justifying Circumstances
- 5. Consistency with Neighborhood Context, Zone District Purpose and Intent



#### **Review Criteria**

- 1. Consistency with Adopted Plans
  - Comprehensive Plan 2000
  - Blueprint Denver (2002)
  - Baker Neighborhood Plan (2003)
- 2. Uniformity of District Regulations
- 3. Further Public Health, Safety and Welfare
- 4. Justifying Circumstances
- 5. Consistency with Neighborhood Context, Zone District Purpose and Intent

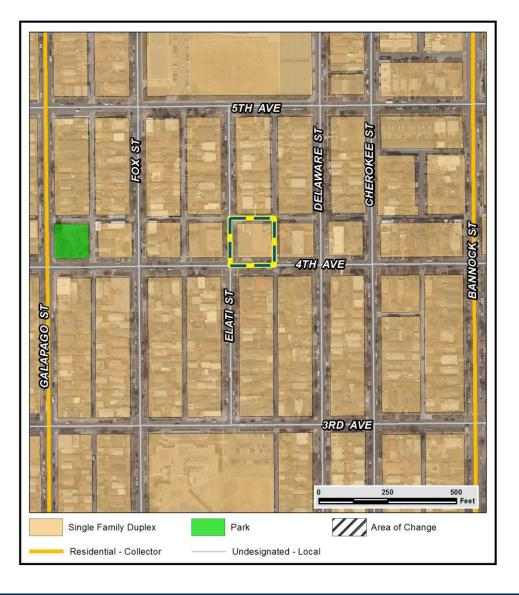


#### Review Criteria: Consistency with Adopted Plans

#### Comprehensive Plan 2000

- Environmental Sustainability Strategy 2-F
- Land Use Strategy 3-D
- Mobility Strategy 4-E
- Economic Activity Strategy 5-A
- Neighborhoods Strategy 1-A

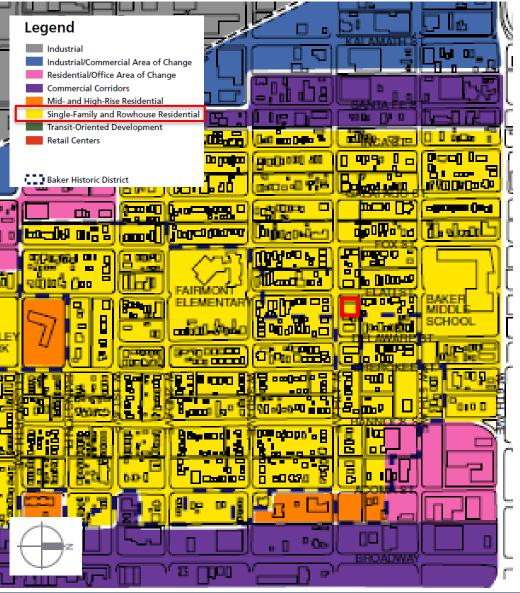




## Blueprint Denver (2002)

- Single Family Duplex
  - Primarily residential but with some complementary, small-scale commercial uses
- Area of Stability
  - Maintain the character of an area while accommodating some new development and redevelopment
- Undesignated Local
  - Providing local access





# Baker Neighborhood Plan (2003)

- Framework
  - Mixture of uses that assure the availability of neighborhood services and amenities that reinforce the role, identity, and needs of the neighborhood
- Single-Family and Rowhouse subarea
  - Vacant and underutilized commercial buildings offer opportunities for services and retail at an appropriate neighborhood scale
  - Existing non-conforming industrial uses undermine the integrity and pedestrian friendliness of the residential area



#### **Review Criteria**

- 1. Consistency with Adopted Plans
- 2. Uniformity of District Regulations
  - Request is consistent
- 3. Further Public Health, Safety and Welfare
  - Implements adopted plans, facilitates reuse or redevelopment
- 4. Justifying Circumstances
  - Changed or Changing Conditions: Increased need for neighborhood services
- 5. Consistency with Neighborhood Context, Zone District Purpose and Intent
  - U-MX zone districts promote safe, active, and pedestrian-scaled, diverse areas through building forms that activate the public realm



#### **CPD** Recommendation

# CPD recommends approval, based on finding that all review criteria have been met

- 1. Consistency with Adopted Plans
- 2. Uniformity of District Regulations
- 3. Further Public Health, Safety and Welfare
- 4. Justifying Circumstances
- 5. Consistency with Neighborhood Context, Zone District Purpose and Intent

