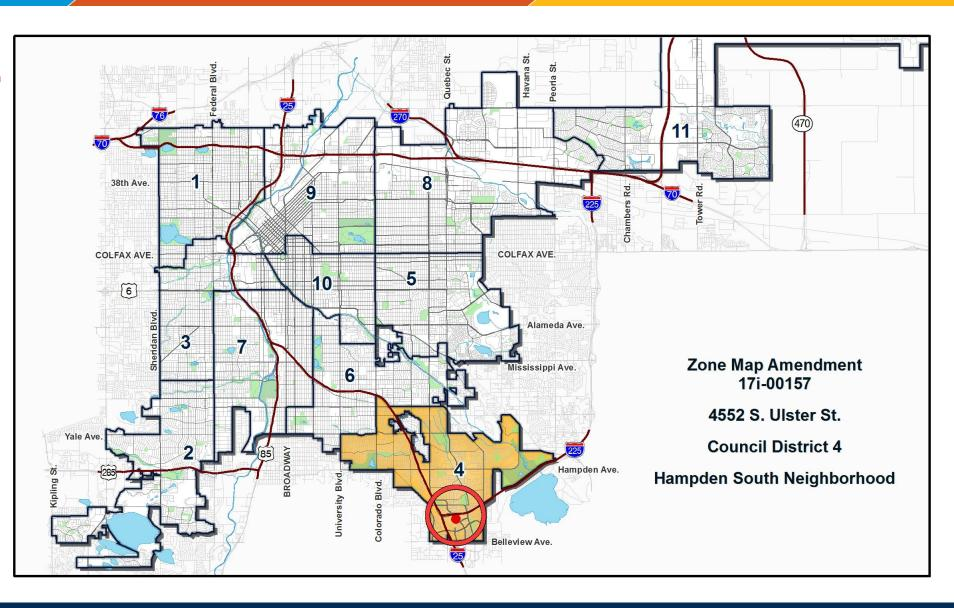
Official Map Amendment #2017I-00157 rezoning 4552 S. Ulster St. from B-8 w/ waivers UO-1, UO-2 to S-MX-12.

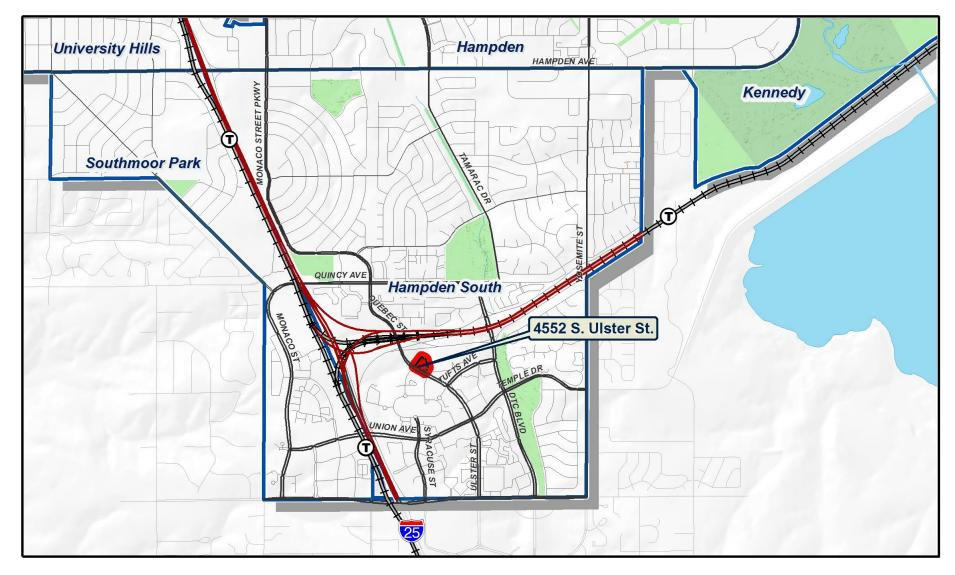


4552 S. Ulster St. B-8 w/ waivers U0-1, U0-2 to S-MX-12





Hampden South Neighborhood







Location

- Denver Tech Center
- Just south of I-225
- 1.4 acres
- Parking/vacant

Proposal:

- Rezoning from B-8 w/ waivers UO-1, UO-2 to S-MX-12
- Requesting rezoning to facilitate development





Existing Context: Zoning

- Subject site: B-8 w/ waivers UO-1, UO-2
- Surrounding Properties:
 - North- S-MX-12 UO-1, UO-2
 - East B-8 w/ waivers UO-1,
 UO-2
 - South B-8 w/ waivers UO-1,
 UO-2
 - West S-MX-12 UO-1, UO-2

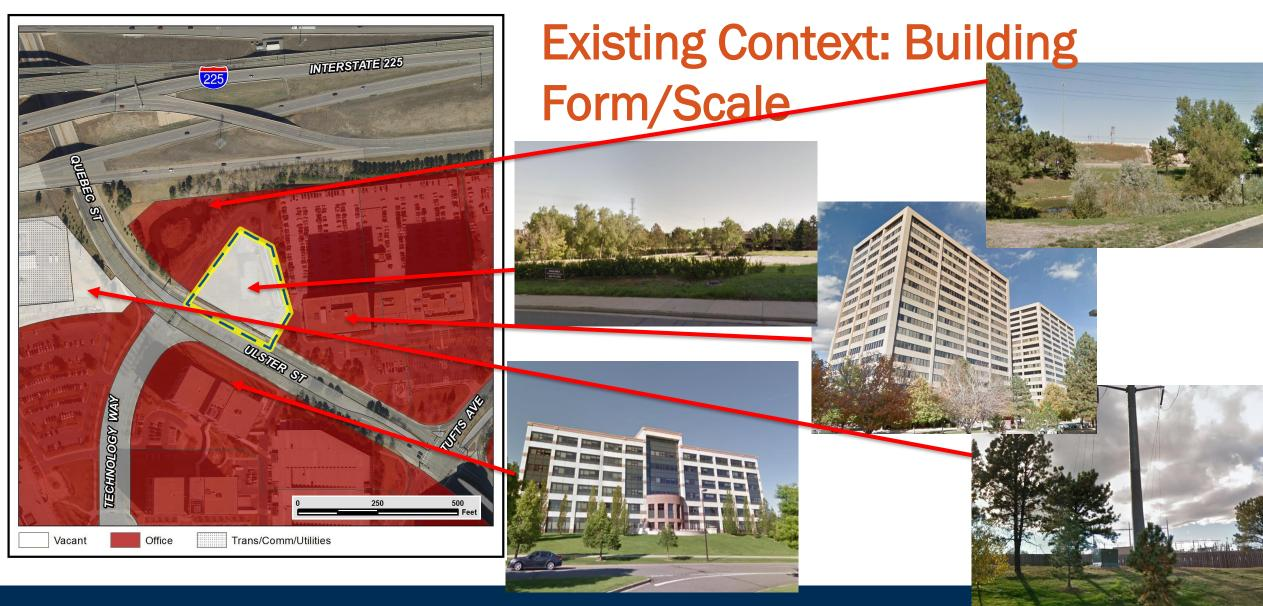




Existing Context: Land Use

- Subject Property: Parking/vacant
- North: Pond/ROW
- East: Office
- South: Office
- West: Parking/substation







Process

- Planning Board (March 7, 2018)
 - 9-0 vote for recommendation of approval
 - No public comment
- Land Use, Transportation and Infrastructure Committee (March 27, 2018)
- City Council (May 7, 2018)
- Public comment
 - No public comment received



Review Criteria

- 1. Consistency with Adopted Plans
- 2. Uniformity of District Regulations
- 3. Further Public Health, Safety and Welfare
- 4. Justifying Circumstances
- 5. Consistency with Neighborhood Context, Zone District Purpose and Intent



Review Criteria

- 1. Consistency with Adopted Plans
 - Comprehensive Plan 2000
 - Blueprint Denver (2002)
- 2. Uniformity of District Regulations
- 3. Further Public Health, Safety and Welfare
- 4. Justifying Circumstances
- 5. Consistency with Neighborhood Context, Zone District Purpose and Intent



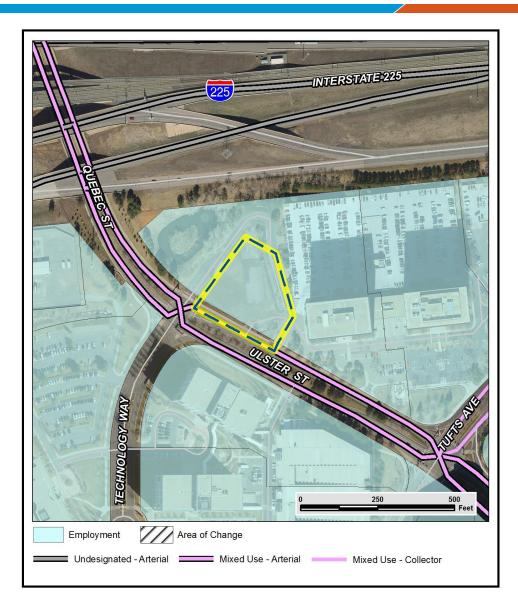
Review Criteria: Consistency with Adopted Plans

Comprehensive Plan 2000

- Environmental Sustainability Strategy 2-F
- Land Use Strategy 3-B
- Mobility Strategy 4-E
- Economic Activity Strategy 4-B



11



Blueprint Denver (2002)

- Employment
 - Office, warehousing, light manufacturing, few residences
- Area of Stability
 - Maintain character while accommodating new development
- Mixed-Use Arterial
 - Mixed-use commercial, retail, and residential areas



Review Criteria

- 1. Consistency with Adopted Plans
- 2. Uniformity of District Regulations
 - Request is consistent
- 3. Further Public Health, Safety and Welfare
 - Implements adopted plans, facilitates redevelopment
- 4. Justifying Circumstances
 - Changed or Changing Conditions: Continued development of DTC, transportation improvements
- 5. Consistency with Neighborhood Context, Zone District Purpose and Intent
 - S-MX-12 "applies to areas or intersections served primarily by major arterial streets where a building scale of 1 to 12 stories is desired"



CPD Recommendation

<u>CPD recommends</u> <u>approval</u>, based on finding that all review <u>criteria have been met</u>

- 1. Consistency with Adopted Plans
- 2. Uniformity of District Regulations
- 3. Further Public Health, Safety and Welfare
- 4. Justifying Circumstances
- 5. Consistency with Neighborhood Context, Zone District Purpose and Intent



14