

Really Line, at ~ Wellshire Park

IN your fondest dreams you have often pictured the home you would build some day.

It was up on the rolling hills. Standing on your veranda you had an unobstructed view of the mountains and the nearby city.

This dream home was in a beautiful location. The streets were winding, the parkings were wide and planted with flowers and trees.

There you saw the ideal conditions and environment in which you longed to raise your family and meet your friends.

> You can realize your dream home in beautiful Wellshire Park.

Really Line, at ~ Wellshire Park

THIS beautiful residential subdivision—this "place of homes"—is only a seventeen minute drive by boulevard from the heart of Denver's business district.

In it you may revel in all the beauties of nature enhanced by the art of master landscape gardeners and designers.

From its rolling hills laid out with winding drives, you get a magnificent view of the mountains and Denver.

The charms of rural life, together with all the desirable advantages of the city, are yours in this garden spot.

Enjoy God's great out of doors at Wellshire Park.



2

Page 3



Page 8

Page 2

Front Cover and select pages from "Really Live at Wellshire Park," a promotional brochure for the Wellshire Park Subdivision, c. 1925



This page meant to be blank



Rocky Mountain News, April 15, 1927, p. 3

WELLSHIRE LAND TO BE AUCTIONED

Holdings of Associated Industries Subsidiary Will Be Sold on Oct. 24

Two tracts of land, comprising 430 acres, belonging, to, the. Wellshire Park Corporation; a subsidiary of the defunct Associated Industries, Inc., will be disposed of at a public sale Oct. 24.

Frank McLaughlin, federal bankruptcy referee, announced date of the sale yesterday in granting a petition filed by David B. Sauve, federal trustee.

Contract holders who purchased small parcels of land in the two tracts will have until Wednesday to file objections to the sale and claims for equitable liens, McLaughlin said.

A hearing on any such claims will be held Oct. 2. Most of the contract holders have defaulted on their payments. Sauve asserted.

One of the two tracts, consisting of 190 acres, has an appraised value of \$80,540 and is encumbered with a mortgage for \$53,000, held by a Manchester, N. H. bank.

Appraisal value of the other parcel of 240 acres is \$122,500. Roscoe B. Morton holds a mortgage for \$80,000 on this tract.

Proceeds from the sale will be used, Sauve said, to pay mortgages, taxes and unsecured claims, the majority of which are held by the Associated Industries, Inc. Rocky Mountain News, September 19, 1929, p. 3

THE DENVER POST: Thursday, May 26, 1949

L. C. Fulenwider Dies, City Realty Leader

Lloyd C. Fulenwider, 71, prominent Denver realtor, died Wednes- Jeffers here in 1909. day night at his home, 1160 Race street, after a heart attack.

dealings and estate matters.

Born Feb. 21, 1878, in Jackson licensing of Colorado real estate county. Mo., he was graduated brokers some years ago.



LLOYD C. FULENWIDER. Heart attack fatal,

He married the former Nellie

He was a past president of the Denver Board of Realtors and ac-He was the president of L. C. tive in organization of the Ameri-Fulenwider, Inc., and the Box can Institute of Farm Brokers of Elder Farms company and was the National Association of Real noted for handling farm and land Estate Boards. He was one of the instigators in the move that led to

from the University of Missouri at Columbia. He came to Denver in 1902 and entered the real estate business. By 1904 he headed the Globe Realty company and later established his own firm.

He was a member of St. John's Episcopal cathedral, the Denver thub, Cherry Hills Country club, Rotary, the Albert Pike lodge No. 117, A. F. and A. M., and Colorado Consistory No. 1. He helped to found the former Wellshire Country, club, now a municipal colf. try club, now a municipal golf

> Surviving are his wife; a son, L. Calvin Fulenwider of Denver; a daughter, Mrs. Frances Hepp, who will return for the funeral by air Sunday from Germany, where she resides with her husband, and three grandchildren.

Court Halts Resentencing

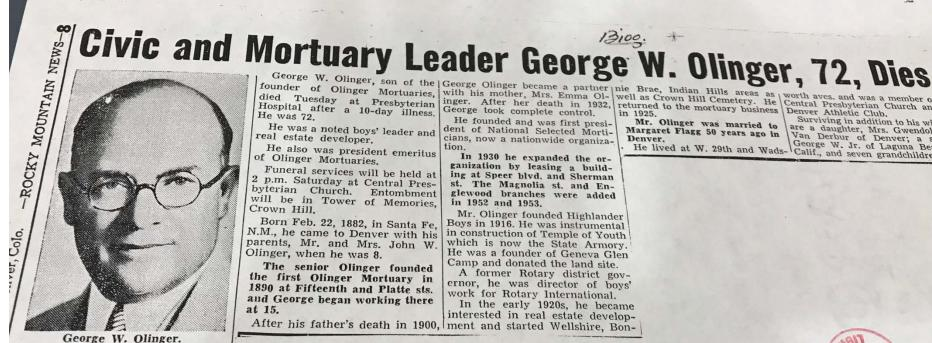
The supreme court put a temporary stop to release of prisoners from the penitentiary on a disputed legal technicality late Wednesday afternoon.

It ordered three hearings in Denver district court held up and instructed the court to show cause before June 1 why the hearings should be held at all.

Three prisoners, convicted in Deaver on confidence same convicted in



This page meant to be blank



He was a noted boys' leader and real estate developer.

He also was president emeritus of Olinger Mortuaries.

Funeral services will be held at 2 p.m. Saturday at Central Presbyterian Church. Entombment will be in Tower of Memories, Crown Hill.

Born Feb. 22, 1882, in Santa Fe, N.M., he came to Denver with his parents, Mr. and Mrs. John W. Olinger, when he was 8.

The senior Olinger founded the first Olinger Mortuary in 1890 at Fifteenth and Platte sts. and George began working there at 15.

He founded and was first president of National Selected Morticians, now a nationwide organiza-

In 1930 he expanded the organization by leasing a building at Speer blvd, and Sherman st. The Magnolia st. and Englewood branches were added in 1952 and 1953.

Mr. Olinger founded Highlander Boys in 1916. He was instrumental in construction of Temple of Youth which is now the State Armory. He was a founder of Geneva Glen Camp and donated the land site.

A former Rotary district governor, he was director of boys' work for Rotary International.

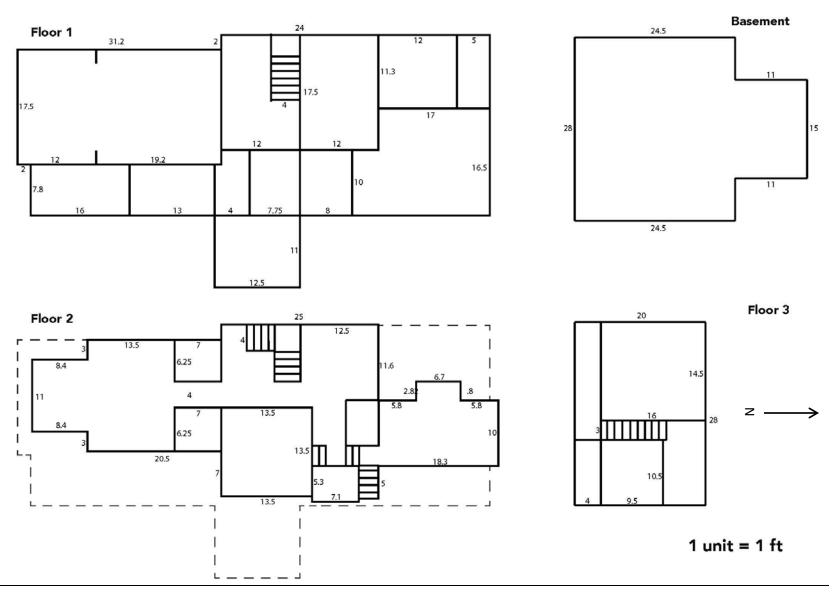
In the early 1920s, he became interested in real estate develop-After his father's death in 1900, ment and started Wellshire, Bon-

George W. Olinger, son of the George Olinger became a partner nie Brae, Indian Hills areas as worth aves and was a member of founder of Olinger Mortuaries, with his mother, Mrs. Emma Olwell as Crown Hill Cemetery. He linger. After her death in 1932, returned to the mortuary business Dense Athletic Club, to his wife

Mr. Olinger was married to Margaret Flagg 50 years ago in

Surviving in addition to his wife are a daughter, Mrs. Gwendolyn Van Derbur of Denver; a son, George W. Jr. of Laguna Beach, He lived at W. 29th and Wads- Calif., and seven grandchildren.

Approximate Interior Layout



2018 Drawing. (Excludes c. 1970 shed porch addition on north corner of west façade)

Courtesy of PPG Homes

11. Photographs

Attach at least four (4) 5x7 or larger color photographs showing the views of the property from the public right of way(s) and any important features or details. If available, attach copies of historic photographs of the structure.

CAPTIONS, 5x7" photographs following:

- 1. 2900 South University Boulevard_facing E_view from South University Boulevard of the house façade and stuccoed-brick perimeter wall with entry drive-through gates_c. 1935_Yeager Family photograph, courtesy Judy Gay Yeager Airheart.
- 2. 2900 South University Boulevard_facing E_ view from South University Boulevard of the house façade and stuccoed-brick perimeter wall with entry drive-through gates _ March 2018_Square Moon photograph.
- **3.** 2900 South University Boulevard_facing E_view from South University Boulevard of the house facade_c. 1935_Yeager Family photograph, courtesy Judy Gay Yeager Airheart.
- **4.** 2900 South University Boulevard_ facing E_view from South University Boulevard of the house façade, c. 1970 wood shed addition at left _March 2018_Square Moon photograph.
- **5.** 2900 South University Boulevard_facing NW_view from next-door lot along East Bates Avenue_c. 1935; wall-corner column topped by ball at right is in Photograph 9_Yeager Family photograph, courtesy Judy Gay Yeager Airheart.
- **6.** 2900 South University Boulevard_facing NW_south and east elevations of house from back yard, showing c.1940 rear 1-story addition and southeast porch infill c.1960 March 2018 Square Moon photograph.
- **7.** 2900 South University Boulevard_facing WNW_view from back yard of east elevation_c. 1935_Yeager Family photograph, courtesy Judy Gay Yeager Airheart.
- **8.** 2900 South University Boulevard_facing W_east elevation of house from alley east of stuccoed-brick perimeter wall March 2018 Square Moon photograph.
- 9. 2900 South University Boulevard_facing NNW_east elevation of house and single metal Butler outbuilding, from "alley" east of stuccoed-brick perimeter wall; wall-corner column topped by ball at left is in Photograph 5 March 2018 Square Moon photograph.
- **10.** 2900 South University Boulevard_facing SE_north elevation and west facade of house from north side yard, showing c. 1940 garage infill, and c. 1960 and c. 1970 additions_March 2018_Square Moon photograph.
- **11.** 2900 South University Boulevard_facing SE_dormer on north wing, from north side yard_March 2018_Square Moon photograph.
- **12.** 2900 South University Boulevard_facing N_south elevation of house from south side yard_March 2018_Square Moon photograph.
- **13.** 2900 South University Boulevard_facing E_front (west) door, note stone accents and bottom of lamp at upper right, and door hardware_ c. 1935_Yeager Family photograph, courtesy Judy Gay Yeager Airheart.
- **14.** 2900 South University Boulevard_ facing E_front (west) door, note stone accents and lamps at right and left of door_March 2018_Square Moon photograph.


- **15.** Photograph between 1905 and 1910 facing SW at "Skeel Reservoir" (dam at right) created from High Line Canal (berm at left), on southeast quadrant of Section 36 of Township 4S, Range 68 West, Sixth Meridian, on site of current Wellshire Golf Course. Courtesy Denver Water, High Line Canal collection, Album 85, p. 24, #9-254.
- **16.** Design for "Well Head and Sweep" by McCrary, Culley & Carhart, Landscape Architects, April 1923. File No. 260-1, from McCrary, Culley & Carhart collection, Denver Public Library.
- 17. Wellshire Park Clubhouse_facing N. Between 1936 and 1940. Courtesy Denver Public Library, X-20338.
- **18.** Wellshire Park Clubhouse_facing W_April 2018_Square Moon Photograph.






















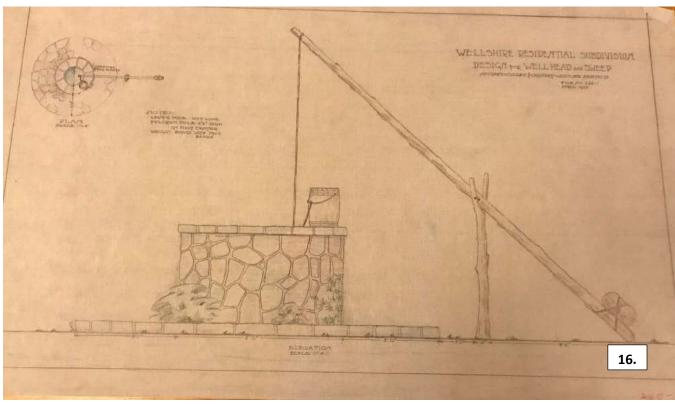
















13. SiteMap

An overall site plan should be included graphically depicting the building, the location of other significant site features and the boundaries of the designation. (Google Earth 2018, below)



Site Map of 2900 S. University Avenue Property

Additions/Alterations Key:

- a. Enclosure of original garage, c. 1930
- b. Rear (East) one story addition, c. 1940
- c. Rear porch enclosure, c. 1960

- d. Addition on northwest corner of house, c. 1960
- e. Wood shed addition, c. 1970