2900 S. University Blvd.

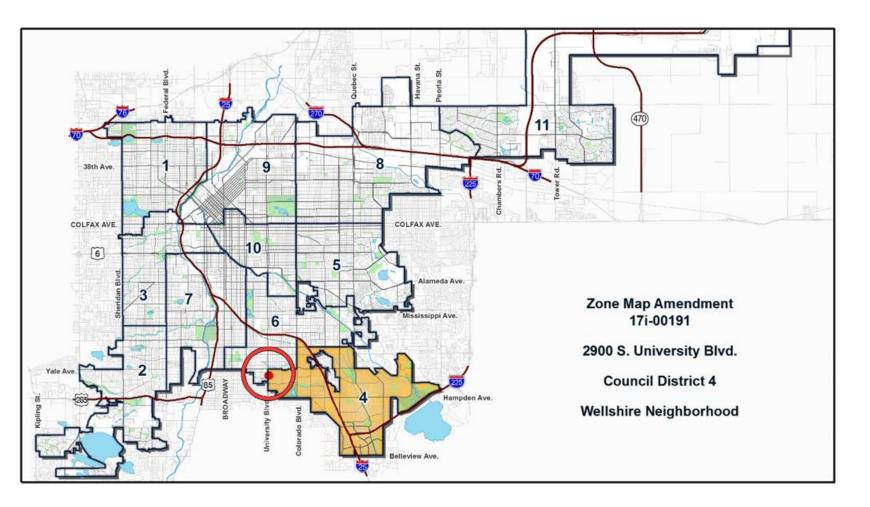
Landmark Designation and Proposed Rezoning

Existing Zone District: S-SU-F Proposed Zone District: S-SU-F UO-3 with Waiver



CONNECT WITH US 311 | POCKETGOV | DENVERGOV.ORG | DENVER 8 TV

Council District 4





Neighborhood

- Wellshire
- University Blvd. and Bates Ave.





2900 South University Boulevard

Property Details:

- 0.78 Acres (34,000 square feet)
- Approx. 3,900 Sq. Foot Home
- Built in 1926, prior to incorporation into city

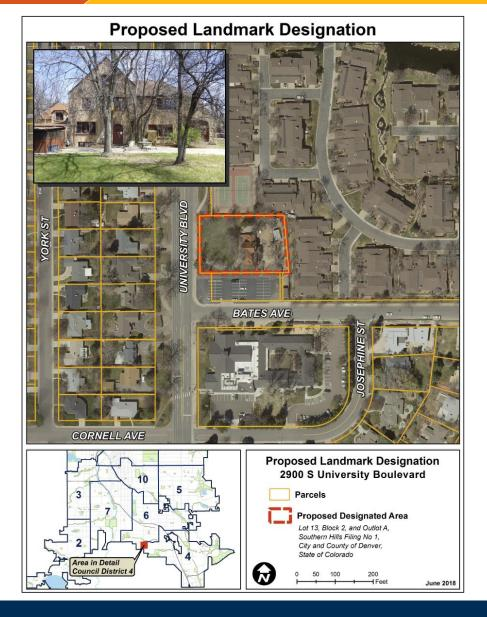
Owner: PPG Homes, LLC / PJ Patierno

Current Zoning: S-SU-F

Current Use: Vacant (recent use: Child Care)

Request:

- Landmark Designation
- Rezoning to S-SU-F with UO-3 (Historic Structure Use Overlay District) with Waiver to the minimum 5,000 square foot gross floor area requirement for Office and Art Studio Uses





2900 S. University Blvd.

Landmark Designation



CONNECT WITH US 311 | POCKETGOV | DENVERGOV.ORG | DENVER 8 TV

		Process	Date
-	1.	Applicant/Owner Submitted Designation Application	5/21/2018
	2.	Planning Board (Rezoning, unanimous recommendation of approval)	6/6/2018
	3.	Landmark Preservation Commission Public Hearing (unanimous recommendation of approval)	6/19/2018
	4.	LUTI Committee of City Council	6/26/2018
5	5.	Mayor/Council	7/3/2018
e	6.	City Council First Reading (Rezoning)	7/9/2018
-	7.	City Council First Reading (Landmark Designation)	7/30/2018
٤	8.	City Council Public	8/6/2018
9	9.	Effective Date	8/9/2018*



Property Required to*:

- 1. Meet a designation criterion in at least 2 of the following categories
 - History
 - Architecture
 - Geography
- 2. Maintain historic and physical integrity
- 3. Consider how relates to a historic context or theme

*Per Landmark Preservation Ordinance (Chapter 30, DRMC)



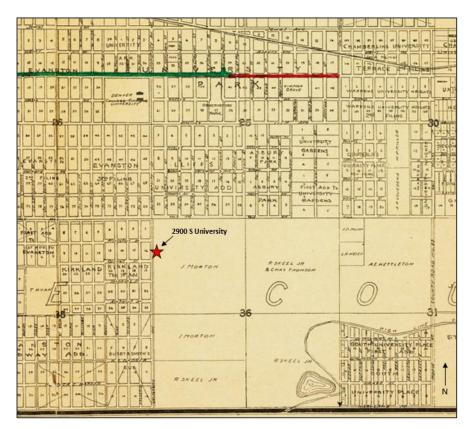







1. History – 30 years old, and shall:

A. Have direct association with the historical development of the city, state, or nation




¹⁹⁰⁴ Denver Tramway Map



1925 Wellshire Park Plat











- 2. Architecture design quality and integrity, and:
- A. Embody distinguishing characteristics of an architectural style or type




- French Eclectic Style
 - 1926 construction
 - Steeply pitched hipped and gabled combination roofs
 - Hipped dormers
 - Stuccoed walls
 - Stone as whimsical decoration
 - Multi-pane windows and French doors
 - Entry doorways arches and simple stoops without porches



3. Geography:

B. Promote understanding and appreciation of the urban environment by means of distinctive physical characteristics or rarity


- Rare and distinctive
- French Eclectic
- Rare style in Denver
- Rarer in post-war, ranch neighborhood
- Distinctive style and size for the area






Maintain its Historic and Physical Integrity

"The ability of a structure...to convey its historic and architectural significance....recognized as belonging to its particular time and place and Denver's history."







Maintain its Historic and Physical Integrity

"The ability of a structure...to convey its historic and architectural significance....recognized as belonging to its

particular time and place and Denver's history."

- Retains
 integrity
 - Location
 - Design
 - Workmanship
 - Materials
 - Setting
 - Feeling
 - Association

- Alterations
 - Front porch
 - Small side and rear additions
 - Infilled garage
- Compatible size and material

Additions/Alterations Key:

a. Enclosure of original garage, c. 1930 b. Rear (East) one story addition, c. 1940 c. Rear porch enclosure, c. 1960 d. Addition on northwest corner of house, c. 1960 e. Wood shed addition, c. 1970





Chapter 30, DRMC – consider how a structure relates to historic contexts or themes

- Projected development and growth of area
 - Similar to Bonnie Brae
 - High-style homes and golf course
 - Decline and bankruptcy in late 1920s



Review Criteria

- Meet one designation criterion in two or more categories
 - History

1a. Have direct association with the historical development of the city, state, or nation

 \circ Architecture

2a. Embody distinguishing characteristics of an architectural style or type

• Geography

3b. Promote understanding and appreciation of the urban environment by means of distinctive physical characteristics or rarity

- Maintain historic and physical integrity
- Consider how structure relates to a historic context and theme



2900 S. University Blvd.

Proposed Rezoning



CONNECT WITH US 311 | POCKETGOV | DENVERGOV.ORG | DENVER 8 TV

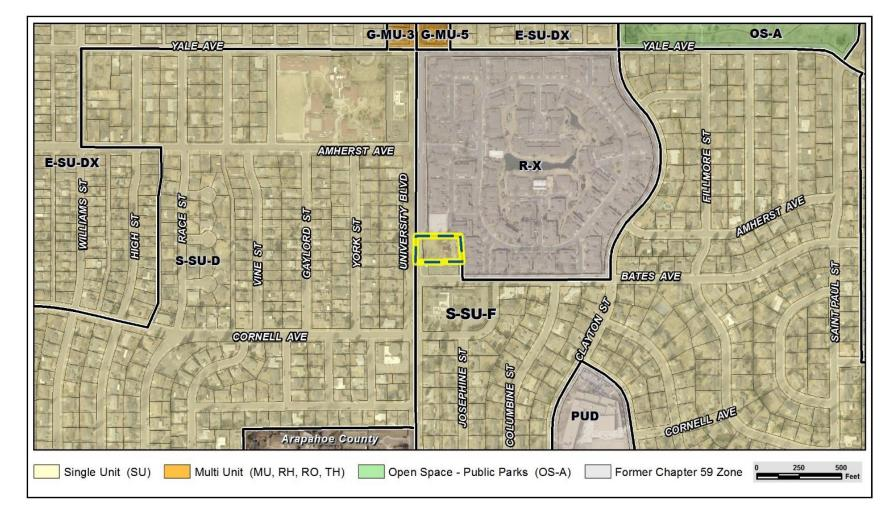
Existing Context: Zoning

S-SU-F

<u>S</u>uburban
 Neighborhood Context,
 <u>S</u>ingle <u>U</u>nit, Minimum
 Lot Size: 8,500 square
 feet

Surrounding Districts:

- S-SU-F
- S-SU-D (6,000 sf)
- R-X (FC 59, attached housing)





Existing Context: Land Use

Subject Property

• Office


Surrounding

- Single and Multi-Unit Residential
- Public (Churches, Schools)
- Parking



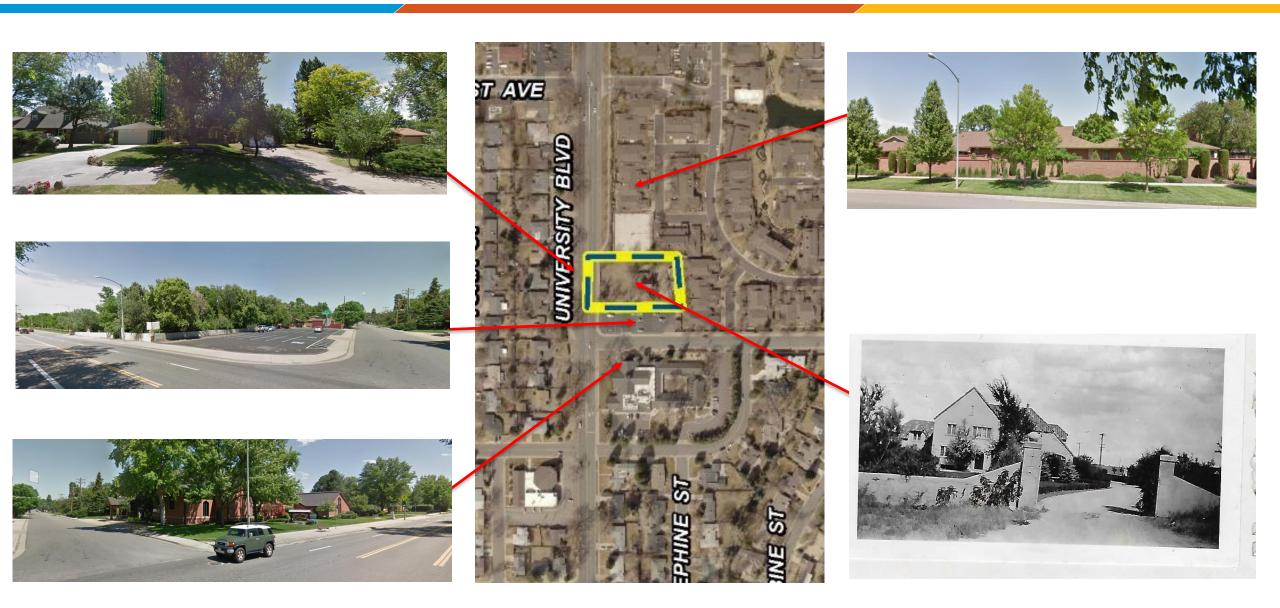


Existing Context: Block Size, Building Form and Scale






CONNECT WITH US 311 | POCKETGOV | DENVERGOV.ORG | DENVER 8 TV





Proposal: S-SU-F UO-3

with Waiver to the minimum 5,000 square foot gross floor area requirement for Office and Art Studio Uses





S-SU-F

- Allows suburban houses
- Deep setbacks and lower lot coverage



20

Proposal (cont.): UO-3 Historic Structure use Overlay

UO-3 Historic Structure Use Overlay

- Requires Landmark Designation and underlying residential zone district
- Application 2018L-004
- Intent:
 - Encourage continued use and preservation by permitting limited nonresidential uses
- Permitted Uses:
 - Office (except dental/medical or clinic)
 - Art Studio
 - $\circ~$ Bed and Breakfast Lodging
- Limitations:
 - \circ Parking
 - \circ Signs
 - \circ Events





Registered Neighborhood Organizations

- University Neighbors
- Cherry Hills Vista Community Association
- Southern Hills Community Association
- Inter-Neighborhood Cooperation


Public Comment

• Appraisal document



Review Criteria for Rezoning


- 1. Consistency with Adopted Plans
- 2. Uniformity of District Regulations
- 3. Further Public Health, Safety and Welfare
- 4. Justifying Circumstances
- 5. Consistency with Neighborhood Context, Zone District Purpose and Intent





Review Criteria: Consistency with Adopted Plans

- Denver Comprehensive Plan
 2000
- Blueprint Denver (2002)





Review Criteria: Consistency with Adopted Plans

Comprehensive Plan 2000

- Denver's Legacies Strategy 1-B: Promote standards and incentives for design that enhance the quality and character of the city, including the preservation of significant historic structures and features. (p. 98)
- Denver's Legacies Objective 7: Support historic preservation in neighborhoods. (p. 101)
- Denver's Neighborhoods Strategy 1-C: ...Continue City support for public art and historic preservation as a focus for neighborhood identity and pride. (p. 150)



Blueprint: Future Land Use

- Single Family Residential
- Area of Stability
- "Includes most of Denver's residential neighborhoods and their associated commercial areas"
- "identify and maintain the character of an area while accommodating some new development and redevelopment."





Waiver Request

Encouraging Rehabilitation requires departure from UO-3's 5,000 square foot minimum size threshold to allow permitted uses in the overlay

Consistent with CPD Policy for use of waivers

- Historic Preservation staff have noted some structures under threshold could be appropriate
- Department committed to resolving more broadly in a future text amendment.



Review Criteria

Denver Zoning Code Review Criteria

- 1. Consistency with Adopted Plans
- 2. Uniformity of District Regulations
 - Request will result in uniform application of the S-SU-F zone district's building form, use and design regulations, and the regulations of the UO-3 Historic Structure Use Overlay
- 3. Further Public Health, Safety and Welfare
 - Proposal will improve the general welfare of the community by facilitating the rehabilitation and preservation of a historic structure while respecting the single-unit, low-scale character of the surrounding area.
- 4. Justifying Circumstances
 - "It is in the public interest to encourage a departure from the existing zoning through application of supplemental zoning regulations that are consistent with the intent and purpose of, and meet the specific criteria stated in, Article 9, Division 9.4 (Overlay Zone Districts), of this Code."
 - Allow for the rehabilitation and adaptive reuse of a unique, historic structure that has been used for nonresidential purposes for several decades.



Review Criteria


5. Consistency with Neighborhood Context, Zone District Purpose and Intent

Suburban Neighborhood Context

• Appropriate for single and multi-unit residential, commercial strips and centers, and office parks.

Single-Unit Zone District

 Pattern of suburban houses on larger lots





CPD Recommendation

CPD recommends approval, based on finding all review criteria have been met

- 1. Consistency with Adopted Plans
- 2. Uniformity of District Regulations
- 3. Further Public Health, Safety and Welfare
- 4. Justifying Circumstances
- 5. Consistency with Neighborhood Context, Zone District Purpose and Intent

