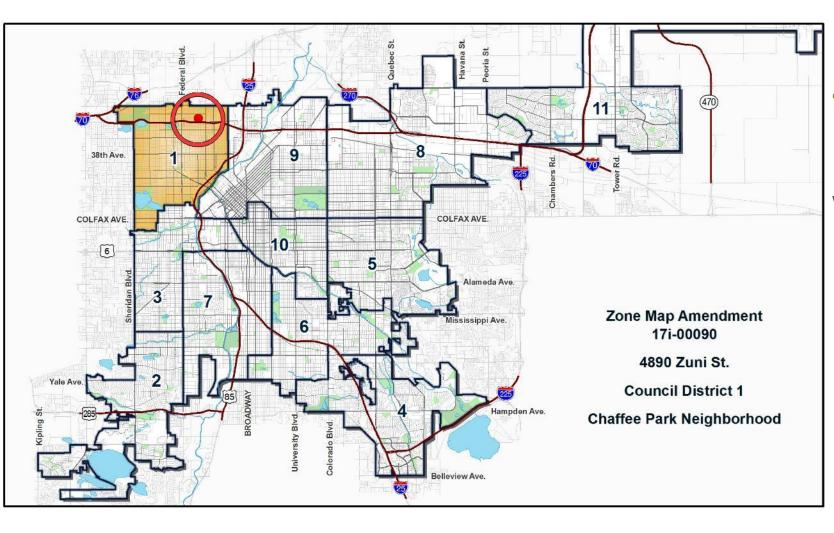
# Official Map Amendment

#2017I-00090 Rezoning Application 4890 Zuni Street from E-SU-Dx to E-MX-2x with waivers





# 4890 Zuni Street E-SU-Dx to E-MX-2x with waivers





#### Location:

- Approx. 15,600 sf (.36 acres)
- Vacant, one-story building that was formerly occupied by a church


#### Proposal:

- Rezoning from E-SU-Dx to E-MX-2x with waivers
- Allow redevelopment with commercial uses



# Request: E-MX-2x with waivers

















- Urban Edge Mixed Use 2 stories ( $\underline{x}$  = limited uses and building forms)
- Waivers
  - Remove minimum vehicle parking requirements for nonresidential uses
  - Increase minimum bicycle parking requirements for non-residential uses
  - Remove the requirement of a Zoning Permit with Special Exception Review (ZPSE) for the Eating and Drinking Establishments primary use



# **Existing Context: Zoning**



- Subject site: E-SU-Dx
- Surrounding
   Properties: E-SU-Dx

# **Existing Context: Land Use**



- Subject
   Property:
   Vacant (former church)
- Surrounding properties:
   generally single-unit residential

# **Existing Context: Building Form/Scale**















#### **Process**

- Planning Board: May 16, 2018
  - Voted unanimously to recommend approval
  - Four public speakers in favor
- Land Use, Transportation and Infrastructure Committee: June 12, 2018
- City Council: July 23, 2018
- Public comment
  - Letter of support and position statement from Chaffee Park Neighborhood Association
  - 24 written comments in support of original application
  - Additional 15 written comments in support of revised application
  - 1 written comment in opposition



- 1. Consistency with Adopted Plans
- 2. Uniformity of District Regulations
- 3. Further Public Health, Safety and Welfare
- 4. Justifying Circumstances
- 5. Consistency with Neighborhood Context, Zone District Purpose and Intent



- 1. Consistency with Adopted Plans
  - Comprehensive Plan 2000
  - Blueprint Denver (2002)
- 2. Uniformity of District Regulations
- 3. Further Public Health, Safety and Welfare
- 4. Justifying Circumstances
- 5. Consistency with Neighborhood Context, Zone District Purpose and Intent



#### Review Criteria: Consistency with Adopted Plans

#### Comprehensive Plan 2000

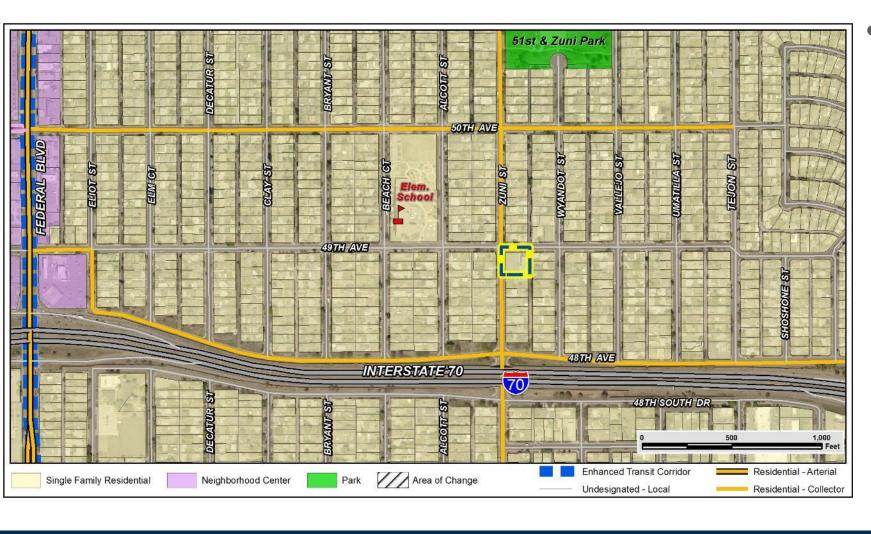
- Land Use Strategy 3-D
- Mobility Strategy 4-B
- Mobility Strategy 4-E
- Economic Activity Strategy 5-A
- Environmental Sustainability Strategy 2-F
- Land Use Strategy 3-B





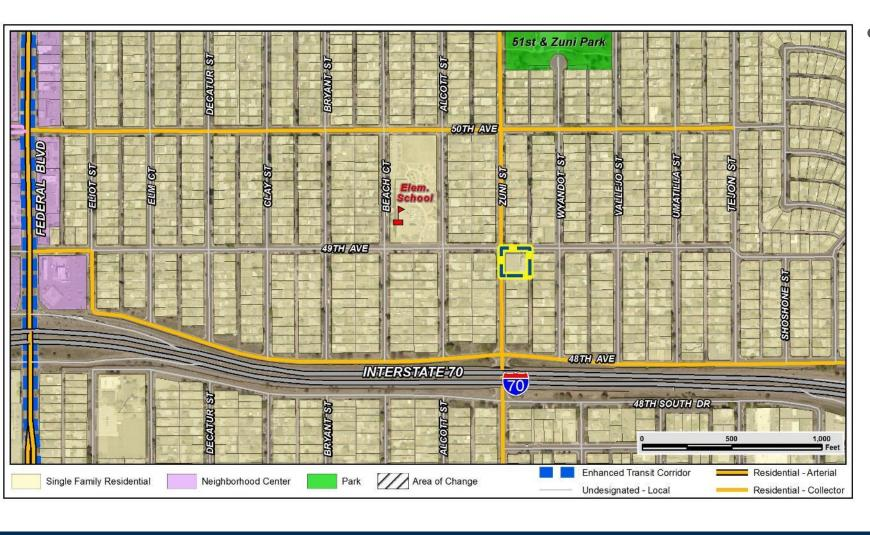
- Land Use Concept
  - Single FamilyResidential
    - Employment base significantly smaller than the housing base
    - Single family homes are the predominant residential type





- Land Use Concept
  - Area of Stability
    - Maintain character
       while accommodating
       some new
       development at
       appropriate locations
    - Land use regulations should aim to prevent/mitigate impacts from nonresidential development





- Land Use Concept
  - Street Classifications
    - Zuni Street = Residential Collector
    - 49<sup>th</sup> Avenue =
       Undesignated Local



#### Waivers

— "[W]aivers and conditions, which are not organized in the zoning code, further complicate Denver's zoning situation. In addition, these conditions are written to address the construction of buildings and are not crafted broadly enough to address the ongoing regulation of the land after construction is completed. They remain enforceable for decades after, regardless of their effectiveness and applicability. The result is that the regulatory system does not deliver effective land-use regulation, but its administration absorbs a large amount of resources. It is difficult to envision how Blueprint Denver will be implemented by simply adding another layer of regulation on top of the current code. In fact, if the reforms mentioned in this chapter [regarding a new zoning code] are instituted, it may be appropriate to eliminate the practice of rezoning with conditions and waivers."

Based on Blueprint policy, CPD supports waivers to help solve an issue that CPD is committed to address in an upcoming text amendment



- Waivers for Vehicle and Bicycle Parking Requirements
  - Anticipated text amendments
    - Address and support reuse of sites with former institutional uses embedded in residential neighborhoods to help support policy goals of complete neighborhoods
    - Incorporate transportation demand management (TDM) strategies into DZC to support Denver's mobility goals to encourage mode shifts away from vehicle trips
  - The proposed waivers for parking requirements work towards addressing these issues in a community-supported manner that is consistent with Blueprint Denver



- Waiver of the ZPSE Requirement for Eating and Drinking Establishments
  - Following Planning Board discussion and further consideration, CPD is committed to evaluating the ZPSE requirement through a future text amendment
  - The proposed waiver is community-supported and consistent with Blueprint Denver.



- 1. Consistency with Adopted Plans
  - Proposed rezoning is consistent with adopted plans.
- 1. Uniformity of District Regulations
  - Proposed rezoning will result in uniform application of the E-MX-2x zone district and the proposed waivers are consistent with CPD policy to use waivers as a bridge to a text amendment.
- 2. Further Public Health, Safety and Welfare
  - Implements adopted plans to provide neighborhood-serving amenities and providing residents more opportunities to live, work, and play within their neighborhood
- 3. Justifying Circumstances
- 4. Consistency with Neighborhood Context, Zone District Purpose and Intent



- 1. Consistency with Adopted Plans
- 2. Uniformity of District Regulations
- 3. Further Public Health, Safety and Welfare
- 4. Justifying Circumstances
  - Changed or Changing Conditions: New residential units constructed in the area; Closure of the church on this site in 2016
- 5. Consistency with Neighborhood Context, Zone District Purpose and Intent
  - Urban Edge Neighborhood Context consists of single- and two-unit residential uses with small-scale multi-unit and commercial areas embedded in residential areas. Mixed Use
     Zone Districts are intended to promote safe, active, pedestrian-scaled, diverse areas and enhance the convenience of walking, shopping and public gathering within neighborhoods.



#### **CPD** Recommendation

# CPD recommends approval, based on finding that all review criteria have been met

- 1. Consistency with Adopted Plans
- 2. Uniformity of District Regulations
- 3. Further Public Health, Safety and Welfare
- 4. Justifying Circumstances
- 5. Consistency with Neighborhood Context, Zone District Purpose and Intent

