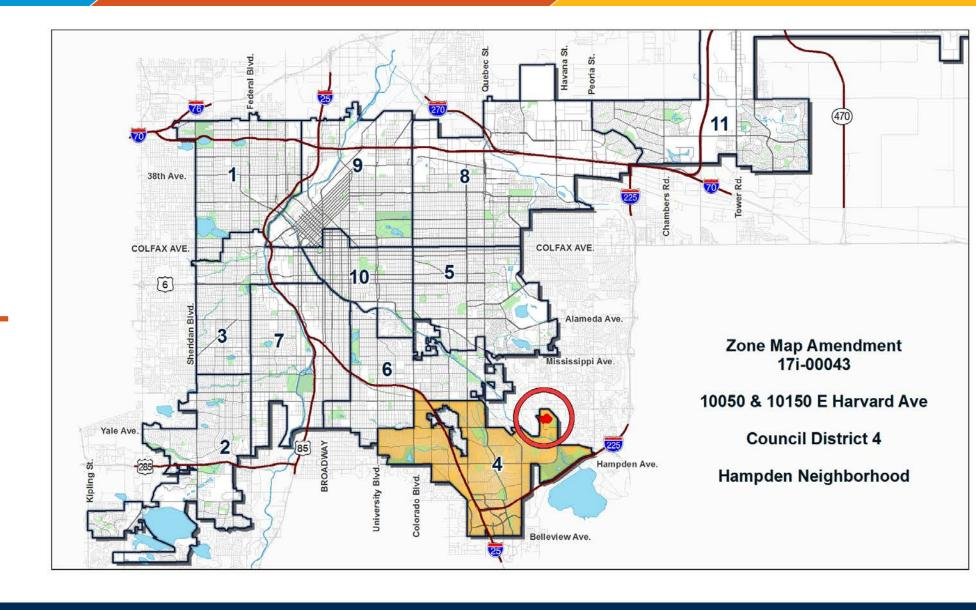
Official Map Amendment

#2017I-00043 for 10050 & 10150 E. Harvard Ave. & 2570 S. Dayton Way from R-2-A to S-MU-5 and S-MU-8

City Council 8/6/18

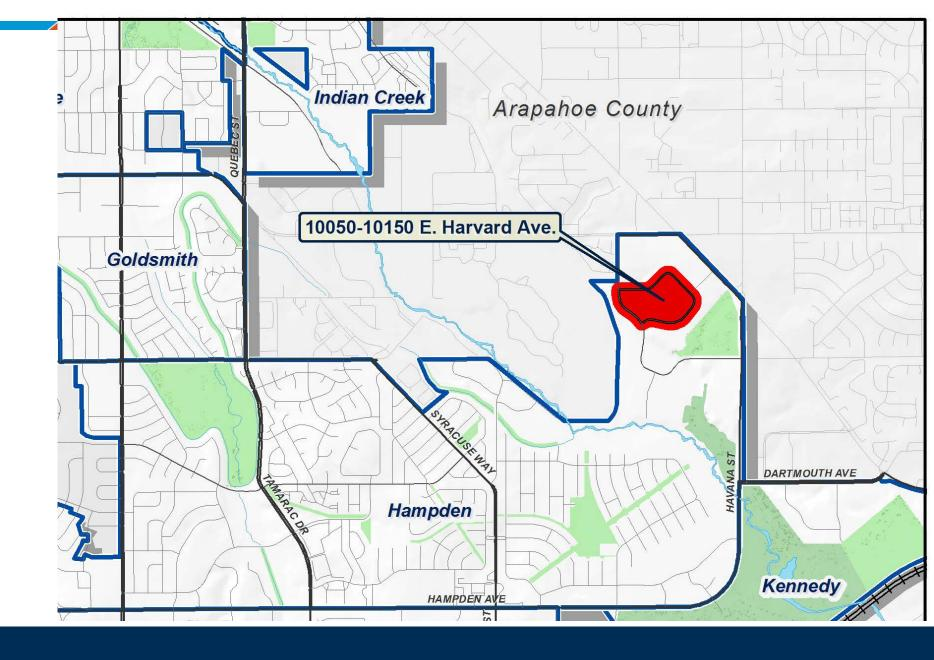


Council District 4

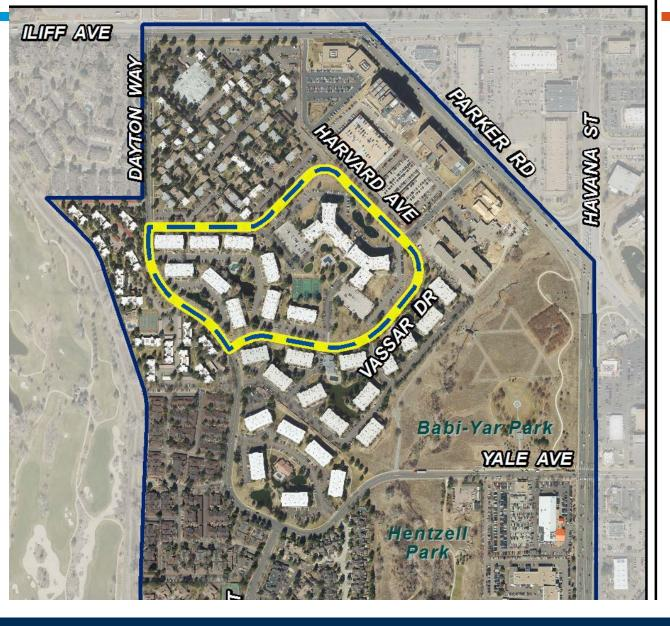




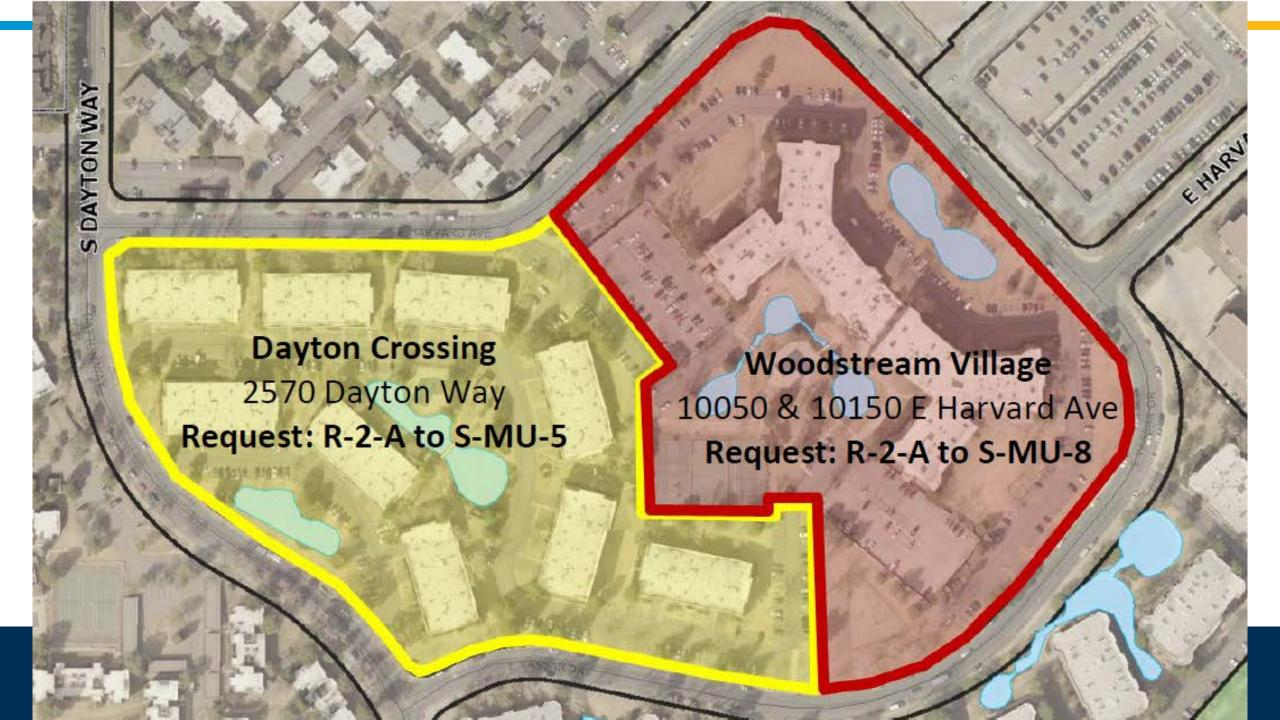
Hampden Neighborhood





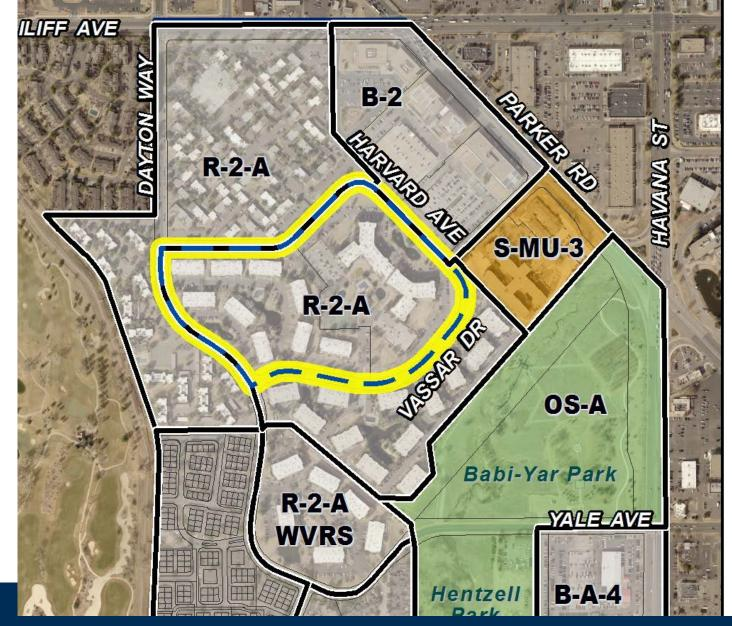


- Request Area: 22 acres
- Proposal: Rezoning from R-2-A to S-MU-5 and S-MU-8
- Purpose: To accommodate expansion of parking structures



Existing Context: Zoning

- Subject site: R-2-A
- SurroundingProperties:
 - o R-2-A
 - o S-MU-3
 - o OS-A

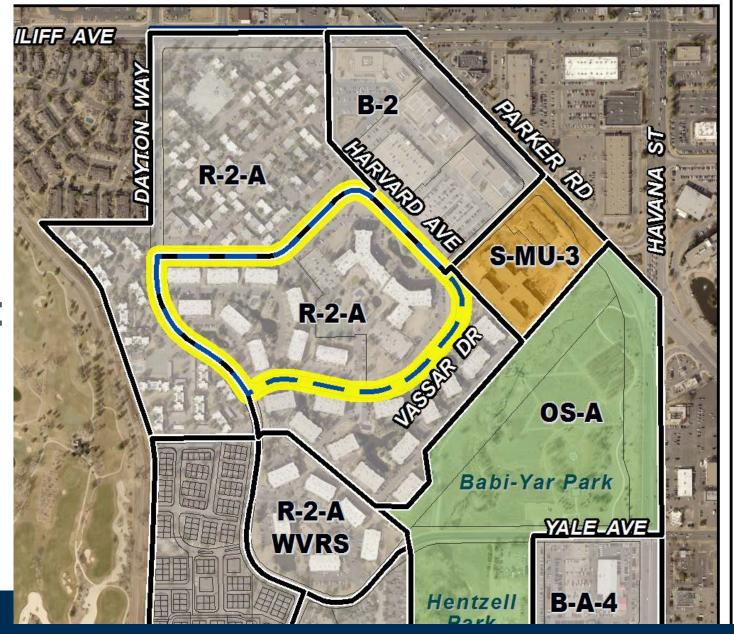




Existing Context: Zoning

R-2-A

- Max. height: 110'
- Max. Residential Density:
 1,500 SF/unit
- Required Planned
 Building Group (PBG) for larger projects

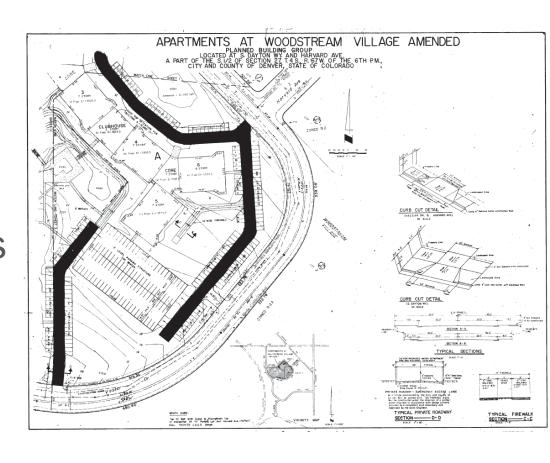




Existing Context: Zoning

Woodstream Village PBG

- Detailed site plan
- Max. heights reflect existing conditions
- Max. Residential Density: 1,500
 SF/unit
- # of parking spaces, water lines, curb cuts, etc.





Existing Context: Land Use

- Subject Site: Multi-unit Residential
- Surrounding Properties:
 - Multi-unit Residential
 - Office



Vacant

OCKETGOV | DENVERGOV.ORG | DENVER 8 TV

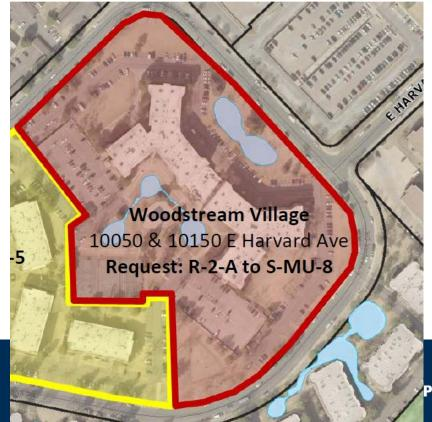


Existing Context - Form/Scale (Subject Site)





Existing Context – Form/Scale (Woodstream Village)





Existing Context - Form/Scale (Woodstream Village)



Woodstream Village Looking Southwest



Existing Context - Form/Scale (Woodstream Village)



Woodstream Village Looking West



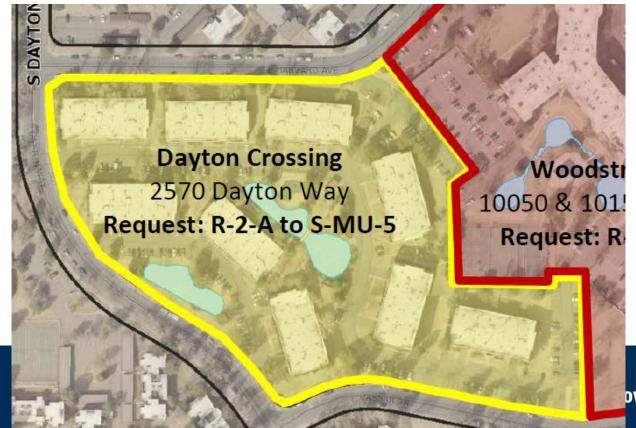
Existing Context - Form/Scale (Woodstream Village)



Woodstream Village Looking South



Existing Context – Form/Scale (Dayton Crossing)





Existing Context - Form/Scale (Dayton Crossing)



Dayton Crossing Looking East



Existing Context - Form/Scale (Dayton Crossing)



Dayton Crossing Looking North



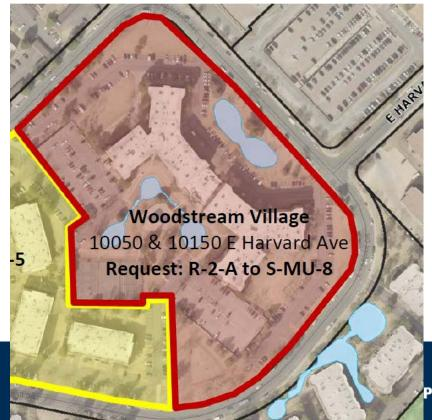
Existing Context - Form/Scale (Dayton Crossing)



Dayton Crossing Looking East



Existing Context – Form/Scale (Woodstream Village Surrounding Properties)






Existing Context - Form/Scale (Woodstream Village Surrounding Properties)



Woodstream Village Surrounding Property Looking North




Existing Context - Form/Scale (Woodstream Village Surrounding Properties)



Woodstream Village Surrounding Property Looking East

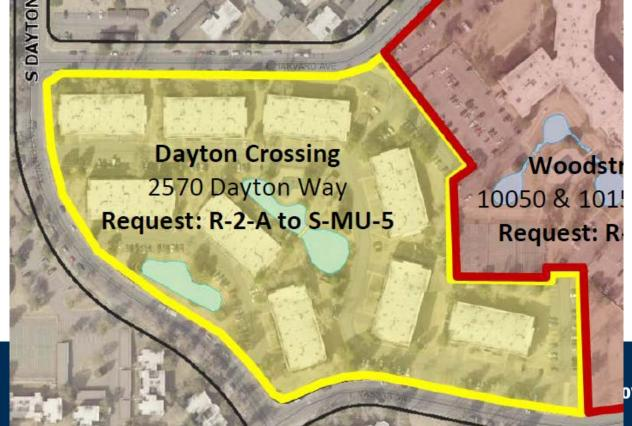


Existing Context - Form/Scale (Woodstream Village Surrounding Properties)



Woodstream Village Surrounding Property Looking West









Dayton Crossing Surrounding Property Looking West





Dayton Crossing Surrounding Property Looking North





Dayton Crossing Surrounding Property Looking South



Process

- Informational Notice: 4/6/19
- Planning Board Notice Posted: 5/21/18
- Planning Board Public Hearing: 6/6/18
 - Unanimously recommended approval
- LUTI Committee: 6/26/18
 - Recommended the request advance to the full City Council
- City Council Public Hearing: 8/6/18



Public Outreach

- RNOs
 - Inter-Neighborhood Cooperation
- No public comments



Review Criteria for Standard Rezoning

- 1. Consistency with Adopted Plans
- 2. Uniformity of District Regulations
- 3. Further Public Health, Safety and Welfare
- 4. Justifying Circumstances
- Consistency with Neighborhood Context, Zone District Purpose and Intent



Standard Rezoning Review Criteria

- 1. Consistency with Adopted Plans
 - Denver Comprehensive Plan 2000
 - Blueprint Denver (2002)
- 2. Uniformity of District Regulations
- 3. Further Public Health, Safety and Welfare
- 4. Justifying Circumstances
- 5. Consistency with Neighborhood Context Description, Zone District Purpose and Intent Statements



Review Criteria: Consistency with Adopted Plans

Comprehensive Plan 2000

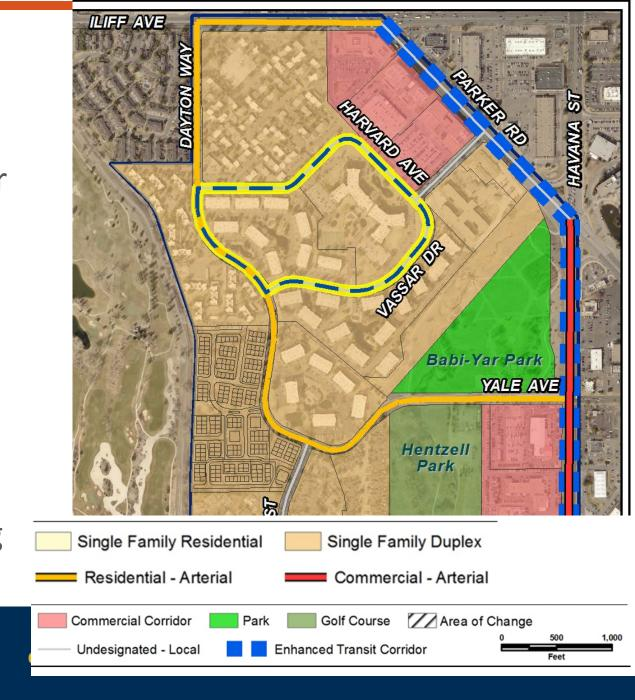
Rezoning request is consistent with the following policies:

- Housing Strategy 1-H Encourage development of housing that meets the increasingly diverse needs of Denver's present and future residents (p. 58)
- Land Use Strategy 3-B Encourage quality infill development that is consistent with the character of the surrounding neighborhood (p 60)



Blueprint Denver (2002)

- Area of Stability
 - Identify and maintain the character of an area while accommodating some new development and redevelopment in appropriate locations (p. 24)
- Single Family Duplex
 - Moderately dense areas with a mixture of housing types, including apartment buildings (p. 42)





Review Criteria: Consistency with Adopted Plans

Blueprint Denver

Rezoning request is consistent with Blueprint Denver because:

- It would accommodate investment in a 38-year old multi-unit building at an appropriate location (Dayton Way is a residential collector, Parker Rd is an Enhanced Transit Corridor)
- It would eliminate a custom, Former Chapter 59 zone district (p. 72, 82)



Rezoning Review Criteria

- 1. Consistency with Adopted Plans
- 2. Uniformity of District Regulations
 - Will result in the uniform application of zone district building form, use, and design regulations across the site.
- 3. Further Public Health, Safety and Welfare
 - Implements adopted plans by supporting reinvestment and opportunities for future expansions of a 38-year old multi-unit residential development.

Standard Rezoning Review Criteria

- 4. Justifying Circumstances
 - Custom, Former Ch. 59 zoning to new Denver Zoning Code
 - Parker Road corridor and redevelopment of commercial areas
- 5. Consistency with (Suburban) Neighborhood Context, Zone District Purpose and Intent
 - Large setbacks and low to mid-rise building forms that reflects existing conditions
 - Purpose of S-MU-5 and S-MU-8 zone districts is for separated, multi-unit building forms from single family areas that reflects existing conditions

CPD Recommendation

<u>CPD recommends approval</u>, based on finding that all review criteria have been met

- 1. Consistency with Adopted Plans
- 2. Uniformity of District Regulations
- 3. Further Public Health, Safety and Welfare
- 4. Justifying Circumstances
- Consistency with Neighborhood Context, Zone District Purpose and Intent

