

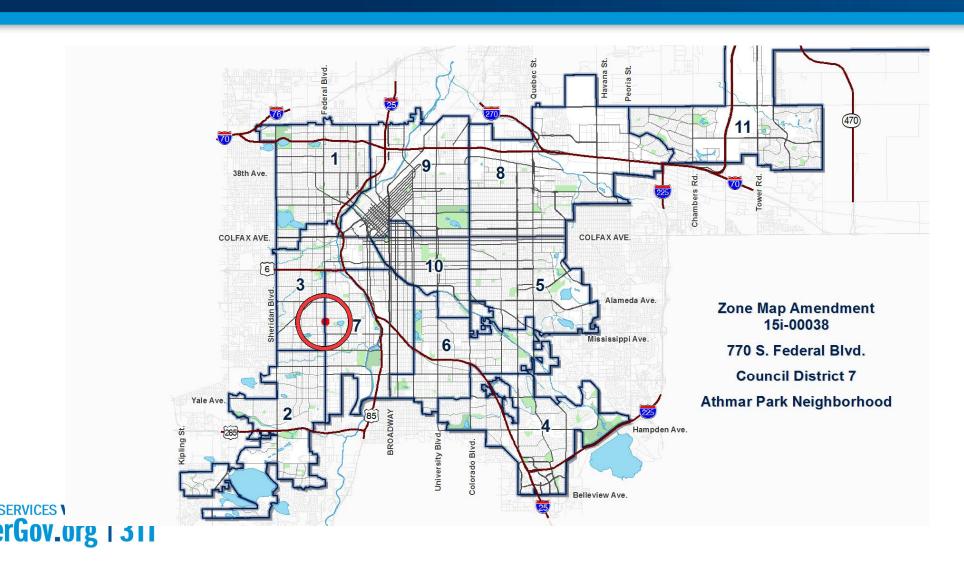
### Rezoning 770 S Federal Blvd

2015I-00038: from B-A-1 with waivers to E-MX-3



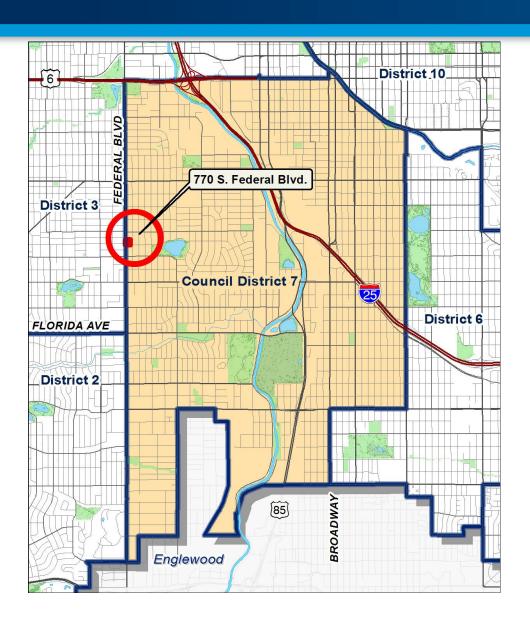


### 770 S Federal Blvd B-A-1 with waivers to E-MX-3





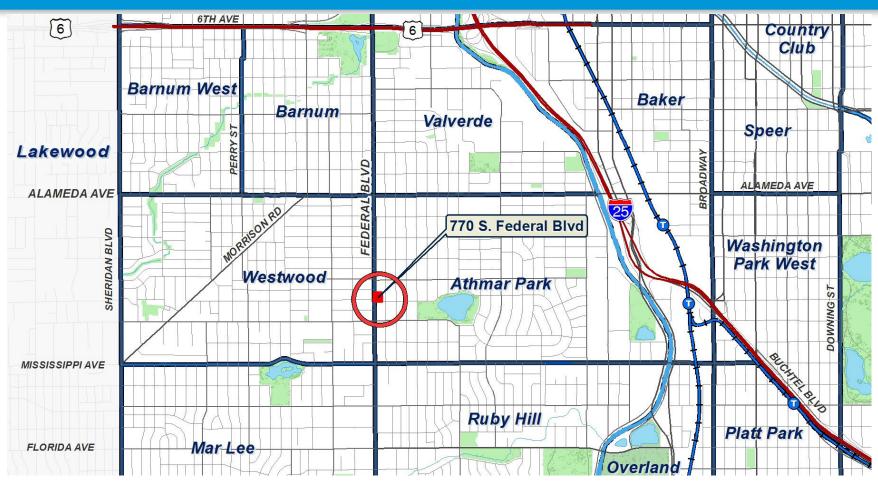
### **Council District**



erGov.org 311



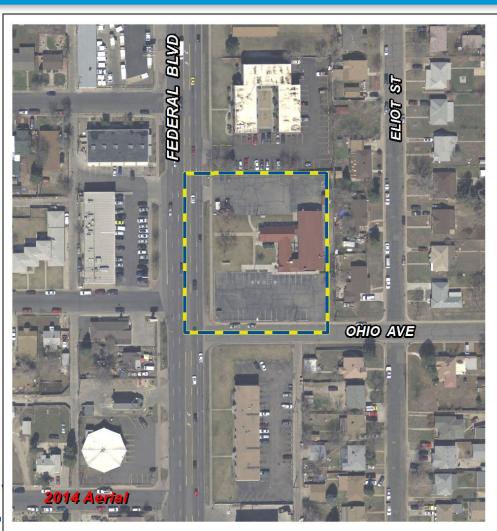
### Athmar Park Neighborhoo



erGov.org 311



### DENVER THE MILE HIGH CITY

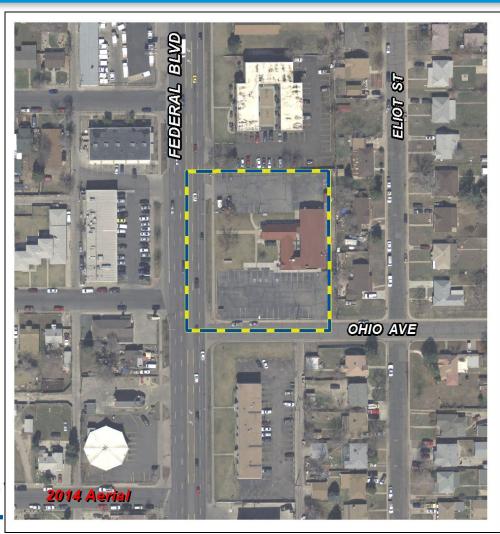


- Intersection of Federal Blvd and Ohio Ave
- East side of Federal between Alameda and Mississippi





### DENVER THE MILE HIGH CITY



- Property:
  - 45,400 square feet
  - Single story church
- Property Owner:
   Central Federal Investors
  - Requesting rezoning to allow for mixed-use development
  - Representative:Dennis McLin
- Rezone from B-A-1 w/waivers to E-MX-3



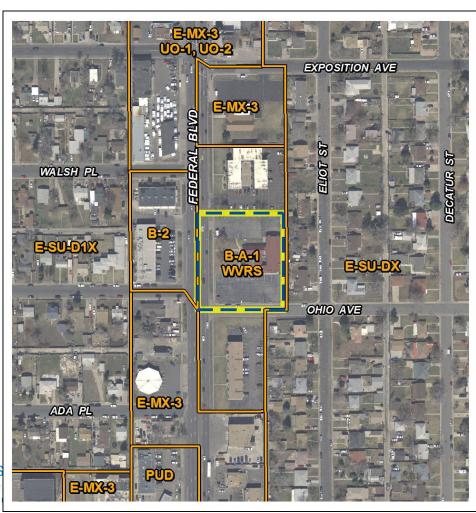


### **Existing Conte**

- Zoning
- Transit Service
- Land Use
- Building Form/Scale



## Existing Context – Zoning



Site: B-A-1 w/ waivers

North: B-A-1 w/ waivers, E-

MX-3

West: B-2

South: B-A-1 w/ waivers, E-

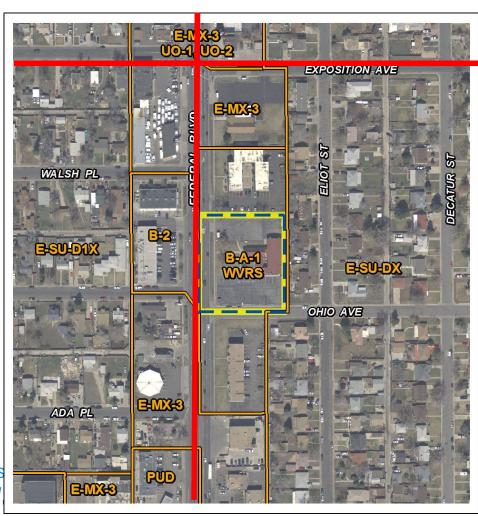
MX-3

East: E-SU-DX





### Existing Context – Transit Service



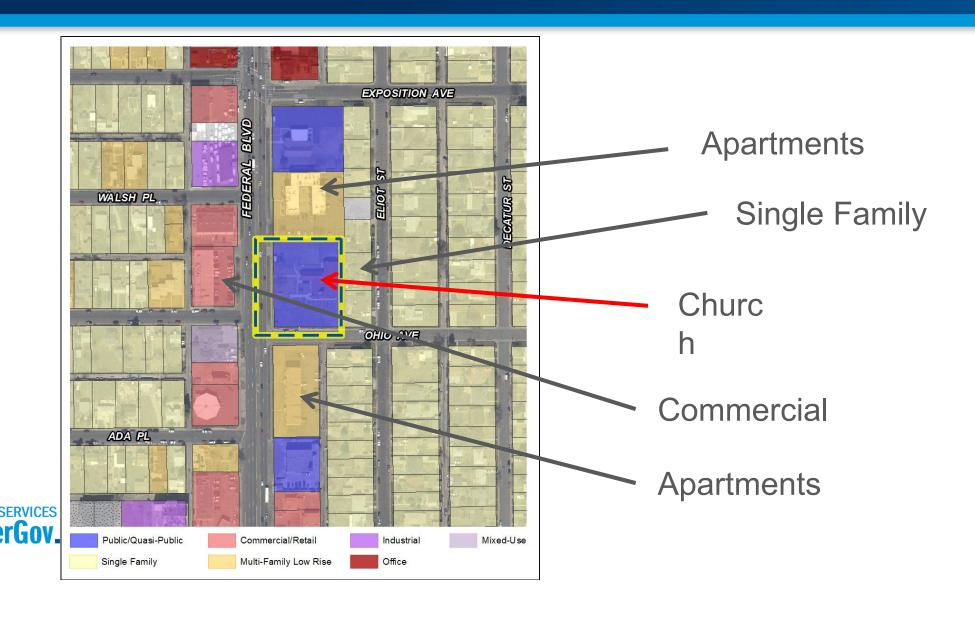
#### **RTD Transit Service:**

- Routes 30, 30L, 31, 36L on Federal Boulevard provide high frequency service
- Route 11 on Exposition





## Existing Context – Land Use




















South







- Notice of Receipt of Application: October 15, 2015
- Notice of Planning Board Public Hearing: Nov 4, 2015
  - Council Office
  - Athmar Park Neighborhood Association
  - Inter-Neighborhood Cooperation (INC)
  - United Community Action Network Inc.
  - Notification signs posted on property 10/20 11/4
- Planning Board: 11/4/15
  - Athmar Park Neighborhood Association spoke in favor
- Neighborhoods & Planning Committee: Nov 18
- City Council Public Hearing: January 11



### Request: E-MX-3

Urban Edge Neighborhood Context – Mixed Use – 3 stories max. ht.









### Denver Zoning Code Review Criteria

- 1. Consistency with Adopted Plans
- 2. Uniformity of District Regulations
- 3. Further Public Health, Safety and Welfare
- 4. Justifying Circumstances
- Consistency with Neighborhood Context,Zone District Purpose and Intent





#### Denver Zoning Code Review Criteria

- 1. Consistency with Adopted Plans
  - Comprehensive Plan 2000
  - Blueprint Denver: An Integrated Land Use and Transportation Plan
  - Athmar Park Neighborhood Perimeter Plan
- 2. Uniformity of District Regulations
- 3. Further Public Health, Safety and Welfare
- 4. Justifying Circumstances
- 5. Consistency with Neighborhood Context, Zone District Purpose and Intent



erGov.org

# Review Criteri Consistency with Adopted Plan

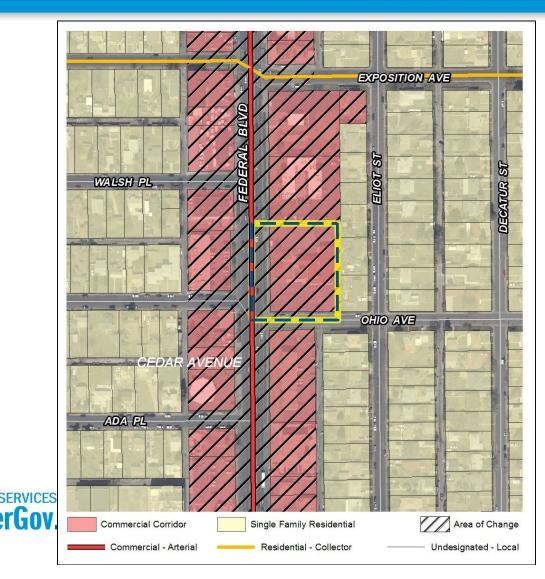
#### Comprehensive Plan 2000

The proposal is consistent with many Denver Comprehensive Plan strategies, including:

- Environmental Sustainability Strategy 2-F Conserve land by **promoting infill development** with Denver at sites where services and infrastructure are already in place; designing mixed use communities and reducing sprawl so that residents can live, work and play within their own neighborhoods.
- Environmental Sustainability Strategy 4-A Promote the development of sustainable communities and centers of activity where shopping, jobs, recreation and schools are accessible by multiple forms of transportation, providing opportunities for people to live where they work. (pg. 41)
- Land Use Strategy 3-B Encourage quality infill development that is **consistent with the character of the surrounding neighborhood**; that offers opportunities for increased density and more amenities; and that broadens the variety of compatible uses.
- Land Use Strategy 4-A Encourage mixed-use, transit-oriented development that makes effective use of existing transportation infrastructure, supports transit stations, increases transit patronage, reduces impact on the environment, and encourages vibrant urban centers and neighborhoods. (pg. 60)
- Mobility Strategy 4-E Continue to promote mixed-use development, which enables people to live near work, retail and services. (pg. 78)



## Review Criteri Consistency with Adopted Plan



#### **Blueprint Denver (2002)**

- Land Use Concept:
  - Commercial Corridor
  - Area of Change
- Future Street
   Classification:
  - Federal
    - Commercial Arterial
    - Enhanced Transit
       Corridor
  - Ohio
    - Undesignated Local



# Review Criteri Consistency with Adopted Plai



#### **Blueprint Denver (2002)**

- Land Use Concept:
  - Commercial Corridor
  - Area of Change
- Future Street
   Classification:
  - Federal
    - Commercial Arterial
    - Enhanced Transit
       Corridor
  - Ohio
    - Undesignated Local



# Review Criteri Consistency with Adopted Plai



#### **Blueprint Denver (2002)**

- Land Use Concept:
  - Commercial Corridor
  - Area of Change
- Future Street
   Classification:
  - Federal
    - Commercial Arterial
    - Enhanced Transit
       Corridor
  - Ohio
    - Undesignated Local




# Review Criteri Consistency with Adopted Plan

#### hmar Park Neighborhood Perimeter Plan (2000)

Goal 1: Promote neighborhood stability, support preservation of the neighborhood character, and create a sense of place. (pg. 14)

#### Strategies:

- Continue to maintain integrity of the residentially zoned areas
- Identify areas along transit corridors that could be rezoned for mixed use, transit supporting development
- Identify characteristics that make Athmar Park a unique neighborhood and promote the neighborhood as a good place to live and work.
- Encourage collaboration between neighborhood residents and neighborhood businesses to promote the neighborhood as a location/destination.
- Develop identifying gateways, signage, landscaping, etc. that will promote/identify Athmar Park.
- Develop joint neighborhood projects with the neighborhood schools.





# Review Criteri Consistency with Adopted Plan


#### hmar Park Neighborhood Perimeter Plan (2000)

Goal 2: Encourage business growth, revitalization, and development in the commercial areas along the Athmar Park neighborhood edges and in the industrial area.

#### Strategies:

- Target new commercial retail to come to Athmar Park and identify businesses that will add to the "mix" of retail establishments.
- Encourage businesses to remain in Athmar Park or to expand operations in appropriately zoned areas.
- Encourage infill development and/or creative use of existing buildings including mixed-use zoning on identified transit corridors.
- Encourage organization of business affiliations within commercial areas.
- Promote the commercial and industrial areas as good investment opportunities.

Action Items: Encourage mixed-use development and identify appropriate areas along the transit corridors for





#### **Denver Zoning Code Review Criteria**

#### 1. Consistency with Adopted Plans

 CPD finds the rezoning is consistent with Comprehensive Plan 2000, Blueprint Denver, and applicable small area plans

#### 2. Uniformity of District Regulations

- Application supports consistent use of zone district
  - E-MX-3 is mapped on along Federal Blvd near the property.

#### 3. Further Public Health, Safety and Welfare

- Application consistent with public health, safety and welfare
- 4. Justifying Circumstances
- 5. Consistency with Neighborhood Context, Zone District Purpose and Intent



### Denver Zoning Code Review Criteria

- 1. Consistency with Adopted Plans
- 2. Uniformity of District Regulations
- 3. Further Public Health, Safety and Welfare
- 4. Justifying Circumstances
  - Changed or changing conditions: "The land or its surrounding environs has changed or is changing to such a degree that it is in the public interest to encourage a redevelopment of the area or to recognize the changed character of the area."
  - Changes that have occurred since current zoning was adopted
    - Adoption of Comp Plan 2000, Blueprint Denver, and Athmar Park Plans
    - Adoption of the DZC with mixed use districts that implement goals and objectives of adopted plans
    - Redevelopment along Commercial Corridors that align with MX zoning development standards that were not prevalent at time of existing zoning adoption.
- 5. Consistency with Neighborhood Context, Zone District Purpose and Intent



#### **Review Criter**

#### Denver Zoning Code Review Criteria

- 1. Consistency with Adopted Plans
- 2. Uniformity of District Regulations
- 3. Further Public Health, Safety and Welfare
- 4. Justifying Circumstances
- 5. Consistency with Neighborhood Context, Zone District Purpose and Intent
  - Urban Edge Neighborhood Context
    - The Context is characterized by low scale buildings except for some mid- rise commercial and mixed use structures, particularly at nodes or along arterial streets (pg. 4.1-1)
    - The Mixed Use Zone Districts are intended to promote safe, active, and pedestrian-scaled, diverse areas and enhance the convenience and ease of walking, shopping and public gathering within and around the city's neighborhoods. (pg. 4.2-3)





#### **CPD** Recommendation

 CPD recommends APPROVAL of Application #2015I-00038 to rezone 770 S Federal Boulevard from B-A-1 with waivers to the E-MX-3 Zone District, based on finding all review criteria have been met.