

Official Map Amendments

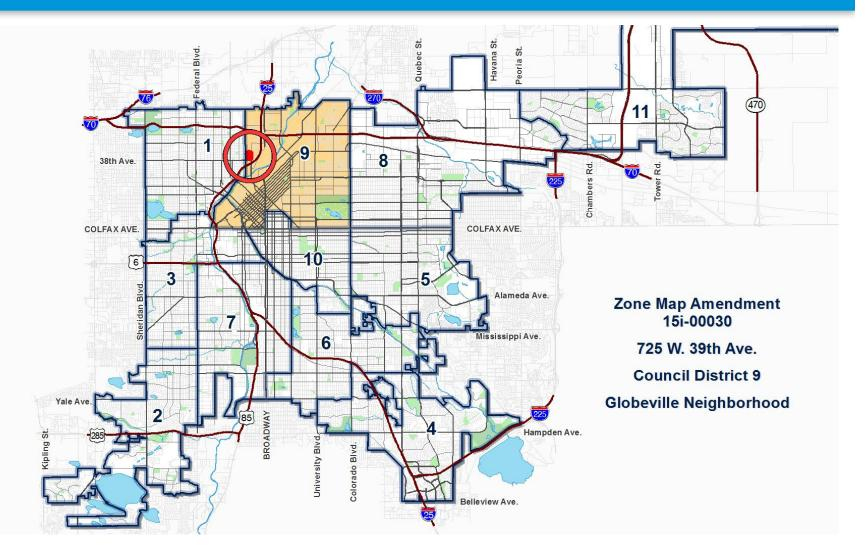
#2015I-00030 725 W 39th Ave

Denver City Council March 29th, 2016



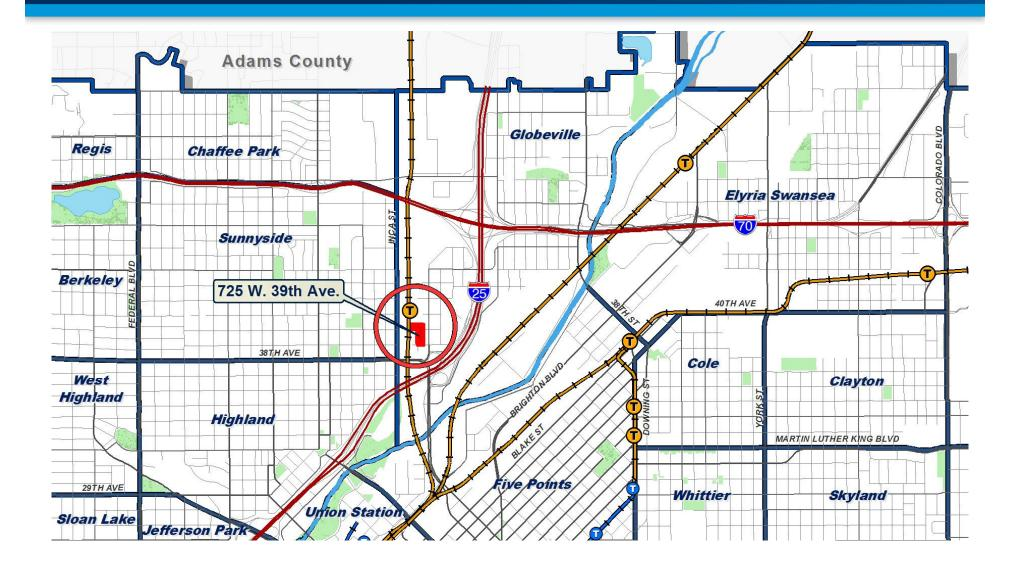


Location: North Denver, District 9



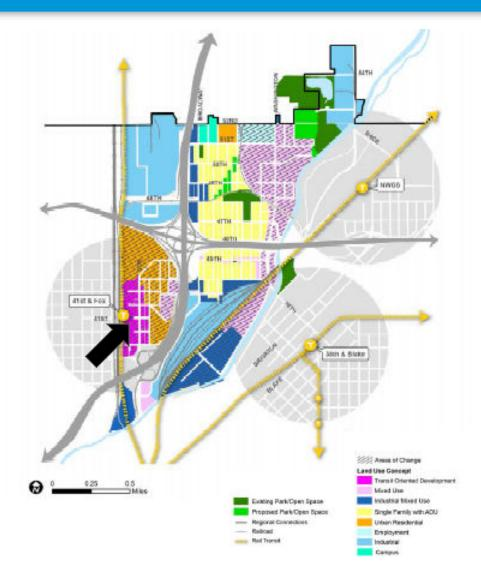


Location: Globeville





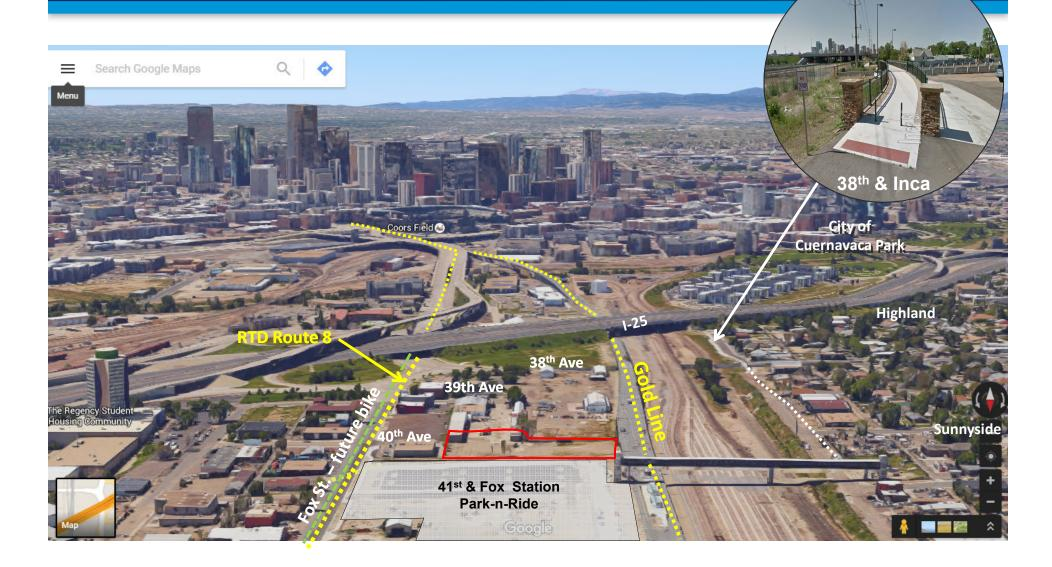
SE Globeville





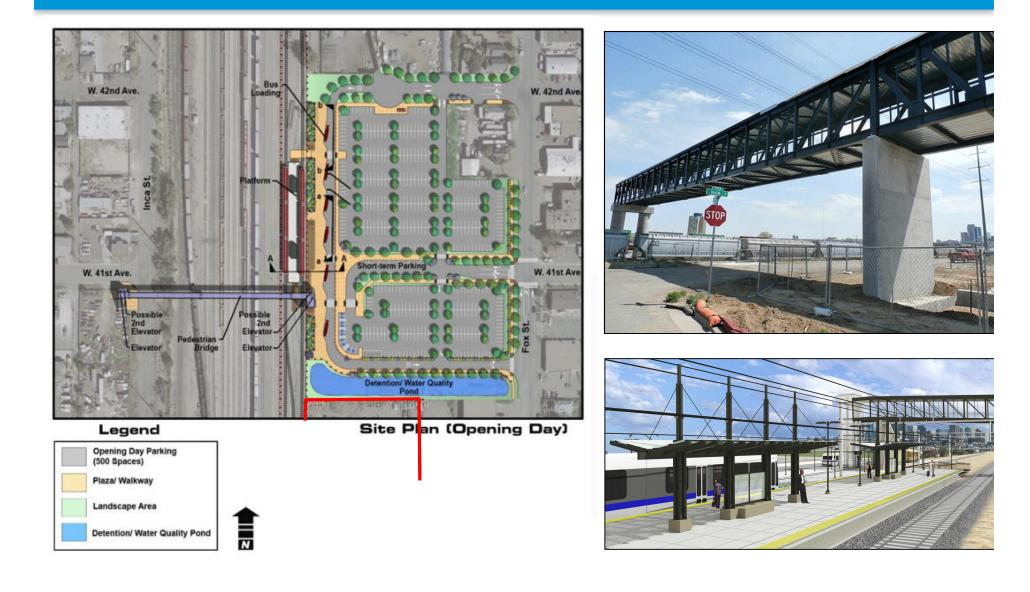


SE Globeville



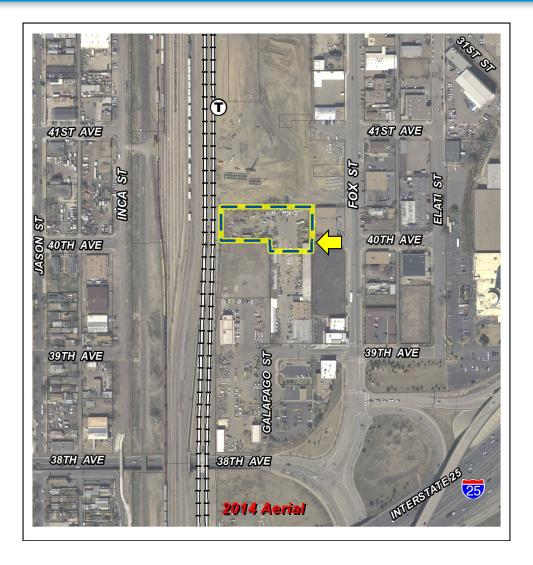


41st & Fox Station





Property Location, Request



- Property:
 - 1.44 Ac.
 - Access to Fox St at 39th Ave
 - Owner Request:
 Zoning to allow for transit oriented development



Existing Context - Zoning



- Site & Surrounding Zoning:
 - I-B, UO-2
 - Heavy Industrial
 - Billboard Use
 Overlay
 - I-A, UO-2
 - Light Industrial
 - Billboard Use
 Overlay



Request: C-MX-20 Urban Center - Mixed Use - 20 Story Max



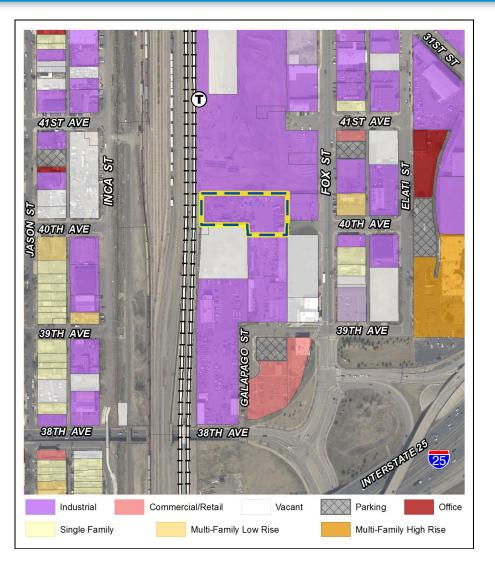
C-MX-20

- Compact, Walkable & diverse uses,
- Supported by Collector, arterial streets and multimodal transit
- **Mixed Use Development:** Street-active with pedestrian-scaled ground level
- Up to 20 stories





Existing Context – Land Use





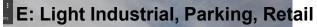


Existing Context – Building Form/Scale

















Rezoning Process

- Public Outreach
 - RNOs
- Denver Neighborhood Association, Inc., Elyria Swansea/Globeville Business Association, Inter-Neighborhood Cooperation (INC), North Highlands Neighbors Association, Globeville Civic Association #2, United Community Action Network Inc. (UCAN), Globeville Civic Association #1, Denver Urban Resident Association
 - Written Notice of Receipt of Application (Jul 9th)
 - Written Notice / Signs Posted for Nov 4th Planning Board Public Hearing (15 day)
 - Written Notice for Dec 9th Neighborhood and Planning Committee Meeting (Nov 23rd)
 - February 29th 2016:
 - Council Approved Modification Request
 - Council Hearing Rescheduled to March 29th 2016
 - Applicant outreach
 - Letter of Support from **UCAN**



Review Criteria

Denver Zoning Code Review Criteria

- 1. Consistency with Adopted Plans
 - Comprehensive Plan 2000
 - Blueprint Denver: A Land Use and Transportation Plan
 - 41st & Fox Station Area Plan
 - Globeville Neighborhood Plan (2012)
- 2. Uniformity of District Regulations
- 3. Further Public Health, Safety and Welfare
- 4. Justifying Circumstances
- 5. Consistency with Neighborhood Context, Zone District Purpose and Intent



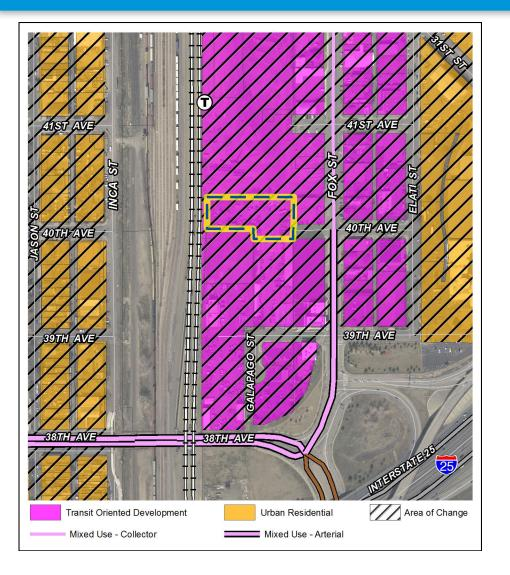


Comprehensive Plan 2000

- Conserve land by promoting infill development (ES 2F)
- Promote sustainable centers of live / work activity (E&C 4A)
- Encourage Mixed Use, TOD (LU 4-A)
- Encourage densities for diverse housing needs & public transportation (LS 3-B)







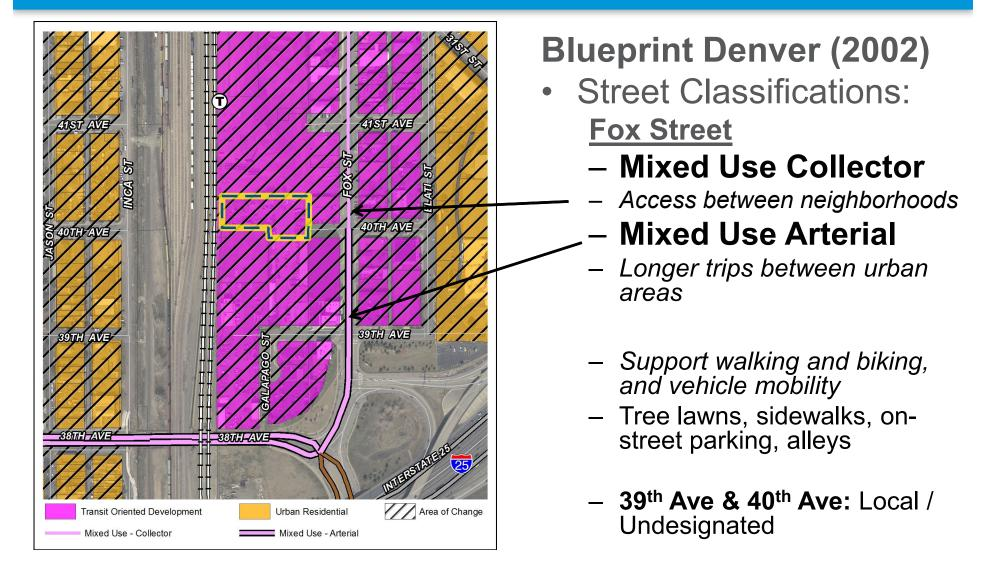
Blueprint Denver (2002)

- Land Use Concept:
 - Transit-Oriented
 Development
 - Correlates with mass transit
 - Balanced mix of uses
 - Compact, mid to high density

– Area of Change

- Channel growth to achieve benefits . . .
- Improved transit access to jobs housing and services
- Fewer & shorter auto trips







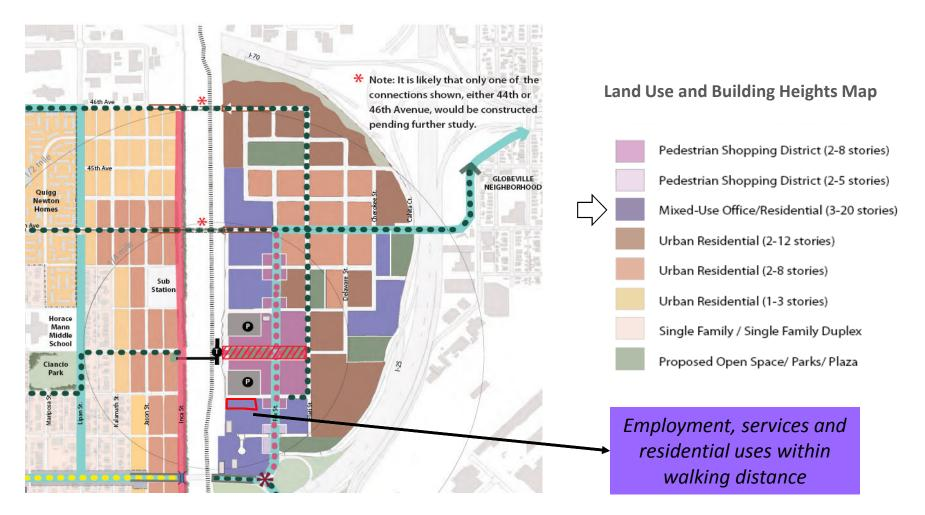
GLOBEVILLE NEIGHBORHOOD PLAN (2014)



• Supports land use and building height recommendations in 41st & Fox Station Area Plan



41st & Fox Station Area Plan (2009)





Review Criteria

Denver Zoning Code Review Criteria 1. Consistency with Adopted Plans

2. Uniformity of District Regulations

 C-MX-20 would result in uniform application of district building form, use and design regulations

3. Further Public Health, Safety and Welfare

- 4. Justifying Circumstances
- 5. Consistency with Neighborhood Context, Zone District Purpose and Intent





Justifying Circumstance

Denver Zoning Code Review Criteria

- 1. Consistency with Adopted Plans
- 2. Uniformity of District Regulations
- 3. Further Public Health, Safety and Welfare

4. Justifying Circumstances –

- The land or its surrounding environs has changed or is changing to such a degree that it is in the public interest to encourage a redevelopment of the area or to recognize the changed character of the area
 - Station platform, ped bridge & park-n-ride nearing completion
 - Nearby properties recently rezoned to C-MX-20, C-MX-12 & C-MS-8
 - New development: 39th Ave & Fox (Retail), and 42nd & Delaware (Regency)



C-MX-20 Zone District

- 5. Consistency with Neighborhood Context and Zone District Purpose and Intent
- C-MX-20 (Urban Center–Mixed Use– 20 Story Max)
 - Urban Center Context: Compact, Walkable & Diverse Uses
 - Meets the desired neighborhood context (per adopted plans)
 - C-MX-20 Mixed Use Development:
 - Street-active and pedestrian-scaled ground level
 - Density, Diversity supports walking, shopping & public gathering near transit

FOR CITY SERVICES VIEND to 20 stories DenverGov.org | 311



CPD Recommendation

CPD Finding: All review criteria have been met Recommendation: <u>Approval</u>

- Planning Board Recommendation: Approval (Unanimous 8-0)
- 1. Consistency with Adopted Plans
- 2. Uniformity of District Regulations
- 3. Further Public Health, Safety and Welfare
- 4. Justifying Circumstances
- 5. Consistency with Neighborhood Context, Zone District Purpose and Intent

