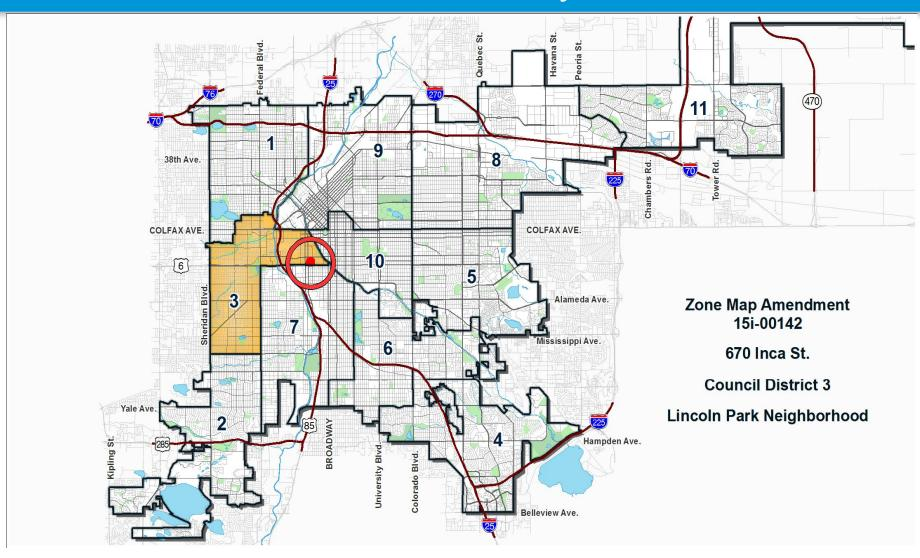


### 668-670 Inca Street

PUD #144 to U-RH-3A

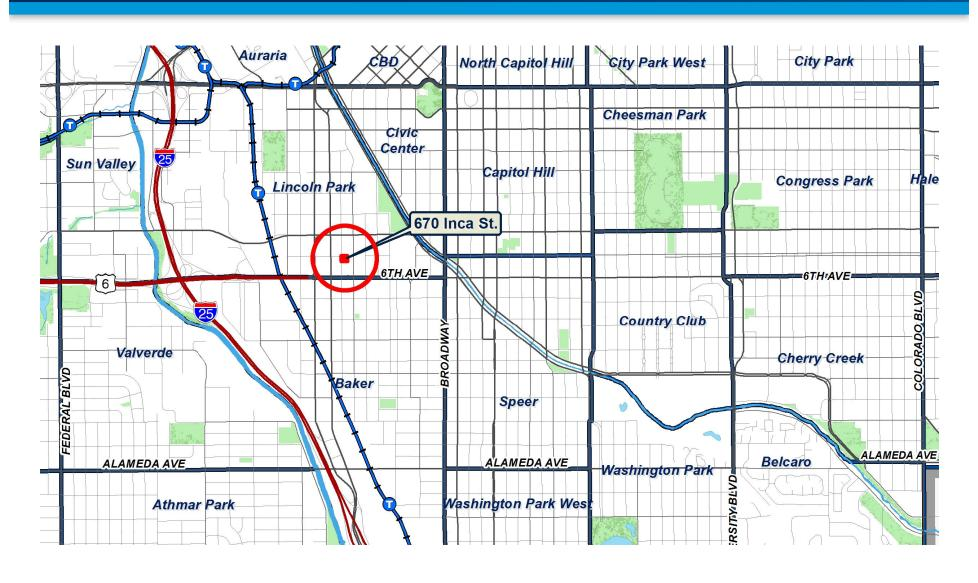


# 668-670 Inca Street PUD #144 to U-RH-3A City Council District 3



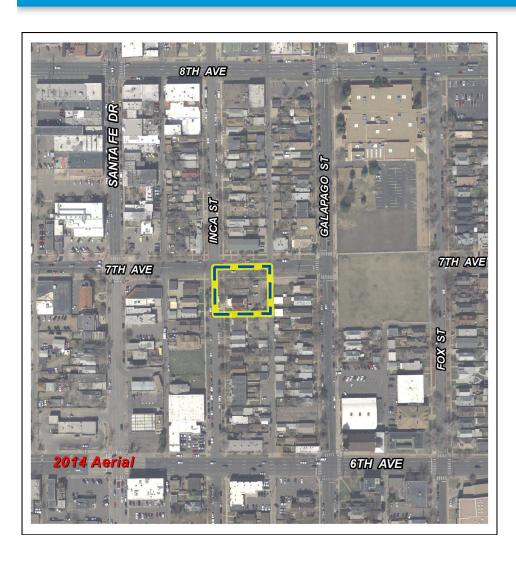


### La Alma/Lincoln Park Neighborhood





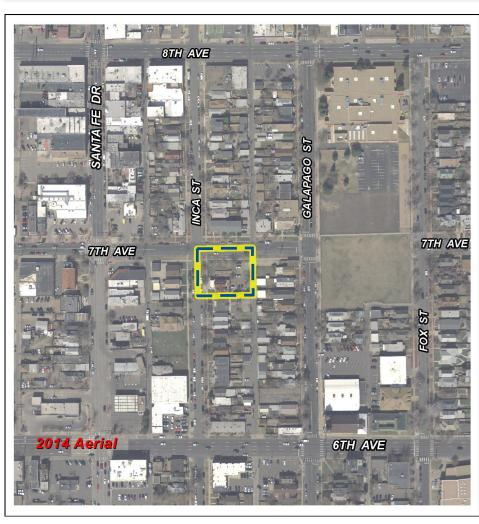
#### Location



- 1 block north of 6<sup>th</sup>
   Avenue
- 1 block east of Santa Fe Drive
- 4 blocks west of
   Denver Health
   Campus and Speer
   Boulevard



#### Request



- Property:
  - 12,500 sq. ft., 0.29acres
  - Existing SingleFamily Structure
- Property Owner:
  - Requesting rezoning to redevelop vacant portion of property
- Rezone from PUD #144 to U-RH-3A

Reminder: Approval of a rezoning is not approval of a proposed specific development



#### Request: U-RH-3A

<u>Urban Neighborhood Context – Row House – 3 stories max.</u> ht.

### DIVISION 5.1 NEIGHBORHOOD CONTEXT DESCRIPTION









#### SECTION 5.1.1 GENERAL CHARACTER

SECTION 3.1.1 GENERAL CHARACTER

The Urban Neighborhood Context is primarily characterized by single-unit and two-unit residential uses. 
Small scale multi-unit residential uses and commercial areas are typically embedded in residential areas.

Contemporarily residential descriptions are positional titles. 

United States and Contemporarily of the Co Smalls scale mure-unit residential uses and commercial areas are typically embedded in residential areas.

Single-unit residential structures are typically Urban House forms. Multi-unit building forms are hypically Urban House forms. Commercial building forms are hypically Urban House forms. Commercial building forms are hypically than the property of the property Single-unit residential structures are typically Urban House forms. Musti-unit busining forms are opically Bow House forms embedded with other residential building forms. Commercial buildings are typically shop and decount of the same buildings are typically shop using the same typically shop using the Row House forms embedded with other residential building forms. Commercial buildings are typically Shop front and General forms that may contain a miteriar of uses within the same building. Single- and two-unit residential are primarily located along local and residential arterial streets. Multi- suff residential uses a located along local create; residential and related uses are located along local create; residential and related uses are arrestanced. Some and main streets. Commercial society. residential uses are primarily located along local and residential arterial streets. Must usust residential uses are located along local streets, residential and reliand use arterials, and main streets. Commercial uses are located along schools along administration are located as the located along schools are used to see the located at the located a are located along local streets, residential and mixed use arterials, and main streets. Commercial uses are primarily located along mixed use arterial or main streets but may be located at or between intersections of

#### SECTION 5.1.2 STREET, BLOCK AND ACCESS PATTERNS

SECTION 5.1.2 SIREE, BLOCK AND ACCESS PATIERNS

The Urban Neighborhood Context consists of a regular pattern of block shapes surrounded by an orthogonal street grid. Orthogonal streets provide a regular pattern of pedestrian and vehicular connections through the counterpart and those is a consistent and retireat. Block stope and those are consistent and natural. street grid. Orthogonal streets provide a regular pattern of pedestrian and venicular connections through this context and there is a consistent presence of alleys. Block sizes and shapes are consistent and primarthis context and there is a consument presence or aways. Mock states and images are consument into primary which detached sidewalks (though attached sidewalks are also found), true lawns where provided for by the state and outside analysis and buddenance in the fount author). SECTION 5.1.3 BUILDING PLACEMENT AND LOCATION

SECTION 5.1.3 BUILDING PLACEMENT AND LOCATION

Residential buildings typically have consistent moderate front setbacks, shallow side setbacks and consistent orientation. Commercial buildings typically have consistent orientation and shallow front setbacks with park-SECTION 5.1.4 BUILDING HEIGHT

SECTION 3-1.4 BUILDING HEIGH!
The Urban Neighborhood Context is characterized by low scale buildings except for some mid-rise commercial and mixed one structures, narregularly at nodes, or along arterial squeet. SECTION 5.1.5 MOBILITY

SECTION 5.1.5 MOBILITY

There is a balance of pedestrian, bicycle and wehicle reliance with greater access to the multi-modal transportation evolution.

#### DENVER ZONING CODE







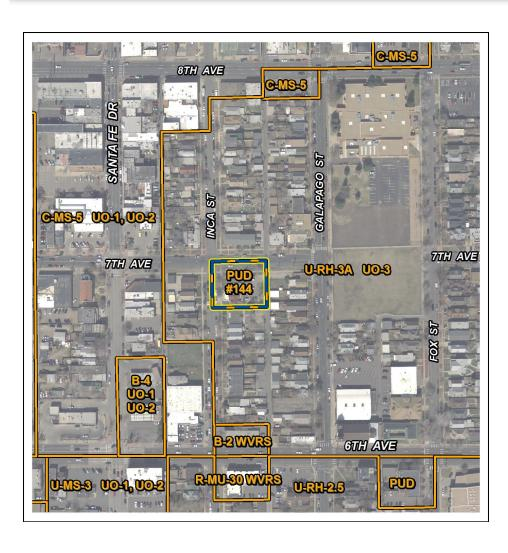


#### **Existing Context**

- Zoning PUD #144
- Land Use Single Family Residential/Vacant
- Building Form/Scale Existing 2-story Residence



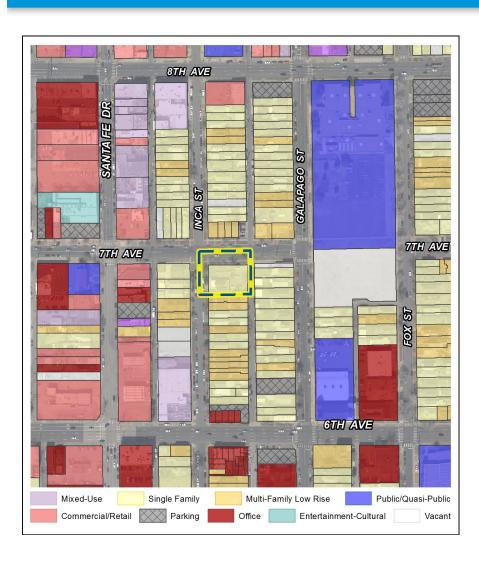
### Existing Context – Zoning



- Existing Zoning PUD #144 (1984) to allow the home to also be used as an office and design studio
- Surrounding Zoning –
   U-RH-3A on all sides



### Existing Context – Land Use



- Existing Residential Land use
- Adjacent to single family, duplex and townhome land uses



## Existing Context – Building Form/Scale









- 1. Consistency with Adopted Plans
- 2. Uniformity of District Regulations
- 3. Further Public Health, Safety and Welfare
- 4. Justifying Circumstances
- Consistency with Neighborhood Context,Zone District Purpose and Intent



#### Summary of Public Notice

- Receipt of complete rezoning application October 22, 2015
- Planning Board public hearing January 6, 2016
- PLAN Committee tentatively January 20, 2016
- City Council Public hearing tentatively February 29, 2016
- RNOs:
  - Lowry Community Master Association
  - · Lowry United Neighbors

- Denver Neighborhood Association, Inc.
- Inter-Neighborhood Cooperation
- To date, no comment letters have been received.



#### Denver Zoning Code Review Criteria

- 1. Consistency with Adopted Plans
  - Comprehensive Plan 2000
  - Blueprint Denver: A Land Use and Transportation
     Plan
  - La Alma/Lincoln Park Neighborhood Plan (2010)
- 2. Uniformity of District Regulations
- 3. Further Public Health, Safety and Welfare
- 4. Justifying Circumstances
- 5. Consistency with Neighborhood Context, Zone District Purpose and Intent

DenverGov.org | 311

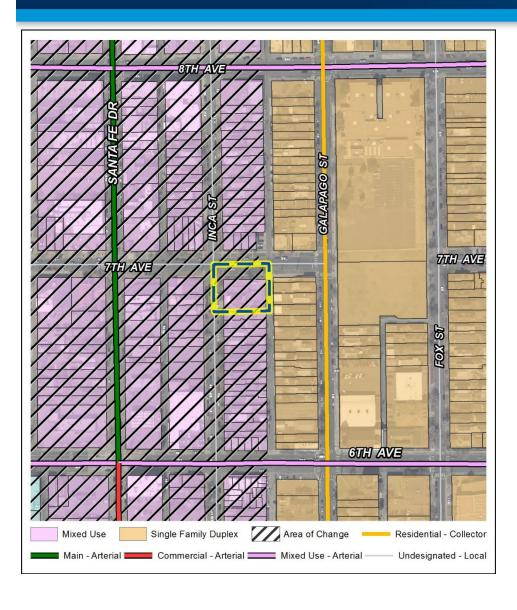


#### **Comprehensive Plan 2000**

- Environmental Sustainability Strategy 2-F —
   "Conserve land by promoting infill development
   within Denver at sites where services and
   infrastructure are already in place" (p. 39).
- Land Use Strategy 3-B "Encourage quality infill development that is consistent with the character of the surrounding neighborhood; that offers opportunities for increased density and more amenities; and that broadens the variety of compatible uses" (p. 60).
- Legacies Strategy 3-A "Identify areas in which increased density and new uses are desirable and can be accommodated" (p. 99).

DenverGov.org 311





### Blueprint Denver (2002)

- Land Use Concept:
  - Mixed Use
    - Higher intensity than other residential areas
    - Employment base as well as housing
  - Area of Change





#### **Blueprint Denver (2002)**

- Future Street
   Classification:
  - West 7<sup>th</sup> Avenue & Inca
     Street
    - Undesignated Local providing local access

Reminder: Evaluating whether the proposed zone district is consistent with the Future Street Classification, but not to assess the traffic impacts of a specific development proposal.



#### La Alma/Lincoln Park Neighborhood Plan (2010) Vision and Goals

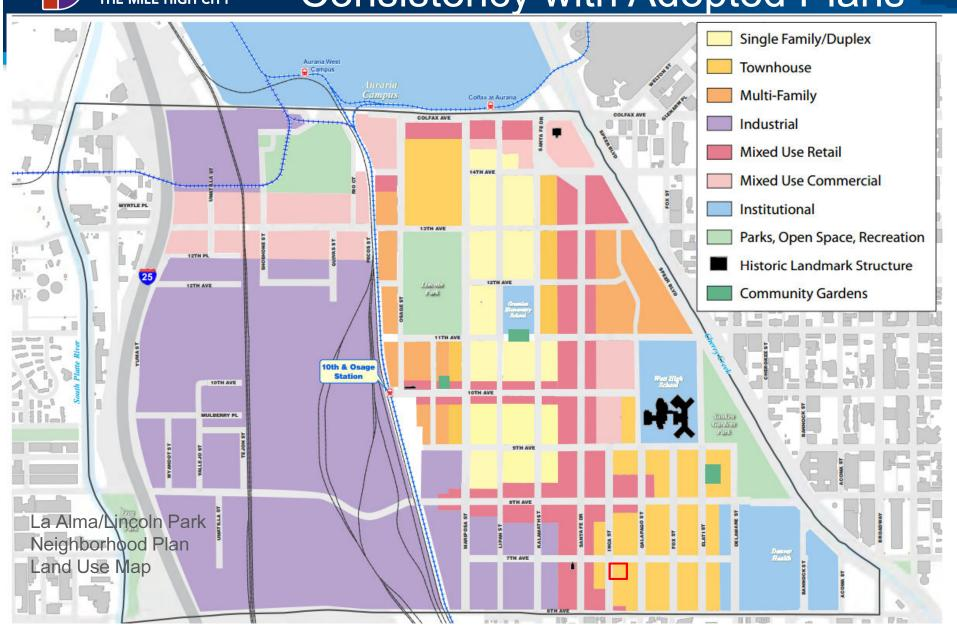
- "Redevelopment is focused in three areas: the 10<sup>th</sup> & Osage Station area, the Santa Fe Corridor and along 13<sup>th</sup> Avenue west of Osage Street."
- "Stability is improved within existing residential areas, and supported by zoning within established residential character areas."

#### **Framework Plan**

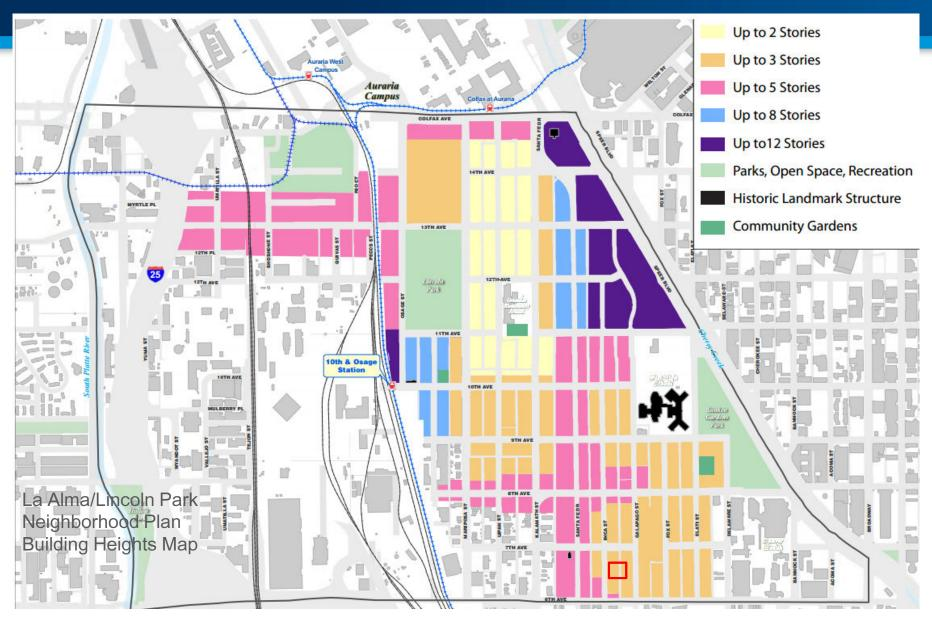
- "Apply appropriate small lot residential zoning in residential Areas
  of Stability to maintain the character of the neighborhood while
  allowing moderate infill and density."
- "Building height should...be limited to 1-2 stories in the northern residential area and 1-3 stories in the southern residential

Denvergov.org 1311



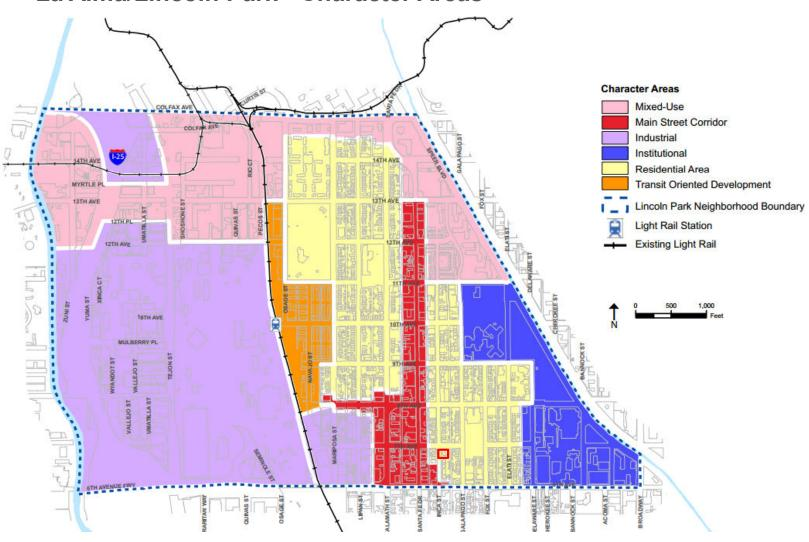








#### La Alma/Lincoln Park - Character Areas





- 1. Consistency with Adopted Plans
  - CPD finds the rezoning is consistent with Comprehensive Plan 2000, Blueprint Denver, La Alma/Lincoln Park Neighborhood Plan
- 2. Uniformity of District Regulations
- 3. Further Public Health, Safety and Welfare
- 4. Justifying Circumstances
- 5. Consistency with Neighborhood Context, Zone District Purpose and Intent



- 1. Consistency with Adopted Plans
- 2. Uniformity of District Regulations
- 3. Further Public Health, Safety and Welfare
- 4. Justifying Circumstances
  - Section 12.4.10.8.A.4, "The land or its surrounding environs has changed or is changing to such a degree that it is in the public interest to encourage a redevelopment of the area or to recognize the changed character of the area." CPD finds this criteria is met.
- 5. Consistency with Neighborhood Context, Zone District Purpose and Intent



- 1. Consistency with Adopted Plans
- 2. Uniformity of District Regulations
- 3. Further Public Health, Safety and Welfare
- 4. Justifying Circumstances
- Consistency with Neighborhood Context,Zone District Purpose and Intent



#### **CPD** Recommendation

### CPD recommends approval, based on finding all review criteria have been met

- 1. Consistency with Adopted Plans
- 2. Uniformity of District Regulations
- 3. Further Public Health, Safety and Welfare
- 4. Justifying Circumstances
- Consistency with Neighborhood Context,Zone District Purpose and Intent