Community Planning and Development

Planning Services



201 W. Colfax Ave., Dept. 205 Denver, C0 80202 p: 720.865.2915 f: 720.865.3052 www.denvergov.org/CPD

TO:Denver City Council, Neighborhoods and Planning CommitteeFROM:Theresa Lucero, Senior City PlannerDATE:February 25, 2016RE:Official Zoning Map Amendment Application #2015I-00169210 St. Paul StreetRezoning from PUD-G #1 to C-CCN-7 and C-CCN-8

Staff Report and Recommendation

Based on the criteria for review in the Denver Zoning Code, staff recommends *approval* for map amendment application #2015I-00169 for a rezoning from PUD-G #1 to C-CCN-7 and C-CCN-8

Request for Rezoning

Application: Address: Neighborhood/Council District: RNOs: Area of Property:	2015I-00169 210 St. Paul Street Cherry Creek Neighborhood / City Council District 10 Cherry Creek Area Business Alliance; Cherry Creek North Neighborhood Association; Cherry Creek North Business Improvement District; Harman Neighborhood Association, Inc.; Capitol Hill United Neighborhoods, Inc.; Denver Neighborhood Association, Inc.; Inter-Neighborhood Cooperation 25,205 SF square feet or 0.57 acres
Current Zoning:	PUD-G #1
Proposed Zoning:	C-CCN-7 and C-CCN-8
Property Owner(s):	2 nd & St Paul, LLC and BAH-PLA, LLC
Owner Representative:	Phil Workman

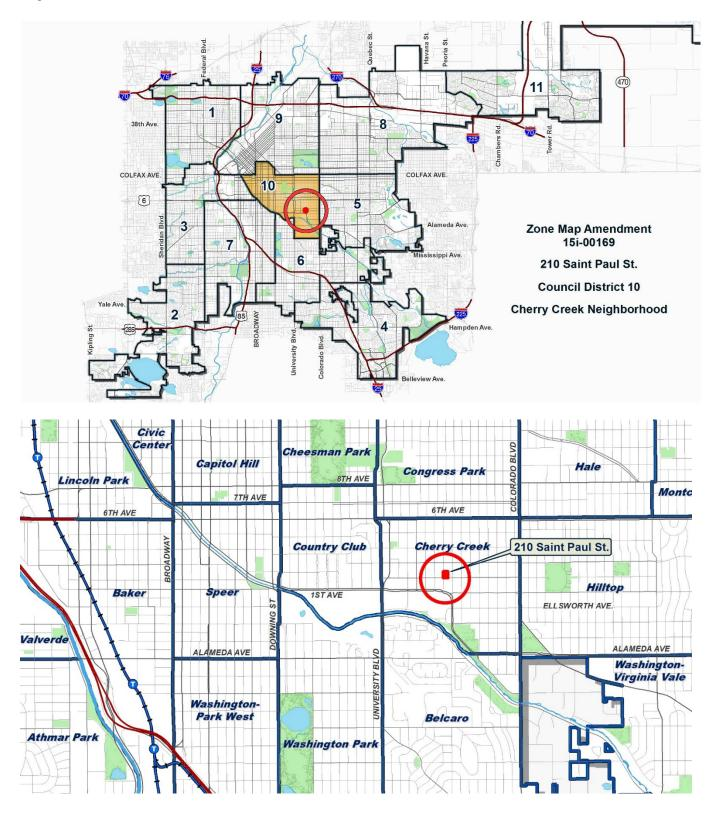
Summary of Rezoning Request

- The subject property is a single parcel which contains one existing commercial structure that was built in 1979.
- The property owner proposes to rezone the subject property to the same zone district as surrounding properties in order to redevelop the entire property for residential occupancy with ground story retail.
- The C-CCN-8 district is proposed for the larger southern portion of the property, and the C-CCN-7 district is proposed for the smaller norther portion of the property (see map on page 3).

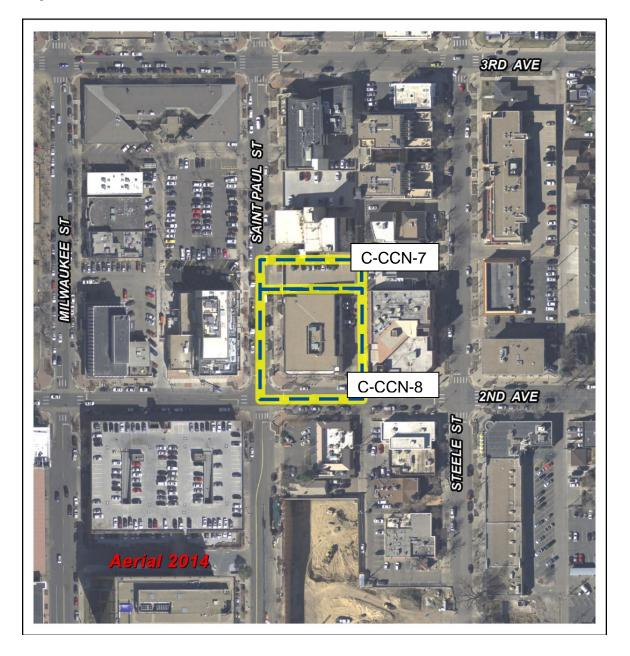
The proposed <u>C-CCN-7</u> and <u>C-CCN-8</u> (Urban <u>C</u>enter, <u>C</u>herry <u>C</u>reek <u>N</u>orth, with <u>7</u> and <u>8</u>—story height limits) zone districts are intended for use in the Cherry Creek North mixed use shopping district with retail, restaurant, office and entertainment land uses that are in keeping with the existing character and scale of the area. The districts encourage pedestrian-oriented development through primary street setbacks, open space incentives, and building forms that allow light and views between buildings. The C-CCN-7 and 8 zone districts are focused on local, collector and arterial streets where a building scale of 1 to 7 or 8 stories is desired. Further details of the zone districts can be found in Article 7 of the Denver Zoning Code (DZC).



Rezoning Application #2015I-00169 210 St. Paul Street February 25, 2016 Page - 2 -



Rezoning Application #2015I-00169 210 St. Paul Street February 25, 2016 Page - 3 -



Existing Context

The subject property is located in southeast Denver in the Cherry Creek Statistical Neighborhood. The property is in the central portion of the neighborhood, 1 block north of the Cherry Creek Shopping Center, 4 blocks south of 6th Avenue, 8 blocks west of Colorado Boulevard and, 3 blocks east University Boulevard. The adjacent Cherry Creek North shopping area is comprised of a mixture of commercial land uses, zone lots of varying sizes and structures ranging in scale from 1 to 8-stories.

Area parks include James N. Manley Park at 4th & University, the Cherry Creek Greenway and Trail aligned along Cherry Creek, Pulaski and City of Karmiel Park between Bayaud and Alameda Avenues along Cherry Creek North Drive, and across Colorado Boulevard Burns and Cranmer Parks. Area schools include Bromwell Elementary School located at 3rd and Josephine Street, Good Shepherd

Rezoning Application #2015I-00169 210 St. Paul Street February 25, 2016 Page - 4 -

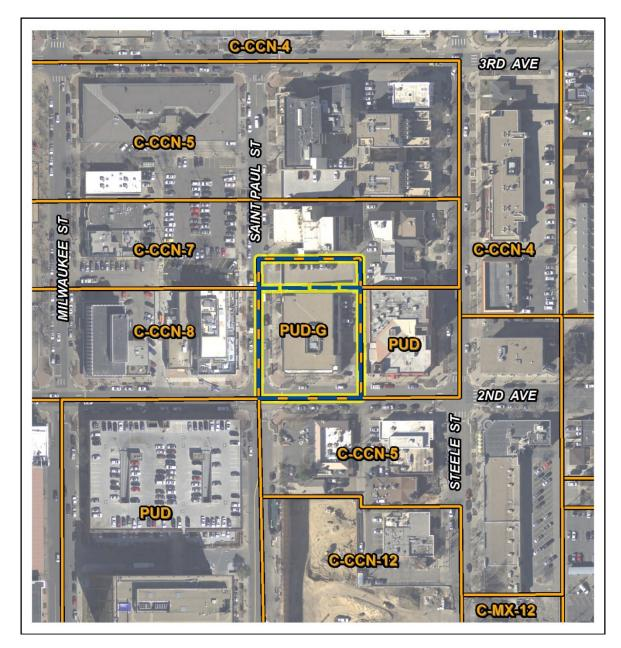
Catholic Church at 6th and Elizabeth, Hill Middle School a 5th and Clermont Street and Graland Country Day School at 1st and Clermont Street.

The physical context of the neighborhood is a traditional street grid with rectilinear blocks with alleys. Sidewalks are generally detached with landscaping embedded in the sidewalk. The following table summarizes the existing context adjacent to the subject site:

	Existing Zoning	Existing Land Use	Existing Building Form/Scale	Existing Block, Lot, Street Pattern	
Site	PUD-G #1	Commercial	2-story commercial structure	Regular grid streets shaping a consistent pattern of rectilinear	
North	C-CCN-7	Office	3-4 story commercial structure	blocks with alleys; Vehicle parking is	
South	C-CCN-5	Restaurant	1-story commercial structure	both structured and to the side or rear of	
East	PUD 313	Office	2-story commercial structure	buildings (alley access).	
West	C-CCN-8	Office	1-3-story mixed use structures		

Rezoning Application #2015I-00169 210 St. Paul Street February 25, 2016 Page - 5 -

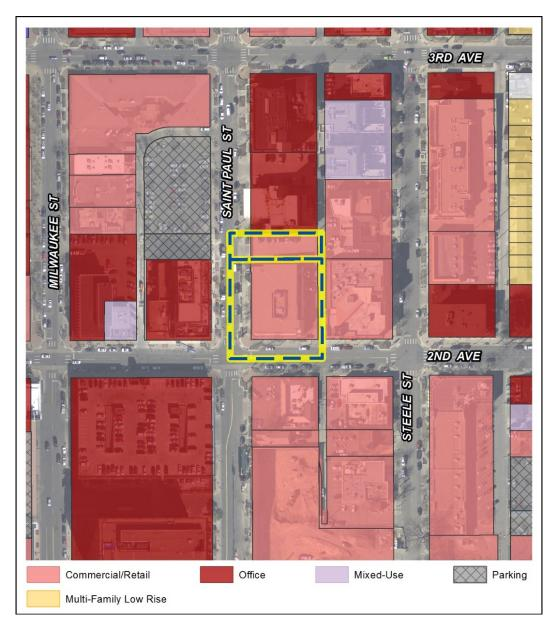
1. Existing Zoning



PUD-G #1 was approved in 2011 and limits the maximum square feet of structures to 47,000 square feet and the maximum number of dwelling units to 19. The PUD also limits maximum height to 5-stories, or 55 feet.

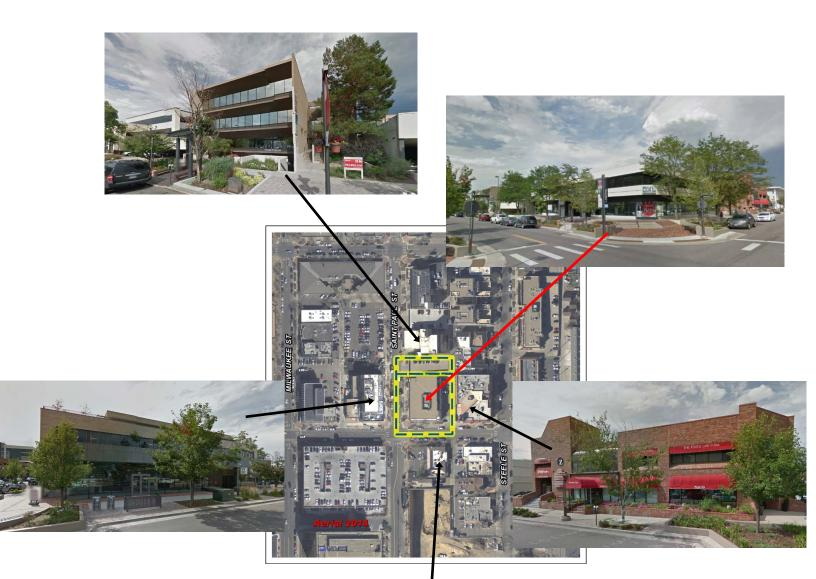
Rezoning Application #2015I-00169 210 St. Paul Street February 25, 2016 Page - 6 -

2. Existing Land Use Map



Rezoning Application #2015I-00169 210 St. Paul Street February 25, 2016 Page - 7 -

3. Existing Building Form and Scale





Rezoning Application #2015I-00169 210 St. Paul Street February 25, 2016 Page - 8 -

Summary of City Agency Referral Comments

As part of the DZC review process, the rezoning application is referred to potentially affected city agencies and departments for comment. A summary of agency referral responses follows:

Asset Management: Approved, no comments.

Public Works – City Surveyor: Approved.

Public Works - Wastewater: Approved see comments below. There is no objection to the rezone, however applicant should be under notice that Public Works will not approve any development of this property without assurance that there is sufficient sanitary and storm sewer capacity. A sanitary study and drainage study may be required. These studies may result in a requirement for the developer to install major infrastructure improvements or a limit to development if current infrastructure is insufficient. Approval of this rezone on behalf of Wastewater does not state, or imply, public storm/sanitary infrastructure can, or cannot, support the proposed rezoning.

Parks and Recreation: Approved.

Public Review Process

Informational Notice

 CPD staff provided informational notice of receipt of the rezoning application to affected members of City Council and Registered Neighborhood Organizations on December 2, 2015.

Planning Board

 The property was legally posted for a period of 15 days announcing the February 3, 2016, Denver Planning Board public hearing, and written notification of the hearing was sent to all affected registered neighborhood organizations and City Council members. At the meeting the Planning Board voted unanimously (8-0) to recommend that City Council approve the rezoning.

Neighborhoods and Planning Committee

 Following Planning Board review the rezoning application will be referred to the Neighborhoods and Planning (PLAN) Committee of the City Council for review at a public meeting. The PLAN Committee meeting is tentatively scheduled for March 2, 2016. Electronic notice of the meeting will be sent to all affected Registered Neighborhood Organizations 10 days in advance of the meeting. At the meeting Committee members will vote on whether to move the application forward to a public hearing before the full City Council.

City Council

 Following PLAN Committee review, the rezoning application is typically referred to the full City Council for final action at a public hearing. The City Council public hearing is tentatively scheduled for April 11, 2016. Electronic notice of the public hearing will be sent to all affected Registered Neighborhood Associations and notification signs will be posted on the property 21 days in advance of the hearing.

Registered Neighborhood Organizations (RNOs)

Rezoning Application #2015I-00169 210 St. Paul Street February 25, 2016 Page - 9 -

• To date, CPD has received one comment letter from the Cherry Creek North Neighborhood Association, a Registered Neighborhood Organization. The letter indicates the organization does not submit letters of support, and there is no opposition to the rezoning application. The letter is attached to this report.

Other Public Comment

To date, no other public comments have been received.

Criteria for Review / Staff Evaluation

The criteria for review of this rezoning application are found in DZC, Sections 12.4.10.7 and 12.4.10.8, as follows:

DZC Section 12.4.10.7

- 1. Consistency with Adopted Plans
- 2. Uniformity of District Regulations and Restrictions
- 3. Public Health, Safety and General Welfare

DZC Section 12.4.10.8

- 1. Justifying Circumstances
- 2. Consistency with Neighborhood Context Description, Zone District Purpose and Intent Statements

1. Consistency with Adopted Plans

The following adopted plans apply to this property:

- Denver Comprehensive Plan 2000
- Blueprint Denver (2002)
- Cherry Creek Area Plan (2012)

Denver Comprehensive Plan 2000

The proposal is consistent with many Denver Comprehensive Plan strategies, including:

- Environmental Sustainability Strategy 2-F "Conserve land by promoting infill development within Denver at sites where services and infrastructure are already in place" (p. 39).
- Land Use Strategy 3-B "*Encourage quality infill development* that is consistent with the character of the surrounding neighborhood; that offers opportunities for increased density and more amenities; and that broadens the variety of compatible uses" (p. 60).
- Economic Activity 4-B "Enhance existing business centers and establish new business centers in a manner that offers a variety of high-quality uses that support Denver's business environment, complements neighboring residential areas, generates public revenue, and creates jobs. Maintain the Cherry Creek Shopping Center, Cherry Creek North and other nearby areas as the premier retail destination in the Denver metro area and the Rocky Mountain region" (p. 135).

The rezoning is consistent with these Plan recommendations. The proposed C-CCN-7 and C-CCN-8 zone districts allow a variety of residential and commercial land uses. The map amendment will enable the redevelopment for residential and retail land uses.

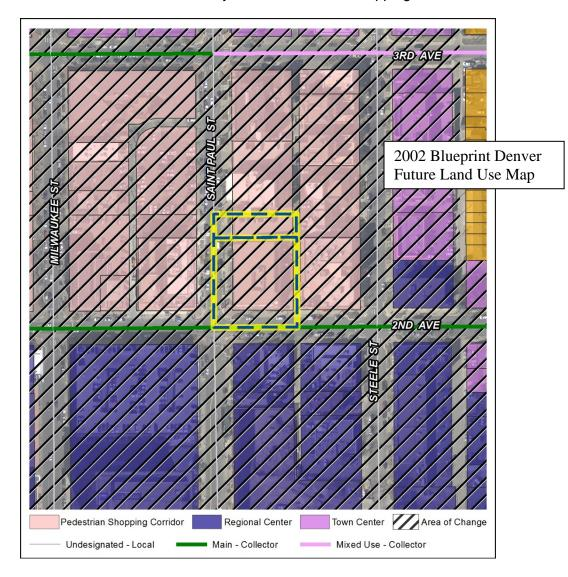
Rezoning Application #2015I-00169 210 St. Paul Street February 25, 2016 Page - 10 -

Blueprint Denver

According to the 2002 Plan Map adopted in Blueprint Denver, this site has a concept land use of Pedestrian Shopping Corridor and is located in an Area of Change.

Future Land Use

The Blueprint Denver Pedestrian Shopping Corridor concept land use designation is described in the Plan as containing a mix of shopping, entertainment, service and employment land uses generally oriented in a linear pattern. "*Pedestrian shopping corridors have a continuous street frontage of buildings, wide sidewalks, on-street parking, and shared parking among businesses*" (p. 45). The proposed redevelopment of the existing retail land use into a mix of residential with ground floor retail is consistent with this land use concept because additional residential and commercial land uses contribute to the vitality of the Pedestrian Shopping Corridor.



Rezoning Application #2015I-00169 210 St. Paul Street February 25, 2016 Page - 11 -

Area of Change / Area of Stability

As noted, the subject property is in an Area of Change. In general, "The goal for Areas of Change is to channel growth where it will be beneficial and can best improve access to jobs, housing and services with fewer and shorter auto trips...A major goal is to increase economic activity in the area to benefit existing residents and businesses, and where necessary, provide a stimulus to redevelop" (p. 127). For the Cherry Creek Area of Change Blueprint Denver states "The neighborhood vision is to continue redeveloping the area in a manner that focuses on livability and produces a well-integrated blend of residential, regional and neighborhood retail, office, hotel, open space, and public uses in a pedestrian-friendly environment" (p. 134).

The rezoning application is consistent with the Blueprint Denver Area of Change recommendation of channeling growth where it can improve access to housing and services with fewer and shorter auto trips. Expanding and redeveloping residential and commercial land uses in close proximity to the shopping and services of the Cherry Creek Shopping Center and Cherry Creek North Shopping Area make this proposal consistent with the goals of Areas of Change.

Street Classifications

Blueprint Denver classifies St. Paul Street as an Undesignated Local street and 2nd Avenue as a Mixed Use Collector. According to Blueprint Denver, local streets are "*tailored more to providing local access*" and "*collectors are designed to provide a greater balance between mobility and land access within residential, commercial and industrial areas.*" The C-CCN-7 and C-CCN-8 zone districts allow the higher-intensity mixture of uses envisioned for areas served by collector streets in a Pedestrian Shopping Corridor/Area of Change.

Small Area Plan: Cherry Creek Area Plan (2012)

The Cherry Creek Area Plan offers guidance for both the overall neighborhood, in the Framework Plan, and for subareas within the neighborhood. The Framework Plan discusses the mixed use character of the Cherry Creek Neighborhood. "Part of the character of Cherry Creek is its mixture of land uses. Retail and service uses appealing to both local and regional shoppers, office and established residential neighborhoods weave an interdependent mixed-use urban environment resulting in a variety of amenities benefiting the quality of life. [...] Continued introduction of office space, retail, and residential units will enhance the mixed-use nature of the neighborhood and reinforce the plan vision. As in most mixed-use districts throughout the country, the desire to maintain the character of Cherry Creek must be balanced with the thoughtful redevelopment of underutilized properties" (pg. 26-27).

Framework Plan

The Framework Plan recommends that growth be targeted appropriately and economic activity be concentrated. The Plan updated the Blueprint Denver Map of Areas of Change and offers this guidance for Areas of Change: "The Areas of Change in Cherry Creek have the greatest potential to accommodate this growth, both in terms of market demand and available land. Although not every property will see significant redevelopment, overall these areas benefit from new development, reinvestment, and more intense use. Areas of Change include the Shopping District, Cherry Creek Triangle, 1st Avenue, the commercial node at Madison and Bayaud and Harrison Street south of 1st Avenue" (pg. 29). And further, the Plan provides these recommendations for targeting growth in these Cherry Creek Areas of Change:

Rezoning Application #2015I-00169 210 St. Paul Street February 25, 2016 Page - 12 -

- "Acknowledge that to remain prosperous, Cherry Creek must continue to grow and change. In order for this growth to occur in a way that reinforces the quality of life for Cherry Creek residents, the bulk of this growth should occur in these areas rather than stable neighborhoods" (p. 29).
- "Update the Blueprint Denver map to reflect revised Areas of Change boundaries. The updated Areas of Change are targeted to receive most of Cherry Creek's residential and commercial growth over the next twenty years" (p. 29).
- "Modify land use policy, zoning regulations and design guidelines to encourage appropriate reinvestment to assure that Areas of Change continue to mature in positive ways" (p. 29).

The subject property is circled on the updated Cherry Creek Areas of Change map below.



Further, to concentrate economic activity, the Plan recommends encouraging moderate scale development in mixed use areas of change. "Areas of Change which are not adjacent to higher intensity locational criteria [multi-modal streets, major intersections and major public open spaces] are appropriate for mid-rise buildings to accommodate continued growth. General locations include the Shopping District and 1st Avenue (east of Steele), and some existing mixed-use areas within Cherry Creek North Residential and Cherry Creek East." Plan recommendation include: "Encourage mid-rise buildings to promote reinvestment and to help transition development intensity and buffer stable residential areas from higher intensity locations" (p. 32). Further the Plan recommends the continued evolution of the mixed use areas. "The Cherry Creek Shopping District has evolved into an 18-hour, mixed-use neighborhood consisting of retail, commercial and residential land uses. Continued development in the district has resulted in the introduction of residential units in the district, encouraging expanded options and diversity of residents" (p. 34).

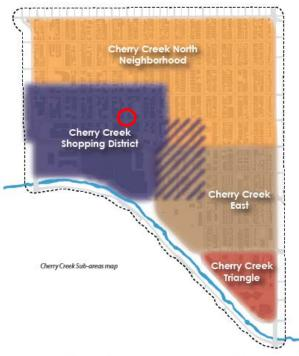
Rezoning Application #2015I-00169 210 St. Paul Street February 25, 2016 Page - 13 -

Finally, the Framework Plan recommends a prosperous Cherry Creek and continued reinvestment. "The Cherry Creek area has thrived with its diverse mix of uses. From its origins as a residential neighborhood, shopping district and mall, expanded uses have included office, hotels and higher density residential. The area has proven to be very attractive to all of these development types, so Plan recommendations focus on enhancing amenities and removing public policy impediments. [...] Residential uses contribute significantly to the vitality of the area. While Cherry Creek North and East continue to experience infill development, the greatest potential for new residential is as part of mixeduse development in the Shopping District and on vacant parcels in the Cherry Creek Triangle. All of this housing will continue to reinforce the range of housing types already found in the Cherry Creek Area – single family, duplexes, row houses, and condo and apartment towers" (p. 46). The proposed C-CCN-7 and C-CCN-8 zone districts implement the Cherry Creek Area Plan concept of reinvestment and moderately scaled development in a location that the Plan has designated an Area of Change.

Cherry Creek Subareas

The Cherry Creek Area Plan also contains recommendations for subareas defined by the Plan. Subarea recommendations are used in the Plan to supplement the more general Framework Plan recommendations. The subject property is located in the Cherry Creek Shopping District subarea (see the circled area on the subarea map). The subarea is described by the Plan as the region's most vibrant upscale retail and mixed-use district. Within the Shopping District subarea the subject property is designated a Regional Center. For this portion of the Cherry Creek Shopping District subarea the Plan recommends:

 "Regional Center and Town Center. Continue to support a mix of uses including office, retail, commercial and multifamily residential. Support compact development patterns and an enhanced public realm including landscaping, wayfinding signage, pedestrian lighting, public art and inviting building entries. The Town Center areas act as an important transition between Regional Center and residential areas in scale and the second s



Regional Center and residential areas in scale and/or use" (p. 58).

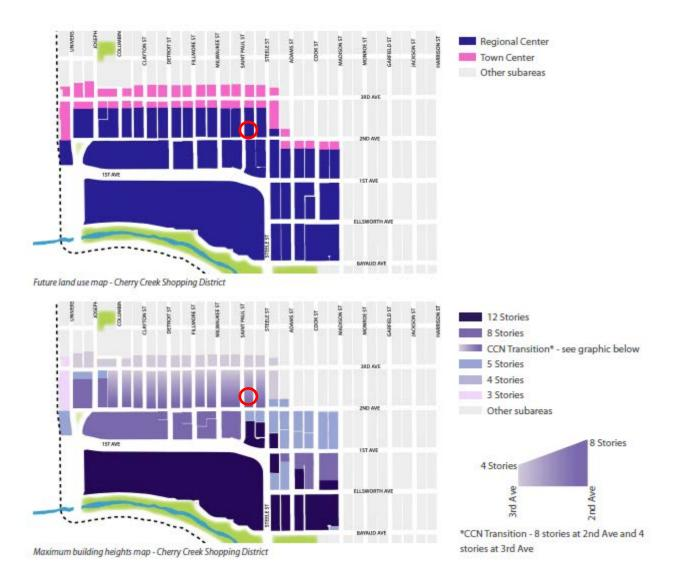
- "Scale. Maximum building heights in the Shopping District should range from 4 to 12 stories per the Maximum Building Heights Map. Building heights should be lower adjacent to residential areas in Cherry Creek North and Country Club neighborhoods. Higher development intensity is encouraged along multi-modal streets and key intersections. Mid-rise buildings (maximum of 5 to 8 stories) are recommended as transitions between high intensity and low intensity residential neighborhoods" (p. 58).
- "CCN Business Improvement District. Enact zoning and other land use regulatory tools for the C-CCN zone district [New CCN zone districts adopted in 2014] to encourage rather than inhibit high quality redevelopment and reinvestment across all parcel sizes, large and small. Retain the positive elements of current zoning including ground floor retail, design review, quality design and arterials, interesting signage, and parking location. Reconsider height, FAR,

Rezoning Application #2015I-00169 210 St. Paul Street February 25, 2016 Page - 14 -

building form and parking requirements. Engage in an open, transparent and efficient public process that includes all stakeholders interests and includes the following goals created by the CCN Urban Form Working Group, 2012:

- o Retain and enhance Cherry Creek's North unique physical character.
- Make economic redevelopment economically viable in the entire district.
- Transition from higher buildings along 2nd to lower buildings along 3rd.
- Create height transitions from the business district to adjacent residential" (p. 61).

The proposed 7 and 8-story heights conform to the maximum building height recommended in the Cherry Creek Area Plan and provides an appropriate height transition within the Regional Center between 2nd and 3rd Avenues. See the Future Land Use Map and the Maximum Building Heights Map below.



2. Uniformity of District Regulations and Restrictions

Rezoning Application #2015I-00169 210 St. Paul Street February 25, 2016 Page - 15 -

The proposed rezoning to C-CCN-7 and C-CCN-8 zone districts will result in the uniform application of zone district building form, use and design regulations.

3. Public Health, Safety and General Welfare

The proposed official map amendment furthers the public health, safety, and general welfare of the City by implementing the City's adopted plans for the area.

4. Justifying Circumstance

The application identifies changed or changing conditions as the Justifying Circumstance under DZC Section 12.4.10.8.A.4, "The land or its surrounding environs has changed or is changing to such a degree that it is in the public interest to encourage a redevelopment of the area or to recognize the changed character of the area." As the Cherry Creek Area Plan discusses above, Cherry Creek must continue to grow and change to remain prosperous and to reinforce the quality of life for neighborhood residents. The subject property is located within an area the Cherry Creek Area Plan designates as a Regional Center and an Area of Change, where reinvestment and growth should be directed, and where the character of the area is expected to change, and is indeed changing. The proposed rezoning will acknowledge the changing character of the area and will accommodate the planned reinvestment in the area, and this is an appropriate justifying circumstance for the proposed rezoning.

5. Consistency with Neighborhood Context Description, Zone District Purpose and Intent Statements

The requested C-CCN-7 and C-CCN-8 zone districts are within the Urban Center Neighborhood Context. The Urban Center Context is characterized by multi-unit residential and mixed use commercial strips and centers in a variety of building forms. Multi-unit residential uses are primarily located along residential collector, mixed-use arterial and local streets. Commercial uses are primarily located along main and mixed-use arterials. The block and street pattern consists of regular block shapes formed by a grid street system. In this context building heights are moderate to high to promote a dense urban character. A high level of connectivity to multi-modal transit is characteristic of the context. The C-CCN-7 and C-CCN-8 zone districts are intended to promote safe, active, and pedestrian-scaled diverse areas with a variety of residential and commercial building forms located on collector or arterial streets. The proposed rezoning of the subject property to C-CCN-7 and C-CCN-8 zone districts is consistent with the Urban Center Context and the specific intent of the C-CCN-7 and C-CCN-8 zone districts.

Staff Recommendation

Based on the analysis set forth above, CPD staff finds that the application for rezoning the property located at 210 St. Paul Street to C-CCN-7 and C-CCN-8 zone districts meet the requisite review criteria. Accordingly, staff recommends *approval*.

Attachments

- 1. Application
- 2. Approved Legal Description
- 3. Cherry Creek North Neighborhood Association Letter



COMMUNITY PLANNING & DEVELOPMENT

Rezoning Application Page 1 of 3

REZONING GUIDE

Zone Map Amendment (Rezoning) - Application

PROPERTY OWNER	INFORMATION*	14 Jac 19 18	PROPERTY OW	NER(S) REPRESENTATIVE**		
的。1993年1991年1993年1993年1993年1993年1993年1993	CONTACT FOR APPLICATION		1	T OF CONTACT FOR APPLICATION		
Property Owner Name	2nd&St. Paul LLC BAH-PLA	LLC	Representative Name	Phillworkman		
Address	3003 E 3rd Ave		Address	7290 E 1st Ave		
City, State, Zip	Denver, CO 80206		City, State, Zíp	Dem 6 8030		
Telephone	303-996-2324		Telephone	3/9/0-1393		
Email	matt@bmcinv.com		Email	Philo the procharcompany.		
*If More Than One Property Owner: All standard zone map amendment applications shall be initiated by all the owners of at least 51% of the total area of the zone lots subject to the rezoning application, or their representatives autho- rized in writing to do so. See page 3.			**Property owner sha sentative to act on hi	all provide a written letter authorizing the repre- s/her behalf.		
	f trust, or (c) Title policy or comn			the application, such as (a) Assessor's Record, (b) prior to application date.		
Location (address and/or boundary description): 210 St. Pa		210 St. Pau		ed as and described as follows:		
		051221702	7022000			
Area in Acres or Square Fe	eet:	25,005 +/-		-		
Current Zone District(s):	Zone District(s): PUDG					
current zone District(s).		PUDG				
		PUDG				
PROPOSAL Proposed Zone District:		Stra In Fr	ral A CCA	17 Porcel-B		

Last updated: February 4, 2015



Return completed form to rezoning@denvergov.org



2015I-00169

November 30th, 2015 \$1000 pd chk#1676645-1



COMMUNITY PLANNING & DEVELOPMENT

REZONING GUIDE

Rezoning Application Page 2 of 3

· · · · · · · · · · · · · · · · · · ·	
REVIEW CRITERIA	
	 Consistency with Adopted Plans: The proposed official map amendment is consistent with the City's adopted plans, or the proposed rezoning is necessary to provide land for a community need that was not anticipated at the time of adoption of the City's Plan. Please provide an attachment describing relevant adopted plans and how proposed map amendment is consistent
General Review Crite- ria: The proposal must comply with all of the	with those plan recommendations; or, describe how the map amendment is necessary to provide for an unantici- pated community need.
general review criteria DZC Sec. 12.4.10.7	Uniformity of District Regulations and Restrictions: The proposed official map amendment results in regula- tions and restrictions that are uniform for each kind of building throughout each district having the same clas- sification and bearing the same symbol or designation on the official map, but the regulations in one district may differ from those in other districts.
	Public Health, Safety and General Welfare: The proposed official map amendment furthers the public health, safety, and general welfare of the City.
	 Justifying Circumstances - One of the following circumstances exists: The existing zoning of the land was the result of an error. The existing zoning of the land was based on a mistake of fact. The existing zoning of the land failed to take into account the constraints on development created by the natural characteristics of the land, including, but not limited to, steep slopes, floodplain, unstable soils, and
Additional Review Cri- teria for Non-Legislative Rezonings: The proposal must comply with both of the additional review criteria DZC Sec. 12.4.10.8	 Inatural characteristics of the fand, including, but not initial to, steep slopes, hoodplain, distable solis, and inadequate drainage. The land or its surroundings has changed or is changing to such a degree that it is in the public interest to encourage a redevelopment of the area to recognize the changed character of the area. It is in the public interest to encourage a departure from the existing zoning through application of supplemental zoning regulations that are consistent with the intent and purpose of, and meet the specific criteria stated in, Article 9, Division 9.4 (Overlay Zone Districts), of this Code. Please provide an attachment describing the justifying circumstance.
	 The proposed official map amendment is consistent with the description of the applicable neighborhood context, and with the stated purpose and intent of the proposed Zone District. Please provide an attachment describing how the above criterion is met.
REQUIRED ATTACH	VIETVERS
Please ensure the following	g required attachments are submitted with this application:
 Legal Description (red Proof of Ownership D Review Criteria 	juired to be attached in Microsoft Word clocument format) ocument(s)
ADDITIONAL ATTAC	HMENTS
Please identify any addition	nal attachments provided with this application:
Written Authorization	to Represent Property Owner(s)
Please list any additional at	itachments:
.ast updated: February 4, 2015	Return completed form to rezoning@denvergov.org
	201 W. Colfax Ave., Dept. 205

311 FOR INFORMATION & CITY SERVICES

Denver, CO 80202

720-865-2974 + rezoning@denvergov.org



COMMUNITY PLANNING & DEVELOPMENT

REZONING GUIDE

Rezoning Application Page 3 of 3

PROPARTY OWNER OR PROPERTY (6) MIR (6) REPRESENTATIVE CERTIFICATION / PETITION

We, the undersigned represent that we are the owners of the property described opposite our names, or have the authorization to sign on behalf of the owner as evidenced by a Power of Attorney or other authorization attached, and that we do hereby request initiation of this application. I hereby certify that, to the best of my knowledge and belief, all information supplied with this application is true and accurate. I understand that without such owner consent, the requested official map amendment action cannot lawfully be accomplished.

Property Address City, State, ZIp Phone Email	Property Owner In- terest % of the Area of the Zone Lots to Be Rezoned	Please sign below as an Indication of your consent to the above certification statement (must sign in the exact same manner as title to the property is held)	Date	type of owner- ship documen- tation provided: (A) Assessor's record, (B) war- ranty deed or deed of trust, (C) title policy or commitment, or (D) other as approved	Property owner repre- sentative written authori- zation7 (YES/NO)
123 Sesame Street Denver, CO 80202 (303) 555-5555 sample@sample.gov	100%	John Alan Smith Gasie O. Smith	01/01/12	(A)	NO
3003 E 3rd Ave Denver, CO 80206	100%	6	- /23/15	A	yes
				A	
				A	
				A	
				A	
	City, State, ZIp Phone Email 123 Sesame Street Denver, CO 80202 (303) 555-555 sample@sample.gov 3003 E 3rd Ave	Property AddressOwner In- terest % of the Area of the Zone Lots to Be Rezoned123 Sesame Street Denver, CO 80202 (303) 555-5555 sample@sample.gov100%3003 E 3rd Ave100%	Property AddressProperty Owner In- terest % of the Area of the Zone Lots to Be Rezonedas an Indication of your consent to the above certification in the exact same manner as title to the property is held)123 Sesame Street Denver, CO 80202 (303) 555-5555100%John Alam Smith Gasie O. Smith2003 E 3rd Ava100%100%	Property AddressProperty Owner In- terest % of the Area of the Area of the Zoneas an Indication of your consent to the above certification statement (must sign in the exact same manner as title to the property is held)Date123 Sesame Street Denver, CO 80202 (303) 555-5555 sample@sample.gov100%John Alam Smith Smith01/01/123003 E 3rd Ave100%AA	Property Address Indication of the action attement fronts sign in the exact same manner as tilter to the property is held) as an indication of the action of the action attement fronts sign in the exact same manner as tilter to the property is held) Date (A) Assessor's reaving of the action of the action provided or interval well of the action provided or interval well of the action attement fronts sign in the exact same manner as tilter to the property is held) Date (A) Assessor's reaving of the action attement fronts sign in the exact same interval well of the action attement fronts attemped atte

Last updated: February 9, 2015

311 | FOR INFORMATION & CITY SERVICES

Return completed form to rezoning@denvergov.org



720-865-2974 • rezoning = deriverboy pro


20151-00169

LAND DESCRIPTION

A PARCEL OF LAND BEING ALL OF LOT 1 AND THE SOUTHERN HALF OF LOT 2, BLOCK 57 HARMAN'S SUBDIVISION LOCATED IN THE NORTHWEST QUARTER OF SECTION 12, TOWNSHIP 4 SOUTH, RANGE 68 WEST OF THE SIXTH PRINCIPAL MERIDIAN, CITY AND COUNTY OF DENVER, STATE OF COLORADO

PREPARED BY SCOTT PALING P.E. REVIEWED BY RICK NOBBE, PLS#23899 FOR AND ON BEHALF OF MARTIN/MARTIN, INC. 12499 WEST COLFAX AVENUE, LAKEWOOD, CO, 80215 NOVEMBER 11, 2015





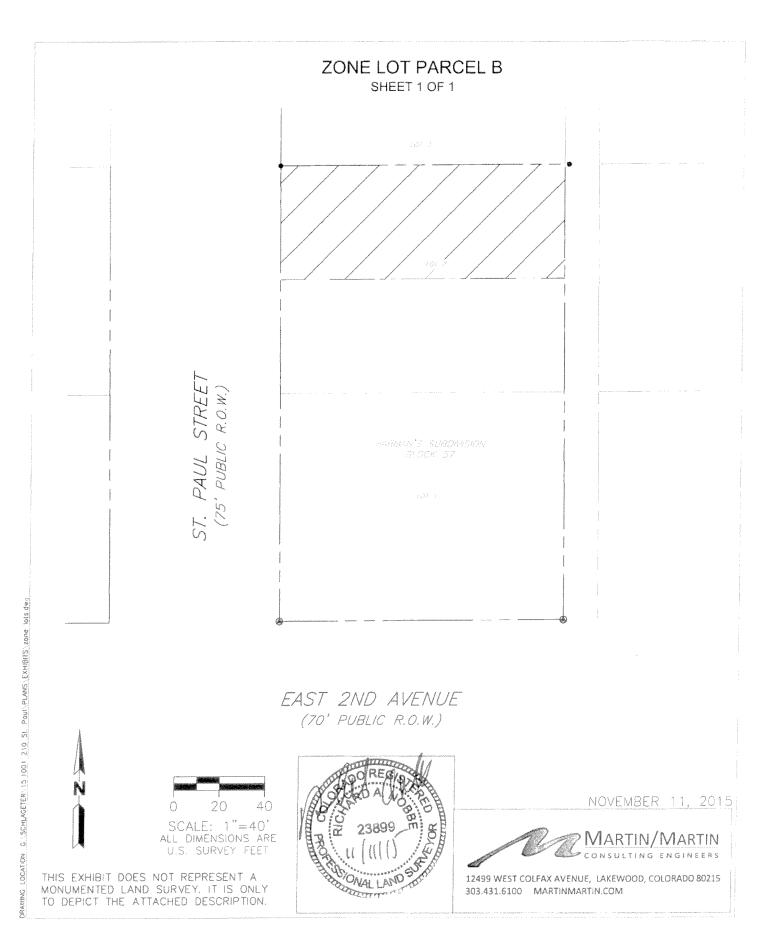
ZONE LOT PARCEL B EXHIBIT A

LAND DESCRIPTION

A PARCEL OF LAND BEING THE NORTHERN HALF OF LOT 2, BLOCK 57 HARMAN'S SUBDIVISION LOCATED IN THE NORTHWEST QUARTER OF SECTION 12, TOWNSHIP 4 SOUTH, RANGE 68 WEST OF THE SIXTH PRINCIPAL MERIDIAN, CITY AND COUNTY OF DENVER, STATE OF COLORADO

PREPARED BY SCOTT PALING P.E. REVIEWED BY RICK NOBBE, PLS#23899 FOR AND ON BEHALF OF MARTIN/MARTIN, INC. 12499 WEST COLFAX AVENUE, LAKEWOOD, CO, 80215 NOVEMBER 11, 2015





APPLICATION FOR ZONE MAP AMENDMENT

210 St. Paul Street

Assessor's Parcel Number

0512217022000

Legal Description

Lot 1 & 2 BLK 57 Harmans Sub

Two Parcels for rezoning purposes

Parcel A Lot 1 and the southern half of Lot 2 BLK 57 Harmans Sub – proposed rezoning to CCN8

Parcel B The northern half of Lot 2 BLK 57 Harmans Sub - proposed rezoning to CCN7

Adherence to Review Criteria

The nature of the proposed map amendment is to permit redevelopment of this property to create conformity with the surrounding Cherry Creek North zoning from the existing PUD.

Cherry Creek is a true neighborhood where knowing your neighbors and socializing with them is part of the fabric that defines the area. The proposed uses respond to the character of the adjacent neighborhood and conform with the adjacent zoning in line with the Cherry Creek Area Plan.

The effect of the proposed amendment will be immediate and positive. Redevelopment of the property will provide residential and employment opportunities with high quality residential uses proposed. This proposed map amendment is in conformance with the <u>Cherry Creek Area Plan</u>

Reinforce Cherry Creek as both a regional and town center

Create permanent quality

Encourage private investment

Enhance the cohesiveness of the district

Reinforce street edges

Improve the streetscape and infrastructure

Select Legal Basis for the Zone Map Amendment

The Denver Comprehensive Plan 2000

Comprehensive Plan 2000 recognizes continued residential development pressures and opportunities.

Environmental Sustainability Strategies

• 2-F: Promoting infill development within Denver at sites where services and infrastructure are already in place Designing mixed use communities and reducing sprawl, so that residents can live, work and play within their own neighborhoods.

Land Use Strategies

- 1-B: Reinforce the cities character by building on a legacy of high quality urban design and stable, attractive neighborhoods.
- 1-C: Incorporate relevant recommendations from neighborhood corridor and area plans
- 1-H: Encourage development of housing that meets the increasingly diverse needs of Denver's present and future residents
- 3-A: Complete neighborhood and area plans for parts of Denver where development or redevelopment is likely or desirable.
- 3-B: Encourage quality infill development that is consistent with the character of the surrounding neighborhood that offers opportunities for increased density and more amenities.
- 4-B: Ensure that land use policies and decisions support a variety of mobility choices.

Mobility Strategies

- 3-C: Provide safe and convenient pedestrian and bicycle facilities within urban centers and new development areas.
- 4-E: Continue to promote mixed use development, which enables people to live near work, retail and services.

Environmental Sustainability

• 2-F: Promote infill development within Denver at sites where services and infrastructure area already in place. Design mixed use communities and reduce sprawl, so that residents can live, work and play within their own neighborhoods.

Legacies Strategies

• 3-A:_Identify areas in which increased density and new uses are desirable and can be accommodated.

This application also supports the guiding principles of the land use and transportation vision of Blueprint Denver

• .Land Use Goal 3: Diverse Housing Options: provide a diverse mix of housing types (townhouse, rowhouse, duplex, multi-family, live work and artist studio), occupancy status (rental and ownership units), densities and costs (low income, affordable and market rate).

- Land Use Goal 6: Maximize Land Development Potential: Maximize development of urban land through infill on vacant parcels, redevelopment of underutilized parcels or dilapidated properties and adaptive resuse of historic resources.
- Economic Development Goal 2: Redevelopment: Redevelop vacant and underutilized property.
- Economic Development Goal 5: Capitalize on Investment in Light Rail: Leverage additional private investment to capitalize on the public investments in light rail expansion in study area.

Based on the justification found in the aforementioned plans, the proposed rezoning to E-TH-2.5 will result in the uniform application of zone district, building form, and use and design regulations to all buildings within the subject area adherent to the new zoning. This map amendment is hereby submitted.

Print Print

Real Property Records Date last updated: Wednesday, November 11, 2015

[Back] Real Property Records Search

If you have a question about the value, ownership, or characteristics of this property, or any other property in Denver, please call the Assessor at 720-913-4162.

Link to real property information for this	
property	Link to property tax information for this property
Link to comparable sales information for this	Link to property sales information for all Denver
property	neighborhoods
Link to chain of title information for this property	Link to map/historic district listing for this
Link to property sales information for this	Property
neighborhood	
Back to Property List	

The property description shown is data from the Assessor's active, in-progress 2014 file. The *"current year"* values are from the 2014 tax year for real property tax due in 2015. These values are based on the property's physical status as of January 1, 2014.

PROPERTY INFORMATION

	PROPERTY	INFORMAL	ION			
Property Type: COMMERCIAL - RETAIL			Parcel: 0512217022000			
Nam	e and Address Information		Legal Description			
2ND & ST PAUL I	LLC					
BAH-PLA LLC		r	DI OT 1 9 O DI V 57 HADMANG CUD			
3003 E 3RD AVE 2	201	ľ	PLOT 1 & 2 BLK 57 HARMANS SUB			
DENVER, CO 802	06-5120					
Property Address:	210 SAINT PAUL ST	Ί	ax District	166A		
Assessment Inform	ation					
	Actual	Assessed	Exer	npt	Taxable	
Current Year						
Land	5000000	1450000				
Improvements	365800	106080				
Total	5365800	1556080		0	1556080	
Prior Year						
Land	3093800	897200				
Improvements	1347800	390860				
Total	4441600	1288060		0	1288060	
S	Style: Other	R	eception No.: 20	015150203		

Year Built: 1979 Building Sqr. Foot: 19,030 Bedrooms: Baths Full/Half: 0/0 Basement/Finished: 0/0

Lot Size: 25,000

Recording Date: 10/26/15 Document Type: Warranty Sale Price: 12975000 Mill Levy: 100.696

Click here for current zoning

Zoning Used for Valuation: CCN Note: Valuation zoning maybe different from City's new zoning code.





November 11, 2015

Denver Community Development and Planning 201 W Colfax Ave Department 205 Denver, CO 80202

Written Authorization for Rezoning of property located at 210 St. Paul St.

Phil Workman has the authority to represent the property owner in the rezoning application process for the above referenced property.

Matt Joblon

2nd&St. Paul LLC BAH-PLA LLC 3003 E 3rd Ave Denver, CO 80206



R \$16.00

10/26/2015 11:01 AM City & County of Denver Electronically Recorded D \$0.00

MIS

STATEMENT OF AUTHORITY 1. This Statement of Authority relates to an entity¹ named 2nd & ST. PAUL LLC, a Colorado limited liability company, and is executed on behalf of the entity pursuant to the provisions of Section 38-30-172, C.R.S. 2. The type of entity is a: registered limited liability partnership corporation registered limited liability limited partnership] nonprofit corporation limited partnership association ⊠ limited liability company government or governmental subdivision or agency general partnership trust (Section 38-30-108.5, C.R.S.) limited partnership other: The entity is formed under the laws of: Colorado 3.

- 4. The mailing address for the entity is: 3003 E. 3rd Avenue, Suite 201, Denver, CO 80206
- 5. The interval name position of each person authorized to execute instruments conveying, encumbering, or otherwise affecting title to real property on behalf of the entity is:

Matthew Joblon, as Manager of JE Holdings LLC, a Colorado limited liability company, as Manager of 2^{ND} & ST. PAUL GP LLC, a Colorado limited liability company, as Manager of 2^{ND} & ST. PAUL HOLDINGS LLC, a Colorado limited liability company, as Manager of 2^{nd} & ST. PAUL LLC, a Colorado limited liability company, as Manager of 2^{nd} & ST. PAUL LLC, a Colorado limited liability company, as Manager of 2^{nd} & ST. PAUL LLC, a Colorado limited liability company, as Manager of 2^{nd} & ST. PAUL LLC, a Colorado limited liability company.

- $6.^2$ The authority of the foregoing person(s) to bind the entity is \square not limited \square limited as follows:
- 7. Other matters concerning the manner in which the entity deals with interests in real property: None.

¹This form should not be used unless the entity is capable of holding title to real property.

²The absence of any limitation shall be prima facie evidence that no such limitation exists.

³The statement of authority must be recorded to obtain the benefits of the statute.

No. 1112. Rev. 8-01. STATEMENT OF AUTHORITY 014825/0036/13588751.1

2 of 2

Executed this as of this	20	day	of	October,	2015.
--------------------------	----	-----	----	----------	-------

)

)

)

2ND & ST. PAUL LLC, a Colorado limited liability company

By: 2ND & ST. PAUL HOLDINGS LLC, a Colorado limited liability company, its Manager

2ND & ST. PAUL GP LLC, a Colorado limited liability company, its Mana By: JE Holdings LLC, a Colorado limited liability company, its Manager By: atthew Joblon, Manager

STATE OF COLORADO CITY AND COUNTY OF DENVER

MY COMMISSION EXPIRES JULY 29, 2018

The foregoing instrument was acknowledged before me this <u>15</u> day of October, 2015, by Matthew Joblon, as Manager of JE Holdings LLC, a Colorado limited liability company, as Manager of 2ND & ST. PAUL GP LLC, a Colorado limited liability company, as Manager of 2nd & ST. PAUL LLC, a Colorado limited liability company.

By:

My commission expires:	7-29-2018	
WITNESS my hand and offici	al seal.	M.
EAL)	Notary Public	Conter
JUDITH M. CLOUTIER NOTARY PUBLIC STATE OF COLORADO NOTARY ID 19904009340		

(S

¹This form should not be used unless the entity is capable of holding title to real property.

²The absence of any limitation shall be prima facie evidence that no such limitation exists.

³The statement of authority must be recorded to obtain the benefits of the statute.

No. 1112. Rev. 8-01. STATEMENT OF AUTHORITY 014825\0036\13588751.1


ZONE LOT PARCEL A EXHIBIT A PAGE 1 OF 2

LAND DESCRIPTION

A PARCEL OF LAND BEING ALL OF LOT 1 AND THE SOUTHERN HALF OF LOT 2, BLOCK 57 HARMAN'S SUBDIVISION LOCATED IN THE NORTHWEST QUARTER OF SECTION 12, TOWNSHIP 4 SOUTH, RANGE 68 WEST OF THE SIXTH PRINCIPAL MERIDIAN, CITY AND COUNTY OF DENVER, STATE OF COLORADO

PREPARED BY SCOTT PALING P.E. REVIEWED BY RICK NOBBE, PLS#23899 FOR AND ON BEHALF OF MARTIN/MARTIN, INC. 12499 WEST COLFAX AVENUE, LAKEWOOD, CO, 80215 NOVEMBER 11, 2015






ZONE LOT PARCEL B EXHIBIT B PAGE 1 OF 2

LAND DESCRIPTION

A PARCEL OF LAND BEING THE NORTHERN HALF OF LOT 2, BLOCK 57 HARMAN'S SUBDIVISION LOCATED IN THE NORTHWEST QUARTER OF SECTION 12, TOWNSHIP 4 SOUTH, RANGE 68 WEST OF THE SIXTH PRINCIPAL MERIDIAN, CITY AND COUNTY OF DENVER, STATE OF COLORADO

PREPARED BY SCOTT PALING P.E. REVIEWED BY RICK NOBBE, PLS#23899 FOR AND ON BEHALF OF MARTIN/MARTIN, INC. 12499 WEST COLFAX AVENUE, LAKEWOOD, CO, 80215 NOVEMBER 11, 2015







January 28, 2016

Ms. Julie Underdahl, Chair Denver Planning Board 201 W Colfax, Dept. 205 Denver, CO 80202

RE: 2015I-00169 – 210 St. Paul

Dear Ms. Underdahl and the Planning Board

The above referenced application is within the boundaries of Cherry Creek North. The applicant, Matt Joblon, presented to the Cherry Creek North Neighborhood Association Residents meeting on October 12, 2015 and again on November 12, 2015 to the Cherry Creek North Board of Directors. In his presentation, Mr. Joblon committed to the inclusion of heated sidewalks on the retail level of the project. He also indicated that, while no elevations were available for viewing at that time, he would continue to keep the neighborhood informed as the project specifics and elevations became available. The policy of the Board of Directors is to not submit letters of support. However, as a result of the applicants' presentation to both the CCNNA members and the board, and based on his representations to the Board, there was no opposition to this application for rezoning from PUD to CCN 8/7.

Sincerely,

Rent a. Vogel m.D.

Robert A. Vogel, MD President, CCNNA