

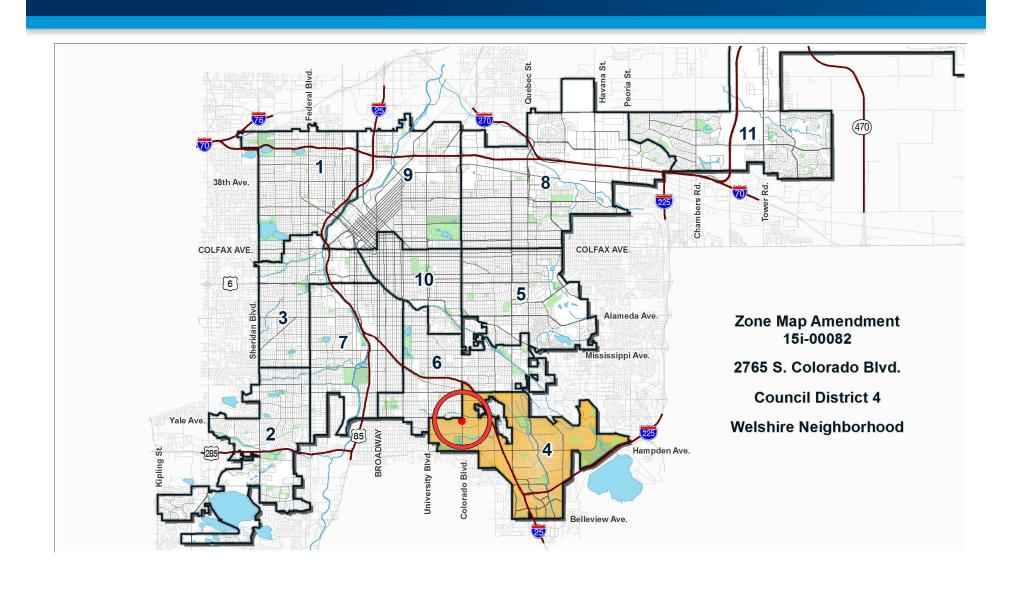
Official Map Amendments

#2015I-00082 2765 S. Colorado Blvd.



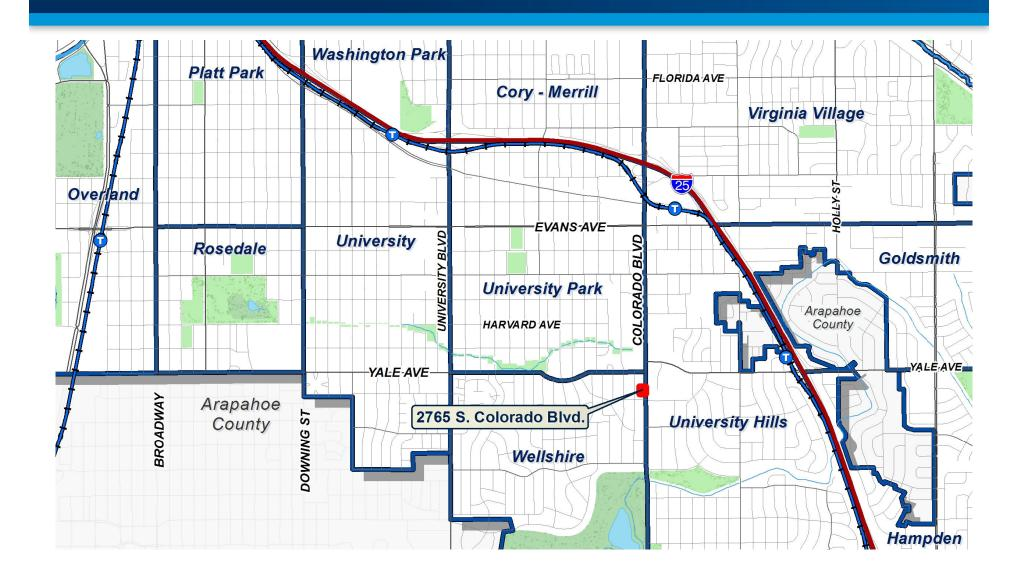


Location: South Denver, District 4



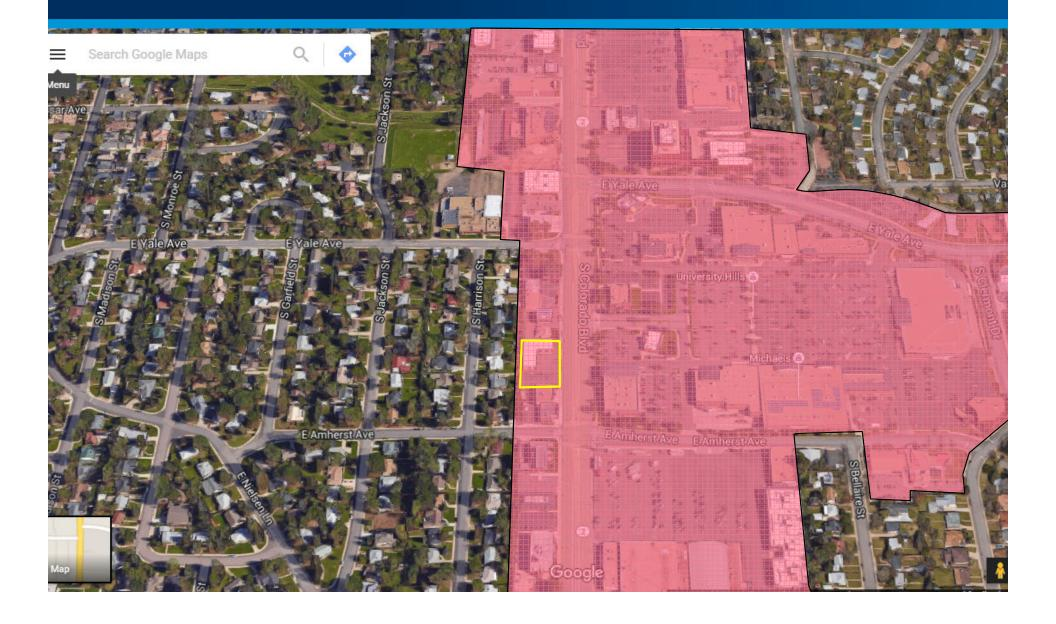


Location: Wellshire





Colorado Blvd.





Property Location, Request



- Property:
 - 21,451 s.f.
 - Owner Request:
 Zoning to allow for repurposing commercial property fronting Colorado
 Blvd.



Existing Context - Zoning



Site:

B-3 (Shopping Center District) with W/C

- Shopping Center District
- 1:1 FAR
- Waivers: Restrict more intensive commercial uses
- Conditions: Fencing, street trees, retail uses between 6 a.m. to 9 p.m.

Surrounding:


- S-CC-3X – (north and south)

S-SU-D - Single Unit – 6,000 s.f. min



Request: S-CC-3x

Suburban – Commercial Corridor – 3 Story – Use Limitations

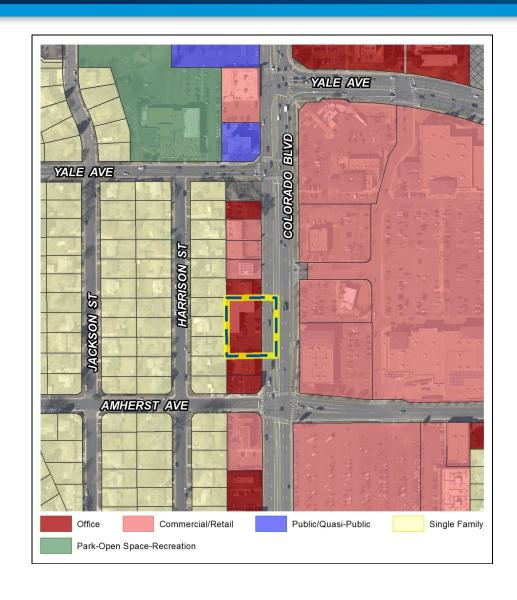


S-CC-3X

- Balance pedestrian and automobile access
- Provide for Commercial mixed use development along auto-dominated corridors
- Less intensive mixed uses to improve transition from commercial to residential
- Up to 3 stories



Existing Context – Land Use



POR CITY SERVICES VISIT | CALL DenverGov.org | 311



Existing Context – Building Form/Scale



West - fronting Harrison St.



Site at 2765 S Colorado Blvd.

East - Retail fronting Colorado Blvc





POR CITY SERVICES VISIT | CALL | DenverGov.org | 311



Rezoning Process

Public Outreach

- RNOs
- Wellshire Homeowners Association
- University Hills Neighborhood Association
- Denver Neighborhood Association, Inc.
- Inter-Neighborhood Cooperation (INC)
 - Written Notice of Receipt of Application (Dec 3rd 2015)
 - Written Notice / Signs Posted for Planning Board Public Hearing (15 day)
 - March 16th Neighborhood and Planning Committee Meeting (10 Bday)
 - May 2nd Council Hearing: (21 day)

Applicant outreach

No public comments to present



Review Criteria

Denver Zoning Code Review Criteria

- 1. Consistency with Adopted Plans
 - Comprehensive Plan 2000
 - Blueprint Denver: A Land Use and Transportation Plan
- 2. Uniformity of District Regulations
- 3. Further Public Health, Safety and Welfare
- 4. Justifying Circumstances
- 5. Consistency with Neighborhood Context, Zone District Purpose and Intent



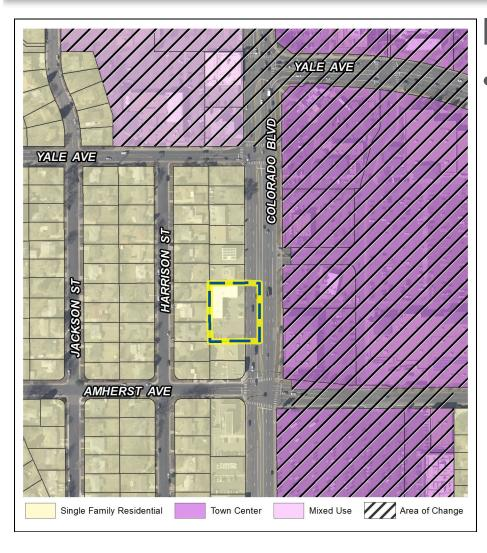
Review Criteria: Consistency with Adopted Plans

Comprehensive Plan 2000

- Conserve land by promoting infill development (ES 2F), consistent with neighborhood character (LU 3B)
- Encourage Mixed Use Development (LU 4-E)
- Invest in a range of housing types and services (NS 1F)



Review Criteria: Consistency with Adopted Plans



Blueprint Denver (2002)

- Land Use Concept:
 - Single Family Residential
 - Variety of housing types
 - Complementary land uses (<u>stores</u>, parks and schools)
 - Single Family homes are predominant development type
 - Significantly smaller employment base
 - Area of Stability
 - Maintain character of an area while accommodating some new development and redevelopment



Review Criteria: Consistency with Adopted Plans



Blueprint Denver (2002)

- Street Classifications:
 - Colorado Boulevard.
 Mixed Use Arterial
 - Connect neighborhoods to employment & commercial centers
 - Variety of travel choices (vehicle, ped & bike)



Colorado Blvd.





Review Criteria

Denver Zoning Code Review Criteria

1. Consistency with Adopted Plans

2. Uniformity of District Regulations

S-CC-3X would result in uniform application of district building form, use and design regulations

3. Further Public Health, Safety and Welfare

- 4. Justifying Circumstances
- 5. Consistency with Neighborhood Context,
 Zone District Purpose and Intent



Justifying Circumstance

Denver Zoning Code Review Criteria

- 1. Consistency with Adopted Plans
- 2. Uniformity of District Regulations
- 3. Further Public Health, Safety and Welfare

4. Justifying Circumstances –

- The land or its surrounding environs has changed or is changing to such a degree that it is in the public interest to encourage a redevelopment of the area or to recognize the changed character of the area
- Commercial retail on the east side of Colorado (1997)
- 2010 comprehensive city-wide rezoning process, S-CC-3x north and south.
- Aging Commercial properties in need of reinvestment, some from early 1960's



S-CC-3X Zone District

- 5. Consistency with Neighborhood Context and Zone District Purpose and Intent
- S-CC-3X (Suburban–Commercial Corridor– 3 Story Max – Use Limitations)
 - Suburban Context: Single & Multi-unit residential,
 Commercial Strips and Centers, and Office Parks
 - Single Unit Residential uses Located away from Arterial Streets
 - S-CC-3X
 - Development opportunities along auto-dominated corridors
 - Flexible design standards for building, circulation and parking



CPD Recommendation

CPD Finding: All review criteria have been met Recommendation:

Planning Board recommend: Approval (8 to 1)

- 1. Consistency with Adopted Plans
- 2. Uniformity of District Regulations
- 3. Further Public Health, Safety and Welfare
- 4. Justifying Circumstances
- 5. Consistency with Neighborhood Context, Zone District Purpose and Intent