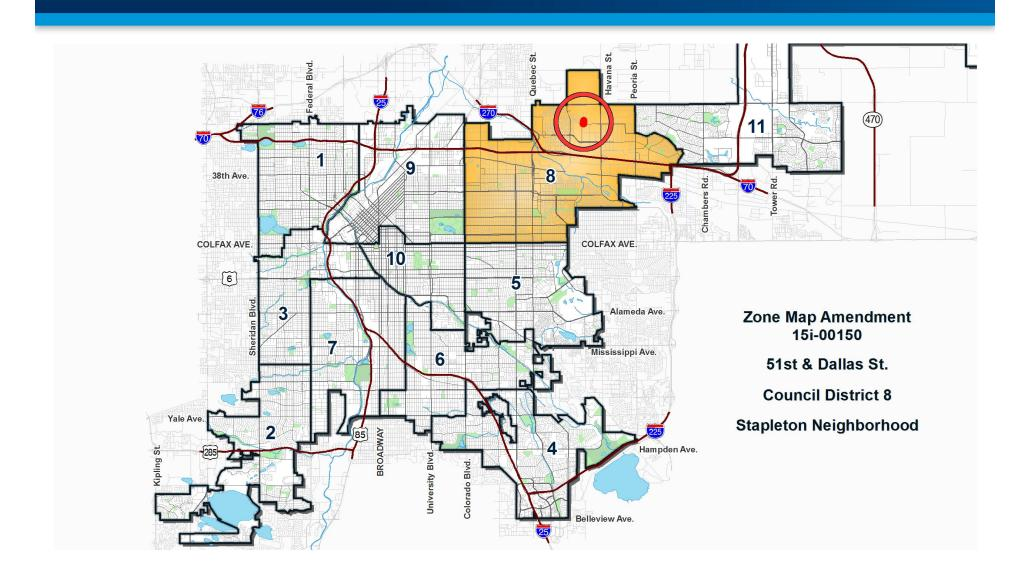


5104 Dallas Street

M-RX-5 to I-MX-3

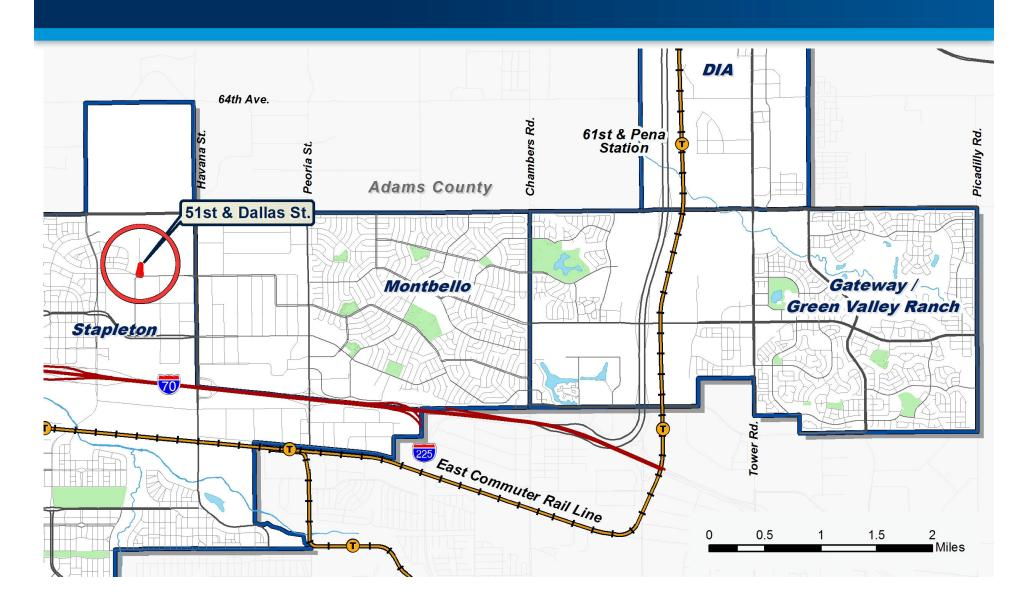


Locetion



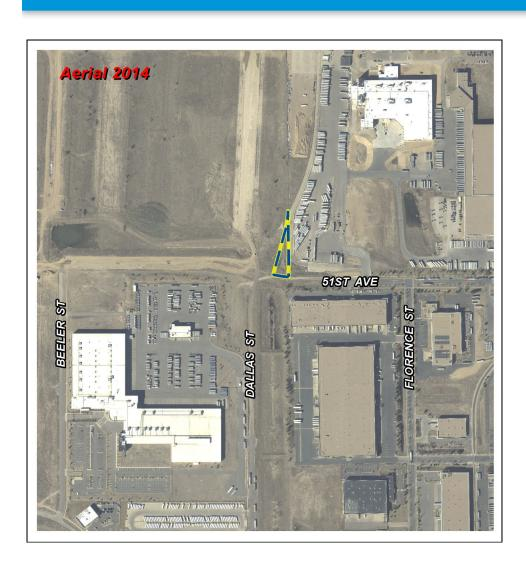


Location





Request



- Property:
 - 0.56 Acres, 24,269SF
 - Vacant
- Property Owner:
 - Requesting rezoning from M-RX-5 to I-MX-3 to use the property for a maintenance facility to serve north Stapleton open space
- Rezone from M-RX-5 to I-MX-3



Request: I-MX-3

<u>Industrial Context-Mixed-Use – 3</u> stories max. ht.

Article 9. Special Contexts and Districts

DIVISION 9.1 INDUSTRIAL CONTEXT (I-MX, I-A, I-B)

SECTION 9.1.1 INDUSTRIAL CONTEXT DESCRIPTION







General Character The Industrial Content consists of areas of light industrial, warehouse and heavy industrial al areas, as well as areas subject to transitions from industrial to mixed-use. The Industrial Content includes parts of the city where outdoor uses and activities are accommodated, with appropriate screening, including outdoor storage, heavy commercial services, and waste services. Forms are often tail single-story buildings or multi-story buildings with tail ceilings that accommodate industrial processes, loading beys, and specialized equipment. Industrial uses are primarily located along or in proximity to highway or arterial streets, and often include heavy real access:

Street, Block, and Access Patterns: The Industrial Context consists of an irregular pattern of large blocks. Vehicle access is typically a drive from the street to a runtee parking lot. Truck access; loading, and paning are important attributes. The Industrial Mixed Use Districts have a more urban context with a rectangular street rind and aller access.

Building Placement and Location: Industrial buildings are typically placed to accommodate the specific activity often with parking surrounding the building, in many cases, the Industrial Context incorporates existing buildings with raised loading docks presenting particular access and parking challenges. Building placement in the Industrial Viled Use districts is closer to the street with parking, loading and access in the rear of the site. Reuse of entiring industrial buildings with street facing loading presented design challenges.

Building Height and Form: Building heights range from 1-8 stories which utilizer simple forms to maximize open floor space to accommodate warehousing, although older industrial areas include multi-story warebound buildings, manifacturing uses. Adaptive r-uce of industrial structures, and multi-storied mused use

Mobility: The Industrial Content has typically had a relatively low level of access to the multi-modal transit system, although many areas are adjacent to transitioning Areas of Change associated with new or existing rail transit lime.

DENVER ZONING CODE June 25, 2010 | Republished April 7, 201 9.1-1









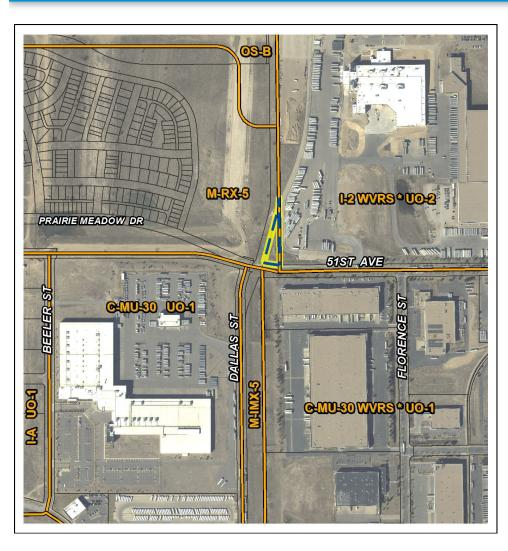


Existing Context

- Existing Zoning M-RX-5
- Land Use Vacant
- Building Form/Scale Vacant
- Stapleton Design Review District
- North Stapleton General Development Plan (2012)



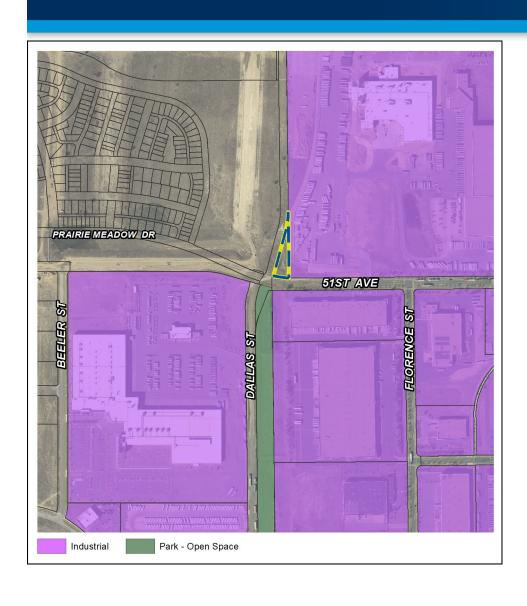
Existing Context – Zoning



- Existing Zoning M-RX-5
- Surrounding Zoning
 - North M-RX-5
 - South C-MU-30w/waivers/UO-1 andM-IMX-5
 - East I-2w/waivers/UO-2
 - West M-RX-5



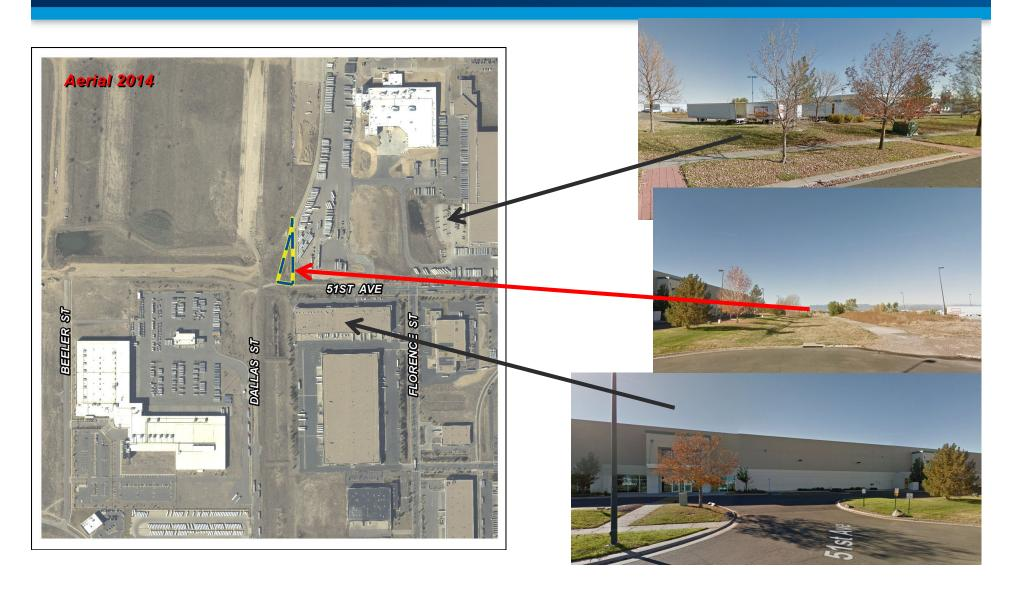
Existing Context – Land Use



- Existing Use:
 - Vacant
- Surrounding Uses:
 - Industrial
 - Vacant, planned open space and residential



Existing Context – Building Form/Scale







- Informational Notice November 21, 2015
- Planning Board March 16, 2016, notification signs and electronic notice; Planning Board unanimously recommended approval of the application
- Neighborhoods and Planning Committee –April 6, 2016
- City Council Public Hearing –May 23, 2016
- Public Outreach RNOs
 - Northern Airport Corridor Association; Stapleton Master Community Association; Stapleton United Neighbors; Inter-Neighborhood Cooperation

FOR CITY SELVEN SIP CHIDIC Comment Received DenverGov.org 1311



Review Criteria

Denver Zoning Code Review Criteria

- 1. Consistency with Adopted Plans
 - Comprehensive Plan 2000
 - Blueprint Denver: A Land Use and Transportation Plan
 - Stapleton Development Plan (1995)
 - North Stapleton General Development Plan (2012)
- 2. Uniformity of District Regulations
- 3. Further Public Health, Safety and Welfare
- 4. Justifying Circumstances
- 5. Consistency with Neighborhood Context, Zone District Purpose and Intent



Comprehensive Plan 2000

- Environmental Sustainability Strategy 4-C –"Respect, conserve and expand wildlife habitat, watersheds, open space and other natural resources when planning, designing and building new projects" (P. 41).
- Land Use Strategy 3-B "Encourage quality infill development that is consistent with the character of the surrounding neighborhood; that offers opportunities for increased density and more amenities; and that broadens the variety of compatible uses" (p. 60).
- Legacies Strategy 9-B "Integrate sufficient open space and recreational amenities, including small urban parks, into large-scale development plans" (p. 102).





Blueprint Denver (2002)

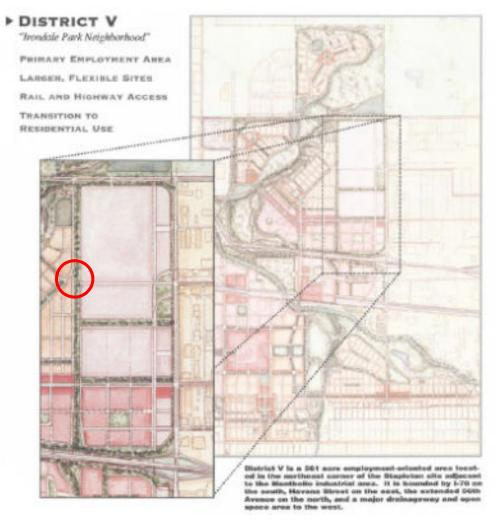
- Land Use Concept:
 - Park
 - Area of Change
 - "these large vacant development sites offer the potential to create new neighborhoods that embody the best characteristics of Denver's traditional residential areas"

Future Street Classification

Dallas Street and 51st
Avenue - Undesignated
Local

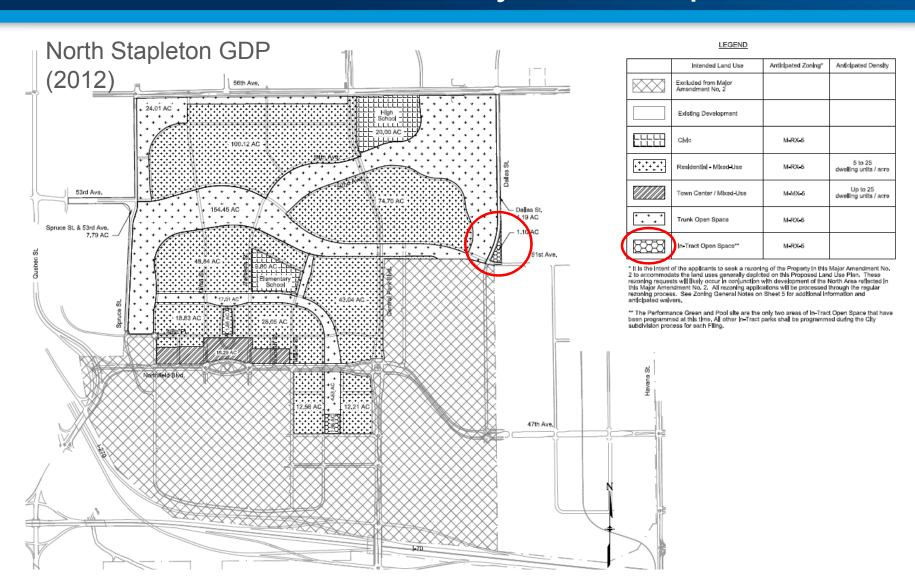


Stapleton Development Plan (1995)

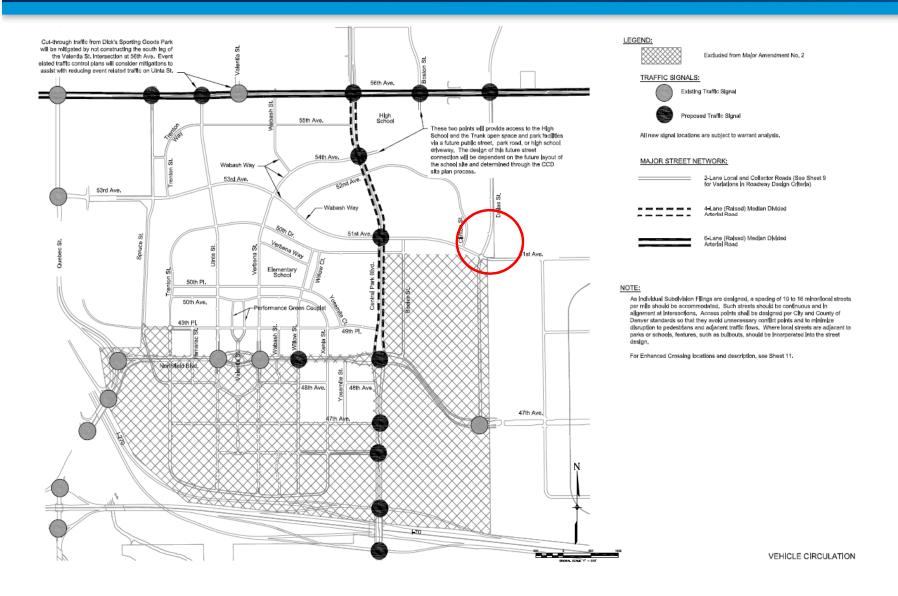














Justifying Circumstance

Denver Zoning Code Review Criteria

- 1. Consistency with Adopted Plans
- 2. Uniformity of District Regulations
- 3. Further Public Health, Safety and Welfare

4. Justifying Circumstances –

- The land or its surrounding environs has changed or is changing to such a degree that it is in the public interest to encourage a redevelopment of the area or to recognize the changed character of the area (DZC 12.4.10.8.A).
 - Property is located within an Area of Change
 - Ongoing redevelopment of north Stapleton, the completion of major regional infrastructure improvements, and development of additional residential subdivisions needing quality parks and open space
 - New zone district allows outdoor storage in character with



Review Criteria

5. Consistency with Neighborhood Context and Zone District Purpose and Intent

- Industrial Neighborhood Context:
 - Areas of light industrial, warehouse and heavy industrial areas, as well as areas subject to transitions from industrial to mixed-use
 - Parts of the city where outdoor uses and activities are accommodated, with appropriate screening, including outdoor storage
 - · Buildings are typically in General or Industrial forms
 - Block shapes are irregular sizes shaped by a modified grid street pattern
- I-MX-3 (Industrial Neighborhood Mixed Use 3 Story Max)
 - Intended to provide a transition between mixed use areas and industrial districts
 - Areas served primarily by local or collector streets where a variety of industrial, commercial and residential uses are allowed



CPD Recommendation

CPD recommends approval, based on finding all review criteria have been met

- 1. Consistency with Adopted Plans
- 2. Uniformity of District Regulations
- 3. Further Public Health, Safety and Welfare
- 4. Justifying Circumstances
- Consistency with Neighborhood Context,Zone District Purpose and Intent